APPENDIX D

Hazards and Hazardous Materials Supporting Data

APPENDIX D1

Phase I Environmental Site Assessment

CONVERSE CONSULTANTS



Phase I Environmental Site Assessment Report

John Adams Middle School (JAMS) 2425 16th Street Santa Monica, California

Converse Project No. 17-41-135-01 January 31, 2018

Prepared For:

Santa Monica - Malibu Unified School District 2828 4th Street Santa Monica, California 90405

Prepared By:

Converse Consultants 717 South Myrtle Avenue Monrovia, California 91016



January 31, 2018

Ms. Barbara Chiavelli Santa Monica - Malibu Unified School District 2828 4th Street Santa Monica, California 90405

Subject: PHASE I ENVIRONMENTAL SITE ASSESSMENT REPORT 2425 16th Street Santa Monica, California Converse Consultants Project No. 17-41-135-01

Ms. Chiavelli:

Converse Consultants (Converse) is pleased to submit the attached report that summarizes the activities and the results of a Phase I Environmental Site Assessment (Phase I ESA) that was conducted at the referenced property.

A summary of the assessment is presented in the Executive Summary, as well as in Sections 8.0, 9.0, and 10.0 of the report. Recognized Environmental Conditions were identified during this assessment.

We appreciate the opportunity to be of service. Should you have any questions or comments regarding this report, please contact Sue Krobthong at (626) 930-1224 or Norman S. Eke at (626) 930-1260.

CONVERSE CONSULTANTS



Sue Krobthong Project Environmental Scientist

Norman S. Eke Senior Vice President/Managing Officer

Michael Van Fleet, PG Senior Geologist

Executive Summary

The following is an Executive Summary of the Phase I Environmental Site Assessment (Phase I ESA) that was conducted by Converse Consultants (Converse). Please refer to the appropriate sections of the report for a complete discussion of these issues. In the event of a conflict between this Executive Summary and the report, or an omission in the Executive Summary, the report shall prevail.

This report presents the results of the Converse Phase I ESA performed at 2425 16th Street in the City of Santa Monica, Los Angeles, California, referred to as the Property in this report. Converse was retained by Santa Monica - Malibu Unified School District to conduct this Phase I ESA. Our study has been conducted in order to identify, to the extent practical within the scope of an ESA, Recognized Environmental Conditions (RECs) in connection with the Property.

Converse has compiled and reviewed information that was obtained from interviews, document research, and on-site and area reconnaissance to identify potential environmental conditions at the Property, in conformance with the ASTM Standard E: 1527-13 Environmental Site Assessment Standard Practice (ASTM Standard: E1527- 13). This Phase I ESA was conducted during the period of April 13, 2017 to January 31, 2018.

Report Section		No Further Action	REC	CREC	HREC	Other Environmental Considerations	Recommended Action
3.0	USER PROVIDED INFORMATION & RESPONSIBILITIES	~					
5.2.5	Summary of Historical Property Use		~				Based on the age of the Property buildings, there is the potential presence of LBP residue in the shallow soils at the Property and is considered a REC.
5.2.6	Summary of Past Uses of Adjoining Properties	~					



Report Section		No Further Action	REC	CREC	HREC	Other Environmental Considerations	Recommended Action
5.2.7	Summary of Past Uses of the Surrounding Area	>					
5.3.1	Property Listings	>					
5.3.2	Adjoining Properties	>					
5.3.3	Other Off-site Locations of Concern	>					
5.4	Additional Environmental Record Sources	>					
6.3	Interior Observations of Property	>					
6.4	Exterior Observations of Property	>					
6.5	Current Uses of Adjoining Properties	>					
6.6	Current Uses of Surrounding Area	~					
7.0	INTERVIEWS	~					



TABLE OF CONTENTS

1.0	INTRO	DUCT	-ION
	1.1	Purpo	se and Scope of Services1
	1.2	Non-S	Cope Considerations 1
	1.3	Signifi	cant Assumptions
	1.4	Limita	tions and Exceptions 2
	1.5	Specia	al Terms and Conditions
	1.6	Reliar	ice
2.0	PROF	PERTY	DESCRIPTION 4
3.0	USER	PROV	IDED INFORMATION & RESPONSIBILITIES
	3.1	Reque	ested Documents and Information7
	3.2	User F	Provided Information
		3.2.1	Environmental Cleanup Liens
		3.2.2	Activity and Use Limitations
		3.2.3	Specialized Knowledge or Experience
		3.2.4	Reason for Significantly Lower Purchase Price
		3.2.5	Commonly Known or Reasonably Ascertainable Information 9
		3.2.6	Obviousness of Contamination
	3.3	Contir	nuing Obligations
4.0	OWN		OVIDED INFORMATION 10
5.0	RECC	RDS F	REVIEW
	5.1	Physic	cal Setting
	5.2	Histor	ical Review
		5.2.1	Aerial Photograph and Map Review
		5.2.2	Building Permit Review 14
		5.2.3	City Directories
		5.2.4	Data Failure
		5.2.5	Summary of Historical Property Use
		5.2.6	Summary of Past Uses of Adjoining Properties



		5.2.7 Summary of Past Uses of the Surrounding Area 16
	5.3	Results of Environmental Records Sources Review
		5.3.1 Property Listings
		5.3.2 Adjoining Properties 17
		5.3.3 Other Off-site Locations of Concern
		5.3.4 Orphan Listings
	5.4	Additional Environmental Record Sources
6.0	PROF	PERTY RECONNAISSANCE
	6.1	Methodology
	6.2	Limiting Conditions
	6.3	Interior Observations of Property 22
	6.4	Exterior Observations of Property 24
	6.5	Current Uses of Adjoining Properties
	6.6	Current Uses of Surrounding Area 27
7.0	INTEF	RVIEWS
8.0	FINDI	NGS
9.0	OPIN	ON
10.0	CONC	CLUSIONS AND RECOMMENDATIONS
11.0	DEVIA	ATIONS AND LIMITATIONS
12.0	ADDI	TIONAL NON-SCOPE SERVICES
13.0	SIGN	ATURE OF ENVIRONMENTAL PROFESSIONAL
14.0	LIST	OF PREPARERS
15.0	REFE	RENCES

TABLE OF APPENDICES

- Appendix A Application for Authorization to Use
- Appendix B Property Plans
- Appendix C Pertinent Property Photographs
- Appendix D Supplemental Information
- Appendix E Historical Information



Appendix F - Regulatory Database Report

Appendix G - CDE Checklist



1.0 INTRODUCTION

1.1 Purpose and Scope of Services

This report presents the results of the Converse Consultants (Converse) Phase I Environmental Site Assessment (ESA) performed at 2425 16th Street in the City of Santa Monica, Los Angeles, California, referred to as the Property in this report. Converse was retained by Santa Monica - Malibu Unified School District to conduct this Phase I ESA. Our study has been conducted in order to identify, to the extent practical, Recognized Environmental Conditions (RECs) in connection with the Property. The term Recognized Environmental Conditions is defined in Section 1.1.1 of the American Society of Testing and Materials (ASTM) Standard Practice as the presence or likely presence of any hazardous substances or petroleum products in, at or on a property due to any release to the environment; under conditions indicative of a release to the environment; under conditions that pose a material threat of a future release to the environment.

This Phase I ESA was completed in accordance with our proposal dated April 13, 2017. Our work consisted of the following and was completed in general conformance with the scope and limitations of the ASTM Practice E1527-13 and complies with standards and practices set forth in 40 Code of Federal Regulations (CFR) Part 312 for AAI.

- · Interviews with the Property owner representatives
- · Property and vicinity reconnaissance
- Review of regulatory agency records
- Description of physical setting
- Historical review
- Interviews with public agency personnel
- · Preparation of this report

1.2 Non-Scope Considerations

There are a number of non-scope issues which are sometimes assessed concurrently with a Phase I ESA. Unless specifically agreed in the contract proposal documents,



these non-scope considerations are not included as part of the Phase I ESA. Examples of non-scope issues include:

- Asbestos-containing building material
- Lead-based Paint
- Lead in Drinking Water
- Wetlands
- Cultural & Historic Resources
- Radon
- Regulatory Compliance
- Ecological Resources
- Industrial Hygiene
- Health & Safety
- Mold
- Diffuse Anthropogenic Pollution
- Endangered Species
- Indoor Air Quality
- Biological Agents
- Non-liquid Polychlorinated Biphenyls

Items pertinent to the California Department of Education (CDE) Checklist were addressed.

1.3 Significant Assumptions

No assumptions were made for this assessment that need to be noted as significant.

1.4 Limitations and Exceptions

The following deviations and/or limitations from the ASTM Standard were encountered during this assessment:

• A South Coast Air Quality Management District Grid Search was requested. However, the report is pending.



1.5 Special Terms and Conditions

No other users were identified.

1.6 Reliance

This report is for the sole benefit and exclusive use of Santa Monica - Malibu Unified School District in accordance with the terms and conditions under which these services have been provided. Its preparation has been in accordance with generally accepted environmental practices. No other warranty, either express or implied, is made. The Scope of Services associated with the report was designed solely in accordance with the objectives, schedule, budget, and risk-management preferences of Santa Monica - Malibu Unified School District.

This report should not be regarded as a guarantee that no further contamination, beyond that which could be detected within the scope of this assessment, is present at the Property. Converse makes no warranties or guarantees as to the accuracy or completeness of information provided or compiled by others. It is possible that information exists beyond the scope of this assessment. It is not possible to absolutely confirm that no hazardous materials and/or substances exist at the Property. If none are identified as part of a limited scope of work, such a conclusion should not be construed as a guaranteed absence of such materials, but merely the results of the evaluation of the property at the time of the assessment. Also, events may occur after the Property visit, which may result in contamination of the Property. Additional information, which was not found or available to Converse at the time of report preparation, may result in a modification of the conclusions and recommendations presented.

Any reliance on this report by Third Parties shall be at the Third Party's sole risk. Should Santa Monica - Malibu Unified School District wish to identify any additional relying parties not previously identified, a completed Application of Authorization to Use (see Appendix A of this report) must be submitted to Converse Consultants.



2.0 PROPERTY DESCRIPTION

Item	Comment
Current Use(s) of the Property	The Property is owned by Santa Monica-Malibu Unified School District and operated as the John Adams Middle School (JAMS). A Property location map and a field generated Property plan are provided in Appendix B. Pertinent Property photographs are provided in Appendix C. The proposed project area is also indicated on the Plans in Appendix B.
Location and Legal Description	The Property is located at 2425 16th Street, in the City of Santa Monica, Los Angeles County, California. The Property is bordered to the northeast by 17th Street, southeast by Ocean Park Boulevard, southwest by 16th Street and northwest by Pearl Street in the City of Santa Monica, California. The Property is located approximately 0.6 miles southeast of the 10 Freeway (Santa Monica Freeway). The proposed project area is located on the mid-western portion of the Property. The Los Angeles County Assessor's Parcel Number for the Property is 4273-024-900. The legal description of the Property is described as the following: EAST SANTA MONICA LOTS 2,3,4,5,6,13,14, 15,16 AND 17 AND EX OF ST LOTS 1,7,8,9, 10,11,12 AND LOT 18 BLK 43
Zoning Information	According to the City of Santa Monica Planning Department, the zoning for the Property is PL-, defined as Institutional/Public Lands.



ltem	Comment
Property Characteristics	The Property includes a single 16.40 acre parcel. The Property is improved with multiple single and two-story buildings. In addition to the Property buildings, the Property is also improved with a basketball court, covered lunch area, sports field and multiple parking lots. The project area is located on approximately 1 acre and is currently developed as a concrete auditorium.
Description of Property Structure(s)	The Property is constructed with fifteen (15) structures including a main office building, library building, single-story classrooms, a gymnasium, cafeteria and two-story auditorium. The proposed project will replace and augment the existing concrete auditorium building and auxiliary spaces on campus to meet current and future needs, including a new performing arts complex of approximately 30,000 to 35,000 square feet to provide a venue for performing arts educational spaces for JAMS. The proposed project will include a 750 seat auditorium, which will also be used by the Santa Monica College and community at large.

The following services were present at the Property at the time of the assessment.

Electricity	Southern California Edison
Gas	Southern California Gas Company
Potable Water	City of Santa Monica
Sanitary Sewer	Santa Monica Public Works
Heating, Ventilation, Air Conditioning (HVAC)	Wall Mounted Units



ltem	Comment
Solid Waste	City of Santa Monica Trash Collection



3.0 USER PROVIDED INFORMATION & RESPONSIBILITIES

3.1 Requested Documents and Information

The ASTM E1527-13 specifies that the User, Santa Monica - Malibu Unified School District provide any helpful documents that may be available, as listed below.

- Environmental site assessment or environmental compliance audit reports
- Environmental permits or hazardous waste generator notices/reports
- · Registrations for aboveground and underground storage tanks
- · Septic systems, oil wells, or water wells
- Registrations for underground injection systems
- Material Safety Data Sheets; Community Right to Know Plans; or Safety, Preparedness and Prevention Plans; Spill Protection Countermeasures and Control Plans
- · Reports regarding hydrologic conditions on the Property or surrounding area
- Notices or other correspondence form any government agency relating to past or current violations of environmental laws with respect to the Property or relating to environmental liens encumbering the Property.
- Hazardous waste generator notices or reports
- Geotechnical studies
- Risk assessments
- Recorded Activity Use Limitations (AULs)
- Proceedings regarding hazardous substances and petroleum products including any pending, threatened or past: litigation; administrative proceedings; or notices from any governmental entity regarding possible violations of environmental laws or other possible liability related to hazardous substances or petroleum products.

No information was provided.

3.2 User Provided Information

Section 6 of ASTM E1527-13 outlines specific User's responsibilities. This information will help identify the possibility of RECs in connection with the Property. The ASTM Standard provides a questionnaire to help the User to comply with the statutory requirements to perform tasks which would help identify RECs. Converse included



the questionnaire as Attachment A to our proposal. In general, any Users should make Converse aware of information they have regarding the following:

- Environmental Cleanup Liens filed or recorded against the Property
- Activity and land use limitations that are in place on the Property or have been filed or recorded in a registry.
- Specialized knowledge or experience of the person seeking to qualify for the Legal Liability Protections (LLP)
- Relationship of the purchase price to fair market value of the Property if it were not contaminated
- Commonly known or reasonably ascertainable information about the Property
- The degree or obviousness of the presence or likely presence of contamination at the Property, and the ability to detect this contamination by appropriate investigation.

3.2.1 Environmental Cleanup Liens

A search for environmental liens was conducted by EDR. However, no environmental liens were found. A copy of the report is provided in Appendix D.

3.2.2 Activity and Use Limitations

A search for Activity Land Use Limitations was conducted by EDR. However, no AULs were found. A copy of the report is provided in Appendix D.

3.2.3 Specialized Knowledge or Experience

The User did not provide any information indicating they had specialized knowledge or experience related to the Property or nearby property.

3.2.4 Reason for Significantly Lower Purchase Price

Converse has no information regarding the purchase price of the Property or comparable properties. The User has not indicated to Converse that there is any



conclusion that there was a lower purchase price because of known or suspected contamination at the Property.

3.2.5 Commonly Known or Reasonably Ascertainable Information

The User did not provide any information about past uses, specific chemicals at the Property, past spills, environmental cleanup or other reasonably ascertainable information regarding the Property.

3.2.6 Obviousness of Contamination

The User did not provide any information based on their knowledge or experience that would be obvious indicators of contamination on the Property.

Unless specifically stated otherwise in the Scope of Services, the purpose of this Phase I ESA was to qualify for the landowner liability protections to CERCLA Liability as described in ASTM E1527-13.

Business risk unrelated to the CERCLA innocent landowners defense are only assessed as specifically agreed in the Scope of Services and discussed in Section 11.0, Additional Non-Scope Services, of this report.

3.3 Continuing Obligations

In order to assert a LLP, the User must satisfy a number of statutory requirements that are generally referred to as Continuing Obligations, which are outside the Scope of Services of the Phase I ESA. Examples of Continuing Obligations include providing legally required notices, stopping continuing releases and complying with land use restrictions. Failure to comply with these and other statutory post-acquisition requirements will jeopardize liability protection.

It is the responsibility of the User to comply with the Continuing Obligations requirements of ASTM E1527-13 and AAI. Anyone seeking LLP protections should take independent action beyond this Phase I ESA to perfect their position.



4.0 OWNER PROVIDED INFORMATION

The ASTM E1527-13 specifies that the Property owner and the Key Site Manager provide any helpful documents that may be available as listed below.

- Environmental site assessment or environmental compliance audit reports
- Environmental permits or hazardous waste generator notices/reports
- Registrations for aboveground and underground storage tanks
- · Septic systems, oil wells, or water wells
- Registrations for underground injection systems
- Material Safety Data Sheets; Community Right to Know Plans; or Safety, Preparedness and Prevention Plans; Spill Protection Countermeasures and Control Plans
- Reports regarding hydrologic conditions on the Property or surrounding area
- Notices or other correspondence from any government agency relating to past or current violations of environmental laws with respect to the Property or relating to environmental liens encumbering the Property.
- · Hazardous waste generator notices or reports
- · Geotechnical studies
- Risk assessments
- Recorded AULs
- Proceedings regarding hazardous substances and petroleum products including any pending, threatened or past: litigation; administrative proceedings; or notices from any governmental entity regarding possible violations of environmental laws or other possible liability related to hazardous substances or petroleum products.

The Property Owner is also the User of this report. Please refer to Section 3.0.



5.0 RECORDS REVIEW

5.1 Physical Setting

Item	Comments
Physical Setting	The Property is located approximately 143 feet above mean sea level with surface topography sloping to the south-southwest (United States Geological Survey [USGS] Topographic Map, Beverly Hills, California, 2012).
Geology	The Property is underlain by marine and non marine (continental) sedimentary rocks of the Pleistocene Age (Division of Mines and Geology, Geologic Map of California, 2010). No asbestos containing materials are located in the soils of the Property.
Groundwater	The nearest groundwater well to the Property is located approximately 1/2-mile southeast of the Property near the intersection of Sunset Avenue and Bryn Mawr Road. Los Angeles County Department of Public Works (DPW) well number 2539LD was last measured on April 27, 2009. At that time, the depth to groundwater was recorded at 15.42 feet below ground surface. The surface elevation was recorded at 10.58 feet.
Potable Water Supply	Potable water is supplied by the City of Santa Monica Public Works via potable water from the Santa Monica Basin.

5.2 Historical Review

5.2.1 Aerial Photograph and Map Review

Available historical aerial photographs and maps, which were provided by Environmental Data Resources (EDR), were reviewed.

A summary of the review is provided in the following table. Copies of the aerial photographs and maps are provided in Appendix E, Historical Information.



Table 1 – Historical R	esource Review
------------------------	----------------

Property	Adjoining Properties	General Vicinity					
1894, 1896, 1898, 1900 & 1902 Topographic Maps							
Undeveloped	Undeveloped	Undeveloped					
1920, 1921, 1935 Topographic Maps & 1928 Aerial Photograph							
Undeveloped	Residential, Undeveloped	Residential, Undeveloped					
1934 Topographic Map &	1938 Aerial Photograph						
The Property appears to be developed with an educational facility. The northwest portion of the Property is developed with the current structures. The central portion is developed as a sports field and the southernmost portion of the Property is undeveloped.	The adjoining properties to the north, northeast and east are undeveloped. The adjoining properties to the south, southeast and southwest appear to be developed with residential uses. Roads are located to the northeast, northwest, southeast and southwest.	The general vicinity of the Property appears to be developed with residential uses or undeveloped.					
1947 Aerial Photograph							
The Property appears to be developed with an educational facility with the addition of a few more buildings from the previous aerial photograph.	Residential; a sports field is located to the north of the Property.	The general vicinity of the Property appears to be developed for residential uses.					



Property	Adjoining Properties	General Vicinity				
1950 Sanborn Fire Insurance Map, 1950 Topographic Map & 1952 Aerial Photograph						
The northern portion of the Property is depicted with the John Adams Junior High School. The central portion is depicted with a gym and athletic field. The southern portion of the Property is a vacant lot.	Residential; Will Rogers Elementary School	The general vicinity of the Property is located in an urban area.				
1964 Aerial Photographs, 1965 Sanborn Fire Insurance Maps, 1966 Topographic Map & 1967 Aerial Photograph						
The Property is depicted as the John Adams Junior High School. The central portion of the Property is depicted as a woodworking and sheet metal shop classroom.	Residential and educational facilities	No significant changes from the previous maps and photographs.				
1970 Aerial Photograph,1	972 Topographic Map & 1	979 Aerial Photograph				
No significant changes from the previous maps and photographs.	No significant changes from the previous maps and photographs.	No significant changes from the previous maps and photographs.				
1981 Aerial Photograph, 1981 Topographic Map, 1986 Sanborn Fire Insurance Map & 1989 Aerial Photograph						
No significant changes from the previous maps and photographs.	No significant changes from the previous maps and photographs.	No significant changes from the previous maps and photographs.				



Property	Adjoining Properties	General Vicinity			
1994 Topographic Map, 1994 Aerial Photograph & 1995 Topographic Map					
No significant changes from the previous maps and photographs. 2002, 2005 Aerial Photog	No significant changes from the previous maps and photographs. raphs	No significant changes from the previous maps and photographs.			
No significant changes from the previous maps and photographs. 2009 & 2010 Aerial Photo	No significant changes from the previous maps and photographs. graphs	No significant changes from the previous maps and photographs,			
The southern portion of the Property appears to be developed with the current sports field. The remaining areas of the Property remain unchanged.	No significant changes from the previous maps and photographs.	No significant changes from the previous maps and photographs.			
2012 Aerial Photograph & 2012 Topographic Map					
The Property appears to be undergoing construction on the northeastern portion of the Property. The remaining areas remain unchanged.	No significant changes from the previous maps and photographs.	No significant changes from the previous maps and photograph.			

5.2.2 Building Permit Review

Available building permits were reviewed at the City of Santa Monica, Department of Building & Safety. A chronological summary is provided below.



Date	Comments	
1935	A building permit to construct a school building was granted to Santa Monica School District on June 3, 1935.	

5.2.3 City Directories

A city directory search was completed on the Property by EDR. The complete city directory is provided in Appendix E, Historical Research.

The Property was identified under the following listings in the directories published during the years indicated:

Table 2 – City Directory Summary

Listing	Year
2425 16th Street	
Santa Monica Unified School District	1954, 1958, 1962, 1970
John Adams Junior High School	1980
Santa Monica - Malibu Unified School District	1985
John Adams Middle School	1991, 2000, 2006

5.2.4 Data Failure

Historical information regarding the Property indicated the Property was undeveloped land as early as 1894. Therefore, no historical data failure occurred during this assessment.



5.2.5 Summary of Historical Property Use

According to historical sources, the Property was undeveloped from as early as 1894. By 1934, the Property was constructed with portions of the current John Adams Middle School. The Property has been used as a school from 1934 until the present.

5.2.6 Summary of Past Uses of Adjoining Properties

According to historical sources, the adjoining properties have been undeveloped from as early as 1894. By the early 1930s, the adjoining properties were developed with residential uses and as educational facilities.

5.2.7 Summary of Past Uses of the Surrounding Area

According to historical sources, the adjoining properties were undeveloped from as early as 1894. By the early 1930s, the general vicinity was developed for residential uses.

5.3 Results of Environmental Records Sources Review

An EDR report of Standard Environmental Record Sources (Records) was prepared specifically for the Property. The search included queries to the following databases for cases within specified ASTM search distances. A copy of the database report is provided in Appendix F, Regulatory Database Report.

5.3.1 Property Listings

The Property was identified on the following databases on the regulatory database report:

 The Property, John Adams Middle School (EDR Site ID A1, A2, A4 and A6) at 2425 16th Street was identified on the HAZNET and National Pollutant Discharge Elimination System (NPDES) databases. Wastes manifested included PCB containing materials and asbestos-containing wastes in 1994. Additionally, the Property was issued a storm water pollution permit in 2014 which has been terminated.



 The Property, Santa Monica - Malibu Unified School District (EDR Site ID A2 and A5) was identified on the HAZNET databases.Wastes manifested included household wastes, other inorganic solid wastes and asbestos-containing wastes.

Based on the off-site disposal of the wastes identified, these listings are not an environmental concern.

5.3.2 Adjoining Properties

The following adjoining properties were identified on the regulatory database report:

- Platt Simon at 2586 West 16th Street (EDR Site ID B8),located non-contiguous to the southeast was identified the EDR Historical Dry Cleaner database in 1924.
- Bell GC at 2575 West 16th Street (EDR Site ID B9), located non-contiguous to the south was identified on the EDR Historical Auto Stations database in 1924.
- Your Laundry at 1616 Ocean Park Boulevard (EDR Site ID B10), located non-contiguous to the southeast was identified on the Historical Dry Cleaners database in 1954 and 1987.
- Mee Kong Laundry at 1632 Ocean Park Boulevard (EDR Site ID 11), located non-contiguous the southeast was identified on the Historical Dry Cleaners database in 1954.
- Model Cleaners at 1618 Ocean Park Boulevard (EDR Site ID B12) was identified on the Resources Conservation and Recovery Act (RCRA)- Small Quantity Generator (RCRA-SQG), FINDS (Manifest), Enforcement and Compliance History Online (ECHO) and Emissions databases. No violations were noted.
- Mc Nich Dallas W at 1703 Ocean Park Boulevard (EDR Site ID C14) was identified on the EDR Historical Auto Stations database in 1948 and 1954.
- Paris Bell Custom Quality Drapery at 1706 Ocean Park Boulevard (EDR Site ID C18) was identified on the EDR Historical Dry Cleaner Database from 1948 to 2010, on the emissions, Notify 65, RCRA Non Gen/No Longer Regulated and ECHO databases.
- Santa Monica College at 2121 16th Street (EDR Site ID 27) was identified on the historical underground storage tank (UST) and CHMIRS databases.



Santa Monica Community College District at 1900 Pico Boulevard (EDR Site ID E28) was identified on the RCRA Large Quantity Generator (LQG), Envirostor, Leaking Underground Storage Tank (LUST), CHMIRS, EMI, HAZNET Cortese, NPDES, LA County Site Mitigation and FINDs databases. This site reported an unauthorized release to the soil. The case was granted closure on September 20, 1990. This site also experienced a single release of chlorine in the pool area in 1994.

Based on the non-contiguous locations of these sites and overall distance from the project area, these sites are not expected to represent a significant environmental concern.

No other adjoining sites were identified.

5.3.3 Other Off-site Locations of Concern

Other off-site locations of concern identified by EDR within a maximum one-mile radius from the Property included registered UST sites, LUST sites, hazardous waste generators and permitted hazardous materials handlers.

The potential for environmental concern to the Property from these off-site locations appears to be low due to one or more of the following: type of regulatory listing; type of resource (soil) affected, location with respect to the direction of regional groundwater, distance from the Property; status of the case; remedial efforts being directed by a regulatory agency; and/or potential responsible parties have been identified.

5.3.4 Orphan Listings

The EDR database report identified 4 orphan listings. The locations of sites that were identified by address were found to be in the general vicinity of the Property; however, due to distance, location with respect to the direction of regional groundwater, and/or type of listing were determined to have a low potential for environmental concern to the Property.



Other orphan sites were identified only by street name. These street names were found in the general vicinity of the Property; however, the specific site locations could not be determined. These orphan sites appeared to have a low potential for environmental impact to the Property due to one or more of the following: type of regulatory listing; type of resource (soil) affected, location with respect to the direction of regional groundwater, distance from the Property; status of the case; remedial efforts being directed by a regulatory agency; and/or potential responsible parties have been identified.

5.4 Additional Environmental Record Sources

Federal Agencies		
Source	Comments	
U.S. Department of Transportation, Pipeline and Hazardous Material Safety Administration (PHMSA)	PHMSA online mapping system for gas transmission pipelines or hazardous liquid pipelines in Los Angeles County was reviewed (https://www.npms.phmsa.dot.gov/ default.htm). No pipelines are located on the Property.	

Federal Agencies



State Agencies

	State Agencies			
Source	Comments			
California Environmental Protection Agency (Cal/EPA), Department of Toxic Substances Control (DTSC)	There is no information regarding the Property on file with the DTSC. The Envirostor website (http://www.envirostor.dtsc.ca.gov/public/) was reviewed for information and the Property was not listed in the database.			
Cal/EPA, Los Angeles Regional Water Quality Control Board (RWQCB)	There is no information regarding the Property on file with RWQCB. The Geotracker website (http://geotracker.waterboards.ca.gov/) was reviewed for information, and the Property was not listed in the database.			
California Department of Conservation, Division of Oil, Gas and Geothermal Resources (DOGGR)	According to the DOGGR Wells Finder Database, no wells are located on the Property or adjoining properties.			

Local Agencies

Source	Comments
Los Angeles County, Health Hazardous Materials Division (HHMD)	No information was on file with the HHMD.



Source	Comments
Los Angeles County Department of Public Works (DPW)	No information was on file with the DPW.
Los Angeles County Sanitation District (SD)	No information was file with the SD.
South Coast Air Quality Management District (SCAQMD)	No records were on file with the SCAQMD.
Santa Monica Fire Department	Fire inspection records were on file from 2014. No violations were noted.



6.0 PROPERTY RECONNAISSANCE

6.1 Methodology

On July 7, 2017, Converse visited the Property to evaluate present use and to identify observable environmental conditions at the Property. Our methodology involved walking the perimeters, center lines, and accessible interior areas of the buildings while noting observed evidence of present and potential environmental concerns

A field-generated map is provided in Appendix B. Pertinent Property photographs are provided in Appendix C.

6.2 Limiting Conditions

Converse's findings are based on the Property conditions observed on Friday, July 7, 2017.

6.3 Interior Observations of Property

During our Property visit, Converse made the following observations of the interior of the Property's building(s):

Table 3 – Interior Observations of Property

Item or Condition	Observed Evidence	No Evidence Observed	Comments
Hazardous Substances & Petroleum Products:		~	



Item or Condition	Observed Evidence	No Evidence Observed	Comments
Storage Tanks and Related Equipment:		~	
Odors:		✓	
Standing Surface Water or Other Pools of Liquid:		~	
Drums & Other Containers of Hazardous Substances, Petroleum Products, or Other Unidentified Contents:		~	
Transformers or Equipment containing Polychlorinated Biphenyls (PCBs):		~	
Heating/Cooling System:	~		Roof-Mounted Units
Stains or Corrosion on Floors, Walls or Ceilings:		~	



Item or Condition	Observed Evidence	No Evidence Observed	Comments
Drains and Sumps	~		Floor drains were observed in the locker room within the gymnasium building and within the kitchen located with the cafeteria.

6.4 Exterior Observations of Property

During our Property visit, Converse made the following observations of the exterior of the Property:

Table 4 – Exterior Observations of Property

Item or Condition	Observed Evidence	No Evidence Observed	Comments
Hazardous Substances & Petroleum Products:		~	
Storage Tanks and Related Equipment:		~	
Odors:		✓	
Standing Surface Water or Other Pools of Liquid:		~	



Item or Condition	Observed Evidence	No Evidence Observed	Comments
Drums & Other Containers of Hazardous Substances, Petroleum Products, or Other Unidentified Contents:		*	
Transformers or Equipment containing Polychlorinated Biphenyls (PCBs):		✓	
Pits, Ponds, or Lagoons:		~	
Stained Soil or Pavement:		~	
Stressed Vegetation (other than from insufficient water):		~	
Evidence of Mounds, Depressions or Filled or Graded Areas Suggesting Trash or Other Solid Waste Disposal:		~	



Item or Condition	Observed Evidence	No Evidence Observed	Comments
Waste Water or any discharge (including storm water) into a Drain, Ditch, or Stream on or Adjacent to the Property:		~	
Wells (active, inactive, or abandoned):		~	
Septic Systems or Cesspools:		~	
Prior Structures:		✓	
Roads, Tracks, Railroad Tracks or Spurs:	~		Pearl Street is located to the northwest, 17th Street is located to the northeast, 16th Street is located to the southeast and Ocean Park Boulevard is located to the south.

6.5 Current Uses of Adjoining Properties

Based on our research and observations during our Property visit, the Property is bordered by the following:



Table 5 – Adjoining Property Use

Direction	Current Development
North	Pearl Street followed by Santa Monica City College (1900 Pico Boulevard).
Northeast	17th Street followed by a church (1702 Pearl Street) and single-family residential dwellings.
Northwest	Pearl Street followed by single-family residential dwellings
South	Commercial stores (1602 - 1656 Ocean Park Boulevard).
Southeast	Ocean Park Boulevard followed by Blinkbar (1700 Ocean Park Boulevard).
Southwest	Ocean Park Boulevard followed by an office building (1526 Ocean Park Boulevard).
East	17th Street followed by single-family residential dwellings.
West	16th Street followed by Will Rogers Learning Community (2401 14th Street), Kyma Church (2304 16th Street) and residential tenants.

6.6 Current Uses of Surrounding Area

Based on our research and observations during our Property visit, the surrounding area of the Property consists of residential tenants, a college and an elementary school.



7.0 INTERVIEWS

Interview:	Comments:
Property Owner	Mr. Barbara Chiavelli of the Santa Monica Malibu Unified School District was interviewed. Ms. Chiavelli was unware of any environmental concerns associated with the Property.
Tenant/ Occupant	Mr. Mathew Smith of the Santa Monica Malibu Unified School District was interviewed during the Property reconnaissance. Mr. Smith was unaware of any environmental concerns associated with the Property.
State or Local Government Officials	Other than information in Section 5.4, no additional information could be provided.
Owners and Occupants of Neighboring Sites	No interviews of owners or occupants of neighboring sites were conducted.



8.0 FINDINGS

A cursory summary of findings is provided below. However, details were not included or fully developed in this section, and the report must be read in its entirety for a comprehensive understanding of the items contained herein.

The Property is owned by Santa Monica-Malibu Unified School District and operated as the John Adams Middle School (JAMS).

The Property is constructed with fifteen (15) structures including a main office building, library building, single-story classrooms, a gymnasium, cafeteria and two-story auditorium.

The proposed project will replace and augment the existing auditorium and auxiliary spaces on campus to meet current and future needs, including a new performing arts complex of approximately 30,000 to 35,000 square feet to provide a venue for performing arts educational spaces for JAMS. The proposed project will include a 750 seat auditorium, which will also be used by the Santa Monica College and community at large.

The Property is bordered to the northeast by 17th Street, southeast by Ocean Park Boulevard, southwest by 16th Street and northwest by Pearl Street in the City of Santa Monica, California. The Property is located approximately 0.6 miles southeast of the 10 Freeway (Santa Monica Freeway).

According to historical sources, the Property was undeveloped from as early as 1894. By 1934, the Property was constructed with portions of the current John Adams Middle School. The Property has been used as a school from 1934 until the present.

The Property was identified on the following databases on the regulatory database report:

 The Property, John Adams Middle School (EDR Site ID A1, A2, A4 and A6) at 2425 16th Street was identified on the HAZNET and National Pollutant Discharge Elimination System (NPDES) databases. Wastes manifested included PCB containing materials and asbestos-containing wastes in 1994. Additionally, the Property was issued a storm water pollution permit in 2014 which has been terminated.



• The Property, Santa Monica - Malibu Unified School District (EDR Site ID A2 and A5) was identified on the HAZNET databases.Wastes manifested included household wastes, other inorganic solid wastes and asbestos-containing wastes.

Based on the off-site disposal of the wastes identified, these listings are not an environmental concern.

The following adjoining properties were identified on the regulatory database report:

- Platt Simon at 2586 West 16th Street (EDR Site ID B8),located non-contiguous to the southeast was identified the EDR Historical Dry Cleaner database in 1924.
- Bell GC at 2575 West 16th Street (EDR Site ID B9), located non-contiguous to the south was identified on the EDR Historical Auto Stations database in 1924.
- Your Laundry at 1616 Ocean Park Boulevard (EDR Site ID B10), located non-contiguous to the southeast was identified on the Historical Dry Cleaners database in 1954 and 1987.
- Mee Kong Laundry at 1632 Ocean Park Boulevard (EDR Site ID 11), located non-contiguous the southeast was identified on the Historical Dry Cleaners database in 1954.
- Model Cleaners at 1618 Ocean Park Boulevard (EDR Site ID B12) was identified on the Resources Conservation and Recovery Act (RCRA)- Small Quantity Generator (RCRA-SQG), FINDS (Manifest), Enforcement and Compliance History Online (ECHO) and Emissions databases. No violations were noted.
- Mc Nich Dallas W at 1703 Ocean Park Boulevard (EDR Site ID C14) was identified on the EDR Historical Auto Stations database in 1948 and 1954.
- Paris Bell Custom Quality Drapery at 1706 Ocean Park Boulevard (EDR Site ID C18) was identified on the EDR Historical Dry Cleaner Database from 1948 to 2010, on the emissions, Notify 65, RCRA Non Gen/No Longer Regulated and ECHO databases.
- Santa Monica College at 2121 16th Street (EDR Site ID 27) was identified on the historical underground storage tank (UST) and CHMIRS databases.
- Santa Monica Community College District at 1900 Pico Boulevard (EDR Site ID E28) was identified on the RCRA Large Quantity Generator (LQG), Envirostor, Leaking Underground Storage Tank (LUST), CHMIRS, EMI, HAZNET Cortese, NPDES, LA County Site Mitigation and FINDs databases. This site reported an unauthorized release to the soil. The case was granted closure on September 20, 1990. This site also experienced a single release of chlorine in the pool area in 1994.



Based on the non-contiguous locations of these sites and overall distance from the project area, these sites are not expected to represent a significant environmental concern.

No other adjoining sites were identified.



9.0 OPINION

The current and historical use of the Property is not a REC.

The current and historical uses of the adjoining properties are not a REC.

Based on the age of the Property buildings, there is the potential presence of LBP residue in the shallow soils at the Property and is considered a REC.

Based on the age of the Property buildings, asbestos, PCBs and lead based paint building materials may have been used during construction.

The identification of the Property and the adjoining properties on the EDR Radius Report is not a REC based non-contiguous location and overall distance to the project area.

No historic recognized environmental conditions (HRECs), controlled recognized environmental conditions (CRECs) or de minimus conditions were identified during this assessment. Vapor intrusion concerns were not noted.

No significant data gaps were identified that affect the ability to the Environmental Professional (EP) to identify RECs.

There are no unusual circumstances where greater certainty is required regarding RECs.



10.0 CONCLUSIONS AND RECOMMENDATIONS

Converse has performed a Phase I Environmental Site Assessment in general conformance with the scope and limitations of ASTM Practice E1527-13 for 2425 16th Street, Santa Monica, Los Angeles County, California. Any exceptions to or deletions from this practice are described in the Limitations and Exceptions of Assessment section of this report. This assessment has revealed no evidence of recognized environmental conditions in connection with the Property except for the following:

- Based on the age of the Property buildings, there is a potential for LBP residues to be located in the shallow soils.
- Based on the age of the Property buildings, asbestos, PCBs and lead based paint building materials may have been used during construction.

Based on this assessment, Converse recommends the following conclusions and reccomendations:

- Prior to redevelopment activities, Converse recommends to develop a Work Plan to address LBP concerns in the shallow soils of the project area in accordance with DTSC guidance.
- Converse recommends that all asbestos, PCBs and LBP building materials be identified and abated prior to demolition and redevelopment activities.



11.0 DEVIATIONS AND LIMITATIONS

The following deviations and/or limitations from the ASTM Standard were encountered during this assessment:

• A South Coast Air Quality Management District Grid Search was requested. However, the report is pending.



12.0 ADDITIONAL NON-SCOPE SERVICES

There are environmental issues outside the scope of the ASTM E1527-13 that can be assessed in connection with a commercial real estate transaction. These are dealt with as non-scope considerations since they do not typically present a Superfund Liability. The specific level of inquiry (if any) is defined in the Proposal which contains a Scope of Work. These non-scope services are very client specific and not covered by the ASTM standard. They are frequently related to the business environmental risk which is defined in the standard as "risk which can have a material environmental or environmentally-driven impact on the business associated with the current or planned use of a parcel of commercial real estate..."

Items pertinent to the California Department of Education (CDE) Checklist were addressed.



13.0 SIGNATURE OF ENVIRONMENTAL PROFESSIONAL

I declare that, to the best of my professional knowledge and belief, I meet the definition of Environmental Professional as defined in §312.10 of 40 CFR 312.

I have the specific qualifications based on education, training and experience to assess a property of the nature, history, and setting of the subject property. I have developed and performed the all appropriate inquiries in conformance with the standard and practices set forth in 40 CFR Part 312.

Micheal Van Fleet, PG Senior Geologist

This Phase I ESA was completed [by or under the supervision] of the above Environmental Professional. A complete list of preparers, and their responsibilities for this assessment, is provided in the following section (Section 14.0, List of Preparers).



14.0 LIST OF PREPARERS

Norman S. Eke

Senior Vice President/Managing Officer

B.A., Liberal Studies, Environmental Studies Emphasis, University of California, Santa Barbara, 1988.
Cal/OSHA Certified Asbestos Consultant, #96-2093
NIOSH 582 Equivalent Training

Senior Vice President and Managing Officer of Converse's California Environmental offices. Mr. Eke has served as the Principal-in-Charge and Contract Administrator to deliver services to our public agency and private clients. Mr. Eke has 27 years of experience in the fields of Environmental Due Diligence including Phase I and Phase II Environmental Site Assessments, Asbestos surveys/specifications/abatement monitoring, Preliminary Endangerment Assessments and associated Supplemental Site Investigations and Removal Action Work Plans/Implementation, various forms of Remediation, Human Health Risk Assessment and Indoor Air Quality. Mr. Eke is the former Subcommittee Chairman for E.50-02 Real Assessment, Risk Management, Corrective Action, which includes Phase I ESA standards (2008 to 2016).

Principal area of responsibility for this ESA report: Project Management, Client Point of Contact, and Quality Assurance/Quality Control and Technical Review.

Michael A. Van Fleet

Senior Geologist

B.S. Earth Science, University of California, Santa Cruz, 1999 Professional Geologist; California No. 7869, Washington No. 2900

Mr. Van Fleet has over 17 years of experience working as a geologist in the state of California. The majority of his project experience has been in the areas of environmental assessment and subsequent remediation, but also includes experience in groundwater development. Mr. Van Fleet's experience includes: collection of soil matrix, soil vapor, and groundwater samples; geologic logging of earth materials; designing well completion parameters; regulatory interaction; design and operation of soil vapor and groundwater



remediation systems; staff and project management; report preparation and review; and monitoring of contractor activities.

Principal area of responsibility for this ESA report: Project Management, Client Point of Contact, Historical Research, Regulatory Agency Interaction, Property Reconnaissance, Interviews, Report Generation, and Report Review.

Sue Krobthong

Project Environmental Scientist

B.S., Environmental Science, Social Science Emphasis, University of California, Riverside, 2005

Certificate of Environmental Management, University of California, Irvine, 2011

Ms. Krobthong has over 10 years' experience conducting Phase I and II Environmental Site Assessments throughout California. Ms. Krobthong has completed Phase I ESAs on undeveloped land, residential properties, commercial/retail facilities, industrial facilities, and school sites. Current duties at Converse include project management, business development and client maintenance, conducting/managing ESAs, and completing third party documents reviews.

Principal area of responsibility for this ESA report: Project Management, Historical Research, Regulatory Agency Interaction, Property Reconnaissance, Interviews, and Report Generation.



15.0 REFERENCES

California Department of Conservation, Division of Mines and Geology, Geologic Map of California, 2010.

California Environmental Protection Agency (Cal/EPA), Department of Toxic Substances Control, Cypress Office, Request for Information, July 2017.

Cal/EPA, Envirostor Website (http://www.envirostor.dtsc.ca.gov/public/July 017.

Cal/EPA, Los Angeles Regional Water Quality Control Board, Request for Information, July 2017.

Cal/EPA, Geotracker Website (http://geotracker.waterboards.ca.gov/), July 2017.

Chiavelli, Barbara Ms., Interview, January 2018.

Environmental Data Resources (EDR), Inc., Aerial Photographs, October 2017.

EDR, Inc., City Directory Abstract, July 2017.

EDR, Inc., EDR-Radius Map Report, July 2017.

EDR, Inc., Request for Sanborn Map, July 2017.

EDR, Inc. Topographic Map, July 2017.

Los Angeles County, Fire Department, Request for Information, July 2017.

Los Angeles County, Department of Public Works, Environmental Programs, File Review, July 2017.

Los Angeles County, Department of Public Works, Hydrologic Records, October 2017

Los Angeles County Sanitation Districts, Information Request, July 2017.

Santa Monica, City of, Building and Safety Department, Building Permit Review, July 2017.

Santa Monica, City of, Fire Department, July 2017



South Coast Air Quality Management District, Request for Information, July 2017.

Smith, Mathew Mr. Interview, July 2017

United States Geological Survey, 7.5-Minute Topographic Quadrangle, Santa Monica, 2015

United States Department of Transportation, Pipeline and Hazardous Material Safety Administration (PHMSA), Pipeline Location Website (<u>https://www.npms.phmsa.dot.gov/default.htm</u>), October 2017.



Appendix A - Application for Authorization to Use



Application for Authorization to Use

TO: Converse Consultants 717 South Myrtle Avenue Monrovia, California 91016

Project Title & Date:	
Project Address:	

FROM: (Please identify name & address of person/entity applying for permission to use the referenced report.)

Applicant

_____ hereby applies for permission to use

Applicant wishes or needs to use the referenced report because:

Applicant also understands and agrees that the referenced document is a copyrighted document and shall remain the sole property of Converse Consultants. Unauthorized use or copying of the report is strictly prohibited without the express written permission of Converse Consultants. *Applicant* understands and agrees that Converse Consultants may withhold such permission at its sole discretion, or grant such permission upon agreement to Terms and Conditions, such as the payment of a re-use fee, amongst others.

Applicant Signature:	
Applicant Name (print):	
Title:	
Date:	

Appendix B - Property Plans



Figure 1 - Property Location Map

Santa Monica - Malibu Unified School District 2425 16th Street Santa Monica, California Converse Project No. 17-41-135-01





Figure 2 - Property Map Santa Monica - Malibu Unified School District 2425 16th Street Santa Monica, California Converse Project No. 17-41-135-01



Appendix C - Pertinent Property Photographs



Southeast face of auditorium building.



North face of auditorium building.



South face of auditorium building.



View within auditorium building.




View within auditorium building.



View within auditorium building.



View within auditorium building.



View of representative classrooms.

8



View of representative classrooms.

10



View of on-site buildings.



View of locker room.





View of gym.



View of tennis courts.



14

View of office areas.

Appendix D - Supplemental Information

JAMS

2425 16TH ST SANTA MONICA, CA 90405

Inquiry Number: 4974644.7S JUNE 27, 2017

EDR Environmental Lien and AUL Search



6 Armstrong Road, 4th floor Shelton, CT 06484 Toll Free: 800.352.0050 www.edrnet.com

The EDR Environmental Lien Search Report provides results from a search of available current land title records for environmental cleanup liens and other activity and use limitations, such as engineering controls and institutional controls.

A network of professional, trained researchers, following established procedures, uses client supplied address information to:

- search for parcel information and/or legal description;
- search for ownership information;
- research official land title documents recorded at jurisdictional agencies such as recorders' offices, registries of deeds, county clerks' offices, etc.;
- access a copy of the deed;
- search for environmental encumbering instrument(s) associated with the deed;
- provide a copy of any environmental encumbrance(s) based upon a review of key words in the instrument(s) (title, parties involved, and description); and
- provide a copy of the deed or cite documents reviewed.

Thank you for your business. Please contact EDR at 1-800-352-0050 with any questions or comments.

Disclaimer - Copyright and Trademark Notice

This report was prepared for the use of Environmental Data Resources, Inc., and AFX Research, LLC. (AFX) exclusively. This report is neither a guarantee of title, a commitment to insure, or a policy of title insurance. **NO WARRANTY, EXPRESSED OR IMPLIED, IS MADE WHATSOEVER IN CONNECTION WTH THIS REPORT**. Environmental Data Resources, Inc. (EDR) and AFX exclusively specifically disclaim the making of any such warranties, including without limitation, merchantability or fitness for a particular use or purpose. The information contained in this report is retrieved as it is recorded from the various agencies that make it available. The total liability is limited to the fee paid for this report.

Copyright 2016 by Environmental Data Resources, Inc. All rights reserved. Reproduction in any media or format, in whole or in part, of any report or map of Environmental Data Resources, Inc., or its affiliates, is prohibited without prior written permission.

EDR and its logos are trademarks of Environmental Data Resources, Inc. or its affiliates. All other trademarks used herein are the property of their respective owners.

TARGET PROPERTY INFORMATION

ADDRESS

JAMS 2425 16TH ST SANTA MONICA, CA 90405

RESEARCH SOURCE

- Source 1: LOS ANGELES COUNTY RECORDER OF DEEDS
- Source 2: CALIFORNIA ENVIRONMENTAL PROTECTION AGENCY

Source 3: UNITED STATES ENVIRONMENTAL PROTECTION AGENCY

PROPERTY INFORMATION

Deed 1	
Type of Deed:	
Title is vested in:	SANTA MONICA UNIFIED SCHOOL DISTRICT
Title received from:	
Date Executed:	
Date Recorded:	PRIOR TO 1980
Book:	NA
Page:	NA
Volume:	NA
Instrument#:	NA
Docket:	NA
Land Record Comments:	NA
Miscellaneous Comments:	NA

Legal Description: EAST SANTA MONICA LOTS 2,3,4,5,6,13,14, 15,16 AND 17 AND EX OF ST LOTS 1,7,8,9, 10,11,12 AND LOT 18 SANTA MONICA UNIFIED SCHOOL DISTRICT • ~ ~

Current Owner:	SANTA MONICA UNIFIED SCHOOL DISTRICT

Property Identifiers:	4273-024-900

Comments: NA

ENVIRONMENTAL LIEN

Environmental Lien:	Found	Not Found	Х
If Found:			
1st Party:	NA		
2 nd Party:	NA		
Dated:	NA		
Recorded:	NA		
Book:	NA		
Page:	NA		
Docket:	NA		

Volume: NA Instrument #: NA Comments: Miscellaneous:

OTHER ACTIVITY AND USE LIMITATIONS (AULS)

Other AUL's:	Found		Not Found	X
If Found:				
1st Party:		NA		
2 nd Party:		NA		
Dated:		NA		
Recorded:		NA		
Book:		NA		
Page:		NA		
Docket:		NA		
Volume:		NA		
Instrument #:		NA		
Comments:				
Miscellaneous:				
1st Party:		NA		
2 nd Party:		NA		
Dated:				
Recorded:		NA		
Book:		NA		
Page:		NA		
Docket:		NA		
Volume:		NA		
Instrument #:		NA		
Comments:				
Miscellaneous:				

MISCELLANEOUS

Type of Instrument:NONE IDENTIFIED1st Party:2nd Party:Date Recorded:Instrument #:Book:Page:Comments:Instrument #:

DEED EXHIBIT

Appendix E - Historical Information

JAMS 2425 16th Street Santa Monica, CA 90405

Inquiry Number: 4974644.12 June 23, 2017

The EDR Aerial Photo Decade Package



6 Armstrong Road, 4th floor Shelton, CT 06484 Toll Free: 800.352.0050 www.edrnet.com

EDR Aerial Photo Decade Package

Site Name:

Client Name:

JAMS

2425 16th Street Santa Monica, CA 90405 EDR Inquiry # 4974644.12 Converse Consult Inland Empire 10391 Corporate Drive Redlands, CA 92374 Contact: Sue Krobthong



Environmental Data Resources, Inc. (EDR) Aerial Photo Decade Package is a screening tool designed to assist environmental professionals in evaluating potential liability on a target property resulting from past activities. EDR's professional researchers provide digitally reproduced historical aerial photographs, and when available, provide one photo per decade.

Search Results:

	neeunei		
<u>Year</u>	<u>Scale</u>	Details	Source
2012	1"=500'	Flight Year: 2012	USDA/NAIP
2010	1"=500'	Flight Year: 2010	USDA/NAIP
2009	1"=500'	Flight Year: 2009	USDA/NAIP
2005	1"=500'	Flight Year: 2005	USDA/NAIP
2002	1"=500'	Flight Date: June 05, 2002	USDA
1994	1"=500'	Acquisition Date: June 01, 1994	USGS/DOQQ
1989	1"=500'	Flight Date: August 22, 1989	USDA
1981	1"=500'	Flight Date: February 21, 1981	EDR Proprietary Brewster Pacific
1979	1"=500'	Flight Date: May 11, 1979	EDR Proprietary Brewster Pacific
1970	1"=500'	Flight Date: February 17, 1970	EDR Proprietary Brewster Pacific
1967	1"=500'	Flight Date: August 13, 1967	USGS
1964	1"=500'	Flight Date: July 28, 1964	USGS
1952	1"=500'	Flight Date: April 11, 1952	USDA
1947	1"=500'	Flight Date: August 21, 1947	USGS
1938	1"=500'	Flight Date: May 22, 1938	USDA
1928	1"=500'	Flight Date: January 01, 1928	USGS

When delivered electronically by EDR, the aerial photo images included with this report are for ONE TIME USE ONLY. Further reproduction of these aerial photo images is prohibited without permission from EDR. For more information contact your EDR Account Executive.

Disclaimer - Copyright and Trademark Notice

This Report contains certain information obtained from a variety of public and other sources reasonably available to Environmental Data Resources, Inc. It cannot be concluded from this Report that coverage information for the target and surrounding properties does not exist from other sources. NO WARRANTY EXPRESSED OR IMPLIED, IS MADE WHATSOEVER IN CONNECTION WITH THIS REPORT. ENVIRONMENTAL DATA RESOURCES, INC. SPECIFICALLY DISCLAIMS THE MAKING OF ANY SUCH WARRANTIES, INCLUDING WITHOUT LIMITATION, MERCHANTABILITY OR FITNESS FOR A PARTICULAR USE OR PURPOSE. ALL RISK IS ASSUMED BY THE USER. IN NO EVENT SHALL ENVIRONMENTAL DATA RESOURCES, INC. BE LIABLE TO ANYONE, WHETHER ARISING OUT OF ERRORS OR OMISSIONS, NEGLIGENCE, ACCIDENT OR ANY OTHER CAUSE, FOR ANY LOSS OF DAMAGE, INCLUDING, WITHOUT LIMITATION, SPECIAL, INCIDENTAL, CONSEQUENTIAL, OR EXEMPLARY DAMAGES. ANY LIABILITY ON THE PART OF ENVIRONMENTAL DATA RESOURCES, INC. IS STRICTLY LIMITED TO A REFUND OF THE AMOUNT PAID FOR THIS REPORT. Purchaser accepts this Report "AS IS". Any analyses, estimates, ratings, environmental risk levels or risk codes provided in this Report are provided for illustrative purposes only, and are not intended to provide, nor should they be interpreted as providing any facts regarding, or prediction or forecast of, any environmental risk for any property. Only a Phase I Environmental Site Assessment performed by an environmental professional can provide information regarding the environmental risk for any property. Additionally, the information provided in this Report is not to be construed as legal advice.

Copyright 2017 by Environmental Data Resources, Inc. All rights reserved. Reproduction in any media or format, in whole or in part, of any report or map of Environmental Data Resources, Inc., or its affiliates, is prohibited without prior written permission.

EDR and its logos (including Sanborn and Sanborn Map) are trademarks of Environmental Data Resources, Inc. or its affiliates. All other trademarks used herein are the property of their respective owners.

06/23/17

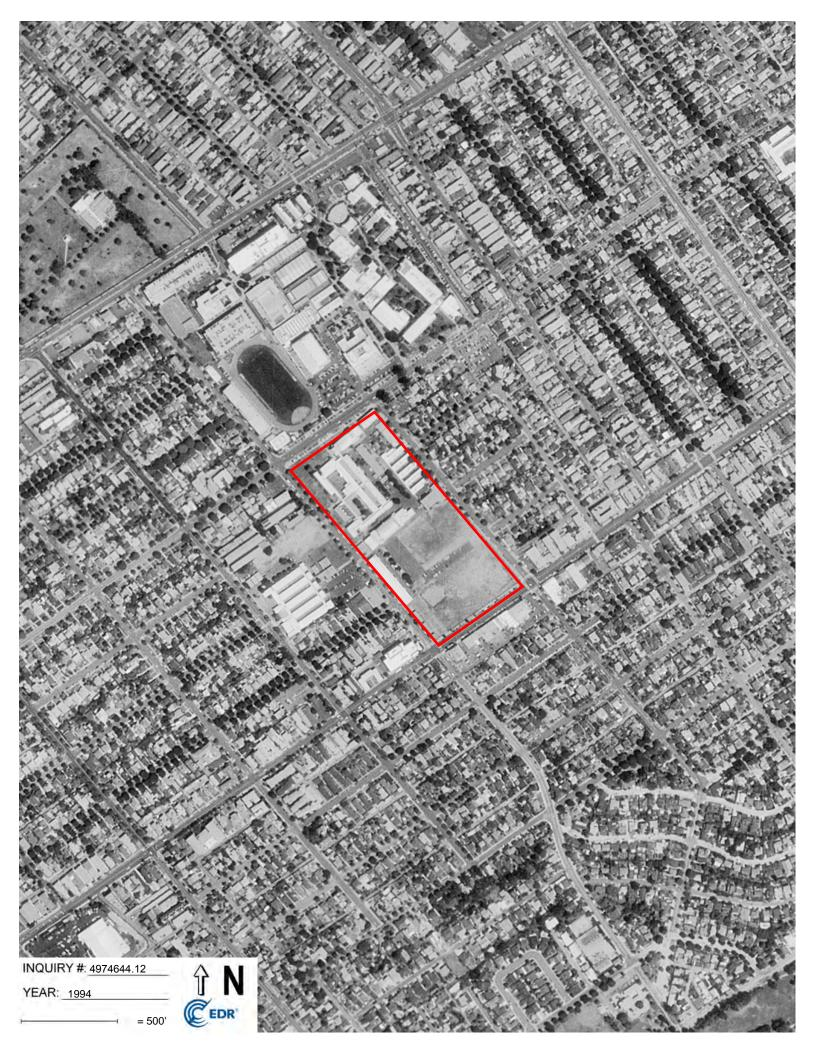




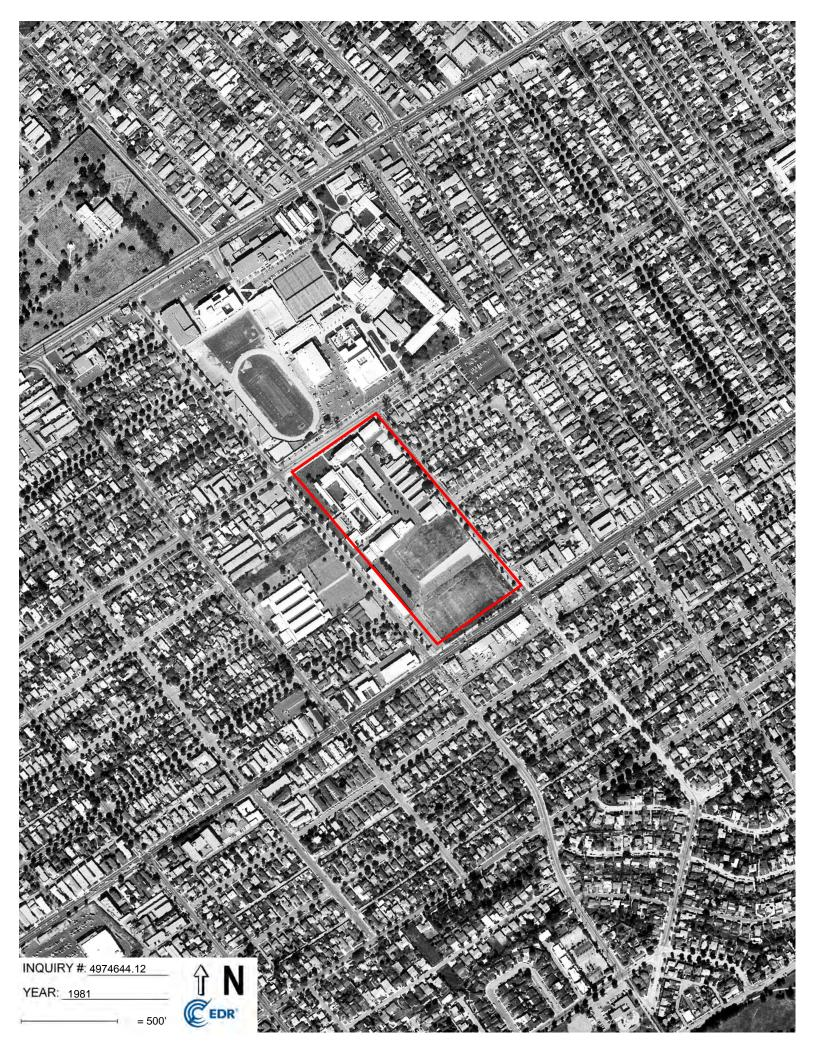


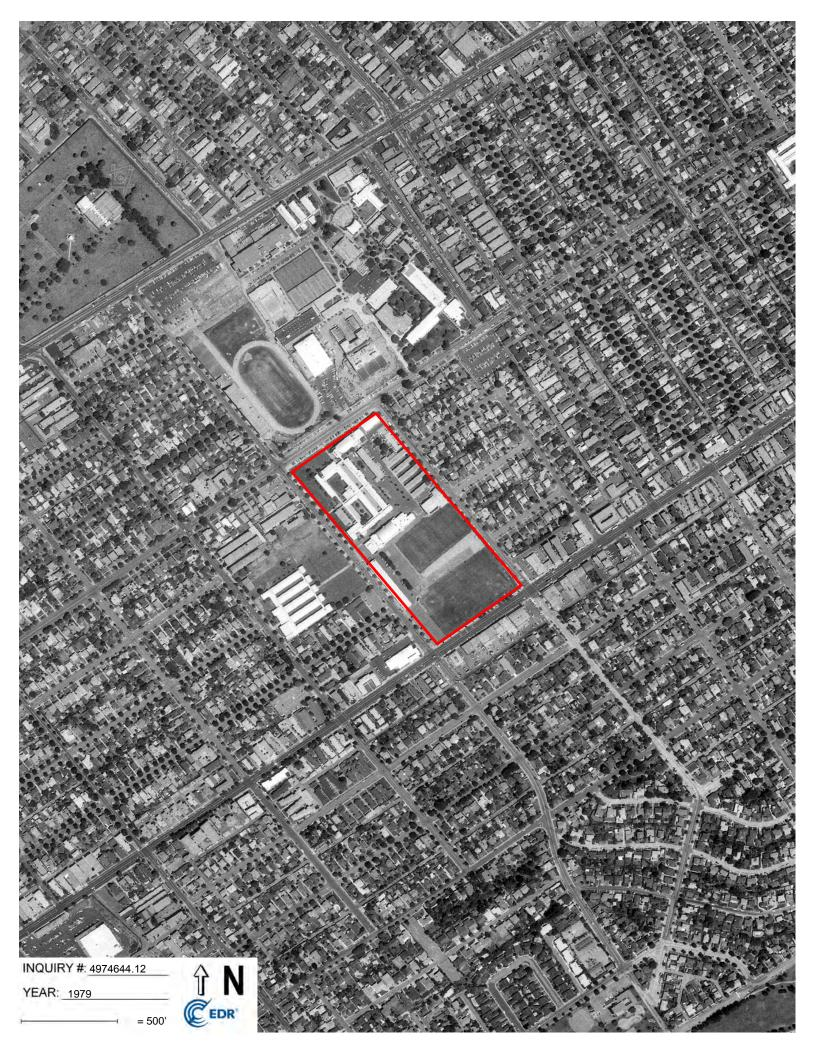


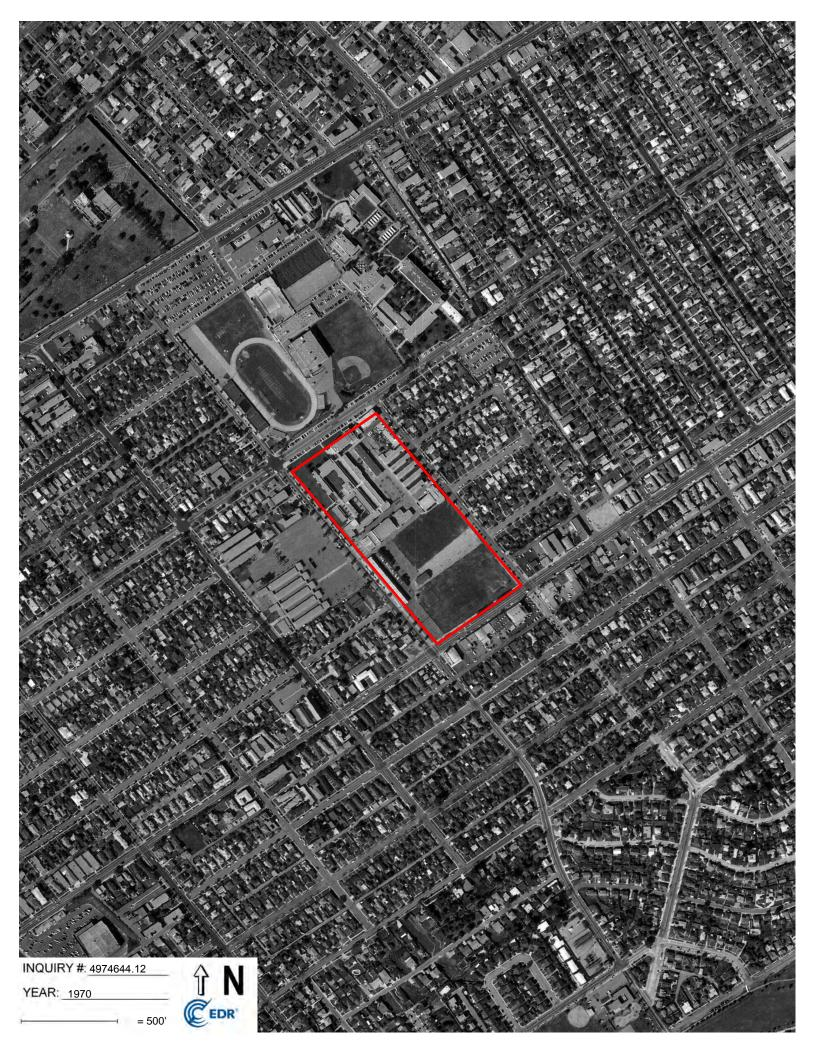




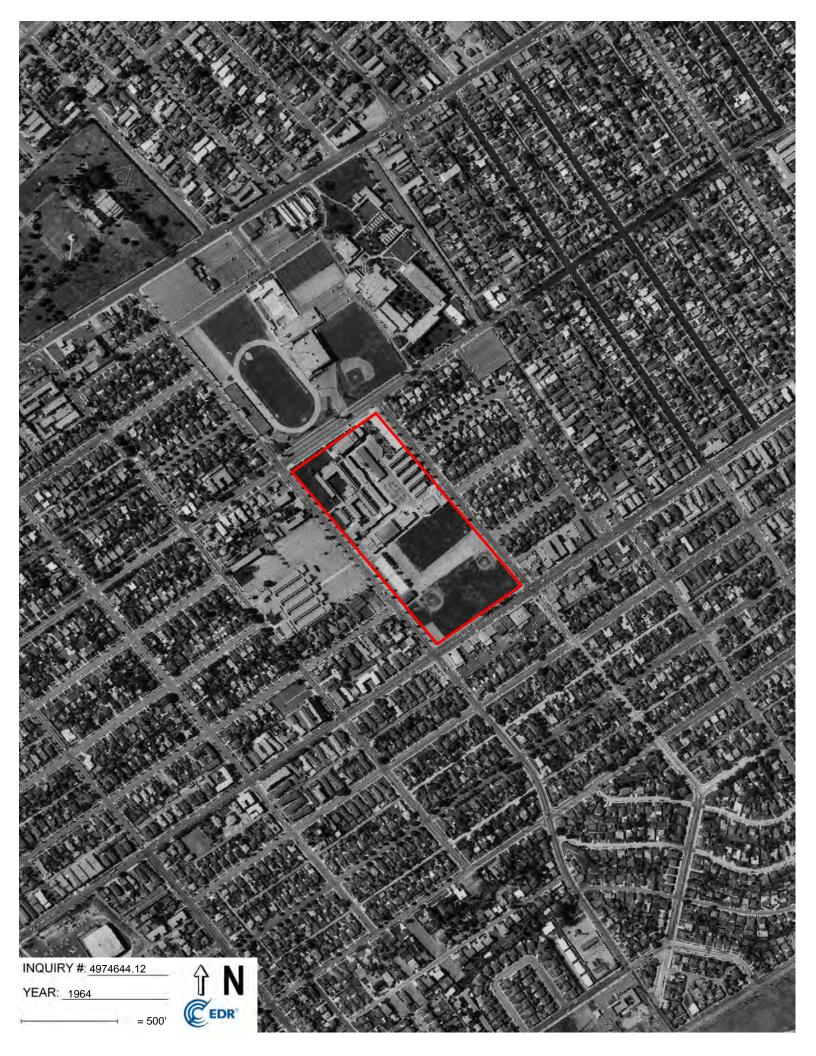







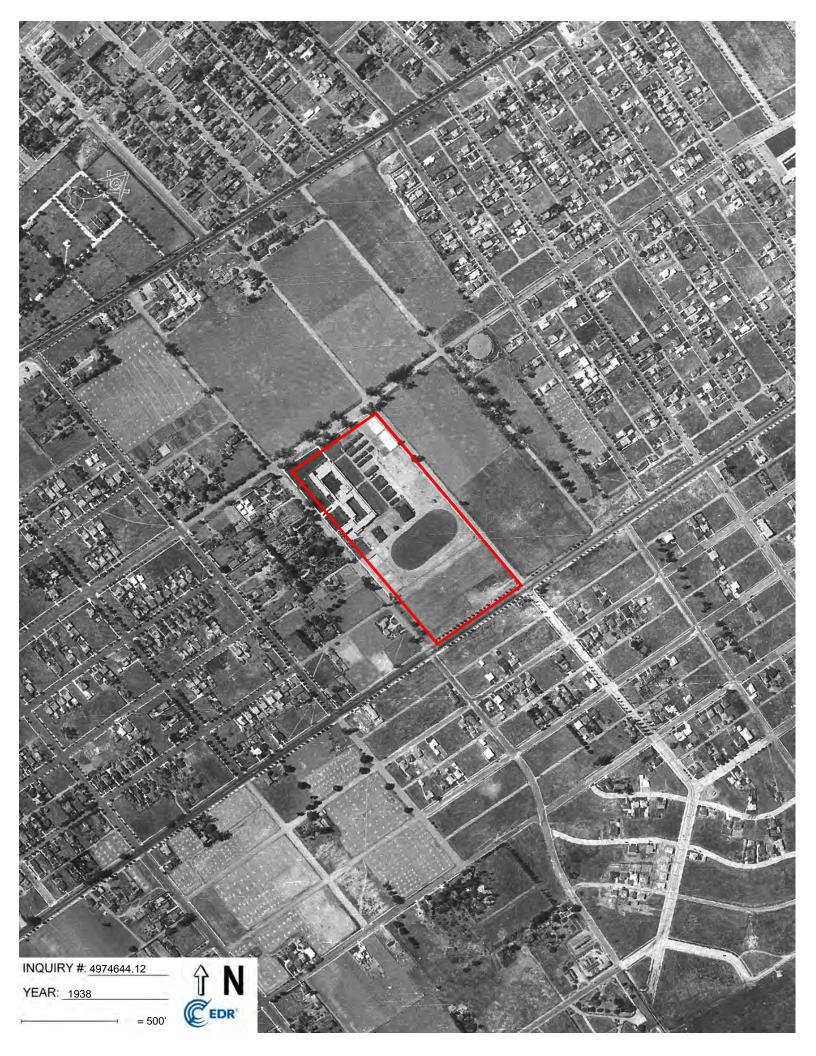















JAMS

2425 16th Street Santa Monica, CA 90405

Inquiry Number: 4974644.5 June 22, 2017

The EDR-City Directory Abstract



6 Armstrong Road Shelton, CT 06484 800.352.0050 www.edrnet.com

TABLE OF CONTENTS

SECTION

Executive Summary

Findings

City Directory Images

Thank you for your business. Please contact EDR at 1-800-352-0050 with any questions or comments.

Disclaimer - Copyright and Trademark Notice

This Report contains certain information obtained from a variety of public and other sources reasonably available to Environmental Data Resources, Inc. It cannot be concluded from this Report that coverage information for the target and surrounding properties does not exist from other sources. NO WARRANTY EXPRESSED OR IMPLIED, IS MADE WHATSOEVER IN CONNECTION WITH THIS REPORT. ENVIRONMENTAL DATA RESOURCES, INC. SPECIFICALLY DISCLAIMS THE MAKING OF ANY SUCH WARRANTIES, INCLUDING WITHOUT LIMITATION, MERCHANTABILITY OR FITNESS FOR A PARTICULAR USE OR PURPOSE. ALL RISK IS ASSUMED BY THE USER. IN NO EVENT SHALL ENVIRONMENTAL DATA RESOURCES, INC. BE LIABLE TO ANYONE, WHETHER ARISING OUT OF ERRORS OR OMISSIONS, NEGLIGENCE, ACCIDENT OR ANY OTHER CAUSE, FOR ANY LOSS OR DAMAGE, INCLUDING. WITHOUT LIMITATION, SPECIAL, INCIDENTAL, CONSEQUENTIAL, OR EXEMPLARY DAMAGES. ANY LIABILITY ON THE PART OF ENVIRONMENTAL DATA RESOURCES, INC. IS STRICTLY LIMITED TO A REFUND OF THE AMOUNT PAID FOR THIS REPORT. Purchaser accepts this Report "AS IS". Any analyses, estimates, ratings, environmental risk levels or risk codes provided in this Report are provided for illustrative purposes only, and are not intended to provide, nor should they be interpreted as providing any facts regarding, or prediction orforecast of, any environmental risk for any property. Only a Phase I Environmental Site Assessment performed by an environmental professional can provide information regarding the environmental risk for any property. Additionally, the information provided in this Report is not to be construed as legal advice.

Copyright 2017 by Environmental Data Resources, Inc. All rights reserved. Reproduction in any media or format, in whole or in part, of any report or map of Environmental Data Resources, Inc. or its affiliates is prohibited without prior written permission.

EDR and its logos (including Sanborn and Sanborn Map) are trademarks of Environmental Data Resources, Inc. or its affiliates. All other trademarks used herein are the property of their respective owners.

EXECUTIVE SUMMARY

DESCRIPTION

Environmental Data Resources, Inc.'s (EDR) City Directory Abstract is a screening tool designed to assist environmental professionals in evaluating potential liability on a target property resulting from past activities. EDR's City Directory Abstract includes a search and abstract of available city directory data. For each address, the directory lists the name of the corresponding occupant at five year intervals.

Business directories including city, cross reference and telephone directories were reviewed, if available, at approximately five year intervals for the years spanning 1920 through 2014. This report compiles information gathered in this review by geocoding the latitude and longitude of properties identified and gathering information about properties within 660 feet of the target property.

A summary of the information obtained is provided in the text of this report.

RECORD SOURCES

EDR's Digital Archive combines historical directory listings from sources such as Cole Information and Dun & Bradstreet. These standard sources of property information complement and enhance each other to provide a more comprehensive report.

EDR is licensed to reproduce certain City Directory works by the copyright holders of those works. The purchaser of this EDR City Directory Report may include it in report(s) delivered to a customer. Reproduction of City Directories without permission of the publisher or licensed vendor may be a violation of copyright.



RESEARCH SUMMARY

The following research sources were consulted in the preparation of this report. An "X" indicates where information was identified in the source and provided in this report.

<u>Year</u>	<u>Source</u>	<u>TP</u>	<u>Adjoining</u>	<u>Text Abstract</u>	Source Image
2014	EDR Digital Archive	-	Х	Х	-
	EDR Digital Archive	Х	х	Х	-
2010	EDR Digital Archive	-	х	Х	-
	EDR Digital Archive	Х	х	Х	-
2006	Haines Co., Inc.	Х	х	Х	-
2004	Haines Company	-	-	-	-
2003	Haines & Company	-	-	-	-
2001	Haines Company, Inc.	-	-	-	-
2000	Haines & Company	Х	х	Х	-
1999	Haines Company	-	-	-	-
1996	GTE	-	-	-	-
1995	Pacific Bell	-	-	-	-

EXECUTIVE SUMMARY

<u>Year</u>	<u>Source</u>	<u>TP</u>	<u>Adjoining</u>	<u>Text Abstract</u>	Source Image
1992	PACIFIC BELL WHITE PAGES	-	-	-	-
1991	Pacific Bell	Х	Х	Х	-
1990	PACIFIC BELL WHITE PAGES	-	-	-	-
1986	Pacific Bell	-	Х	Х	-
1985	Pacific Bell	Х	Х	Х	-
1981	Pacific Telephone	-	-	-	-
980	Pacific Telephone	Х	х	Х	-
1976	Pacific Telephone	-	х	Х	-
1975	Pacific Telephone	Х	Х	Х	-
1972	R. L. Polk & Co.	-	-	-	-
1971	R. L. Polk & Co.	-	-	-	-
970	Pacific Telephone	Х	Х	Х	-
969	Pacific Telephone	-	-	-	-
967	Pacific Telephone	-	Х	Х	-
966	Pacific Telephone	-	-	-	-
965	Pacific Telephone	Х	Х	Х	-
964	Pacific Telephone	-	Х	Х	-
963	Pacific Telephone	-	-	-	-
962	Pacific Telephone	Х	Х	Х	-
961	R. L. Polk & Co.	-	-	-	-
960	Pacific Telephone	-	-	-	-
958	Pacific Telephone	Х	Х	Х	-
957	Pacific Telephone	-	Х	Х	-
956	Pacific Telephone	-	-	-	-
955	R. L. Polk & Co.	-	-	-	-
954	R. L. Polk & Co.	Х	Х	Х	-
952	Los Angeles Directory Co.	-	-	-	-
951	Pacific Telephone & Telegraph Co.	-	Х	Х	-
950	Pacific Telephone	-	Х	Х	-
949	Los Angeles Directory Co.	-	-	-	-
948	Los Angeles Directory Co.	-	Х	Х	-
947	Pacific Directory Co.	-	-	-	-
946	Southern California Telephone Co	-	-	-	-
945	R. L. Polk & Co.	-	-	-	-
944	R. L. Polk & Co.	-	-	-	-
942	Los Angeles Directory Co.	-	-	-	-
940	Los Angeles Directory Co.	-	Х	Х	-
939	Los Angeles Directory Co.	-	-	-	-
938	Los Angeles Directory Company Publishers	-	-	-	-
937	Los Angeles Directory Co.	-	-	-	-
936	Los Angeles Directory Co.	-	х	Х	-
935	Los Angeles Directory Co.	-	-	-	-

EXECUTIVE SUMMARY

<u>Year</u>	Source	<u>TP</u>	<u>Adjoining</u>	<u>Text Abstract</u>	<u>Source Image</u>
1934	Los Angeles Directory Co.	-	-	-	-
1933	Los Angeles Directory Co.	-	х	Х	-
1932	Los Angeles Directory Co.	-	-	-	-
1931	TRIBUNE-NEWS PUBLISHING CO.	-	-	-	-
1930	Los Angeles Directory Co.	-	-	-	-
1929	Los Angeles Directory Co.	-	-	-	-
1928	Los Angeles Directory Co.	-	х	Х	-
1927	Los Angeles Directory Co.	-	-	-	-
1926	Los Angeles Directory Co.	-	-	-	-
1925	Los Angeles Directory Co.	-	-	-	-
1924	Los Angeles Directory Co.	-	х	Х	-
1923	Los Angeles Directory Co.	-	-	-	-
1921	Los Angeles Directory Co.	-	-	-	-
1920	Los Angeles Directory Co.	-	-	-	-

TARGET PROPERTY INFORMATION

ADDRESS

2425 16th Street Santa Monica, CA 90405

FINDINGS DETAIL

Target Property research detail.

<u>16th St</u>

2425 16th St

<u>Year</u>	<u>Uses</u>	<u>Source</u>
2014	PTAC JOHN ADAMS MIDDLE SCHOOL	EDR Digital Archive
	SANTA MONICA SCIENCE MAGNET	EDR Digital Archive
	SANTA MONICA-MALIBU UNFD SCHL	EDR Digital Archive
2010	BEST ELECTRIC	EDR Digital Archive
	PTAC JOHN ADAMS MIDDLE SCHOOL	EDR Digital Archive
	SANTA MONICA SCIENCE MAGNET	EDR Digital Archive
	SANTA MONICA-MALIBU UNFD SCHL	EDR Digital Archive

<u>16TH ST</u>

2425 16TH ST

<u>Year</u>	<u>Uses</u>	<u>Source</u>
2006	JOHN ADAMS	Haines Co., Inc.
	MIDDLE SCHOOL	Haines Co., Inc.
	SNTAMNCA MALIBU	Haines Co., Inc.
	UNFD SC DIST	Haines Co., Inc.
2000	CRANE Sandra	Haines & Company
	JOHN ADAMS MIDDLE SCHOOL	Haines & Company
	SNTA MNCA MLBU SC J ADAMS MID	Haines & Company
1991	Computer Access Center	Pacific Bell
	Computer Access Floor Systems Inc	Pacific Bell
	COMPUTERACCESS CENTER	Pacific Bell
	John Adams Middle School	Pacific Bell
	JOHNADAMSMIDDLESCHOOL	Pacific Bell
	Santa Monica Municipal Cable	Pacific Bell
1985	SANTA MONICA MUNICIPAL CABLE	Pacific Bell

<u>Year</u>	<u>Uses</u>	<u>Source</u>
1985	SANTA MONICA-MAUBU UNIFIED SCHOOL DISTRICT JUNIOR HIGH SCHOOLS	Pacific Bell
	SPECIAL EDUCATION RESOURCE NETWORK	Pacific Bell
1980	Adams John Junior High School	Pacific Telephone
	KCRW FM	Pacific Telephone
1975	KCRWFM	Pacific Telephone
1970	SANTA MONICA UNIFIED SCHOOL DISTRICT	Pacific Telephone
1965	SANTA MONICA UNIFIED SCHOOL DISTRICT BOARD OF EDUCATION ADMIN OFCS	Pacific Telephone
1962	SANTA MONICA UNIFIED SCHOOL DISTRICT	Pacific Telephone
1958	SANTA MONICA UNIFIED SCHOOL DISTRICT SANTA MONICA CITY COLLEGE	Pacific Telephone
1954	SANTA MONICA UNIFIED SCHOOL DISTRICT	R. L. Polk & Co.

ADJOINING PROPERTY DETAIL

The following Adjoining Property addresses were researched for this report. Detailed findings are provided for each address.

<u>14TH ST</u>

2323 14TH ST

<u>Year</u>	<u>Uses</u>	<u>Source</u>
1970	DELAMETER AVALON	Pacific Telephone
1965	WILSON W C	Pacific Telephone
	JEFFORDS BISHOP J	Pacific Telephone
1962	CLARIK WINNETKA GLEN	Pacific Telephone
	LEARD E L	Pacific Telephone

2335 14TH ST

<u>Year</u>	<u>Uses</u>	<u>Source</u>
1948	Myers V W	Los Angeles Directory Co.
1940	Roberts T E	Los Angeles Directory Co.
1936	VACANT	Los Angeles Directory Co.
1933	Lenz J R	Los Angeles Directory Co.
1928	Welsh A P	Los Angeles Directory Co.

2345 14TH ST

<u>Year</u>	<u>Uses</u>	<u>Source</u>
1948	Ifland W E	Los Angeles Directory Co.
1940	Montgomery C L Mrs	Los Angeles Directory Co.
	Curtis A M NMrs	Los Angeles Directory Co.
1936	MONTGOMERY C L MRS (O)	Los Angeles Directory Co.
	CURTIS H L	Los Angeles Directory Co.
1933	Kendall Inez Mrs	Los Angeles Directory Co.
1928	Simpson J C	Los Angeles Directory Co.

<u>Year</u>	<u>Uses</u>	<u>Source</u>
1940	ONEerritt Patk	Los Angeles Directory Co.
1936	CARNEY O F	Los Angeles Directory Co.
1933	Riles T P	Los Angeles Directory Co.
1928	Hazlett C W	Los Angeles Directory Co.

<u>14th St</u>

2401 14th St

<u>Year</u>	<u>Uses</u>	<u>Source</u>
2014	ROGERS SCHOOL AGE PROGRAM	EDR Digital Archive
	PTA CA CNGR PRENTS WILL ROGERS	EDR Digital Archive
	SANTA MONICA-MALIBU UNFD SCHL	EDR Digital Archive
2010	ROGERS SCHOOL AGE PROGRAM	EDR Digital Archive
	PTA CA CNGR PRENTS WILL ROGERS	EDR Digital Archive
	SANTA MONICA-MALIBU UNFD SCHL	EDR Digital Archive
	EL NIDO SVCS WILL RODGERS	EDR Digital Archive

<u>14TH ST</u>

<u>Year</u>	<u>Uses</u>	<u>Source</u>
2006	ZATZKIS Mart	Haines Co., Inc.
	ELNIDO SERVICES	Haines Co., Inc.
	ROGERS SCHOOL	Haines Co., Inc.
	AGE PROGRAM	Haines Co., Inc.
	SNTA MNCA MALIBU	Haines Co., Inc.
	UNFD SC DIST	Haines Co., Inc.
	WILL ROGERS	Haines Co., Inc.
	ELEMENTARY	Haines Co., Inc.
	SCHOOL	Haines Co., Inc.
	WILL ROGERS	Haines Co., Inc.
	ELEMENTARY	Haines Co., Inc.
	SCHOOL	Haines Co., Inc.
2000	EL NIDO SERVICES	Haines & Company
	ROGERS SCHOOL AGE PROGRAM	Haines & Company
	SNTA MNCA MLBU SC ROGERS ELM	Haines & Company
	WILL ROGERS ELEM SC	Haines & Company
	WILL ROGERS ELEM SC SCHLGE STE	Haines & Company
1991	Will Rogers Elementary School	Pacific Bell
	Schoolage Site 4525088	Pacific Bell
	WILL ROGERS ELEMENTARY SCHOOL	Pacific Bell
1985	ROGERS WILL SCHOOL	Pacific Bell
	SANTA MONICA-MAUBU UNIFIED SCHOOL DISTRICT CHILDREN S CENTERS & EXTENDED DA	Pacific Bell

<u>Year</u>	<u>Uses</u>	<u>Source</u>
1985	SANTA MONICA-MAUBU UNIFIED SCHOOL DISTRICT ELEMENTARY SCHOOLS	Pacific Bell
1980	Rogers Will School	Pacific Telephone
	Rogers Will School	Pacific Telephone
1970	ROGERS WILL SCHOOL	Pacific Telephone
	SANTA MONICA UNIFIED SCHOOL DISTRICT	Pacific Telephone
1965	ROGERS WILL SCHOOL	Pacific Telephone
	SANTA MONICA UNIFIED SCHOOL DISTRICT BOARD OF EDUCATION ADMIN OFCS	Pacific Telephone
1962	SANTA MONICA UNIFIED SCHOOL DISTRICT	Pacific Telephone
	ROGERS WILL SCHOOL	Pacific Telephone
1958	SANTA MONICA UNIFIED SCHOOL DISTRICT SANTA MONICA CITY COLLEGE	Pacific Telephone
1954	Rogers Will Sch	R. L. Polk & Co.
	SANTA MONICA UNIFIED SCHOOL DISTRICT	R. L. Polk & Co.

2425 14TH ST

<u>Year</u>	<u>Uses</u>	<u>Source</u>
1948	Butler E M Mrs	Los Angeles Directory Co.
1940	Scott L A	Los Angeles Directory Co.
1936	RENEAU J A	Los Angeles Directory Co.
1933	Wheelock F M	Los Angeles Directory Co.
1928	Jones W L	Los Angeles Directory Co.
	Maple	Los Angeles Directory Co.

2427 14TH ST

<u>Year</u>	<u>Uses</u>	<u>Source</u>
1976	CONSOLIDATED PAPER SUPPLY CO	Pacific Telephone
1967	CONSOLIDATED PAPER SUPPLY CO	Pacific Telephone

<u>Year</u>	<u>Uses</u>	<u>Source</u>
2006	a GULIHUR Cecily	Haines Co., Inc.
1980	Nolan Wm	Pacific Telephone
1970	REEVE ELIZABETH J	Pacific Telephone
1965	REEVE ELIZABETH J	Pacific Telephone

<u>Year</u>	<u>Uses</u>
1962	REEVE ELIZABETH J
1958	REEVE ELIZABETH J R
1954	Chester Mary F Mrs EX
	REEVE ELIZABETH J R
1948	Chester F M Mrs

2437 14TH ST

<u>Uses</u>

<u>Year</u>

Pacific Telephone

Source

Pacific Telephone R. L. Polk & Co. R. L. Polk & Co. Los Angeles Directory Co.

<u>Source</u>

2006	a MIYA Dean	Haines Co., Inc.
2000	CHAMBERS Laura	Haines & Company
1976	Cartage Service Company	Pacific Telephone
	ICS	Pacific Telephone
	IMEX	Pacific Telephone
	Import Export Shippers Coop Imex	Pacific Telephone
	Interstate Consolidation Service Inc	Pacific Telephone
	Velcon	Pacific Telephone
1970	DORRLAN JACK I	Pacific Telephone
1965	DORRIAN JACK I	Pacific Telephone
1962	DORRIAN JACL I	Pacific Telephone
1958	ORRIAN JACK I	Pacific Telephone
1954	Mc Mahon Frank J EX	R. L. Polk & Co.
	MCMAHON FRANK J	R. L. Polk & Co.
1948	Stewart Jessie F	Los Angeles Directory

2440 14TH ST

<u>Year</u> <u>Uses</u> 1976 H & M INDUSTRIAL WIPING CO

2441 14TH ST

<u>Year</u>	<u>Uses</u>
2006	a GERBASI Suzanne
2000	AMATO Jesus
	X MAPLE
1991	Amato Jesus
	AMATO JESUS
1985	AMATO JESUS
1980	Amalo Jesus
1975	AMATO JESUS
1965	HOFSTETTER ABE

Co.

<u>Source</u>

Pacific Telephone

<u>Source</u>

Haines Co., Inc. Haines & Company Haines & Company Pacific Bell Pacific Bell Pacific Bell Pacific Telephone Pacific Telephone Pacific Telephone

<u>Year</u>	<u>Uses</u>
1962	DE CAMP WAITER B
1954	PARTEN RUTH R
	Parten Paul W EX
1948	Parten P W
2505 14TH	IST
<u>Year</u>	<u>Uses</u>
2006	No Current Listing
2000	LACKEY William
1980	Allen Steve
	Goldman Paul K
	Hughes Troy
	Me Donald Chuck
1975	HARPER LYLE
1970	HOWARD ELSIEG
	SHAVER JERRY L
	OLSON MELVIN L
1962	WEST EDNA A DR
1958	CABALLEROJAS B
1954	GUDAL PAUL G
	STEINICH RITA A MRS
	a Gudal Paul G EX
	b Martin Thos R EX
	c Stoinich Al B EX
1948	Elizey F P
	Olsen D W
	Harris R T

<u>Source</u>

Pacific Telephone R. L. Polk & Co. R. L. Polk & Co. Los Angeles Directory Co.

<u>Source</u>

Haines Co., Inc.
Haines & Company
Pacific Telephone
R. L. Polk & Co.
Los Angeles Directory Co.
Los Angeles Directory Co.
Los Angeles Directory Co.

<u>Year</u>	<u>Uses</u>	<u>Source</u>
1962	MIKLSELSON DONALD	Pacific Telephone
1958	EGERTSON PAUL	Pacific Telephone
1954	Davidson David A EX	R. L. Polk & Co.
	HOULE EARL L	R. L. Polk & Co.
1948	Anderson F W	Los Angeles Directory Co.
1940	Maher J H	Los Angeles Directory Co.
1936	VACANT	Los Angeles Directory Co.
1933	Penner W A	Los Angeles Directory Co.
1928	Mc Nair W E	Los Angeles Directory Co.

2508 14TH ST

<u>Year</u>	<u>Uses</u>
1954	FULKERSON DELBERT R
	Fulkerson Delbert R EX
1948	Burns P S
1940	King Pekrl Mrs
1936	VACANT
1933	Teele M A
1928	Morse E S

2511 14TH ST

<u>Year</u>	<u>Uses</u>
2006	No Current Listing
2000	LACKEY William
1975	DUBOIS JIM
	AYERS JOS
1970	AYERS JOS S
1965	MAXIE JAS H
	AYERS JOS S
1962	AYERS JOS S
	NOLL SILVENA R
1958	GRANT BRUCE
	TAYLOR ILEANA C
1954	a Gregory Lawrence E EX
	MITCHELL HOWARD
	c Woodard Ceo D EX
	b Ford Robt W EX
1948	Grant G G
	Gallagher J P
	Buchan Thos

2505A 14TH ST

<u>Year</u>	<u>Uses</u>

1958 PORTER EDW M

2505B 14TH ST

<u>Year</u>	<u>Uses</u>
1958	MLCGONAGILL GUY DYER
1954	JORDAN JAS L

<u>Source</u>

R. L. Polk & Co.
R. L. Polk & Co.
Los Angeles Directory Co.

<u>Source</u>

Haines Co., Inc. Haines & Company Pacific Telephone R. L. Polk & Co. Los Angeles Directory Co. Los Angeles Directory Co. Los Angeles Directory Co.

<u>Source</u>

Pacific Telephone

<u>Source</u>

Pacific Telephone R. L. Polk & Co.

2511C 14TH ST

<u>Year</u>	<u>Uses</u>	<u>Source</u>
1954	WOODARD GEO D	R. L. Polk & C

<u>16TH</u>

2421 16TH		
<u>Year</u>	<u>Uses</u>	<u>Source</u>
1986	BODY LIGHT INC	Pacific Bell

<u>16TH ST</u>

2304 16TH ST

<u>Year</u>	Uses	<u>Source</u>
1958	MLCELROY D	Pacific Telephone
1954	LA FEVER GEO	R. L. Polk & Co.
1948	Busio Filippo	Los Angeles Directory Co.
1940	ABosio Filippo	Los Angeles Directory Co.
	1/2 Rowe Wim	Los Angeles Directory Co.
1936	BOSIO FILIPPO (O)	Los Angeles Directory Co.
1933	Boseo Filippo	Los Angeles Directory Co.
	Tardito Peter	Los Angeles Directory Co.
1928	Bosio Philip	Los Angeles Directory Co.

2306 16TH ST

<u>Year</u>	<u>Uses</u>	<u>Source</u>
1958	SMITH DANI E	Pacific Telephone
1948	Harris G L	Los Angeles Directory Co.

2311 16TH ST

<u>Year</u>	<u>Uses</u>
1976	Marcia Ceramics Of Calif Inc

2316 16TH ST

<u>Year</u>	<u>Uses</u>
1985	BERCOVICI DAVID A

<u>16th St</u>

2318 16th St

<u>Year</u>	<u>Uses</u>
2014	RISSER PHYSICAL THERAPY

Co.

<u>Source</u>

<u>Source</u> Pacific Bell

<u>Source</u>

EDR Digital Archive

Pacific Telephone

<u>Year</u><u>Uses</u>

2010 RISSER PHYSICAL THERAPY

<u>Source</u>

EDR Digital Archive

<u>16TH ST</u>

2318 16TH ST

2318 16 <u>Year</u>	<u>Uses</u>	<u>Source</u>
2006	KIMYoung	Haines Co., Inc.
	LOPEZSerafin	Haines Co., Inc.
	PERDUE RICKY	Haines Co., Inc.
	RISSER Sydney	Haines Co., Inc.
	Vi GILCrisina	Haines Co., Inc.
2000	BENTZ David	Haines & Company
	ZEPEDA Renan	Haines & Company
1991	Beaman Ellen	Pacific Bell
	Beaman J SANTA MONICA 4526363	Pacific Bell
	Blank J	Pacific Bell
	Blank Jas&Marcia CULVER CITY 3985744	Pacific Bell
	Blank Jas & Marcla CULVER CITY 3986044	Pacific Bell
	Blank Julie WESTLOS ANGELES 4707951	Pacific Bell
	Fnjdenfeid K	Pacific Bell
	Fneh Stephen W Ph D SANTA MONICA 3963083	Pacific Bell
	Hill Eston	Pacific Bell
	HII Elvera SANTA MONICA 8280942	Pacific Bell
	Hil JKnable	Pacific Bell
	Hi IIJL SANTA MONICA 8286863	Pacific Bell
	Hill J Murray LOS ANGELES	Pacific Bell
	Hill Jack Ceramic & Terrazzo Tiling 4735962	Pacific Bell
	Jensen LR	Pacific Bell
	Jensen L	Pacific Bell
	Lee Shelly	Pacific Bell
	Witoszynski Jas	Pacific Bell
	HILJKNABLE	Pacific Bell
	JENSENLR	Pacific Bell
	LEESHELLY	Pacific Bell
	WLTOSZYNSKIJAS	Pacific Bell
	BEAMANELLEN	Pacific Bell

<u>Year</u>	<u>Uses</u>	<u>Source</u>
1991	BLANKJ	Pacific Bell
	FNJDENFEIDK	Pacific Bell
	HILL ESTON	Pacific Bell
1985	BEAMAN ELLEN	Pacific Bell
	DUPREY M	Pacific Bell
	FRUDENFELD KNISTY	Pacific Bell
	HERRMANN TERRY	Pacific Bell
	JENSEN LR	Pacific Bell
	KNABLE J	Pacific Bell
	LEM M	Pacific Bell
	MACLAURIE ALEXANDER B JR	Pacific Bell
	MATSUMOTO DON	Pacific Bell
1980	Duprey Mary	Pacific Telephone
	Knable J	Pacific Telephone
	Mac Laurie Alexander	Pacific Telephone
	Weed C I	Pacific Telephone
1975	HEBER WILHELM K	Pacific Telephone
1970	HEBER WILHELM K	Pacific Telephone
1965	COLE JEAN	Pacific Telephone
1954	SORENSEN RAY B	R. L. Polk & Co.
1948	Moore S W	Los Angeles Directory Co.
1940	Moore S W	Los Angeles Directory Co.
1936	MOORE S W (O)	Los Angeles Directory Co.

<u>16th St</u>

2326 16th St

<u>Year</u>	<u>Uses</u>	<u>Source</u>
2014	TMG PRODUCTIONS	EDR Digital Archive
	BOUZAGLO MAURICE	EDR Digital Archive
2010	BOUZAGLO MAURICE	EDR Digital Archive
	TMG PRODUCTIONS	EDR Digital Archive

<u>16TH ST</u>

2326 16TH ST

<u>Year</u>	<u>Uses</u>
2006	A BOUZAGLO Maurice
	WHITE Alex

<u>Source</u>

Haines Co., Inc. Haines Co., Inc.

<u>Year</u>	<u>Uses</u>	<u>Source</u>
2000	APARTMENTS BOUZAGLO Maurice	Haines & Company
	CODY Nicholas	Haines & Company
	HOWARD Bonnie	Haines & Company
	HOWARD David	Haines & Company
	MAGNONE Marcy	Haines & Company
	PRENDER GAST Christopher	Haines & Company
	X MAPLE	Haines & Company
1991	Aurora Produce Co	Pacific Bell
	Chano Helen A & Felipe D	Pacific Bell
	Chanocit V WESTLOS ANGELES 0240300	Pacific Bell
	Chanoleszen N SANTA MONICA 4509589	Pacific Bell
	Di Carlo John	Pacific Bell
	Lockhart Jas	Pacific Bell
	Weed Cynthia	Pacific Bell
	AURORA PRODUCE CO	Pacific Bell
	CHANO HELEN A & FELIPE D	Pacific Bell
	DICARLOJOHN	Pacific Bell
	LOCKHARTJAS	Pacific Bell
	WEED CYNTHIA	Pacific Bell
1985	DI CARLO JOHN	Pacific Bell
	WEED CYNTHIA	Pacific Bell
	WELCHMAN C N	Pacific Bell
	CHANO HELEN A & FELIPE B	Pacific Bell
1980	Chano Helen A & Felipe B	Pacific Telephone
	Di Carlo John	Pacific Telephone
	Hill Brian L	Pacific Telephone
	Welchman C N	Pacific Telephone
1975	MAY MITCHELL	Pacific Telephone
	NEWNS LAN	Pacific Telephone
	ONEAL PEGGY G	Pacific Telephone
	KUHLES KEN	Pacific Telephone
	MATSUNAGA T	Pacific Telephone
	PHCD	Pacific Telephone
1970	BLUTH IF	Pacific Telephone
	CALLAHAN JEANNETTE	Pacific Telephone
	CALLAHAN ROGER	Pacific Telephone
	CURTIS ELEANOR C	Pacific Telephone
	DONE JOE	Pacific Telephone

<u>Year</u>	<u>Uses</u>	<u>Source</u>
1970	PLATE C	Pacific Telep
	JENNINGS MIKE	Pacific Telep
1965	BLUTH L F	Pacific Telep
	DELAMETER AVALON	Pacific Telep
	GRAMPP EDGAR	Pacific Telep
	GRANT BRUCE	Pacific Telep
	JOYCE SAMI J	Pacific Telep
	LEE KENNETH L	Pacific Telep
	MATSUNAGA TOMIKO	Pacific Telep
	PLATE C	Pacific Telep
1962	BLUTH L F	Pacific Telep
	CROUCH ANITA R	Pacific Telep
	DERBOGHOSSIUAN JACK	Pacific Telep
	MCCULLOUGH E	Pacific Telep
	PLATE C	Pacific Telep
	RASMUSSEN NANCY	Pacific Telep
1958	ILUTH L F	Pacific Telep
	CLAYSON H	Pacific Telep
	FISHER GEO H	Pacific Telep
	MARRIAGE DONALD	Pacific Telep
	RIVARD URSULA	Pacific Telep
	SORENSEN RAY B	Pacific Telep
	SUTTON VIRGINIA	Pacific Telep

2360 16TH ST

<u>Year</u>	<u>Uses</u>	<u>Source</u>
1948	Keplinger R G	Los Angeles Dire
1940	Austin Harold	Los Angeles Dire
	1/2 Keplinger H G	Los Angeles Dire
1936	KEPLINGER R A MRS (O)	Los Angeles Dire
1933	Keplinger R A Mrs	Los Angeles Dire
1928	Gordon E E	Los Angeles Dire
0004 4CT		

2361 16TH ST

<u>Year</u>	<u>Uses</u>	<u>Sou</u>
1948	Adams John Junior High School	Los A
1940	Adams John N Junior High School	Los A

phone phone

rectory Co. rectory Co. rectory Co. rectory Co. rectory Co. rectory Co.

<u>ırce</u>

Angeles Directory Co. Angeles Directory Co.

2402 16TH ST

<u>Year</u>	<u>Uses</u>	<u>Source</u>
1948	Mills M L Mrs	Los Angeles Directory Co.
1940	Bell Vaughn	Los Angeles Directory Co.
1936	MILLS M L MRS (O)	Los Angeles Directory Co.
1933	Mills M L Mrs	Los Angeles Directory Co.
1928	Bell I E	Los Angeles Directory Co.

2421 16TH ST

<u>Year</u>	<u>Uses</u>	<u>Source</u>
1976	R Provisions Co	Pacific Telephone
	T B L Freightlines Inc	Pacific Telephone
	Cudahy Foods Co	Pacific Telephone

2424 16TH ST

<u>Year</u>	<u>Uses</u>	<u>Source</u>
1948	Kemp T B	Los Angeles Directory Co.
1940	Blackwell JF	Los Angeles Directory Co.
1936	SMITH O E	Los Angeles Directory Co.
1933	Morgan Mina Mrs	Los Angeles Directory Co.
1928	Maple	Los Angeles Directory Co.
	Stafford R A	Los Angeles Directory Co.

2430 16TH ST

<u>Year</u>	<u>Uses</u>	<u>Source</u>
2000	OCEAN PARK CHILDRENS CENTER	Haines & Company
	SNTA MNCA MLBU SC PRE & CHLD CRE	Haines & Company

<u>16th St</u>

2441 16th St

<u>Year</u>	<u>Uses</u>
2010	DREYFUSS CONTRUCTION

<u>16TH ST</u>

2502 16TH ST

<u>Year</u>	<u>Uses</u>	<u>Source</u>
2006	010	Haines Co., Inc.
2000	ERWIN John Chandos	Haines & Company

\$

~

<u>Source</u>

EDR Digital Archive

Los Angeles Directory Co.
Los Angeles Directory Co.

<u>Year</u>	<u>Uses</u>	<u>Source</u>
2000	SCHIFFER Edward	Haines & Company
1991	Bartholomew Ethei M	Pacific Bell
	Bartholomew J 8368382	Pacific Bell
	Bartholomew Jas&Zena LOS ANGELES 4440088	Pacific Bell
	BARTHOLOMEW ETHEIM	Pacific Bell
1985	BARTHOLOMEW ETHEL M	Pacific Bell
1980	Burtholomew Ethel hi	Pacific Telephone
1975	BARTHOLOMEW ETHEL M	Pacific Telephone
1970	BARTHOLOMEW ETHEL M	Pacific Telephone
	KELLEY MORRIS	Pacific Telephone
1965	BARTHOLOMEW ETHEL M	Pacific Telephone
1962	BARTHOLOMEW ETHEL NI	Pacific Telephone
1958	BARTHOLOMEW ETHEL M	Pacific Telephone
1948	Drisko Windsor	Los Angeles Directory
1940	Ci Drisko Windsor	Los Angeles Directory
1936	DRISKO WINDSOR (O)	Los Angeles Directory
1933	Drisko Windsor	Los Angeles Directory
1928	Drisko Windsor	Los Angeles Directory (

2505 16TH ST

<u>Year</u> <u>Uses</u> 1965 TUTWILER SUSIE P

2506 16TH ST

<u>Year</u>	<u>Uses</u>
2006	No Current Listing
2000	XXXX
1991	Mc Dermott Robt F
	MCDERMOTTROBTF
1985	TERANISHI KENT
	PROCTOR JIM
	ME DERMOTT ROBT F
1980	Proctor Jim
	Mc Dermott Robt F
1975	CUSTER BRUCE R
1965	BIAGI ARTHUR
	PEED JAS A
1962	PEED JAS A

Co. Co. Co. Co. Co.

<u>Source</u>

Pacific Telephone

<u>Source</u>

Haines Co., Inc. Haines & Company Pacific Bell Pacific Bell Pacific Bell Pacific Bell Pacific Bell Pacific Telephone Pacific Telephone Pacific Telephone Pacific Telephone Pacific Telephone Pacific Telephone

<u>Year</u>	<u>Uses</u>
1962	TUTWILER SUSIE P
1958	PEED JAS A
1948	Vacant
1940	Ferry S B

2512 16TH ST

<u>Year</u>	<u>Uses</u>	<u>Source</u>
2006	LEWIS Barbara	Haines Co., Inc.
2000	X OCEAN PARK BLVD	Haines & Company
	LEWIS Barbara	Haines & Company
1970	THRELFALL FRANK W P	Pacific Telephone
1965	THRELFALL JESSIE M	Pacific Telephone
1962	THRELFALL JESSIE M	Pacific Telephone
1958	THRELFALL JESSIE M	Pacific Telephone
1954	THR-ELFALL JESSIE M	R. L. Polk & Co.
1948	Sabin E B	Los Angeles Directory Co.
1940	Drisko F A Mrs	Los Angeles Directory Co.
1936	DRISKO F A MRS (O)	Los Angeles Directory Co.
1933	Drisko F P SMrs o	Los Angeles Directory Co.
1928	Santa Monica blvd	Los Angeles Directory Co.
	Drisko E I	Los Angeles Directory Co.

2516 16TH ST

<u>Year</u> <u>Uses</u> 1970 DANCE & THEATRE WORLD GEORGE JACK S DANCE & THEATRE WORLD MURRAY LEE MUSICAL WORKSHOP 1965 **BROWN BROWNEE DANCE ARTS** STUDIOS 1962 **BROWN BROWNEE DANCE ARTS** STUDIOS 1958 KOSOLOVOKAIRIFLA **BROWN BROWNEE DANCE STUDIO** 1954 TIFFANY MARY DNCNG **BROWNEE BROWN DANCE STUDIO** 1948 Mount Olive Lutheran Church

2525 16TH ST

<u>Year</u>	<u>Uses</u>	-
1970	ADAMS JOHN JNILOR HIGH SCHOOL	F

Source

Pacific Telephone Pacific Telephone Los Angeles Directory Co. Los Angeles Directory Co.

<u>Source</u>

Pacific Telephone
Pacific Telephone
Pacific Telephone
Pacific Telephone
Pacific Telephone
Pacific Telephone
Pacific Telephone
R. L. Polk & Co.
R. L. Polk & Co.
Los Angeles Directory Co.

<u>Source</u>

Pacific Telephone

<u>Year</u>	<u>Uses</u>	Source	
1965	ADAMS JOHN JUNIOR HIGH SCHOOL	Pacific Telephone	
	SANTA MONICA UNIFIED SCHOOL DISTRICT BOARD OF EDUCATION ADMIN OFCS	Pacific Telephone	
1962	ADAMS JOHN JUNIOR HIGH SCHOOL	Pacific Telephone	
	SANTA MONICA UNIFIED SCHOOL DISTRICT	Pacific Telephone	
1958	SANTA MONICA UNIFIED SCHOOL DISTRICT SANTA MONICA CITY COLLEGE	Pacific Telephone	
1954	SANTA MONICA UNIFIED SCHOOL DISTRICT	R. L. Polk & Co.	
2326C 16T	TH ST		
<u>Year</u>	<u>Uses</u>	<u>Source</u>	
1958	LOWE JAS C	Pacific Telephone	
2506A 16T	'H ST		
<u>Year</u>	<u>Uses</u>	<u>Source</u>	
1954	FOURNIER BERTHA N	R. L. Polk & Co.	
2506C 16T	'H ST		
<u>Year</u>	<u>Uses</u>	<u>Source</u>	
1954	SPIKER CATHRYN C	R. L. Polk & Co.	
2304 1/2 1	6TH ST		
<u>Year</u>	<u>Uses</u>	<u>Source</u>	
1936	SCAIOLA JOS	Los Angeles Directory Co.	
<u>17th St</u>			
2320 17th	St		
<u>Year</u>	<u>Uses</u>	<u>Source</u>	
2014	SANTA MONICA-MALIBU UNFD SCHL	EDR Digital Archive	
2010	SANTA MONICA-MALIBU UNFD SCHL	EDR Digital Archive	
CEDAR			
1701 CEDAR			
M		0	

1702 CEDAR

<u>Year</u>	<u>Uses</u>	<u>Source</u>		
2000	GOCHIN M	Haines & Company		
1707 CEI	DAR			
<u>Year</u>	<u>Uses</u>	<u>Source</u>		
2000	LOMONACO J P	Haines & Company		
	LOMONACO Michelle	Haines & Company		
1710 CEDAR				
<u>Year</u>	<u>Uses</u>	<u>Source</u>		
2000	FULLER Galen	Haines & Company		

1711 CEDAR

<u>Year</u>	<u>Uses</u>	<u>Source</u>
2000	XXXX	Haines & Company

<u>CEDAR ST</u>

1701 CEDAR ST

<u>Year</u>	<u>Uses</u>	<u>Source</u>
2006	TAf RLE r Norman	Haines Co., Inc.
1985	THOMPSON DAVID	Pacific Bell
1980	Kaufmann Frank E	Pacific Telephone
1975	KAUFMANN FRANK E	Pacific Telephone
1958	VILES LAURA E MRS	Pacific Telephone
1954	Viles Laura E Mrs EX	R. L. Polk & Co.
	VILES LAURA E MRS	R. L. Polk & Co.
1948	Hutchison D M	Los Angeles Directory Co.

<u>Cedar St</u>

1702 Cedar St

<u>Year</u>	<u>Uses</u>	<u>Source</u>
2010	MEDICAL SERVICE EXPANSION SYST	EDR Digital Archive

<u>CEDAR ST</u>

1702 CEDAR ST

<u>Year</u>	<u>Uses</u>	<u>Source</u>
2006	a GOCHIN Michael	Haines Co., Inc.
1980	Bairdi Chas	Pacific Telephone

<u>Year</u>	<u>Uses</u>
1975	BAIRD CHAS
1954	Rosenberg Leonard A EX
1948	Wilson R O

1707 CEDAR ST

<u>Year</u>	<u>Uses</u>	<u>Source</u>
2006	EZRAStacy L	Haines Co.
1970	DICKSON DEAN	Pacific Tele
1965	DICKSON DEAN	Pacific Tele
1954	Dickson Wm D EXS 8283	R. L. Polk &
1948	Dickson W D	Los Angeles

1708 CEDAR ST

<u>Year</u>	<u>Uses</u>
1948	Vacant

1710 CEDAR ST

<u>Year</u>	<u>Uses</u>
2006	FULLER Galen
	a FULLERGalen
1991	FULLERGALEN
	Fuller Galen
1985	FULLER GALEN
1980	Fuller Galen
1975	FULLER GALEN
1965	FULLER GROVER C
1962	FULLER GROVER C
1954	Robertson John M

1711 CEDAR ST

<u>Year</u>	<u>Uses</u>	<u>Sour</u>
2006	MCCARTHYTerence	Haine
1965	FINLEY B J	Pacifi
1962	FINLEY B J	Pacifi
1958	FINLEY B J R	Pacifi
1954	FINLEY B J R	R. L.
	Finley Benj J EX	R. L.
1948	Finley Benj	Los A

Source

Pacific Telephone R. L. Polk & Co. Los Angeles Directory Co.

_

o., Inc. ephone ephone & Co. es Directory Co.

<u>Source</u>

Los Angeles Directory Co.

<u>Source</u>

Haines Co., Inc. Haines Co., Inc. Pacific Bell Pacific Bell Pacific Bell Pacific Telephone Pacific Telephone Pacific Telephone Pacific Telephone R. L. Polk & Co.

rce

es Co., Inc. fic Telephone fic Telephone fic Telephone Polk & Co. Polk & Co. Angeles Directory Co.

MAPLE

1402 MAPLE <u>Year</u> <u>Uses</u> 2000 CARVER Ruth SIMMONS Jas 1406 MAPLE <u>Year</u> <u>Uses</u> 2000 CARVER Robert 1411 MAPLE <u>Year</u> <u>Uses</u> 2000 LEVY Iris 1416 MAPLE <u>Year</u> <u>Uses</u> 1936 AUSTIN C M REV 1417 MAPLE <u>Year</u> <u>Uses</u> 2000 MAHMOUDIANI S 1970 GONZALEZ JOSE 1936 COOK R P 1924 Wassel Ellen 1418 **MAPLE** <u>Year</u> <u>Uses</u> 2000 **HODGES** James 1419 MAPLE

YearUses2000CHEUNG Wendy

1420 MAPLE

<u>Year</u>	<u>Uses</u>
2000	FORSYTH Susan

1421 MAPLE

<u>Year</u>	<u>Uses</u>
2000	XXXX

<u>Source</u>	
Haines & Company	
Haines & Company	

Source Haines & Company

Source Haines & Company

<u>Source</u> Los Angeles Directory Co.

Source Haines & Company Pacific Telephone Los Angeles Directory Co. Los Angeles Directory Co.

Source Haines & Company

<u>Source</u> Haines & Company

Source Haines & Company

Source Haines & Company

1425 MAPLE

	. ==	
<u>Year</u>	<u>Uses</u>	Source
2000	ESBIT Steinberg Barry	Haines & Company
	ESBIT Steinberg Ann	Haines & Company
1970	GUST TERRY J	Pacific Telephone
1936	THOMAS F H CO)	Los Angeles Directory Co.
1426 MA	PLE	
<u>Year</u>	<u>Uses</u>	Source
2000	X 16TH	Haines & Company
	XXXX	Haines & Company
1502 MA	PLE	
<u>Year</u>	<u>Uses</u>	<u>Source</u>
2000	WELCH S	Haines & Company
	CHUNG George	Haines & Company
1503 MA	PLE	
<u>Year</u>	<u>Uses</u>	Source
2000	BAUER Bruce	Haines & Company
1504 MA	PLE	
<u>Year</u>	<u>Uses</u>	<u>Source</u>
2000	EALER James	Haines & Company
1506 MA	PLE	
<u>Year</u>	<u>Uses</u>	Source
2000	XXXX	Haines & Company
1507 MA	PLE	
<u>Year</u>	<u>Uses</u>	<u>Source</u>
2000	CASTANEDA Rosa	Haines & Company
	CHAMORRO Cydney	Haines & Company
1514 MA	PLE	
<u>Year</u>	<u>Uses</u>	<u>Source</u>
2000	HOLDORF Fred W	Haines & Company
1515 MA	PLE	
<u>Year</u>	<u>Uses</u>	<u>Source</u>
2000	SUNSET PARK CHRISTIAN CHURCH	Haines & Company
	CIRCLE OF CHILDREN KNDRGRTN	Haines & Company

1516 MAPLE

<u>Year</u>	<u>Uses</u>	<u>Source</u>
2000	X 17TH	Haines & Company
	HILL Kim	Haines & Company
	FIELD Phylis	Haines & Company

MAPLE ST

1402 MAPLE ST

<u>Year</u>	<u>Uses</u>	<u>Source</u>
2006	No Current Listing	Haines Co., Inc.
1991	Carver T MARINA DEL REY 8270868	Pacific Bell
	Carver Robt Lee	Pacific Bell
	CARVERROBT LEE	Pacific Bell
1975	TIRSCHBERG LEON	Pacific Telephone
1965	HLRSCHBERG LEON	Pacific Telephone
1958	EVANS CHAS W	Pacific Telephone
1954	RICH SANM F	R. L. Polk & Co.
	Rich Sam F EX	R. L. Polk & Co.
1948	Leonard L G	Los Angeles Directory Co.

1406 MAPLE ST

<u>Year</u>	<u>Uses</u>	<u>Source</u>
2006	No Current Listing	Haines Co., Inc.
1980	Babb Ada	Pacific Telephone
1970	RUED AGNES	Pacific Telephone
1965	DEL VECCHIO JOHN	Pacific Telephone
1962	HIRSCHBERG LEON	Pacific Telephone
1958	HIRSCHBERG LEON	Pacific Telephone
1954	Nielson Clark	R. L. Polk & Co.
1948	Templin G B	Los Angeles Directory Co.

1411 MAPLE ST

<u>Year</u>	<u>Uses</u>	<u>Source</u>
2006	MUETHINGM	Haines Co., Inc.
1980	Cftsrco H	Pacific Telephone
1965	ELVAKER M H	Pacific Telephone
1962	ROGERS R M	Pacific Telephone

1412 MAPLE ST

<u>Year</u>	<u>Uses</u>	<u>Source</u>
1980	Wright Robt J	Pacific Tele
	Wright K	Pacific Tele
	Wright June Mrs	Pacific Tele
1965	WRIGHT JUNE MRS	Pacific Tele
	GA\$SER FRANK	Pacific Tele
1962	GASSER FRANK	Pacific Tele
	WRIGHT JUNE MRS	Pacific Tele
1958	WRIGHT JUNE MRS	Pacific Tele
	GASSER FRANK	Pacific Tele
1954	WRIGHT JUNE MRS	R. L. Polk 8
	GASSER FRANK	R. L. Polk 8
	Gasser Frank	R. L. Polk 8
1948	Divett Agnes Mrs	Los Angele

1416 MAPLE ST

<u>Year</u>	<u>Uses</u>
1962	ANDERSON WARREN K
1958	ANDERSON FRANCES C
1954	ANDERSON FRANCES C
	Anderson Warren K EX
1948	Smith S T
1940	I GAustin C M Rev
1933	Arciero E F

1417 MAPLE ST

<u>Year</u>	<u>Uses</u>
2006	Shahrdar
	MAHMOUDIANI
1985	SAMANIEGO RALPH H
1980	Samaniego Ralph H
	Gonzalez Jose
1975	GONZALEZ JASE
1965	SAMANIEGO RALPH H
1962	SAMANIEGO RALPH H
1954	Samaniego Rafael H EX
	SAMANIEGO RALPH R
1948	Tapia Frank
1940	Laudick Nettie Mrs

Pacific Telephone R. L. Polk & Co. R. L. Polk & Co. R. L. Polk & Co. Los Angeles Directory Co.

<u>Source</u>

Pacific Telephone Pacific Telephone R. L. Polk & Co. R. L. Polk & Co. Los Angeles Directory Co. Los Angeles Directory Co.

<u>Source</u>

Haines Co., Inc. Haines Co., Inc. Pacific Bell Pacific Telephone Pacific Telephone Pacific Telephone Pacific Telephone Pacific Telephone R. L. Polk & Co. R. L. Polk & Co. Los Angeles Directory Co.

1418 MAPLE ST

1933 Laudick N M Mrs

<u>Source</u>

Los Angeles Directory Co.

<u>Year</u>	<u>Uses</u>	<u>s</u>
2006	HALAHAN Beatrice	F
1991	Winterburn Colette	P
	WINTERBURN COLETTE	P
1985	ASHTON ROBT F	P
	BAYLISS D R	P
	WINTERBURN COLETTE	P
1980	Ashton Robt F	P
1975	KELLEY STEVEN	P
	PEEL DAWN	P
	BACON JOELIIN	P
1970	MCGINNIS LINDA	P
1965	FAULK ENGELHARDT DUTCH	P

1419 MAPLE ST

<u>Year</u>	<u>Uses</u>
2006	No Current Listing
1985	KURETSKI PHILIP
1975	LILLS JO
1965	VASH ALEX
1962	VASH ALEX
1958	VASH ALEX
1954	Baker Calvin
1948	Bryant D W

1420 MAPLE ST

<u>Year</u>	<u>Uses</u>	
2006	No Current Listing	
1985	GUSJERDO DIANE	
1980	Enibree Donna	
	Embree Michae	
1965	SPINKS VEMETT B	
1962	SPINKS VERNETT B	
1958	SPINKS VERNETT B	
1954	Spinks Vernett B EX	
	1/2 Rich Dudley B	

<u>Source</u>

Haines Co., Inc. Pacific Bell Pacific Bell Pacific Bell Pacific Bell Pacific Bell Pacific Telephone Pacific Telephone Pacific Telephone Pacific Telephone Pacific Telephone Pacific Telephone

<u>Source</u>

Haines Co., Inc. Pacific Bell Pacific Telephone Pacific Telephone Pacific Telephone Pacific Telephone R. L. Polk & Co. Los Angeles Directory Co.

<u>Source</u>

Haines Co., Inc. Pacific Bell Pacific Telephone Pacific Telephone Pacific Telephone Pacific Telephone R. L. Polk & Co. R. L. Polk & Co.

<u>Year</u> <u>Uses</u>

1954 SPINKS VERNETT B

1421 MAPLE ST

<u>Year</u>	<u>Uses</u>
1962	BIDWELL LEAH J
1958	FANCHER LESTER E
1954	SCHIEFER KENNETH
	Schiefer Kenneth C EX
1948	Bidwell Leah J

1422 MAPLE ST

<u>Year</u>	<u>Uses</u>
1980	Guss Adrienne
1965	NIRSSON DAVID A
1962	CONNELL MICHAEL J
1958	COREA HARRY R JR
1954	Jenssen Clarence J
	1/2 Fancher Lester E EB

1424 MAPLE ST

ses

1985	DE BAILIGETHY G A	
1980	Bell John	
1975	JOHNSON ALAN	
1962	MCRILL E RICHARD	
1958	PERRY DENNIS A	
1954	Hanson A L EX	
	1/2 Archinal Helen M Mrs EX	
	HANSON A L	

1425 MAPLE ST

<u>Year</u>	<u>Uses</u>	<u>Source</u>
2006	ESBIT STEINBERG	Haines Co., I
	STEINBERG Barry	Haines Co., I
1985	RILEY REX	Pacific Bell
	NICHOLS D	Pacific Bell
	NICHOLS D	Pacific Bell
1980	Riley Rex	Pacific Teleph
	NIchols D	Pacific Teleph
1962	LAMB HARRY J	Pacific Teleph

Source

R. L. Polk & Co.

<u>Source</u>

Pacific Telephone Pacific Telephone R. L. Polk & Co. R. L. Polk & Co. Los Angeles Directory Co.

<u>Source</u>

Pacific Telephone Pacific Telephone Pacific Telephone Pacific Telephone R. L. Polk & Co. R. L. Polk & Co.

Source

Pacific Bell Pacific Telephone Pacific Telephone Pacific Telephone Pacific Telephone R. L. Polk & Co. R. L. Polk & Co. R. L. Polk & Co.

Inc. Inc. bhone hone hone

<u>Year</u>	<u>Uses</u>	
1958	LAMB HARRY J	
	BAKER CHAS	
1954	LAMB HARRY J R	
1948	Beaver Stella Mrs	
1940	AThomas F H R9	
1933	Thomas F H	

<u>Uses</u>

1426 MAPLE ST

<u>Year</u>

<u>Source</u>

Pacific Telephone
Pacific Telephone
R. L. Polk & Co.
Los Angeles Directory Co.
Los Angeles Directory Co.
Los Angeles Directory Co.

<u>Source</u>

2006	SHULERMH	Haines Co., Inc.
1985	PARKER GEO	Pacific Bell
1980	Moran Lindsay	Pacific Telephone
1975	GRUNO WILLIAM	Pacific Telephone
1970	SCHLNDAELMAN ROSE	Pacific Telephone
1962	SIMEK S T	Pacific Telephone
1958	BERGAL JACK	Pacific Telephone
1954	Banks Albert P EX	R. L. Polk & Co.
	1/2 Clayton Le Roy	R. L. Polk & Co.
	BANKS A P	R. L. Polk & Co.

<u>Maple St</u>

1502 Maple St

<u>Year</u>	<u>Uses</u>	<u>Source</u>
2014	SJ TRANSPORTATION	EDR Digital Archive

MAPLE ST

1502 MAPLE ST

<u>Year</u>	<u>Uses</u>	<u>Source</u>
2006	REICHLEYSamuel	Haines Co., Inc.
1985	MAKLPAA R H	Pacific Bell
1980	Petry E A	Pacific Telephone
	Groff M	Pacific Telephone
1975	GROFF M	Pacific Telephone
1962	OULAS ROBT J	Pacific Telephone
1958	ICULAS ROBTJ	Pacific Telephone
1954	De Shane Archie N	R. L. Polk & Co.
	1/2 j Murray Thos	R. L. Polk & Co.
1948	Jennings Patk	Los Angeles Directory Co.

4974644-5

<u>Year</u>	<u>Uses</u>
-------------	-------------

1948 Olson C E

Maple St

1503 Maple St

<u>Year</u>	<u>Uses</u>	<u>Source</u>
2014	BECKER ESHAYA INC	EDR Digital Archive
2010	BECKER ESHAYA INC	EDR Digital Archive

MAPLE ST

1503 MAPLE ST

<u>Year</u>	<u>Uses</u>	<u>Source</u>
2006	ODONOVAN Heather	Haines Co., Inc.
	BAUER Bruce	Haines Co., Inc.
1980	Goldhaber Janice	Pacific Telephone
	Me Fetrldge Dand	Pacific Telephone
1975	JACOBS L	Pacific Telephone
1965	KAMPMEIER JOHN F	Pacific Telephone
1958	FUNK E ELLISON	Pacific Telephone
1954	a Webb Ceo S EX	R. L. Polk & Co.
	b Monier Eliz M Mrs EX	R. L. Polk & Co.
	MONIER ELIZABETH M	R. L. Polk & Co.
1948	Libby G I	Los Angeles Directory Co.
	Palmer Rex	Los Angeles Directory Co.
1940	A 0 Dunbar G E R9	Los Angeles Directory Co.

1504 MAPLE ST

<u>Year</u>	<u>Uses</u>
2006	STAMFORD David
1985	FISCHER D
1980	Fischer D
	Kasabuski Stephen
1975	CONWAY JOE
1954	3/4 Palmer Barbara
	Davis Robt B
	1/2 Hyden Carl E
1948	Krepes E H

Source

Los Angeles Directory Co.

<u>Source</u>

Haines Co., Inc. Pacific Bell Pacific Telephone Pacific Telephone Pacific Telephone R. L. Polk & Co. R. L. Polk & Co. R. L. Polk & Co. Los Angeles Directory Co.

1506 MAPLE ST

<u>Year</u>	<u>Uses</u>
1985	ECKHARDT SATU
1980	Johnson E
1954	Miccalfe Alf G EX
	1/2 Vacant
1948	Brewer H E

1507 MAPLE ST

<u>Year</u>	<u>Uses</u>
2006	DAVIS HOUSTON
	Whitney
1980	Weis Timothy
1965	GRESHAM C A
	KNAPP CHASA
1958	GAFF WM
1954	GOFF WM
	a Knapp Chas A
	Goff Wm EX
1948	Goff Wm
	Knapp Chas
1940	Baer A WR
	1/2 /z La Fave Ramon N

1508 MAPLE ST

<u>Year</u>	<u>Uses</u>
1980	Komura D
	Komula Ted
	Hyon Ja
	Hyodynmaa Simo
1975	DEIGH JOHN
1970	JACKSON FRANKLIN
1965	JACKSONFRANKLIN
1962	JACKSON FRANKLIN
1958	BLOOM HANLEY
1954	1/2 Vacant
	3/4 Luttrell
	Gardner Delmer EX
1948	Bowen Norma Mrs
	Thain Mary

<u>Source</u>

Pacific Bell Pacific Telephone R. L. Polk & Co. R. L. Polk & Co. Los Angeles Directory Co.

<u>Source</u>

Haines Co., Inc. Haines Co., Inc. Pacific Telephone Pacific Telephone Pacific Telephone Pacific Telephone R. L. Polk & Co. R. L. Polk & Co. R. L. Polk & Co. Los Angeles Directory Co. Los Angeles Directory Co. Los Angeles Directory Co.

<u>Source</u>

Pacific Telephone R. L. Polk & Co. R. L. Polk & Co. R. L. Polk & Co. Los Angeles Directory Co.

<u>Year</u>	<u>Uses</u>
1948	Prince H S
1940	d AKreps W L R9
	c ic Vacant
	b Schoonover C E
	a Sa Burke E D N

1514 MAPLE ST

<u>Year</u>	<u>Uses</u>
2006	FRALE 1 GH Patrick
1991	Holdorf Fred W
	HOLDORFFREDW
1985	HOLDORF FRED W
1980	Holdorf Fred W
1975	HOLDORF FRED W
1965	HOLDORF FRED W
1962	LOLDORF FRED W
1958	HOLDORF FRED W
1954	Holdorf Fred W EX
	HOLDORF FRED W
1948	Stack G X

<u>Source</u>

Los Angeles Directory Co. Los Angeles Directory Co. Los Angeles Directory Co. Los Angeles Directory Co.

<u>Source</u>

Haines Co., Inc.
Pacific Bell
Pacific Bell
Pacific Bell
Pacific Telephone
R. L. Polk & Co.
R. L. Polk & Co.
Los Angeles Directory Co.

Maple St

1515 Maple St

<u>Year</u>	<u>Uses</u>	<u>Source</u>
2014	SUNSET PARK CHRISTIAN CHURCH	EDR Digital Archive
	CIRCLE CHILDREN KINDERGATEN	EDR Digital Archive
2010	CIRCLE CHILDREN KINDERGATEN	EDR Digital Archive
	UNITY WEST CHURCH	EDR Digital Archive
	GENERAL ASSEMBLY OF CHRIST	EDR Digital Archive
	SUNSET PARK CHRISTIAN CHURCH	EDR Digital Archive

MAPLE ST

1515 MAPLE ST

<u>Year</u>	<u>Uses</u>	<u>Source</u>
2006	CHRISTIAN CHURCH	Haines Co., Inc.
	CIRCLEOF	Haines Co., Inc.
	CHILDREN	Haines Co., Inc.
	KNDRGRTN	Haines Co., Inc.

<u>Year</u>	<u>Uses</u>
2006	SUNSET PARK
1985	SUNSET PARK CHRISTIAN CHURCH
1980	Sunset Park Christian Church
1970	SUNSET PARK CHRISTIAN CHURCH
1965	SUNSET PARKCHRISTIAN CHURCH
1962	SUNSET PRK CHRISTIAN CHURCH
1958	SUNSET PRK CHRISTIAN CHURCH
1954	Sunset Park Christian Ch EX
	SUNSET PRK CHRISTIAN CHURCH

1516 MAPLE ST

<u>Year</u> <u>Uses</u>

	<u></u>	
1965	OHERN CHRISTOPHER	Pacific Telepho
1962	OGLESBY MARLNNE	Pacific Telepho
1954	a Kell Durward C EX	R. L. Polk & Co
	Bingham Herbert J	R. L. Polk & Co
	b Irish Marguerite Mrs EX	R. L. Polk & Co
	MVCHARGUE BOBBY	R. L. Polk & Co
1948	Norstad C J	Los Angeles Di
	Williams C W	Los Angeles Di
	Neiman M E	Los Angeles Di

1411A MAPLE ST

<u>Year</u>	<u>Uses</u>	<u>Source</u>
1962	MYERS DALE	Pacific Telephone
1958	WEBB GEO S	Pacific Telephone

1411B MAPLE ST

<u>Year</u>	<u>Uses</u>
1958	IVLCHARGUE BOBBY

1419A MAPLE ST

<u>Year</u>	<u>Uses</u>

1975 ASHER N

1507A MAPLE ST

<u>Year</u>	<u>Uses</u>
1962	KNAPP CHAS A

Source

Haines Co., Inc. Pacific Bell Pacific Telephone Pacific Telephone Pacific Telephone Pacific Telephone Pacific Telephone R. L. Polk & Co. R. L. Polk & Co.

Source

one one о. о. о. о. Directory Co. Directory Co. Directory Co.

<u>Source</u> Pacific Telephone

<u>Source</u> Pacific Telephone

Source Pacific Telephone

1516A MAPLE ST

<u>Year</u>	<u>Uses</u>	<u>Source</u>
1962	WOOD CORINNE	Pacific Telephone
1958	KELL DURWARD	Pacific Telephone
1954	(ELL DURWARD	R. L. Polk & Co.

1516B MAPLE ST

<u>Year</u>	<u>Uses</u>
1962	NEIMAN MARSHALL E
1958	NEIMAN MARSHALL E
1954	IRISH MARGUERITE
	NEIMAN MARSHALL E

1420 1/2 MAPLE ST

<u>Year</u>	<u>Uses</u>	<u>s</u>
1975	MC CLAIN EDWIN P JR	Р
1962	SOCHA HELEN	Р
1958	HATFIELD GERALD W	Ρ

1422 1/2 MAPLE ST

<u>Year</u>	<u>Uses</u>
1958	GRIMWOOD LESLIE J

1504 1/2 MAPLE ST

<u>Year</u>	<u>Uses</u>
1975	CHAVEZ ROBT
1958	KOMULA TED

1504 3/4 MAPLE ST

<u>Year</u>	<u>Uses</u>
1985	SCIDA H
1975	KANTER BEVERLY J
1958	CASPER NEWTON J

1506 1/2 MAPLE ST

<u>Year</u>	<u>Uses</u>
1975	ONEIL M E
1962	BRENNEMAN WM C
1958	FONTENOT WESIEY J

<u>Source</u>

Pacific Telephone Pacific Telephone R. L. Polk & Co. R. L. Polk & Co.

<u>Source</u>

Pacific Telephone Pacific Telephone Pacific Telephone

Source

Pacific Telephone

<u>Source</u>

Pacific Telephone Pacific Telephone

<u>Source</u>

Pacific Bell Pacific Telephone Pacific Telephone

<u>Source</u>

Pacific Telephone Pacific Telephone Pacific Telephone

1508 1/2 MAPLE ST

<u>Year</u>	<u>Uses</u>	<u>Source</u>
1975	KOMULA TED	Pacific Telephone
1965	KOMULA TED	Pacific Telephone
1962	OIOMULA TED	Pacific Telephone

1508 3/4 MAPLE ST

<u>Year</u>	<u>Uses</u>
1975	FRIDAY JOHN
1958	DE CORDOBA PEDRO

OCEAN PARK BLVD

1501 OCEAN PARK BLVD

<u>Year</u>	<u>Uses</u>	<u>Source</u>
2006	BELLThomas	Haines Co., li
	CHEM DRY OF SNTA	Haines Co., Ir
	COMMERCIAL	Haines Co., Ir
	GRAPHICS CORP	Haines Co., li
	FROMAN Cindy	Haines Co., li
	SOKOLOW Pandro	Haines Co., li
	A MC OFFICE	Haines Co., li
	SERVICES	Haines Co., li
2000	XXXX	Haines & Corr
1970	MITCHELL ROSE	Pacific Teleph
	GRUBER GEO C	Pacific Teleph
1965	GRUBER GEO C	Pacific Teleph
	(HOURY REVA	Pacific Teleph
	VASASQUES SANTA	Pacific Teleph
1962	STRONG JOHN	Pacific Teleph
1954	PERRY EDGAR R	R. L. Polk & C
	LEVY MORTON P	R. L. Polk & C

1507 OCEAN PARK BLVD

<u>Year</u>	<u>Uses</u>
2000	XXXX
1970	MORENO HECTOR J
	KAWAGUCHI FRANK
1965	KAWAGUCHI F-ANKB
1962	PATTERSON BEN

<u>Source</u>

Pacific Telephone Pacific Telephone

<u>Source</u>
Haines Co., Inc.
Haines & Company
Pacific Telephone
R. L. Polk & Co.
R. L. Polk & Co.

<u>Source</u>

Haines & Company
Pacific Telephone
Pacific Telephone
Pacific Telephone
Pacific Telephone

<u>Year</u>	<u>Uses</u>	<u>Source</u>
1962	MARKEWITZ LIBA	Pacific Telephone
1958	CRAMER MINNIE	Pacific Telephone
	(USTIC MARK	Pacific Telephone
1511 OC	EAN PARK BLVD	
<u>Year</u>	<u>Uses</u>	<u>Source</u>
1965	PALKENHAGEN KATHRYN M	Pacific Telephone
1962	TURMER DOUGLAS	Pacific Telephone
1958	EPSTEIN JACK L	Pacific Telephone
1948	Horlick Fred	Los Angeles Directory Co.
	Brenessel Chas	Los Angeles Directory Co.
	Koch Anton	Los Angeles Directory Co.
1512 OC	EAN PARK BLVD	
<u>Year</u>	<u>Uses</u>	<u>Source</u>
1965	BOORTS MRS L	Pacific Telephone
1962	BOORTS MRS L	Pacific Telephone
1515 OC	EAN PARK BLVD	
<u>Year</u>	<u>Uses</u>	<u>Source</u>
<u>Year</u> 2006	<u>Uses</u> WALTZER Jennlifer	<u>Source</u> Haines Co., Inc.
	WALTZER Jennlifer	Haines Co., Inc.
	WALTZER Jennlifer WALTZER Jennifer	Haines Co., Inc. Haines Co., Inc.
	WALTZER Jennlifer WALTZER Jennifer BUILDING	Haines Co., Inc. Haines Co., Inc. Haines Co., Inc.
	WALTZER Jennlifer WALTZER Jennifer BUILDING ADT EDISON	Haines Co., Inc. Haines Co., Inc. Haines Co., Inc. Haines Co., Inc.
	WALTZER Jennlifer WALTZER Jennifer BUILDING ADT EDISON SECURITY	Haines Co., Inc. Haines Co., Inc. Haines Co., Inc. Haines Co., Inc. Haines Co., Inc.
	WALTZER Jennlifer WALTZER Jennifer BUILDING ADT EDISON SECURITY SERVICES	Haines Co., Inc. Haines Co., Inc. Haines Co., Inc. Haines Co., Inc. Haines Co., Inc. Haines Co., Inc.
	WALTZER Jennlifer WALTZER Jennifer BUILDING ADT EDISON SECURITY SERVICES AIS AUTO	Haines Co., Inc. Haines Co., Inc. Haines Co., Inc. Haines Co., Inc. Haines Co., Inc. Haines Co., Inc. Haines Co., Inc.
	WALTZER Jennlifer WALTZER Jennifer BUILDING ADT EDISON SECURITY SERVICES AIS AUTO INSURANCE	Haines Co., Inc. Haines Co., Inc.
	WALTZER Jennlifer WALTZER Jennifer BUILDING ADT EDISON SECURITY SERVICES AIS AUTO INSURANCE CLICK 3 X	Haines Co., Inc. Haines Co., Inc.
	WALTZER Jennlifer WALTZER Jennifer BUILDING ADT EDISON SECURITY SERVICES AIS AUTO INSURANCE CLICK 3 X DINATALEDAVID	Haines Co., Inc. Haines Co., Inc.
	WALTZER Jennifer WALTZER Jennifer BUILDING ADT EDISON SECURITY SERVICES AIS AUTO INSURANCE CLICK 3 X DINATALEDAVID EQUITY OFFICE	Haines Co., Inc. Haines Co., Inc.
	WALTZER Jennifer WALTZER Jennifer BUILDING ADT EDISON SECURITY SERVICES AIS AUTO INSURANCE CLICK 3 X DINATALEDAVID EQUITY OFFICE PROPERITES	Haines Co., Inc. Haines Co., Inc.
	WALTZER Jennifer WALTZER Jennifer BUILDING ADT EDISON SECURITY SERVICES AIS AUTO INSURANCE CLICK 3 X DINATALEDAVID EQUITY OFFICE PROPERITES EQUITY OFFICE	Haines Co., Inc. Haines Co., Inc.
	WALTZER Jennifer WALTZER Jennifer BUILDING ADT EDISON SECURITY SERVICES AIS AUTO INSURANCE CLICK 3 X DINATALEDAVID EQUITY OFFICE PROPERITES EQUITY OFFICE PROPERTIES	Haines Co., Inc. Haines Co., Inc.
	WALTZER Jennifer WALTZER Jennifer BUILDING ADT EDISON SECURITY SERVICES AIS AUTO INSURANCE CLICK 3 X DINATALEDAVID EQUITY OFFICE PROPERITES EQUITY OFFICE PROPERTIES GREEN Tom	Haines Co., Inc. Haines Co., Inc.
	WALTZER Jennlifer WALTZER Jennifer BUILDING ADT EDISON SECURITY SERVICES AIS AUTO INSURANCE CLICK 3 X DINATALEDAVID EQUITY OFFICE PROPERITES EQUITY OFFICE PROPERTIES GREEN Tom HEWSONGary	Haines Co., Inc. Haines Co., Inc.

<u>Year</u>	<u>Uses</u>	<u>Source</u>	
2006	KERNS BENNETT	Haines Co., Inc.	
	MANIA	Haines Co., Inc.	
	ENTERTAINMENT	Haines Co., Inc.	
	SNTA MNCA POP	Haines Co., Inc.	
	WARNER	Haines Co., Inc.	
	WAGONER Jae	Haines Co., Inc.	
2000	DINATALE David	Haines & Company	
	BINARY DESIGN	Haines & Company	
1991	Madaio J VENICE	Pacific Bell	
	Madaen Environmental Planning & Design Co LOS ANGELES	Pacific Bell	
	Mad Scent Inc 2764637	Pacific Bell	
	Mad River Post	Pacific Bell	
	Laviel Isaac &Rena LOS ANGELES 3120323	Pacific Bell	
	La Vie En Rose	Pacific Bell	
	I PG Company Inc	Pacific Bell	
	I PG COMPANY INC	Pacific Bell	
	LA VIE EN ROSE	Pacific Bell	
	MAD RIVER POST	Pacific Bell	
1970	BAIZER HARRY	Pacific Telephone	
	MACCONNELL E E	Pacific Telephone	
1965	BAIZER HARRY	Pacific Telephone	
	MARKEWITZ LIBA	Pacific Telephone	
1962	BAIZER HARRY	Pacific Telephone	
1958	BAIZER HARRY	Pacific Telephone	
1948	Kent W T	Los Angeles Directory Co.	
	Aftergut Manuel	Los Angeles Directory Co.	
	Lindsay Jack	Los Angeles Directory Co.	
1516 OCE	AN PARK BLVD		
<u>Year</u>	<u>Uses</u>	<u>Source</u>	
1962	VICKERS LAWRENCE	Pacific Telephone	
1520 OCE	1520 OCEAN PARK BLVD		
<u>Year</u>	<u>Uses</u>	<u>Source</u>	

<u>Year</u> <u>Uses</u>

1985 KAWAGUCHI FRANK Pacific Bell

1523 OCEAN PARK BLVD

<u>Year</u>	<u>Uses</u>	
1965	B & PSERV	
1962	IRELAND S SERV STANTON	
1958	SPICER R A SERV STANTON	
1954	SPICER R A SERV STANTON	
1948	Dunn J H gas sta	
1529 OCEAN PARK BLVD		
<u>Year</u>	<u>Uses</u>	
2000	X 16TH	

XXXX

1600 OCEAN PARK BLVD

<u>Year</u>	<u>Uses</u>
2006	MOOSE LODGE
2000	MOOSE LODGE
1991	MOOSE LODGE 702
	MOOSE LODGE702
1985	MOOSE LODGE 702
	MOOSE LODGE 702
1980	Abes
1975	MOOSE LODGE702
	MOIOSE LODGE
1954	FOWLER S TOY SHOP
1948	White T E pet sups

1602 OCEAN PARK BLVD

<u>Year</u>	<u>Uses</u>
2000	MOORMAN John

1604 OCEAN PARK BLVD

<u>Year</u>	<u>Uses</u>	<u>Source</u>
1965	SUNSET MKT	Pacific Telephone
1962	MCGUSRE S SUNLANDSET MKT	Pacific Telephone
	SUNSET MKT	Pacific Telephone
1958	SUNSET MKT	Pacific Telephone
	MCGUIRE S SUNSET MLKT	Pacific Telephone
1954	BENNETT S LES MVIKT	R. L. Polk & Co.
1948	Haddad Elie fruits	Los Angeles Directory Co.
	Goffman & Basse meats	Los Angeles Directory Co.

<u>Source</u>

Pacific Telephone Pacific Telephone Pacific Telephone R. L. Polk & Co. Los Angeles Directory Co.

Source

Haines & Company Haines & Company

Source

Haines Co., Inc. Haines & Company Pacific Bell Pacific Bell Pacific Bell Pacific Bell Pacific Telephone Pacific Telephone Pacific Telephone R. L. Polk & Co. Los Angeles Directory Co.

<u>Source</u>

Haines & Company

<u>Year</u> <u>Uses</u>

1948 Cohen David gro

Source

Los Angeles Directory Co.

1612 OCEAN PARK BLVD

<u>Year</u>	<u>Uses</u>	<u>Source</u>
2006	ARTSTUDIOTHE	Haines Co., Inc.
2000	GENXPERTISE	Haines & Compar
	OCEAN PARK BLVD 90405 CONT	Haines & Compar
1991	The Studio	Pacific Bell
	THESTUDIO	Pacific Bell
1985	THE STUDIO	Pacific Bell
1980	The Studio	Pacific Telephone
1975	HAIRFACTORY	Pacific Telephone
1970	RICHARD S BARBER SHOP	Pacific Telephone
1965	BOULEVARD BARBER SHOP	Pacific Telephone
1962	BOULEVARD BARBER SHOP	Pacific Telephone
1958	BOULEVARD BARBER SHOP	Pacific Telephone
1948	Pavsner Max barber	Los Angeles Direc

1614 OCEAN PARK BLVD

<u>Year</u>	<u>Uses</u>	<u>Source</u>
2000	GOODFRIEND Ruby	Haines & Con
	OCEAN PARK STUDIOS	Haines & Con
	SPRINGETT Nick	Haines & Con
1991	ESTABLISHMENT THE	Pacific Bell
	Establishment The	Pacific Bell
1985	ESTABLISHMENT THE	Pacific Bell
1980	Establishment The	Pacific Teleph
1975	ESTABLISHMENT THE	Pacific Teleph
1970	ESTABLISHMENT THE	Pacific Teleph
1965	THE ESTABLISHMENT AVOPNIML	Pacific Teleph
1958	BOB S BIRD-LAND	Pacific Teleph
1954	MARY S PET SHOP	R. L. Polk & C
1948	Alberti Saml photog	Los Angeles I

1501A OCEAN PARK BLVD

<u>Year</u>	<u>Uses</u>	<u>Source</u>
1962	CROPLEY KENNETH B	Pacific Tele
1958	CROPLEY KENNETH B	Pacific Tele

<u>ce</u>

s & Company s & Company Bell Bell Bell Telephone Telephone Telephone Telephone Telephone Telephone ngeles Directory Co.

mpany mpany mpany bhone bhone bhone bhone bhone Co. Directory Co.

ephone ephone

1501B OCEAN PARK BLVD

<u>Year</u>	<u>Uses</u>			
1958	JORDAN JAS L			
1954	BRIOADY T F MRS			
1507A	1507A OCEAN PARK BLVD			
<u>Year</u>	<u>Uses</u>			
1962	MILLER HUGH			
1507B	OCEAN PARK BLVD			
<u>Year</u>	<u>Uses</u>			
1954	BELLOWS GILBERT NI			
1507C	OCEAN PARK BLVD			
<u>Year</u>	<u>Uses</u>			
1958	CARTER MADGE G			
1954	LAUFER ARTHUR C			
1511B	1511B OCEAN PARK BLVD			
<u>Year</u>	<u>Uses</u>			
1070				
1970	BRENESSEL CHAS			
1970	BRENESSEL CHAS BRENESSEL CHAS			
1965	BRENESSEL CHAS			
1965 1962	BRENESSEL CHAS BRENESSEL CHAS			

<u>Year Uses</u>

1954	JACKSON GEO

1515A OCEAN PARK BLVD

<u>Year</u>	<u>Uses</u>
1962	SIEGFRIED CHAS E
1958	SIEGFRIED CHAS E
1954	SIEGFRIED CHAS E

1515B OCEAN PARK BLVD

<u>Year</u>	<u>Uses</u>
1970	COLE LEON
1965	COLE LEON
1958	COLE LEON
1954	COLE LEON

<u>Source</u>

Pacific Telephone R. L. Polk & Co.

<u>Source</u> Pacific Telephone

<u>Source</u>

R. L. Polk & Co.

<u>Source</u>

Pacific Telephone R. L. Polk & Co.

<u>Source</u>

Pacific Telephone Pacific Telephone Pacific Telephone Pacific Telephone R. L. Polk & Co.

<u>Source</u>

R. L. Polk & Co.

<u>Source</u>

Pacific Telephone Pacific Telephone R. L. Polk & Co.

<u>Source</u>

Pacific Telephone Pacific Telephone Pacific Telephone R. L. Polk & Co.

1515C OCEAN PARK BLVD

<u>Year</u>	<u>Uses</u>		
1954	KENT WM T		
1519A OCEAN PARK BLVD			
<u>Year</u>	<u>Uses</u>		
1962	GRADY A R		
1520A OCEAN PARK BLVD			
1520A O	CEAN PARK BLVD		
1520A O <u>Year</u>			
<u>Year</u> 1962	<u>Uses</u>		
<u>Year</u> 1962	<u>Uses</u> SPICER R A CEAN PARK BLVD		

PEARL

1501 PEARL

<u>Year</u>	<u>Uses</u>	<u>Source</u>
2000	BUFFINGTON Derek	Haines & Company
	CHANG Nancy	Haines & Company
1936	THOMAS EARL	Los Angeles Directory Co.
	BACH LOUIS (O)	Los Angeles Directory Co.

1506 PEARL

<u>Year</u>	<u>Uses</u>
2000	LUNDKVIST B

1508 PEARL

<u>Year</u>	<u>Uses</u>
2000	WHITE Gerald

1509 PEARL

<u>Year</u>	<u>Uses</u>
2000	GOROG Ferenc

1510 PEARL

<u>Year</u>	<u>Uses</u>
2000	XXXX

<u>Source</u> R. L. Polk & Co.

<u>Source</u> Pacific Telephone

<u>Source</u> Pacific Telephone

<u>Source</u> Los Angeles Directory Co.

<u>Source</u> Haines & Company

<u>Source</u> Haines & Company

<u>Source</u> Haines & Company

Source Haines & Company

1512 PEARL

<u>Year</u>	<u>Uses</u>	<u>Source</u>
2000	NEWBRIDGE SCHOOL K 8	Haines & Compa
1515 PE	ARL	
<u>Year</u>	<u>Uses</u>	Source
2000	MASON Robert	Haines & Compa
1520 PEARL		
<u>Year</u>	<u>Uses</u>	<u>Source</u>
2000	GOOD SHEPHERD CHURCH	Haines & Compa
1525 PEARL		
<u>Year</u>	<u>Uses</u>	Source

PEARL ST

2000

1501 PEARL ST

PARCELLS Dayton

<u>Year</u>	<u>Uses</u>	<u>Source</u>
2006	LEUNG Fai Hon	Haines Co., Inc.
1991	PARADJONATHAN	Pacific Bell
	ENGLE MICKEY (H W)	Pacific Bell
	BRISCOE DAVID W	Pacific Bell
1985	PETERSON MICHAEL L	Pacific Bell
	PARAD JONATHAN	Pacific Bell
	ENGLE MICKEY (H W)	Pacific Bell
	BRISCOE DAVID W	Pacific Bell
1975	ALBISTEGUL JOS	Pacific Telephone
	BRISCOE DAVID W	Pacific Telephone
	CHEN MARY	Pacific Telephone
	GRIGGS J	Pacific Telephone
	HARRIS R W	Pacific Telephone
	MITCHELL STEPHEN D	Pacific Telephone
	PEREZ C	Pacific Telephone
	PETERSON MICHAEL L	Pacific Telephone
	POLLOCK JOS R	Pacific Telephone
1970	BRLSCOE DAVID W	Pacific Telephone
	CHEN MARY	Pacific Telephone
	GLADHART DAVID F	Pacific Telephone
	GRIGGS JEAN	Pacific Telephone

any

any

Haines & Company

<u>Year</u>	<u>Uses</u>	<u>Source</u>
1970	HAUSER JOHN	Pacific Telephone
	MOON ROBT A	Pacific Telephone
	PEREZ CAROL	Pacific Telephone
	PETERSON RICHARD L	Pacific Telephone
	SNYDER RONALD	Pacific Telephone
	KENDALL ROBERTA	Pacific Telephone
1954	Trustham Robt R EX	R. L. Polk & Co.
	TRUSTHAM ROBT PAINTNG	R. L. Polk & Co.
1948	Bach I A Mrs	Los Angeles Direct
1940	Bach Louis	Los Angeles Direct
1933	Bach Louis o	Los Angeles Direct
1928	Bach Louis	Los Angeles Direct
	Blaisdell J L	Los Angeles Direct

1504 PEARL ST

<u>Year</u>	<u>Uses</u>	<u>Source</u>
2006	No Current Listing	Haines Co., Inc.
1954	Robinson Richd EX	R. L. Polk & Co.
	AUBRY GEO	R. L. Polk & Co.
1948	Gesick E G	Los Angeles Directory Co.
1940	Watson Fred	Los Angeles Directory Co.

1506 PEARL ST

<u>Year</u>	<u>Uses</u>	<u>Source</u>
2006	LUNDKVISTB	Haines Co., Inc.
1970	SEALE ALLIE	Pacific Telephone
1954	Hammond Elsie D Mrs EXG 7132	R. L. Polk & Co.
1948	Deveraux M W	Los Angeles Direct
1940	Wallace J G	Los Angeles Direct

1508 PEARL ST

<u>Year</u>	<u>Uses</u>
2006	No Current Listing
1954	Branko Joseph J EX
1948	Lepore A J
1940	Heyne W E

1509 PEARL ST

<u>Year</u>	<u>Uses</u>
2006	GOROGF

ctory Co. ctory Co. ctory Co. ctory Co. ctory Co.

tory Co. tory Co.

<u>Source</u>

Haines Co., Inc. R. L. Polk & Co. Los Angeles Directory Co. Los Angeles Directory Co.

<u>Source</u>

Haines Co., Inc.

<u>Year</u>	<u>Uses</u>
1985	SCHWAGER GARY & KAREN
1954	La Barre Douglas C EX
	LABARRE R
1948	LaBarre D C
1940	La Barre D C

1510 PEARL ST

<u>Uses</u>

<u>Year</u>

<u>Source</u>

Pacific Bell R. L. Polk & Co. R. L. Polk & Co. Los Angeles Directory Co. Los Angeles Directory Co.

<u>Source</u>

1970	DOMINGUEZ GUILLERNO	Pacific Telephone
1954	Wilson D C EX	R. L. Polk & Co.
1948	Marcus E B	Los Angeles Directory Co.
1940	Mc Dermid Harold	Los Angeles Directory Co.

1512 PEARL ST

<u>Year</u>	<u>Uses</u>	<u>Source</u>
2006	ELEMENTARY	Haines Co., Inc.
	New r OADS	Haines Co., Inc.
	SCHOOL	Haines Co., Inc.
1991	WALDORF SCHOOL SANTA MONICA THE	Pacific Bell
1985	JOHNSON CEDRIC B	Pacific Bell
	BETHESDA PSYCHOLOGICAL CLINIC	Pacific Bell
1970	MCWHORTER MONTY REV	Pacific Telephone
	HARPER ELL IS A	Pacific Telephone
1954	Bosio Philip EX	R. L. Polk & Co.

1515 PEARL ST

<u>Year</u>	<u>Uses</u>	<u>Source</u>
1991	COULOMBEMN	Pacific Bell
1985	COULOMBE FRANCE B	Pacific Bell
1975	COULOMBE FRANCE B	Pacific Telephone
1970	COULOINBE FRANCE B	Pacific Telephone
1954	Couilombe France B EXG 3385	R. L. Polk & Co.
	CAULOMBE FRANCE BR	R. L. Polk & Co.
1948	Coulombe F B	Los Angeles Directory Co.
1940	Martin E C Rev	Los Angeles Directory Co.
1520 PEARL ST		

<u>Year</u>	<u>Uses</u>	<u>Source</u>
2006	CHURCH	Haines Co., Inc.

<u>Year</u>	<u>Uses</u>
2006	GOOD SHEPHERD
1991	GOOD SHEPHERD BAPTIST CHURCH (SBC)
1985	FIRST SOUTHERN BAPTIST CHURCH
1975	FIRST SOUTHERN BAPTIST CHURCH

1525 PEARL ST

Haines Co., Inc. Pacific Bell

Pacific Bell Pacific Telephone

<u>Uses</u>	<u>Source</u>
LERNERAndy	Haines Co., Inc.
BEAMER ROBT D	Pacific Bell
BEAMER ROBT D	Pacific Bell
BEAMER VIRGINIA L	Pacific Telephone
Deffenbaugh Howard E EX	R. L. Polk & Co.
DEFFENBAUGH HOWARD E	R. L. Polk & Co.
Deffenbraugh H E	Los Angeles Directory Co.
	LERNERAndy BEAMER ROBT D BEAMER ROBT D BEAMER VIRGINIA L Deffenbaugh Howard E EX DEFFENBAUGH HOWARD E

1526 PEARL ST

<u>Year</u>	<u>Uses</u>	<u>Source</u>
1975	LAKE GENE	Pacific Telephone

<u>PINE</u>

1702 PINE

<u>Year</u>	<u>Uses</u>	<u>Source</u>
2000	BOURGHOLTZER Frank	Haines & Company
	MCLAREN Frank	Haines & Company
	MCLAREN Shena	Haines & Company

1703 PINE

<u>Year</u>	<u>Uses</u>
2000	PAYNE Jack

1709 PINE

<u>Year</u>	<u>Uses</u>
2000	SUTHERLAND Daniel

1710 PINE

<u>Year</u>	<u>Uses</u>
2000	BUDZYN P F

Source Haines & Company

Source Haines & Company

Source Haines & Company

1713 PINE

<u>Year</u>	<u>Uses</u>	<u>Source</u>
2000	HARDING Mark	Haines & Company
1714 PINE		
<u>Year</u>	<u>Uses</u>	<u>Source</u>
2000	HARNAGE Philip	Haines & Company
1719 PINE		
<u>Year</u>	<u>Uses</u>	<u>Source</u>
2000	EPSTEIN Peter	Haines & Company

PINE ST

1700 PINE ST

<u>Year</u>	<u>Uses</u>	<u>Source</u>
1957	SMITH LESTER P	Pacific Telephone
1954	SMITH LESTER P R	R. L. Polk & Co.
	TAFT C E	R. L. Polk & Co.
	ONSTOT W M	R. L. Polk & Co.
	MERKLE W G	R. L. Polk & Co.
1950	PHILLIPS GRACE R	Pacific Telephone
	CORNELL ED	Pacific Telephone
	SMITH LESTER P R	Pacific Telephone

1701 PINE ST

<u>Year</u>	<u>Uses</u>	<u>Source</u>
1985	WASHINGTON DELORES	Pacific Bell
1957	HOOLE ROBT W	Pacific Telephone
1954	PADILLA SAL	R. L. Polk & Co.
	LOFTON THOS KELLY	R. L. Polk & Co.
1950	PADILLA SAL R	Pacific Telephone
	HOGARD RUBY F	Pacific Telephone

1702 PINE ST

<u>Year</u>	<u>Uses</u>	<u>Source</u>
2006	MCLAREN Frank	Haines Co., Inc.
1985	BOURGHOLTER M	Pacific Bell
	MCLAREN SHENA & FRANK	Pacific Bell
1980	Steele Elizabeth	Pacific Telephone
1970	STRAUSBERG E	Pacific Telephone

<u>Year</u>	<u>Uses</u>
1965	STRAUSBERG ELSIE
1962	STRAUSBERG JACK
1958	STRAUSBERG JACK
1954	Weiner Milton G EX
	WEINER MILTON DR
1948	Mater Bernardus

1703 PINE ST

<u>Year</u>

1985

1980

1975

1970

1965

1962

1958

1954

1950

1948

Source

Pacific Telephone
Pacific Telephone
Pacific Telephone
R. L. Polk & Co.
R. L. Polk & Co.
Los Angeles Directory Co.

<u>Uses</u> Source Pacific Bell **OCONNELL-WEBER CARPET &** UPHOLSTERY SERVICE Pacific Telephone **OConnell Weber Carpet & Upholstery** Service PAYNE JACK Pacific Telephone HOLMSTROM FLOYD Pacific Telephone HOLMSTROM FLOYD Pacific Telephone Pacific Telephone GLASS CURT Pacific Telephone GLASS CURT R. L. Polk & Co. Glass Curt EX R. L. Polk & Co. GLASS CURT Pacific Telephone BAKER CHARITY Kuchar B E Los Angeles Directory Co.

1704 PINE ST

<u>Year</u>	<u>Uses</u>	<u>Source</u>
1976	Fields Roberta	Pacific Telephone
1975	FIELDS ROBERTA	Pacific Telephone
1957	STAFFORD R O	Pacific Telephone
1954	STAFFORD R0R	R. L. Polk & Co.
1950	STAFFORD RR	Pacific Telephone
	BOYLE NORMA R	Pacific Telephone

1705 PINE ST

<u>Year</u>	<u>Uses</u>	<u>Source</u>
1957	RANSDELI BERNARD R	Pacific Telephone
1954	RANSDELL BERNARD R	R. L. Polk & Co.
	MCCAULL MERLE W INVSTQR *ALONG BCH6-9041	R. L. Polk & Co.
1951	Pine Freeburgh K O r	Pacific Telephone & Telegraph Co.
1950	STARK WALTER L R	Pacific Telephone
	WRIGHT HARLANR	Pacific Telephone

<u>Year</u>	<u>Uses</u>	

1950 MIERS MYRTLE E R

1706 PINE ST

<u>Year</u>	<u>Uses</u>
1950	LAURL LILLIAN L R
	HEATON EARL R

1707 PINE ST

<u>Year</u>	<u>Uses</u>
1954	LOVE D W
1950	ROBINSON CHAS W JR R

1708 PINE ST

<u>Year</u>	<u>Uses</u>
1957	FORSYTH DAVID S
1954	FORSYTH DAVID S R
1950	FORSYTH DAVID S R

1709 PINE ST

<u>Year</u>	<u>Uses</u>
2006	MORLEY Nell
1985	BERGSON JACK & REBECCA
	HARVEY TRACIE
	HARVEY B H & R I
1980	HARVEY B H & R I
	HARVEY TRACIE
	Bergson Jack & Rebecca
1975	BERGSON JACK
1970	BERGSON JACK
	O DEA JAS
1965	BERGSON JACK
1962	BERGSON JACK
1958	BERGSON JACK R
1957	ATWOOD HELEN M
1954	ATWOOD HELEN M R
	Bergson Jack EX
1950	LOVGREN E R R
1948	Wolfe H A

<u>Source</u>

Pacific Telephone

<u>Source</u>

Pacific Telephone Pacific Telephone

<u>Source</u>

R. L. Polk & Co. Pacific Telephone

<u>Source</u>

Pacific Telephone R. L. Polk & Co. Pacific Telephone

<u>Source</u>

Haines Co., Inc. Pacific Bell Pacific Bell Pacific Bell Pacific Telephone R. L. Polk & Co. R. L. Polk & Co. Pacific Telephone Los Angeles Directory Co.

1710 PINE ST

<u>Year</u>	<u>Uses</u>	<u>Source</u>
2006	BUDZYN PF	Haines Co., Inc.
1985	BUDZYN JOS W	Pacific Bell
1980	Budzyn Joseph W	Pacific Telephone
1975	BUDZYN JOSEPH W	Pacific Telephone
1970	BUDZYN JOS W	Pacific Telephone
1965	BUDZYN JOS W	Pacific Telephone
1958	UDZYN JOS W	Pacific Telephone
1954	13udzyn Joe W	R. L. Polk & Co.
1948	Crowley E W	Los Angeles Directory

1713 PINE ST

<u>Year</u> <u>Uses</u>

2006	a HARDING Mark
1980	Woodford Percy Victor
	Woodford Peter K & Tip
1970	MOSES JEFFERSON H
1965	WOODFORD PERCY VICTOR
1964	MOSES JEFFERSON H
1962	WOODFORD PERCY VICTOR
1958	WOODFORD PERCY VICTOR R
1954	Woodford Percy V a EXG 7453
	WOODFORD PERCY VICTOR R
1948	Woodford P V

1714 PINE ST

<u>Year</u>	<u>Uses</u>
2006	HARNAGEPhillip
1985	SHEA PAMELA LEWIS
1958	(ELLY ZELMA M
1954	Kelly Wm
1951	Pine Sandoval Tomas O r
1948	Kelley Wm

1719 PINE ST

<u>Year</u>	<u>Uses</u>
2006	EPSTEIN Peter
1991	FONCHERLESTERE
	Foncher Lester E

y Co.

<u>Source</u>

Haines Co., Inc. Pacific Telephone R. L. Polk & Co. R. L. Polk & Co. Los Angeles Directory Co.

<u>Source</u>

Haines Co., Inc. Pacific Bell Pacific Telephone R. L. Polk & Co. Pacific Telephone & Telegraph Co. Los Angeles Directory Co.

<u>Source</u>

Haines Co., Inc. Pacific Bell Pacific Bell

<u>Year</u>	<u>Uses</u>	<u>Source</u>
1991	Fanchier V LOS ANGELES 3900161	Pacific Bell
	Fanchi DC 3987871	Pacific Bell
1985	FANCHERLESTERE	Pacific Bell
1980	Fancher Lester E	Pacific Telephone
1975	FANCHER LESTER E	Pacific Telephone
1970	FANCHER LESTER E	Pacific Telephone
1965	FANCLIER LESTER E	Pacific Telephone
1962	AVRL R ELOLSE	Pacific Telephone
1958	DAINLL CAR I- R	Pacific Telephone
	AVRIL R ELOISE	Pacific Telephone
1954	DARNELL CARL R	R. L. Polk & Co.
	Darnell Carl E EX	R. L. Polk & Co.
1948	Darnell C E	Los Angeles Directory Co.

1721 PINE ST

<u>Year</u>	<u>Uses</u>	<u>Source</u>
1954	SCHULTZ MARY E	R. L. Polk & Co.
1950	SICKEL DAVID P	Pacific Telephone
	GEYER HAROLD C	Pacific Telephone
	DESPEAUXM	Pacific Telephone

1700 3/4 PINE ST

<u>Year</u>	<u>Uses</u>	<u>Source</u>
1950	TETON EDITH C	Pacific Telephone

TARGET PROPERTY: ADDRESS NOT IDENTIFIED IN RESEARCH SOURCE

The following Target Property addresses were researched for this report, and the addresses were not identified in the research source.

Address Researched	Address Not Identified in Research Source
2425 16th Street	2004, 2003, 2001, 1999, 1996, 1995, 1992, 1990, 1986, 1981, 1976, 1972, 1971, 1969, 1967, 1966, 1964, 1963, 1961, 1960, 1957, 1956, 1955, 1952, 1951, 1950, 1949, 1948, 1947, 1946, 1945, 1944, 1942, 1940, 1939, 1938, 1937, 1936, 1935, 1934, 1933, 1932, 1931, 1930, 1929, 1928, 1927, 1926, 1925, 1924, 1923, 1921, 1920

ADJOINING PROPERTY: ADDRESSES NOT IDENTIFIED IN RESEARCH SOURCE

The following Adjoining Property addresses were researched for this report, and the addresses were not identified in research source.

Address Researched	Address Not Identified in Research Source
1402 MAPLE	2014, 2010, 2006, 2004, 2003, 2001, 1999, 1996, 1995, 1992, 1991, 1990, 1986, 1985, 1981, 1980, 1976, 1975, 1972, 1971, 1970, 1969, 1967, 1966, 1965, 1964, 1963, 1962, 1961, 1960, 1958, 1957, 1956, 1955, 1954, 1952, 1951, 1950, 1949, 1948, 1947, 1946, 1945, 1944, 1942, 1940, 1939, 1938, 1937, 1936, 1935, 1934, 1933, 1932, 1931, 1930, 1929, 1928, 1927, 1926, 1925, 1924, 1923, 1921, 1920
1402 MAPLE ST	2014, 2010, 2004, 2003, 2001, 2000, 1999, 1996, 1995, 1992, 1990, 1986, 1985, 1981, 1980, 1976, 1972, 1971, 1970, 1969, 1967, 1966, 1964, 1963, 1962, 1961, 1960, 1957, 1956, 1955, 1952, 1951, 1950, 1949, 1947, 1946, 1945, 1944, 1942, 1940, 1939, 1938, 1937, 1936, 1935, 1934, 1933, 1932, 1931, 1930, 1929, 1928, 1927, 1926, 1925, 1924, 1923, 1921, 1920
1406 MAPLE	2014, 2010, 2006, 2004, 2003, 2001, 1999, 1996, 1995, 1992, 1991, 1990, 1986, 1985, 1981, 1980, 1976, 1975, 1972, 1971, 1970, 1969, 1967, 1966, 1965, 1964, 1963, 1962, 1961, 1960, 1958, 1957, 1956, 1955, 1954, 1952, 1951, 1950, 1949, 1948, 1947, 1946, 1945, 1944, 1942, 1940, 1939, 1938, 1937, 1936, 1935, 1934, 1933, 1932, 1931, 1930, 1929, 1928, 1927, 1926, 1925, 1924, 1923, 1921, 1920
1406 MAPLE ST	2014, 2010, 2004, 2003, 2001, 2000, 1999, 1996, 1995, 1992, 1991, 1990, 1986, 1985, 1981, 1976, 1975, 1972, 1971, 1969, 1967, 1966, 1964, 1963, 1961, 1960, 1957, 1956, 1955, 1952, 1951, 1950, 1949, 1947, 1946, 1945, 1944, 1942, 1940, 1939, 1938, 1937, 1936, 1935, 1934, 1933, 1932, 1931, 1930, 1929, 1928, 1927, 1926, 1925, 1924, 1923, 1921, 1920
1411 MAPLE	2014, 2010, 2006, 2004, 2003, 2001, 1999, 1996, 1995, 1992, 1991, 1990, 1986, 1985, 1981, 1980, 1976, 1975, 1972, 1971, 1970, 1969, 1967, 1966, 1965, 1964, 1963, 1962, 1961, 1960, 1958, 1957, 1956, 1955, 1954, 1952, 1951, 1950, 1949, 1948, 1947, 1946, 1945, 1944, 1942, 1940, 1939, 1938, 1937, 1936, 1935, 1934, 1933, 1932, 1931, 1930, 1929, 1928, 1927, 1926, 1925, 1924, 1923, 1921, 1920
1411 MAPLE ST	2014, 2010, 2004, 2003, 2001, 2000, 1999, 1996, 1995, 1992, 1991, 1990, 1986, 1985, 1981, 1976, 1975, 1972, 1971, 1970, 1969, 1967, 1966, 1964, 1963, 1961, 1960, 1958, 1957, 1956, 1955, 1954, 1952, 1951, 1950, 1949, 1948, 1947, 1946, 1945, 1944, 1942, 1940, 1939, 1938, 1937, 1936, 1935, 1934, 1933, 1932, 1931, 1930, 1929, 1928, 1927, 1926, 1925, 1924, 1923, 1921, 1920
1411A MAPLE ST	2014, 2010, 2006, 2004, 2003, 2001, 2000, 1999, 1996, 1995, 1992, 1991, 1990, 1986, 1985, 1981, 1980, 1976, 1975, 1972, 1971, 1970, 1969, 1967, 1966, 1965, 1964, 1963, 1961, 1960, 1957, 1956, 1955, 1954, 1952, 1951, 1950, 1949, 1948, 1947, 1946, 1945, 1944, 1942, 1940, 1939, 1938, 1937, 1936, 1935, 1934, 1933, 1932, 1931, 1930, 1929, 1928, 1927, 1926, 1925, 1924, 1923, 1921, 1920

Address Researched	Address Not Identified in Research Source
1411B MAPLE ST	2014, 2010, 2006, 2004, 2003, 2001, 2000, 1999, 1996, 1995, 1992, 1991, 1990, 1986, 1985, 1981, 1980, 1976, 1975, 1972, 1971, 1970, 1969, 1967, 1966, 1965, 1964, 1963, 1962, 1961, 1960, 1957, 1956, 1955, 1954, 1952, 1951, 1950, 1949, 1948, 1947, 1946, 1945, 1944, 1942, 1940, 1939, 1938, 1937, 1936, 1935, 1934, 1933, 1932, 1931, 1930, 1929, 1928, 1927, 1926, 1925, 1924, 1923, 1921, 1920
1412 MAPLE ST	2014, 2010, 2006, 2004, 2003, 2001, 2000, 1999, 1996, 1995, 1992, 1991, 1990, 1986, 1985, 1981, 1976, 1975, 1972, 1971, 1970, 1969, 1967, 1966, 1964, 1963, 1961, 1960, 1957, 1956, 1955, 1952, 1951, 1950, 1949, 1947, 1946, 1945, 1944, 1942, 1940, 1939, 1938, 1937, 1936, 1935, 1934, 1933, 1932, 1931, 1930, 1929, 1928, 1927, 1926, 1925, 1924, 1923, 1921, 1920
1416 MAPLE	2014, 2010, 2006, 2004, 2003, 2001, 2000, 1999, 1996, 1995, 1992, 1991, 1990, 1986, 1985, 1981, 1980, 1976, 1975, 1972, 1971, 1970, 1969, 1967, 1966, 1965, 1964, 1963, 1962, 1961, 1960, 1958, 1957, 1956, 1955, 1954, 1952, 1951, 1950, 1949, 1948, 1947, 1946, 1945, 1944, 1942, 1940, 1939, 1938, 1937, 1935, 1934, 1933, 1932, 1931, 1930, 1929, 1928, 1927, 1926, 1925, 1924, 1923, 1921, 1920
1416 MAPLE ST	2014, 2010, 2006, 2004, 2003, 2001, 2000, 1999, 1996, 1995, 1992, 1991, 1990, 1986, 1985, 1981, 1980, 1976, 1975, 1972, 1971, 1970, 1969, 1967, 1966, 1965, 1964, 1963, 1961, 1960, 1957, 1956, 1955, 1952, 1951, 1950, 1949, 1947, 1946, 1945, 1944, 1942, 1939, 1938, 1937, 1936, 1935, 1934, 1932, 1931, 1930, 1929, 1928, 1927, 1926, 1925, 1924, 1923, 1921, 1920
1417 MAPLE	2014, 2010, 2006, 2004, 2003, 2001, 1999, 1996, 1995, 1992, 1991, 1990, 1986, 1985, 1981, 1980, 1976, 1975, 1972, 1971, 1969, 1967, 1966, 1965, 1964, 1963, 1962, 1961, 1960, 1958, 1957, 1956, 1955, 1954, 1952, 1951, 1950, 1949, 1948, 1947, 1946, 1945, 1944, 1942, 1940, 1939, 1938, 1937, 1935, 1934, 1933, 1932, 1931, 1930, 1929, 1928, 1927, 1926, 1925, 1923, 1921, 1920
1417 MAPLE ST	2014, 2010, 2004, 2003, 2001, 2000, 1999, 1996, 1995, 1992, 1991, 1990, 1986, 1981, 1976, 1972, 1971, 1970, 1969, 1967, 1966, 1964, 1963, 1961, 1960, 1958, 1957, 1956, 1955, 1952, 1951, 1950, 1949, 1947, 1946, 1945, 1944, 1942, 1939, 1938, 1937, 1936, 1935, 1934, 1932, 1931, 1930, 1929, 1928, 1927, 1926, 1925, 1924, 1923, 1921, 1920
1418 MAPLE	2014, 2010, 2006, 2004, 2003, 2001, 1999, 1996, 1995, 1992, 1991, 1990, 1986, 1985, 1981, 1980, 1976, 1975, 1972, 1971, 1970, 1969, 1967, 1966, 1965, 1964, 1963, 1962, 1961, 1960, 1958, 1957, 1956, 1955, 1954, 1952, 1951, 1950, 1949, 1948, 1947, 1946, 1945, 1944, 1942, 1940, 1939, 1938, 1937, 1936, 1935, 1934, 1933, 1932, 1931, 1930, 1929, 1928, 1927, 1926, 1925, 1924, 1923, 1921, 1920
1418 MAPLE ST	2014, 2010, 2004, 2003, 2001, 2000, 1999, 1996, 1995, 1992, 1990, 1986, 1981, 1976, 1972, 1971, 1969, 1967, 1966, 1964, 1963, 1962, 1961, 1960, 1958, 1957, 1956, 1955, 1954, 1952, 1951, 1950, 1949, 1948, 1947, 1946, 1945, 1944, 1942, 1940, 1939, 1938, 1937, 1936, 1935, 1934, 1933, 1932, 1931, 1930, 1929, 1928, 1927, 1926, 1925, 1924, 1923, 1921, 1920
1419 MAPLE	2014, 2010, 2006, 2004, 2003, 2001, 1999, 1996, 1995, 1992, 1991, 1990, 1986, 1985, 1981, 1980, 1976, 1975, 1972, 1971, 1970, 1969, 1967, 1966, 1965, 1964, 1963, 1962, 1961, 1960, 1958, 1957, 1956, 1955, 1954, 1952, 1951, 1950, 1949, 1948, 1947, 1946, 1945, 1944, 1942, 1940, 1939, 1938, 1937, 1936, 1935, 1934, 1933, 1932, 1931, 1930, 1929, 1928, 1927, 1926, 1925, 1924, 1923, 1921, 1920
1419 MAPLE ST	2014, 2010, 2004, 2003, 2001, 2000, 1999, 1996, 1995, 1992, 1991, 1990, 1986, 1981, 1980, 1976, 1972, 1971, 1970, 1969, 1967, 1966, 1964, 1963, 1961, 1960, 1957, 1956, 1955, 1952, 1951, 1950, 1949, 1947, 1946, 1945, 1944, 1942, 1940, 1939, 1938, 1937, 1936, 1935, 1934, 1933, 1932, 1931, 1930, 1929, 1928, 1927, 1926, 1925, 1924, 1923, 1921, 1920
1419A MAPLE ST	2014, 2010, 2006, 2004, 2003, 2001, 2000, 1999, 1996, 1995, 1992, 1991, 1990, 1986, 1985, 1981, 1980, 1976, 1972, 1971, 1970, 1969, 1967, 1966, 1965, 1964, 1963, 1962, 1961, 1960, 1958, 1957, 1956, 1955, 1954, 1952, 1951, 1950, 1949, 1948, 1947, 1946, 1945, 1944, 1942, 1940, 1939, 1938, 1937, 1936, 1935, 1934, 1933, 1932, 1931, 1930, 1929, 1928, 1927, 1926, 1925, 1924, 1923, 1921, 1920

Address Researched	Address Not Identified in Research Source
1502 MAPLE ST	2014, 2010, 2004, 2003, 2001, 2000, 1999, 1996, 1995, 1992, 1991, 1990, 1986, 1981, 1976, 1972, 1971, 1970, 1969, 1967, 1966, 1965, 1964, 1963, 1961, 1960, 1957, 1956, 1955, 1952, 1951, 1950, 1949, 1947, 1946, 1945, 1944, 1942, 1940, 1939, 1938, 1937, 1936, 1935, 1934, 1933, 1932, 1931, 1930, 1929, 1928, 1927, 1926, 1925, 1924, 1923, 1921, 1920
1420 1/2 MAPLE ST	2014, 2010, 2006, 2004, 2003, 2001, 2000, 1999, 1996, 1995, 1992, 1991, 1990, 1986, 1985, 1981, 1980, 1976, 1972, 1971, 1970, 1969, 1967, 1966, 1965, 1964, 1963, 1961, 1960, 1957, 1956, 1955, 1954, 1952, 1951, 1950, 1949, 1948, 1947, 1946, 1945, 1944, 1942, 1940, 1939, 1938, 1937, 1936, 1935, 1934, 1933, 1932, 1931, 1930, 1929, 1928, 1927, 1926, 1925, 1924, 1923, 1921, 1920
1420 MAPLE	2014, 2010, 2006, 2004, 2003, 2001, 1999, 1996, 1995, 1992, 1991, 1990, 1986, 1985, 1981, 1980, 1976, 1975, 1972, 1971, 1970, 1969, 1967, 1966, 1965, 1964, 1963, 1962, 1961, 1960, 1958, 1957, 1956, 1955, 1954, 1952, 1951, 1950, 1949, 1948, 1947, 1946, 1945, 1944, 1942, 1940, 1939, 1938, 1937, 1936, 1935, 1934, 1933, 1932, 1931, 1930, 1929, 1928, 1927, 1926, 1925, 1924, 1923, 1921, 1920
1420 MAPLE ST	2014, 2010, 2004, 2003, 2001, 2000, 1999, 1996, 1995, 1992, 1991, 1990, 1986, 1981, 1976, 1975, 1972, 1971, 1970, 1969, 1967, 1966, 1964, 1963, 1961, 1960, 1957, 1956, 1955, 1952, 1951, 1950, 1949, 1948, 1947, 1946, 1945, 1944, 1942, 1940, 1939, 1938, 1937, 1936, 1935, 1934, 1933, 1932, 1931, 1930, 1929, 1928, 1927, 1926, 1925, 1924, 1923, 1921, 1920
1421 MAPLE	2014, 2010, 2006, 2004, 2003, 2001, 1999, 1996, 1995, 1992, 1991, 1990, 1986, 1985, 1981, 1980, 1976, 1975, 1972, 1971, 1970, 1969, 1967, 1966, 1965, 1964, 1963, 1962, 1961, 1960, 1958, 1957, 1956, 1955, 1954, 1952, 1951, 1950, 1949, 1948, 1947, 1946, 1945, 1944, 1942, 1940, 1939, 1938, 1937, 1936, 1935, 1934, 1933, 1932, 1931, 1930, 1929, 1928, 1927, 1926, 1925, 1924, 1923, 1921, 1920
1421 MAPLE ST	2014, 2010, 2006, 2004, 2003, 2001, 2000, 1999, 1996, 1995, 1992, 1991, 1990, 1986, 1985, 1981, 1980, 1976, 1975, 1972, 1971, 1970, 1969, 1967, 1966, 1965, 1964, 1963, 1961, 1960, 1957, 1956, 1955, 1952, 1951, 1950, 1949, 1947, 1946, 1945, 1944, 1942, 1940, 1939, 1938, 1937, 1936, 1935, 1934, 1933, 1932, 1931, 1930, 1929, 1928, 1927, 1926, 1925, 1924, 1923, 1921, 1920
1422 1/2 MAPLE ST	2014, 2010, 2006, 2004, 2003, 2001, 2000, 1999, 1996, 1995, 1992, 1991, 1990, 1986, 1985, 1981, 1980, 1976, 1975, 1972, 1971, 1970, 1969, 1967, 1966, 1965, 1964, 1963, 1962, 1961, 1960, 1957, 1956, 1955, 1954, 1952, 1951, 1950, 1949, 1948, 1947, 1946, 1945, 1944, 1942, 1940, 1939, 1938, 1937, 1936, 1935, 1934, 1933, 1932, 1931, 1930, 1929, 1928, 1927, 1926, 1925, 1924, 1923, 1921, 1920
1422 MAPLE ST	2014, 2010, 2006, 2004, 2003, 2001, 2000, 1999, 1996, 1995, 1992, 1991, 1990, 1986, 1985, 1981, 1976, 1975, 1972, 1971, 1970, 1969, 1967, 1966, 1964, 1963, 1961, 1960, 1957, 1956, 1955, 1952, 1951, 1950, 1949, 1948, 1947, 1946, 1945, 1944, 1942, 1940, 1939, 1938, 1937, 1936, 1935, 1934, 1933, 1932, 1931, 1930, 1929, 1928, 1927, 1926, 1925, 1924, 1923, 1921, 1920
1424 MAPLE ST	2014, 2010, 2006, 2004, 2003, 2001, 2000, 1999, 1996, 1995, 1992, 1991, 1990, 1986, 1981, 1976, 1972, 1971, 1970, 1969, 1967, 1966, 1965, 1964, 1963, 1961, 1960, 1957, 1956, 1955, 1952, 1951, 1950, 1949, 1948, 1947, 1946, 1945, 1944, 1942, 1940, 1939, 1938, 1937, 1936, 1935, 1934, 1933, 1932, 1931, 1930, 1929, 1928, 1927, 1926, 1925, 1924, 1923, 1921, 1920
1425 MAPLE	2014, 2010, 2006, 2004, 2003, 2001, 1999, 1996, 1995, 1992, 1991, 1990, 1986, 1985, 1981, 1980, 1976, 1975, 1972, 1971, 1969, 1967, 1966, 1965, 1964, 1963, 1962, 1961, 1960, 1958, 1957, 1956, 1955, 1954, 1952, 1951, 1950, 1949, 1948, 1947, 1946, 1945, 1944, 1942, 1940, 1939, 1938, 1937, 1935, 1934, 1933, 1932, 1931, 1930, 1929, 1928, 1927, 1926, 1925, 1924, 1923, 1921, 1920
1425 MAPLE ST	2014, 2010, 2004, 2003, 2001, 2000, 1999, 1996, 1995, 1992, 1991, 1990, 1986, 1981, 1976, 1975, 1972, 1971, 1970, 1969, 1967, 1966, 1965, 1964, 1963, 1961, 1960, 1957, 1956, 1955, 1952, 1951, 1950, 1949, 1947, 1946, 1945, 1944, 1942, 1939, 1938, 1937, 1936, 1935, 1934, 1932, 1931, 1930, 1929, 1928, 1927, 1926, 1925, 1924, 1923, 1921, 1920

Address Researched	Address Not Identified in Research Source
1426 MAPLE	2014, 2010, 2006, 2004, 2003, 2001, 1999, 1996, 1995, 1992, 1991, 1990, 1986, 1985, 1981, 1980, 1976, 1975, 1972, 1971, 1970, 1969, 1967, 1966, 1965, 1964, 1963, 1962, 1961, 1960, 1958, 1957, 1956, 1955, 1954, 1952, 1951, 1950, 1949, 1948, 1947, 1946, 1945, 1944, 1942, 1940, 1939, 1938, 1937, 1936, 1935, 1934, 1933, 1932, 1931, 1930, 1929, 1928, 1927, 1926, 1925, 1924, 1923, 1921, 1920
1426 MAPLE ST	2014, 2010, 2004, 2003, 2001, 2000, 1999, 1996, 1995, 1992, 1991, 1990, 1986, 1981, 1976, 1972, 1971, 1969, 1967, 1966, 1965, 1964, 1963, 1961, 1960, 1957, 1956, 1955, 1952, 1951, 1950, 1949, 1948, 1947, 1946, 1945, 1944, 1942, 1940, 1939, 1938, 1937, 1936, 1935, 1934, 1933, 1932, 1931, 1930, 1929, 1928, 1927, 1926, 1925, 1924, 1923, 1921, 1920
1501 OCEAN PARK BLVD	2014, 2010, 2004, 2003, 2001, 1999, 1996, 1995, 1992, 1991, 1990, 1986, 1985, 1981, 1980, 1976, 1975, 1972, 1971, 1969, 1967, 1966, 1964, 1963, 1961, 1960, 1958, 1957, 1956, 1955, 1952, 1951, 1950, 1949, 1948, 1947, 1946, 1945, 1944, 1942, 1940, 1939, 1938, 1937, 1936, 1935, 1934, 1933, 1932, 1931, 1930, 1929, 1928, 1927, 1926, 1925, 1924, 1923, 1921, 1920
1501 PEARL	2014, 2010, 2006, 2004, 2003, 2001, 1999, 1996, 1995, 1992, 1991, 1990, 1986, 1985, 1981, 1980, 1976, 1975, 1972, 1971, 1970, 1969, 1967, 1966, 1965, 1964, 1963, 1962, 1961, 1960, 1958, 1957, 1956, 1955, 1954, 1952, 1951, 1950, 1949, 1948, 1947, 1946, 1945, 1944, 1942, 1940, 1939, 1938, 1937, 1935, 1934, 1933, 1932, 1931, 1930, 1929, 1928, 1927, 1926, 1925, 1924, 1923, 1921, 1920
1501 PEARL ST	2014, 2010, 2004, 2003, 2001, 2000, 1999, 1996, 1995, 1992, 1990, 1986, 1981, 1980, 1976, 1972, 1971, 1969, 1967, 1966, 1965, 1964, 1963, 1962, 1961, 1960, 1958, 1957, 1956, 1955, 1952, 1951, 1950, 1949, 1947, 1946, 1945, 1944, 1942, 1939, 1938, 1937, 1936, 1935, 1934, 1932, 1931, 1930, 1929, 1927, 1926, 1925, 1924, 1923, 1921, 1920
1501A OCEAN PARK BLVD	2014, 2010, 2006, 2004, 2003, 2001, 2000, 1999, 1996, 1995, 1992, 1991, 1990, 1986, 1985, 1981, 1980, 1976, 1975, 1972, 1971, 1970, 1969, 1967, 1966, 1965, 1964, 1963, 1961, 1960, 1957, 1956, 1955, 1954, 1952, 1951, 1950, 1949, 1948, 1947, 1946, 1945, 1944, 1942, 1940, 1939, 1938, 1937, 1936, 1935, 1934, 1933, 1932, 1931, 1930, 1929, 1928, 1927, 1926, 1925, 1924, 1923, 1921, 1920
1501B OCEAN PARK BLVD	2014, 2010, 2006, 2004, 2003, 2001, 2000, 1999, 1996, 1995, 1992, 1991, 1990, 1986, 1985, 1981, 1980, 1976, 1975, 1972, 1971, 1970, 1969, 1967, 1966, 1965, 1964, 1963, 1962, 1961, 1960, 1957, 1956, 1955, 1952, 1951, 1950, 1949, 1948, 1947, 1946, 1945, 1944, 1942, 1940, 1939, 1938, 1937, 1936, 1935, 1934, 1933, 1932, 1931, 1930, 1929, 1928, 1927, 1926, 1925, 1924, 1923, 1921, 1920
1502 MAPLE	2014, 2010, 2006, 2004, 2003, 2001, 1999, 1996, 1995, 1992, 1991, 1990, 1986, 1985, 1981, 1980, 1976, 1975, 1972, 1971, 1970, 1969, 1967, 1966, 1965, 1964, 1963, 1962, 1961, 1960, 1958, 1957, 1956, 1955, 1954, 1952, 1951, 1950, 1949, 1948, 1947, 1946, 1945, 1944, 1942, 1940, 1939, 1938, 1937, 1936, 1935, 1934, 1933, 1932, 1931, 1930, 1929, 1928, 1927, 1926, 1925, 1924, 1923, 1921, 1920
1502 Maple St	2010, 2006, 2004, 2003, 2001, 2000, 1999, 1996, 1995, 1992, 1991, 1990, 1986, 1985, 1981, 1980, 1976, 1975, 1972, 1971, 1970, 1969, 1967, 1966, 1965, 1964, 1963, 1962, 1961, 1960, 1958, 1957, 1956, 1955, 1954, 1952, 1951, 1950, 1949, 1948, 1947, 1946, 1945, 1944, 1942, 1940, 1939, 1938, 1937, 1936, 1935, 1934, 1933, 1932, 1931, 1930, 1929, 1928, 1927, 1926, 1925, 1924, 1923, 1921, 1920
1503 MAPLE	2014, 2010, 2006, 2004, 2003, 2001, 1999, 1996, 1995, 1992, 1991, 1990, 1986, 1985, 1981, 1980, 1976, 1975, 1972, 1971, 1970, 1969, 1967, 1966, 1965, 1964, 1963, 1962, 1961, 1960, 1958, 1957, 1956, 1955, 1954, 1952, 1951, 1950, 1949, 1948, 1947, 1946, 1945, 1944, 1942, 1940, 1939, 1938, 1937, 1936, 1935, 1934, 1933, 1932, 1931, 1930, 1929, 1928, 1927, 1926, 1925, 1924, 1923, 1921, 1920
1503 MAPLE ST	2014, 2010, 2004, 2003, 2001, 2000, 1999, 1996, 1995, 1992, 1991, 1990, 1986, 1985, 1981, 1976, 1972, 1971, 1970, 1969, 1967, 1966, 1964, 1963, 1962, 1961, 1960, 1957, 1956, 1955, 1952, 1951, 1950, 1949, 1947, 1946, 1945, 1944, 1942, 1939, 1938, 1937, 1936, 1935, 1934, 1933, 1932, 1931, 1930, 1929, 1928, 1927, 1926, 1925, 1924, 1923, 1921, 1920

Address Researched	Address Not Identified in Research Source
1503 Maple St	2006, 2004, 2003, 2001, 2000, 1999, 1996, 1995, 1992, 1991, 1990, 1986, 1985, 1981, 1980, 1976, 1975, 1972, 1971, 1970, 1969, 1967, 1966, 1965, 1964, 1963, 1962, 1961, 1960, 1958, 1957, 1956, 1955, 1954, 1952, 1951, 1950, 1949, 1948, 1947, 1946, 1945, 1944, 1942, 1940, 1939, 1938, 1937, 1936, 1935, 1934, 1933, 1932, 1931, 1930, 1929, 1928, 1927, 1926, 1925, 1924, 1923, 1921, 1920
1504 1/2 MAPLE ST	2014, 2010, 2006, 2004, 2003, 2001, 2000, 1999, 1996, 1995, 1992, 1991, 1990, 1986, 1985, 1981, 1980, 1976, 1972, 1971, 1970, 1969, 1967, 1966, 1965, 1964, 1963, 1962, 1961, 1960, 1957, 1956, 1955, 1954, 1952, 1951, 1950, 1949, 1948, 1947, 1946, 1945, 1944, 1942, 1940, 1939, 1938, 1937, 1936, 1935, 1934, 1933, 1932, 1931, 1930, 1929, 1928, 1927, 1926, 1925, 1924, 1923, 1921, 1920
1504 3/4 MAPLE ST	2014, 2010, 2006, 2004, 2003, 2001, 2000, 1999, 1996, 1995, 1992, 1991, 1990, 1986, 1981, 1980, 1976, 1972, 1971, 1970, 1969, 1967, 1966, 1965, 1964, 1963, 1962, 1961, 1960, 1957, 1956, 1955, 1954, 1952, 1951, 1950, 1949, 1948, 1947, 1946, 1945, 1944, 1942, 1940, 1939, 1938, 1937, 1936, 1935, 1934, 1933, 1932, 1931, 1930, 1929, 1928, 1927, 1926, 1925, 1924, 1923, 1921, 1920
1504 MAPLE	2014, 2010, 2006, 2004, 2003, 2001, 1999, 1996, 1995, 1992, 1991, 1990, 1986, 1985, 1981, 1980, 1976, 1975, 1972, 1971, 1970, 1969, 1967, 1966, 1965, 1964, 1963, 1962, 1961, 1960, 1958, 1957, 1956, 1955, 1954, 1952, 1951, 1950, 1949, 1948, 1947, 1946, 1945, 1944, 1942, 1940, 1939, 1938, 1937, 1936, 1935, 1934, 1933, 1932, 1931, 1930, 1929, 1928, 1927, 1926, 1925, 1924, 1923, 1921, 1920
1504 MAPLE ST	2014, 2010, 2004, 2003, 2001, 2000, 1999, 1996, 1995, 1992, 1991, 1990, 1986, 1981, 1976, 1972, 1971, 1970, 1969, 1967, 1966, 1965, 1964, 1963, 1962, 1961, 1960, 1958, 1957, 1956, 1955, 1952, 1951, 1950, 1949, 1947, 1946, 1945, 1944, 1942, 1940, 1939, 1938, 1937, 1936, 1935, 1934, 1933, 1932, 1931, 1930, 1929, 1928, 1927, 1926, 1925, 1924, 1923, 1921, 1920
1504 PEARL ST	2014, 2010, 2004, 2003, 2001, 2000, 1999, 1996, 1995, 1992, 1991, 1990, 1986, 1985, 1981, 1980, 1976, 1975, 1972, 1971, 1970, 1969, 1967, 1966, 1965, 1964, 1963, 1962, 1961, 1960, 1958, 1957, 1956, 1955, 1952, 1951, 1950, 1949, 1947, 1946, 1945, 1944, 1942, 1939, 1938, 1937, 1936, 1935, 1934, 1933, 1932, 1931, 1930, 1929, 1928, 1927, 1926, 1925, 1924, 1923, 1921, 1920
1506 1/2 MAPLE ST	2014, 2010, 2006, 2004, 2003, 2001, 2000, 1999, 1996, 1995, 1992, 1991, 1990, 1986, 1985, 1981, 1980, 1976, 1972, 1971, 1970, 1969, 1967, 1966, 1965, 1964, 1963, 1961, 1960, 1957, 1956, 1955, 1954, 1952, 1951, 1950, 1949, 1948, 1947, 1946, 1945, 1944, 1942, 1940, 1939, 1938, 1937, 1936, 1935, 1934, 1933, 1932, 1931, 1930, 1929, 1928, 1927, 1926, 1925, 1924, 1923, 1921, 1920
1506 MAPLE	2014, 2010, 2006, 2004, 2003, 2001, 1999, 1996, 1995, 1992, 1991, 1990, 1986, 1985, 1981, 1980, 1976, 1975, 1972, 1971, 1970, 1969, 1967, 1966, 1965, 1964, 1963, 1962, 1961, 1960, 1958, 1957, 1956, 1955, 1954, 1952, 1951, 1950, 1949, 1948, 1947, 1946, 1945, 1944, 1942, 1940, 1939, 1938, 1937, 1936, 1935, 1934, 1933, 1932, 1931, 1930, 1929, 1928, 1927, 1926, 1925, 1924, 1923, 1921, 1920
1506 MAPLE ST	2014, 2010, 2006, 2004, 2003, 2001, 2000, 1999, 1996, 1995, 1992, 1991, 1990, 1986, 1981, 1976, 1975, 1972, 1971, 1970, 1969, 1967, 1966, 1965, 1964, 1963, 1962, 1961, 1960, 1958, 1957, 1956, 1955, 1952, 1951, 1950, 1949, 1947, 1946, 1945, 1944, 1942, 1940, 1939, 1938, 1937, 1936, 1935, 1934, 1933, 1932, 1931, 1930, 1929, 1928, 1927, 1926, 1925, 1924, 1923, 1921, 1920
1506 PEARL	2014, 2010, 2006, 2004, 2003, 2001, 1999, 1996, 1995, 1992, 1991, 1990, 1986, 1985, 1981, 1980, 1976, 1975, 1972, 1971, 1970, 1969, 1967, 1966, 1965, 1964, 1963, 1962, 1961, 1960, 1958, 1957, 1956, 1955, 1954, 1952, 1951, 1950, 1949, 1948, 1947, 1946, 1945, 1944, 1942, 1940, 1939, 1938, 1937, 1936, 1935, 1934, 1933, 1932, 1931, 1930, 1929, 1928, 1927, 1926, 1925, 1924, 1923, 1921, 1920
1506 PEARL ST	2014, 2010, 2004, 2003, 2001, 2000, 1999, 1996, 1995, 1992, 1991, 1990, 1986, 1985, 1981, 1980, 1976, 1975, 1972, 1971, 1969, 1967, 1966, 1965, 1964, 1963, 1962, 1961, 1960, 1958, 1957, 1956, 1955, 1952, 1951, 1950, 1949, 1947, 1946, 1945, 1944, 1942, 1939, 1938, 1937, 1936, 1935, 1934, 1933, 1932, 1931, 1930, 1929, 1928, 1927, 1926, 1925, 1924, 1923, 1921, 1920

Address Researched	Address Not Identified in Research Source
1507 MAPLE	2014, 2010, 2006, 2004, 2003, 2001, 1999, 1996, 1995, 1992, 1991, 1990, 1986, 1985, 1981, 1980, 1976, 1975, 1972, 1971, 1970, 1969, 1967, 1966, 1965, 1964, 1963, 1962, 1961, 1960, 1958, 1957, 1956, 1955, 1954, 1952, 1951, 1950, 1949, 1948, 1947, 1946, 1945, 1944, 1942, 1940, 1939, 1938, 1937, 1936, 1935, 1934, 1933, 1932, 1931, 1930, 1929, 1928, 1927, 1926, 1925, 1924, 1923, 1921, 1920
1507 MAPLE ST	2014, 2010, 2004, 2003, 2001, 2000, 1999, 1996, 1995, 1992, 1991, 1990, 1986, 1985, 1981, 1976, 1975, 1972, 1971, 1970, 1969, 1967, 1966, 1964, 1963, 1962, 1961, 1960, 1957, 1956, 1955, 1952, 1951, 1950, 1949, 1947, 1946, 1945, 1944, 1942, 1939, 1938, 1937, 1936, 1935, 1934, 1933, 1932, 1931, 1930, 1929, 1928, 1927, 1926, 1925, 1924, 1923, 1921, 1920
1507 OCEAN PARK BLVD	2014, 2010, 2006, 2004, 2003, 2001, 1999, 1996, 1995, 1992, 1991, 1990, 1986, 1985, 1981, 1980, 1976, 1975, 1972, 1971, 1969, 1967, 1966, 1964, 1963, 1961, 1960, 1957, 1956, 1955, 1954, 1952, 1951, 1950, 1949, 1948, 1947, 1946, 1945, 1944, 1942, 1940, 1939, 1938, 1937, 1936, 1935, 1934, 1933, 1932, 1931, 1930, 1929, 1928, 1927, 1926, 1925, 1924, 1923, 1921, 1920
1507A MAPLE ST	2014, 2010, 2006, 2004, 2003, 2001, 2000, 1999, 1996, 1995, 1992, 1991, 1990, 1986, 1985, 1981, 1980, 1976, 1975, 1972, 1971, 1970, 1969, 1967, 1966, 1965, 1964, 1963, 1961, 1960, 1958, 1957, 1956, 1955, 1954, 1952, 1951, 1950, 1949, 1948, 1947, 1946, 1945, 1944, 1942, 1940, 1939, 1938, 1937, 1936, 1935, 1934, 1933, 1932, 1931, 1930, 1929, 1928, 1927, 1926, 1925, 1924, 1923, 1921, 1920
1507A OCEAN PARK BLVD	2014, 2010, 2006, 2004, 2003, 2001, 2000, 1999, 1996, 1995, 1992, 1991, 1990, 1986, 1985, 1981, 1980, 1976, 1975, 1972, 1971, 1970, 1969, 1967, 1966, 1965, 1964, 1963, 1961, 1960, 1958, 1957, 1956, 1955, 1954, 1952, 1951, 1950, 1949, 1948, 1947, 1946, 1945, 1944, 1942, 1940, 1939, 1938, 1937, 1936, 1935, 1934, 1933, 1932, 1931, 1930, 1929, 1928, 1927, 1926, 1925, 1924, 1923, 1921, 1920
1507B OCEAN PARK BLVD	2014, 2010, 2006, 2004, 2003, 2001, 2000, 1999, 1996, 1995, 1992, 1991, 1990, 1986, 1985, 1981, 1980, 1976, 1975, 1972, 1971, 1970, 1969, 1967, 1966, 1965, 1964, 1963, 1962, 1961, 1960, 1958, 1957, 1956, 1955, 1952, 1951, 1950, 1949, 1948, 1947, 1946, 1945, 1944, 1942, 1940, 1939, 1938, 1937, 1936, 1935, 1934, 1933, 1932, 1931, 1930, 1929, 1928, 1927, 1926, 1925, 1924, 1923, 1921, 1920
1507C OCEAN PARK BLVD	2014, 2010, 2006, 2004, 2003, 2001, 2000, 1999, 1996, 1995, 1992, 1991, 1990, 1986, 1985, 1981, 1980, 1976, 1975, 1972, 1971, 1970, 1969, 1967, 1966, 1965, 1964, 1963, 1962, 1961, 1960, 1957, 1956, 1955, 1952, 1951, 1950, 1949, 1948, 1947, 1946, 1945, 1944, 1942, 1940, 1939, 1938, 1937, 1936, 1935, 1934, 1933, 1932, 1931, 1930, 1929, 1928, 1927, 1926, 1925, 1924, 1923, 1921, 1920
1508 1/2 MAPLE ST	2014, 2010, 2006, 2004, 2003, 2001, 2000, 1999, 1996, 1995, 1992, 1991, 1990, 1986, 1985, 1981, 1980, 1976, 1972, 1971, 1970, 1969, 1967, 1966, 1964, 1963, 1961, 1960, 1958, 1957, 1956, 1955, 1954, 1952, 1951, 1950, 1949, 1948, 1947, 1946, 1945, 1944, 1942, 1940, 1939, 1938, 1937, 1936, 1935, 1934, 1933, 1932, 1931, 1930, 1929, 1928, 1927, 1926, 1925, 1924, 1923, 1921, 1920
1508 3/4 MAPLE ST	2014, 2010, 2006, 2004, 2003, 2001, 2000, 1999, 1996, 1995, 1992, 1991, 1990, 1986, 1985, 1981, 1980, 1976, 1972, 1971, 1970, 1969, 1967, 1966, 1965, 1964, 1963, 1962, 1961, 1960, 1957, 1956, 1955, 1954, 1952, 1951, 1950, 1949, 1948, 1947, 1946, 1945, 1944, 1942, 1940, 1939, 1938, 1937, 1936, 1935, 1934, 1933, 1932, 1931, 1930, 1929, 1928, 1927, 1926, 1925, 1924, 1923, 1921, 1920
1508 MAPLE ST	2014, 2010, 2006, 2004, 2003, 2001, 2000, 1999, 1996, 1995, 1992, 1991, 1990, 1986, 1985, 1981, 1976, 1972, 1971, 1969, 1967, 1966, 1964, 1963, 1961, 1960, 1957, 1956, 1955, 1952, 1951, 1950, 1949, 1947, 1946, 1945, 1944, 1942, 1939, 1938, 1937, 1936, 1935, 1934, 1933, 1932, 1931, 1930, 1929, 1928, 1927, 1926, 1925, 1924, 1923, 1921, 1920
1508 PEARL	2014, 2010, 2006, 2004, 2003, 2001, 1999, 1996, 1995, 1992, 1991, 1990, 1986, 1985, 1981, 1980, 1976, 1975, 1972, 1971, 1970, 1969, 1967, 1966, 1965, 1964, 1963, 1962, 1961, 1960, 1958, 1957, 1956, 1955, 1954, 1952, 1951, 1950, 1949, 1948, 1947, 1946, 1945, 1944, 1942, 1940, 1939, 1938, 1937, 1936, 1935, 1934, 1933, 1932, 1931, 1930, 1929, 1928, 1927, 1926, 1925, 1924, 1923, 1921, 1920

Address Researched	Address Not Identified in Research Source
1508 PEARL ST	2014, 2010, 2004, 2003, 2001, 2000, 1999, 1996, 1995, 1992, 1991, 1990, 1986, 1985, 1981, 1980, 1976, 1975, 1972, 1971, 1970, 1969, 1967, 1966, 1965, 1964, 1963, 1962, 1961, 1960, 1958, 1957, 1956, 1955, 1952, 1951, 1950, 1949, 1947, 1946, 1945, 1944, 1942, 1939, 1938, 1937, 1936, 1935, 1934, 1933, 1932, 1931, 1930, 1929, 1928, 1927, 1926, 1925, 1924, 1923, 1921, 1920
1509 PEARL	2014, 2010, 2006, 2004, 2003, 2001, 1999, 1996, 1995, 1992, 1991, 1990, 1986, 1985, 1981, 1980, 1976, 1975, 1972, 1971, 1970, 1969, 1967, 1966, 1965, 1964, 1963, 1962, 1961, 1960, 1958, 1957, 1956, 1955, 1954, 1952, 1951, 1950, 1949, 1948, 1947, 1946, 1945, 1944, 1942, 1940, 1939, 1938, 1937, 1936, 1935, 1934, 1933, 1932, 1931, 1930, 1929, 1928, 1927, 1926, 1925, 1924, 1923, 1921, 1920
1509 PEARL ST	2014, 2010, 2004, 2003, 2001, 2000, 1999, 1996, 1995, 1992, 1991, 1990, 1986, 1981, 1980, 1976, 1975, 1972, 1971, 1970, 1969, 1967, 1966, 1965, 1964, 1963, 1962, 1961, 1960, 1958, 1957, 1956, 1955, 1952, 1951, 1950, 1949, 1947, 1946, 1945, 1944, 1942, 1939, 1938, 1937, 1936, 1935, 1934, 1933, 1932, 1931, 1930, 1929, 1928, 1927, 1926, 1925, 1924, 1923, 1921, 1920
1510 PEARL	2014, 2010, 2006, 2004, 2003, 2001, 1999, 1996, 1995, 1992, 1991, 1990, 1986, 1985, 1981, 1980, 1976, 1975, 1972, 1971, 1970, 1969, 1967, 1966, 1965, 1964, 1963, 1962, 1961, 1960, 1958, 1957, 1956, 1955, 1954, 1952, 1951, 1950, 1949, 1948, 1947, 1946, 1945, 1944, 1942, 1940, 1939, 1938, 1937, 1936, 1935, 1934, 1933, 1932, 1931, 1930, 1929, 1928, 1927, 1926, 1925, 1924, 1923, 1921, 1920
1510 PEARL ST	2014, 2010, 2006, 2004, 2003, 2001, 2000, 1999, 1996, 1995, 1992, 1991, 1990, 1986, 1985, 1981, 1980, 1976, 1975, 1972, 1971, 1969, 1967, 1966, 1965, 1964, 1963, 1962, 1961, 1960, 1958, 1957, 1956, 1955, 1952, 1951, 1950, 1949, 1947, 1946, 1945, 1944, 1942, 1939, 1938, 1937, 1936, 1935, 1934, 1933, 1932, 1931, 1930, 1929, 1928, 1927, 1926, 1925, 1924, 1923, 1921, 1920
1511 OCEAN PARK BLVD	2014, 2010, 2006, 2004, 2003, 2001, 2000, 1999, 1996, 1995, 1992, 1991, 1990, 1986, 1985, 1981, 1980, 1976, 1975, 1972, 1971, 1970, 1969, 1967, 1966, 1964, 1963, 1961, 1960, 1957, 1956, 1955, 1954, 1952, 1951, 1950, 1949, 1947, 1946, 1945, 1944, 1942, 1940, 1939, 1938, 1937, 1936, 1935, 1934, 1933, 1932, 1931, 1930, 1929, 1928, 1927, 1926, 1925, 1924, 1923, 1921, 1920
1511B OCEAN PARK BLVD	2014, 2010, 2006, 2004, 2003, 2001, 2000, 1999, 1996, 1995, 1992, 1991, 1990, 1986, 1985, 1981, 1980, 1976, 1975, 1972, 1971, 1969, 1967, 1966, 1964, 1963, 1961, 1960, 1957, 1956, 1955, 1952, 1951, 1950, 1949, 1948, 1947, 1946, 1945, 1944, 1942, 1940, 1939, 1938, 1937, 1936, 1935, 1934, 1933, 1932, 1931, 1930, 1929, 1928, 1927, 1926, 1925, 1924, 1923, 1921, 1920
1511C OCEAN PARK BLVD	2014, 2010, 2006, 2004, 2003, 2001, 2000, 1999, 1996, 1995, 1992, 1991, 1990, 1986, 1985, 1981, 1980, 1976, 1975, 1972, 1971, 1970, 1969, 1967, 1966, 1965, 1964, 1963, 1962, 1961, 1960, 1958, 1957, 1956, 1955, 1952, 1951, 1950, 1949, 1948, 1947, 1946, 1945, 1944, 1942, 1940, 1939, 1938, 1937, 1936, 1935, 1934, 1933, 1932, 1931, 1930, 1929, 1928, 1927, 1926, 1925, 1924, 1923, 1921, 1920
1512 OCEAN PARK BLVD	2014, 2010, 2006, 2004, 2003, 2001, 2000, 1999, 1996, 1995, 1992, 1991, 1990, 1986, 1985, 1981, 1980, 1976, 1975, 1972, 1971, 1970, 1969, 1967, 1966, 1964, 1963, 1961, 1960, 1958, 1957, 1956, 1955, 1954, 1952, 1951, 1950, 1949, 1948, 1947, 1946, 1945, 1944, 1942, 1940, 1939, 1938, 1937, 1936, 1935, 1934, 1933, 1932, 1931, 1930, 1929, 1928, 1927, 1926, 1925, 1924, 1923, 1921, 1920
1512 PEARL	2014, 2010, 2006, 2004, 2003, 2001, 1999, 1996, 1995, 1992, 1991, 1990, 1986, 1985, 1981, 1980, 1976, 1975, 1972, 1971, 1970, 1969, 1967, 1966, 1965, 1964, 1963, 1962, 1961, 1960, 1958, 1957, 1956, 1955, 1954, 1952, 1951, 1950, 1949, 1948, 1947, 1946, 1945, 1944, 1942, 1940, 1939, 1938, 1937, 1936, 1935, 1934, 1933, 1932, 1931, 1930, 1929, 1928, 1927, 1926, 1925, 1924, 1923, 1921, 1920
1512 PEARL ST	2014, 2010, 2004, 2003, 2001, 2000, 1999, 1996, 1995, 1992, 1990, 1986, 1981, 1980, 1976, 1975, 1972, 1971, 1969, 1967, 1966, 1965, 1964, 1963, 1962, 1961, 1960, 1958, 1957, 1956, 1955, 1952, 1951, 1950, 1949, 1948, 1947, 1946, 1945, 1944, 1942, 1940, 1939, 1938, 1937, 1936, 1935, 1934, 1933, 1932, 1931, 1930, 1929, 1928, 1927, 1926, 1925, 1924, 1923, 1921, 1920

Address Researched	Address Not Identified in Research Source
1514 MAPLE	2014, 2010, 2006, 2004, 2003, 2001, 1999, 1996, 1995, 1992, 1991, 1990, 1986, 1985, 1981, 1980, 1976, 1975, 1972, 1971, 1970, 1969, 1967, 1966, 1965, 1964, 1963, 1962, 1961, 1960, 1958, 1957, 1956, 1955, 1954, 1952, 1951, 1950, 1949, 1948, 1947, 1946, 1945, 1944, 1942, 1940, 1939, 1938, 1937, 1936, 1935, 1934, 1933, 1932, 1931, 1930, 1929, 1928, 1927, 1926, 1925, 1924, 1923, 1921, 1920
1514 MAPLE ST	2014, 2010, 2004, 2003, 2001, 2000, 1999, 1996, 1995, 1992, 1990, 1986, 1981, 1976, 1972, 1971, 1970, 1969, 1967, 1966, 1964, 1963, 1961, 1960, 1957, 1956, 1955, 1952, 1951, 1950, 1949, 1947, 1946, 1945, 1944, 1942, 1940, 1939, 1938, 1937, 1936, 1935, 1934, 1933, 1932, 1931, 1930, 1929, 1928, 1927, 1926, 1925, 1924, 1923, 1921, 1920
1515 MAPLE	2014, 2010, 2006, 2004, 2003, 2001, 1999, 1996, 1995, 1992, 1991, 1990, 1986, 1985, 1981, 1980, 1976, 1975, 1972, 1971, 1970, 1969, 1967, 1966, 1965, 1964, 1963, 1962, 1961, 1960, 1958, 1957, 1956, 1955, 1954, 1952, 1951, 1950, 1949, 1948, 1947, 1946, 1945, 1944, 1942, 1940, 1939, 1938, 1937, 1936, 1935, 1934, 1933, 1932, 1931, 1930, 1929, 1928, 1927, 1926, 1925, 1924, 1923, 1921, 1920
1515 MAPLE ST	2014, 2010, 2004, 2003, 2001, 2000, 1999, 1996, 1995, 1992, 1991, 1990, 1986, 1981, 1976, 1975, 1972, 1971, 1969, 1967, 1966, 1964, 1963, 1961, 1960, 1957, 1956, 1955, 1952, 1951, 1950, 1949, 1948, 1947, 1946, 1945, 1944, 1942, 1940, 1939, 1938, 1937, 1936, 1935, 1934, 1933, 1932, 1931, 1930, 1929, 1928, 1927, 1926, 1925, 1924, 1923, 1921, 1920
1515 Maple St	2006, 2004, 2003, 2001, 2000, 1999, 1996, 1995, 1992, 1991, 1990, 1986, 1985, 1981, 1980, 1976, 1975, 1972, 1971, 1970, 1969, 1967, 1966, 1965, 1964, 1963, 1962, 1961, 1960, 1958, 1957, 1956, 1955, 1954, 1952, 1951, 1950, 1949, 1948, 1947, 1946, 1945, 1944, 1942, 1940, 1939, 1938, 1937, 1936, 1935, 1934, 1933, 1932, 1931, 1930, 1929, 1928, 1927, 1926, 1925, 1924, 1923, 1921, 1920
1515 OCEAN PARK BLVD	2014, 2010, 2004, 2003, 2001, 1999, 1996, 1995, 1992, 1990, 1986, 1985, 1981, 1980, 1976, 1975, 1972, 1971, 1969, 1967, 1966, 1964, 1963, 1961, 1960, 1957, 1956, 1955, 1954, 1952, 1951, 1950, 1949, 1947, 1946, 1945, 1944, 1942, 1940, 1939, 1938, 1937, 1936, 1935, 1934, 1933, 1932, 1931, 1930, 1929, 1928, 1927, 1926, 1925, 1924, 1923, 1921, 1920
1515 PEARL	2014, 2010, 2006, 2004, 2003, 2001, 1999, 1996, 1995, 1992, 1991, 1990, 1986, 1985, 1981, 1980, 1976, 1975, 1972, 1971, 1970, 1969, 1967, 1966, 1965, 1964, 1963, 1962, 1961, 1960, 1958, 1957, 1956, 1955, 1954, 1952, 1951, 1950, 1949, 1948, 1947, 1946, 1945, 1944, 1942, 1940, 1939, 1938, 1937, 1936, 1935, 1934, 1933, 1932, 1931, 1930, 1929, 1928, 1927, 1926, 1925, 1924, 1923, 1921, 1920
1515 PEARL ST	2014, 2010, 2006, 2004, 2003, 2001, 2000, 1999, 1996, 1995, 1992, 1990, 1986, 1981, 1980, 1976, 1972, 1971, 1969, 1967, 1966, 1965, 1964, 1963, 1962, 1961, 1960, 1958, 1957, 1956, 1955, 1952, 1951, 1950, 1949, 1947, 1946, 1945, 1944, 1942, 1939, 1938, 1937, 1936, 1935, 1934, 1933, 1932, 1931, 1930, 1929, 1928, 1927, 1926, 1925, 1924, 1923, 1921, 1920
1515A OCEAN PARK BLVD	2014, 2010, 2006, 2004, 2003, 2001, 2000, 1999, 1996, 1995, 1992, 1991, 1990, 1986, 1985, 1981, 1980, 1976, 1975, 1972, 1971, 1970, 1969, 1967, 1966, 1965, 1964, 1963, 1961, 1960, 1957, 1956, 1955, 1952, 1951, 1950, 1949, 1948, 1947, 1946, 1945, 1944, 1942, 1940, 1939, 1938, 1937, 1936, 1935, 1934, 1933, 1932, 1931, 1930, 1929, 1928, 1927, 1926, 1925, 1924, 1923, 1921, 1920
1515B OCEAN PARK BLVD	2014, 2010, 2006, 2004, 2003, 2001, 2000, 1999, 1996, 1995, 1992, 1991, 1990, 1986, 1985, 1981, 1980, 1976, 1975, 1972, 1971, 1969, 1967, 1966, 1964, 1963, 1962, 1961, 1960, 1957, 1956, 1955, 1952, 1951, 1950, 1949, 1948, 1947, 1946, 1945, 1944, 1942, 1940, 1939, 1938, 1937, 1936, 1935, 1934, 1933, 1932, 1931, 1930, 1929, 1928, 1927, 1926, 1925, 1924, 1923, 1921, 1920
1515C OCEAN PARK BLVD	2014, 2010, 2006, 2004, 2003, 2001, 2000, 1999, 1996, 1995, 1992, 1991, 1990, 1986, 1985, 1981, 1980, 1976, 1975, 1972, 1971, 1970, 1969, 1967, 1966, 1965, 1964, 1963, 1962, 1961, 1960, 1958, 1957, 1956, 1955, 1952, 1951, 1950, 1949, 1948, 1947, 1946, 1945, 1944, 1942, 1940, 1939, 1938, 1937, 1936, 1935, 1934, 1933, 1932, 1931, 1930, 1929, 1928, 1927, 1926, 1925, 1924, 1923, 1921, 1920

Address Researched	Address Not Identified in Research Source
1516 MAPLE	2014, 2010, 2006, 2004, 2003, 2001, 1999, 1996, 1995, 1992, 1991, 1990, 1986, 1985, 1981, 1980, 1976, 1975, 1972, 1971, 1970, 1969, 1967, 1966, 1965, 1964, 1963, 1962, 1961, 1960, 1958, 1957, 1956, 1955, 1954, 1952, 1951, 1950, 1949, 1948, 1947, 1946, 1945, 1944, 1942, 1940, 1939, 1938, 1937, 1936, 1935, 1934, 1933, 1932, 1931, 1930, 1929, 1928, 1927, 1926, 1925, 1924, 1923, 1921, 1920
1516 MAPLE ST	2014, 2010, 2006, 2004, 2003, 2001, 2000, 1999, 1996, 1995, 1992, 1991, 1990, 1986, 1985, 1981, 1980, 1976, 1975, 1972, 1971, 1970, 1969, 1967, 1966, 1964, 1963, 1961, 1960, 1958, 1957, 1956, 1955, 1952, 1951, 1950, 1949, 1947, 1946, 1945, 1944, 1942, 1940, 1939, 1938, 1937, 1936, 1935, 1934, 1933, 1932, 1931, 1930, 1929, 1928, 1927, 1926, 1925, 1924, 1923, 1921, 1920
1516 OCEAN PARK BLVD	2014, 2010, 2006, 2004, 2003, 2001, 2000, 1999, 1996, 1995, 1992, 1991, 1990, 1986, 1985, 1981, 1980, 1976, 1975, 1972, 1971, 1970, 1969, 1967, 1966, 1965, 1964, 1963, 1961, 1960, 1958, 1957, 1956, 1955, 1954, 1952, 1951, 1950, 1949, 1948, 1947, 1946, 1945, 1944, 1942, 1940, 1939, 1938, 1937, 1936, 1935, 1934, 1933, 1932, 1931, 1930, 1929, 1928, 1927, 1926, 1925, 1924, 1923, 1921, 1920
1516A MAPLE ST	2014, 2010, 2006, 2004, 2003, 2001, 2000, 1999, 1996, 1995, 1992, 1991, 1990, 1986, 1985, 1981, 1980, 1976, 1975, 1972, 1971, 1970, 1969, 1967, 1966, 1965, 1964, 1963, 1961, 1960, 1957, 1956, 1955, 1952, 1951, 1950, 1949, 1948, 1947, 1946, 1945, 1944, 1942, 1940, 1939, 1938, 1937, 1936, 1935, 1934, 1933, 1932, 1931, 1930, 1929, 1928, 1927, 1926, 1925, 1924, 1923, 1921, 1920
1516B MAPLE ST	2014, 2010, 2006, 2004, 2003, 2001, 2000, 1999, 1996, 1995, 1992, 1991, 1990, 1986, 1985, 1981, 1980, 1976, 1975, 1972, 1971, 1970, 1969, 1967, 1966, 1965, 1964, 1963, 1961, 1960, 1957, 1956, 1955, 1952, 1951, 1950, 1949, 1948, 1947, 1946, 1945, 1944, 1942, 1940, 1939, 1938, 1937, 1936, 1935, 1934, 1933, 1932, 1931, 1930, 1929, 1928, 1927, 1926, 1925, 1924, 1923, 1921, 1920
1519A OCEAN PARK BLVD	2014, 2010, 2006, 2004, 2003, 2001, 2000, 1999, 1996, 1995, 1992, 1991, 1990, 1986, 1985, 1981, 1980, 1976, 1975, 1972, 1971, 1970, 1969, 1967, 1966, 1965, 1964, 1963, 1961, 1960, 1958, 1957, 1956, 1955, 1954, 1952, 1951, 1950, 1949, 1948, 1947, 1946, 1945, 1944, 1942, 1940, 1939, 1938, 1937, 1936, 1935, 1934, 1933, 1932, 1931, 1930, 1929, 1928, 1927, 1926, 1925, 1924, 1923, 1921, 1920
1520 OCEAN PARK BLVD	2014, 2010, 2006, 2004, 2003, 2001, 2000, 1999, 1996, 1995, 1992, 1991, 1990, 1986, 1981, 1980, 1976, 1975, 1972, 1971, 1970, 1969, 1967, 1966, 1965, 1964, 1963, 1962, 1961, 1960, 1958, 1957, 1956, 1955, 1954, 1952, 1951, 1950, 1949, 1948, 1947, 1946, 1945, 1944, 1942, 1940, 1939, 1938, 1937, 1936, 1935, 1934, 1933, 1932, 1931, 1930, 1929, 1928, 1927, 1926, 1925, 1924, 1923, 1921, 1920
1520 PEARL	2014, 2010, 2006, 2004, 2003, 2001, 1999, 1996, 1995, 1992, 1991, 1990, 1986, 1985, 1981, 1980, 1976, 1975, 1972, 1971, 1970, 1969, 1967, 1966, 1965, 1964, 1963, 1962, 1961, 1960, 1958, 1957, 1956, 1955, 1954, 1952, 1951, 1950, 1949, 1948, 1947, 1946, 1945, 1944, 1942, 1940, 1939, 1938, 1937, 1936, 1935, 1934, 1933, 1932, 1931, 1930, 1929, 1928, 1927, 1926, 1925, 1924, 1923, 1921, 1920
1520 PEARL ST	2014, 2010, 2004, 2003, 2001, 2000, 1999, 1996, 1995, 1992, 1990, 1986, 1981, 1980, 1976, 1972, 1971, 1970, 1969, 1967, 1966, 1965, 1964, 1963, 1962, 1961, 1960, 1958, 1957, 1956, 1955, 1954, 1952, 1951, 1950, 1949, 1948, 1947, 1946, 1945, 1944, 1942, 1940, 1939, 1938, 1937, 1936, 1935, 1934, 1933, 1932, 1931, 1930, 1929, 1928, 1927, 1926, 1925, 1924, 1923, 1921, 1920
1520A OCEAN PARK BLVD	2014, 2010, 2006, 2004, 2003, 2001, 2000, 1999, 1996, 1995, 1992, 1991, 1990, 1986, 1985, 1981, 1980, 1976, 1975, 1972, 1971, 1970, 1969, 1967, 1966, 1965, 1964, 1963, 1961, 1960, 1958, 1957, 1956, 1955, 1954, 1952, 1951, 1950, 1949, 1948, 1947, 1946, 1945, 1944, 1942, 1940, 1939, 1938, 1937, 1936, 1935, 1934, 1933, 1932, 1931, 1930, 1929, 1928, 1927, 1926, 1925, 1924, 1923, 1921, 1920
1523 OCEAN PARK BLVD	2014, 2010, 2006, 2004, 2003, 2001, 2000, 1999, 1996, 1995, 1992, 1991, 1990, 1986, 1985, 1981, 1980, 1976, 1975, 1972, 1971, 1970, 1969, 1967, 1966, 1964, 1963, 1961, 1960, 1957, 1956, 1955, 1952, 1951, 1950, 1949, 1947, 1946, 1945, 1944, 1942, 1940, 1939, 1938, 1937, 1936, 1935, 1934, 1933, 1932, 1931, 1930, 1929, 1928, 1927, 1926, 1925, 1924, 1923, 1921, 1920

Address Researched	Address Not Identified in Research Source
1525 PEARL	2014, 2010, 2006, 2004, 2003, 2001, 1999, 1996, 1995, 1992, 1991, 1990, 1986, 1985, 1981, 1980, 1976, 1975, 1972, 1971, 1970, 1969, 1967, 1966, 1965, 1964, 1963, 1962, 1961, 1960, 1958, 1957, 1956, 1955, 1954, 1952, 1951, 1950, 1949, 1948, 1947, 1946, 1945, 1944, 1942, 1940, 1939, 1938, 1937, 1936, 1935, 1934, 1933, 1932, 1931, 1930, 1929, 1928, 1927, 1926, 1925, 1924, 1923, 1921, 1920
1525 PEARL ST	2014, 2010, 2004, 2003, 2001, 2000, 1999, 1996, 1995, 1992, 1990, 1986, 1981, 1980, 1976, 1972, 1971, 1970, 1969, 1967, 1966, 1965, 1964, 1963, 1962, 1961, 1960, 1958, 1957, 1956, 1955, 1952, 1951, 1950, 1949, 1947, 1946, 1945, 1944, 1942, 1940, 1939, 1938, 1937, 1936, 1935, 1934, 1933, 1932, 1931, 1930, 1929, 1928, 1927, 1926, 1925, 1924, 1923, 1921, 1920
1526 PEARL ST	2014, 2010, 2006, 2004, 2003, 2001, 2000, 1999, 1996, 1995, 1992, 1991, 1990, 1986, 1985, 1981, 1980, 1976, 1972, 1971, 1970, 1969, 1967, 1966, 1965, 1964, 1963, 1962, 1961, 1960, 1958, 1957, 1956, 1955, 1954, 1952, 1951, 1950, 1949, 1948, 1947, 1946, 1945, 1944, 1942, 1940, 1939, 1938, 1937, 1936, 1935, 1934, 1933, 1932, 1931, 1930, 1929, 1928, 1927, 1926, 1925, 1924, 1923, 1921, 1920
1529 OCEAN PARK BLVD	2014, 2010, 2006, 2004, 2003, 2001, 1999, 1996, 1995, 1992, 1991, 1990, 1986, 1985, 1981, 1980, 1976, 1975, 1972, 1971, 1970, 1969, 1967, 1966, 1965, 1964, 1963, 1962, 1961, 1960, 1958, 1957, 1956, 1955, 1954, 1952, 1951, 1950, 1949, 1948, 1947, 1946, 1945, 1944, 1942, 1940, 1939, 1938, 1937, 1936, 1935, 1934, 1933, 1932, 1931, 1930, 1929, 1928, 1927, 1926, 1925, 1924, 1923, 1921, 1920
1541/2 OCEAN PARK BLVD	2014, 2010, 2006, 2004, 2003, 2001, 2000, 1999, 1996, 1995, 1992, 1991, 1990, 1986, 1985, 1981, 1980, 1976, 1975, 1972, 1971, 1970, 1969, 1967, 1966, 1965, 1964, 1963, 1962, 1961, 1960, 1958, 1957, 1956, 1955, 1954, 1952, 1951, 1950, 1949, 1948, 1947, 1946, 1945, 1944, 1942, 1940, 1939, 1938, 1937, 1935, 1934, 1933, 1932, 1931, 1930, 1929, 1928, 1927, 1926, 1925, 1924, 1923, 1921, 1920
1600 OCEAN PARK BLVD	2014, 2010, 2004, 2003, 2001, 1999, 1996, 1995, 1992, 1990, 1986, 1981, 1976, 1972, 1971, 1970, 1969, 1967, 1966, 1965, 1964, 1963, 1962, 1961, 1960, 1958, 1957, 1956, 1955, 1952, 1951, 1950, 1949, 1947, 1946, 1945, 1944, 1942, 1940, 1939, 1938, 1937, 1936, 1935, 1934, 1933, 1932, 1931, 1930, 1929, 1928, 1927, 1926, 1925, 1924, 1923, 1921, 1920
1602 OCEAN PARK BLVD	2014, 2010, 2006, 2004, 2003, 2001, 1999, 1996, 1995, 1992, 1991, 1990, 1986, 1985, 1981, 1980, 1976, 1975, 1972, 1971, 1970, 1969, 1967, 1966, 1965, 1964, 1963, 1962, 1961, 1960, 1958, 1957, 1956, 1955, 1954, 1952, 1951, 1950, 1949, 1948, 1947, 1946, 1945, 1944, 1942, 1940, 1939, 1938, 1937, 1936, 1935, 1934, 1933, 1932, 1931, 1930, 1929, 1928, 1927, 1926, 1925, 1924, 1923, 1921, 1920
1604 OCEAN PARK BLVD	2014, 2010, 2006, 2004, 2003, 2001, 2000, 1999, 1996, 1995, 1992, 1991, 1990, 1986, 1985, 1981, 1980, 1976, 1975, 1972, 1971, 1970, 1969, 1967, 1966, 1964, 1963, 1961, 1960, 1957, 1956, 1955, 1952, 1951, 1950, 1949, 1947, 1946, 1945, 1944, 1942, 1940, 1939, 1938, 1937, 1936, 1935, 1934, 1933, 1932, 1931, 1930, 1929, 1928, 1927, 1926, 1925, 1924, 1923, 1921, 1920
1612 OCEAN PARK BLVD	2014, 2010, 2004, 2003, 2001, 1999, 1996, 1995, 1992, 1990, 1986, 1981, 1976, 1972, 1971, 1969, 1967, 1966, 1964, 1963, 1961, 1960, 1957, 1956, 1955, 1954, 1952, 1951, 1950, 1949, 1947, 1946, 1945, 1944, 1942, 1940, 1939, 1938, 1937, 1936, 1935, 1934, 1933, 1932, 1931, 1930, 1929, 1928, 1927, 1926, 1925, 1924, 1923, 1921, 1920
1614 OCEAN PARK BLVD	2014, 2010, 2006, 2004, 2003, 2001, 1999, 1996, 1995, 1992, 1990, 1986, 1981, 1976, 1972, 1971, 1969, 1967, 1966, 1964, 1963, 1962, 1961, 1960, 1957, 1956, 1955, 1952, 1951, 1950, 1949, 1947, 1946, 1945, 1944, 1942, 1940, 1939, 1938, 1937, 1936, 1935, 1934, 1933, 1932, 1931, 1930, 1929, 1928, 1927, 1926, 1925, 1924, 1923, 1921, 1920
1700 3/4 PINE ST	2014, 2010, 2006, 2004, 2003, 2001, 2000, 1999, 1996, 1995, 1992, 1991, 1990, 1986, 1985, 1981, 1980, 1976, 1975, 1972, 1971, 1970, 1969, 1967, 1966, 1965, 1964, 1963, 1962, 1961, 1960, 1958, 1957, 1956, 1955, 1954, 1952, 1951, 1949, 1948, 1947, 1946, 1945, 1944, 1942, 1940, 1939, 1938, 1937, 1936, 1935, 1934, 1933, 1932, 1931, 1930, 1929, 1928, 1927, 1926, 1925, 1924, 1923, 1921, 1920

Address Researched	Address Not Identified in Research Source
1700 PINE ST	2014, 2010, 2006, 2004, 2003, 2001, 2000, 1999, 1996, 1995, 1992, 1991, 1990, 1986, 1985, 1981, 1980, 1976, 1975, 1972, 1971, 1970, 1969, 1967, 1966, 1965, 1964, 1963, 1962, 1961, 1960, 1958, 1956, 1955, 1952, 1951, 1949, 1948, 1947, 1946, 1945, 1944, 1942, 1940, 1939, 1938, 1937, 1936, 1935, 1934, 1933, 1932, 1931, 1930, 1929, 1928, 1927, 1926, 1925, 1924, 1923, 1921, 1920
1701 CEDAR	2014, 2010, 2006, 2004, 2003, 2001, 1999, 1996, 1995, 1992, 1991, 1990, 1986, 1985, 1981, 1980, 1976, 1975, 1972, 1971, 1970, 1969, 1967, 1966, 1965, 1964, 1963, 1962, 1961, 1960, 1958, 1957, 1956, 1955, 1954, 1952, 1951, 1950, 1949, 1948, 1947, 1946, 1945, 1944, 1942, 1940, 1939, 1938, 1937, 1936, 1935, 1934, 1933, 1932, 1931, 1930, 1929, 1928, 1927, 1926, 1925, 1924, 1923, 1921, 1920
1701 CEDAR ST	2014, 2010, 2004, 2003, 2001, 2000, 1999, 1996, 1995, 1992, 1991, 1990, 1986, 1981, 1976, 1972, 1971, 1970, 1969, 1967, 1966, 1965, 1964, 1963, 1962, 1961, 1960, 1957, 1956, 1955, 1952, 1951, 1950, 1949, 1947, 1946, 1945, 1944, 1942, 1940, 1939, 1938, 1937, 1936, 1935, 1934, 1933, 1932, 1931, 1930, 1929, 1928, 1927, 1926, 1925, 1924, 1923, 1921, 1920
1701 PINE ST	2014, 2010, 2006, 2004, 2003, 2001, 2000, 1999, 1996, 1995, 1992, 1991, 1990, 1986, 1981, 1980, 1976, 1975, 1972, 1971, 1970, 1969, 1967, 1966, 1965, 1964, 1963, 1962, 1961, 1960, 1958, 1956, 1955, 1952, 1951, 1949, 1948, 1947, 1946, 1945, 1944, 1942, 1940, 1939, 1938, 1937, 1936, 1935, 1934, 1933, 1932, 1931, 1930, 1929, 1928, 1927, 1926, 1925, 1924, 1923, 1921, 1920
1702 CEDAR	2014, 2010, 2006, 2004, 2003, 2001, 1999, 1996, 1995, 1992, 1991, 1990, 1986, 1985, 1981, 1980, 1976, 1975, 1972, 1971, 1970, 1969, 1967, 1966, 1965, 1964, 1963, 1962, 1961, 1960, 1958, 1957, 1956, 1955, 1954, 1952, 1951, 1950, 1949, 1948, 1947, 1946, 1945, 1944, 1942, 1940, 1939, 1938, 1937, 1936, 1935, 1934, 1933, 1932, 1931, 1930, 1929, 1928, 1927, 1926, 1925, 1924, 1923, 1921, 1920
1702 CEDAR ST	2014, 2010, 2004, 2003, 2001, 2000, 1999, 1996, 1995, 1992, 1991, 1990, 1986, 1985, 1981, 1976, 1972, 1971, 1970, 1969, 1967, 1966, 1965, 1964, 1963, 1962, 1961, 1960, 1958, 1957, 1956, 1955, 1952, 1951, 1950, 1949, 1947, 1946, 1945, 1944, 1942, 1940, 1939, 1938, 1937, 1936, 1935, 1934, 1933, 1932, 1931, 1930, 1929, 1928, 1927, 1926, 1925, 1924, 1923, 1921, 1920
1702 Cedar St	2014, 2006, 2004, 2003, 2001, 2000, 1999, 1996, 1995, 1992, 1991, 1990, 1986, 1985, 1981, 1980, 1976, 1975, 1972, 1971, 1970, 1969, 1967, 1966, 1965, 1964, 1963, 1962, 1961, 1960, 1958, 1957, 1956, 1955, 1954, 1952, 1951, 1950, 1949, 1948, 1947, 1946, 1945, 1944, 1942, 1940, 1939, 1938, 1937, 1936, 1935, 1934, 1933, 1932, 1931, 1930, 1929, 1928, 1927, 1926, 1925, 1924, 1923, 1921, 1920
1702 PINE	2014, 2010, 2006, 2004, 2003, 2001, 1999, 1996, 1995, 1992, 1991, 1990, 1986, 1985, 1981, 1980, 1976, 1975, 1972, 1971, 1970, 1969, 1967, 1966, 1965, 1964, 1963, 1962, 1961, 1960, 1958, 1957, 1956, 1955, 1954, 1952, 1951, 1950, 1949, 1948, 1947, 1946, 1945, 1944, 1942, 1940, 1939, 1938, 1937, 1936, 1935, 1934, 1933, 1932, 1931, 1930, 1929, 1928, 1927, 1926, 1925, 1924, 1923, 1921, 1920
1702 PINE ST	2014, 2010, 2004, 2003, 2001, 2000, 1999, 1996, 1995, 1992, 1991, 1990, 1986, 1981, 1976, 1975, 1972, 1971, 1969, 1967, 1966, 1964, 1963, 1961, 1960, 1957, 1956, 1955, 1952, 1951, 1950, 1949, 1947, 1946, 1945, 1944, 1942, 1940, 1939, 1938, 1937, 1936, 1935, 1934, 1933, 1932, 1931, 1930, 1929, 1928, 1927, 1926, 1925, 1924, 1923, 1921, 1920
1703 PINE	2014, 2010, 2006, 2004, 2003, 2001, 1999, 1996, 1995, 1992, 1991, 1990, 1986, 1985, 1981, 1980, 1976, 1975, 1972, 1971, 1970, 1969, 1967, 1966, 1965, 1964, 1963, 1962, 1961, 1960, 1958, 1957, 1956, 1955, 1954, 1952, 1951, 1950, 1949, 1948, 1947, 1946, 1945, 1944, 1942, 1940, 1939, 1938, 1937, 1936, 1935, 1934, 1933, 1932, 1931, 1930, 1929, 1928, 1927, 1926, 1925, 1924, 1923, 1921, 1920
1703 PINE ST	2014, 2010, 2006, 2004, 2003, 2001, 2000, 1999, 1996, 1995, 1992, 1991, 1990, 1986, 1981, 1976, 1972, 1971, 1969, 1967, 1966, 1964, 1963, 1961, 1960, 1957, 1956, 1955, 1952, 1951, 1949, 1947, 1946, 1945, 1944, 1942, 1940, 1939, 1938, 1937, 1936, 1935, 1934, 1933, 1932, 1931, 1930, 1929, 1928, 1927, 1926, 1925, 1924, 1923, 1921, 1920

Address Researched	Address Not Identified in Research Source
1704 PINE ST	2014, 2010, 2006, 2004, 2003, 2001, 2000, 1999, 1996, 1995, 1992, 1991, 1990, 1986, 1985, 1981, 1980, 1972, 1971, 1970, 1969, 1967, 1966, 1965, 1964, 1963, 1962, 1961, 1960, 1958, 1956, 1955, 1952, 1951, 1949, 1948, 1947, 1946, 1945, 1944, 1942, 1940, 1939, 1938, 1937, 1936, 1935, 1934, 1933, 1932, 1931, 1930, 1929, 1928, 1927, 1926, 1925, 1924, 1923, 1921, 1920
1705 PINE ST	2014, 2010, 2006, 2004, 2003, 2001, 2000, 1999, 1996, 1995, 1992, 1991, 1990, 1986, 1985, 1981, 1980, 1976, 1975, 1972, 1971, 1970, 1969, 1967, 1966, 1965, 1964, 1963, 1962, 1961, 1960, 1958, 1956, 1955, 1952, 1949, 1948, 1947, 1946, 1945, 1944, 1942, 1940, 1939, 1938, 1937, 1936, 1935, 1934, 1933, 1932, 1931, 1930, 1929, 1928, 1927, 1926, 1925, 1924, 1923, 1921, 1920
1706 PINE ST	2014, 2010, 2006, 2004, 2003, 2001, 2000, 1999, 1996, 1995, 1992, 1991, 1990, 1986, 1985, 1981, 1980, 1976, 1975, 1972, 1971, 1970, 1969, 1967, 1966, 1965, 1964, 1963, 1962, 1961, 1960, 1958, 1957, 1956, 1955, 1954, 1952, 1951, 1949, 1948, 1947, 1946, 1945, 1944, 1942, 1940, 1939, 1938, 1937, 1936, 1935, 1934, 1933, 1932, 1931, 1930, 1929, 1928, 1927, 1926, 1925, 1924, 1923, 1921, 1920
1707 CEDAR	2014, 2010, 2006, 2004, 2003, 2001, 1999, 1996, 1995, 1992, 1991, 1990, 1986, 1985, 1981, 1980, 1976, 1975, 1972, 1971, 1970, 1969, 1967, 1966, 1965, 1964, 1963, 1962, 1961, 1960, 1958, 1957, 1956, 1955, 1954, 1952, 1951, 1950, 1949, 1948, 1947, 1946, 1945, 1944, 1942, 1940, 1939, 1938, 1937, 1936, 1935, 1934, 1933, 1932, 1931, 1930, 1929, 1928, 1927, 1926, 1925, 1924, 1923, 1921, 1920
1707 CEDAR ST	2014, 2010, 2004, 2003, 2001, 2000, 1999, 1996, 1995, 1992, 1991, 1990, 1986, 1985, 1981, 1980, 1976, 1975, 1972, 1971, 1969, 1967, 1966, 1964, 1963, 1962, 1961, 1960, 1958, 1957, 1956, 1955, 1952, 1951, 1950, 1949, 1947, 1946, 1945, 1944, 1942, 1940, 1939, 1938, 1937, 1936, 1935, 1934, 1933, 1932, 1931, 1930, 1929, 1928, 1927, 1926, 1925, 1924, 1923, 1921, 1920
1707 PINE ST	2014, 2010, 2006, 2004, 2003, 2001, 2000, 1999, 1996, 1995, 1992, 1991, 1990, 1986, 1985, 1981, 1980, 1976, 1975, 1972, 1971, 1970, 1969, 1967, 1966, 1965, 1964, 1963, 1962, 1961, 1960, 1958, 1957, 1956, 1955, 1952, 1951, 1949, 1948, 1947, 1946, 1945, 1944, 1942, 1940, 1939, 1938, 1937, 1936, 1935, 1934, 1933, 1932, 1931, 1930, 1929, 1928, 1927, 1926, 1925, 1924, 1923, 1921, 1920
1708 CEDAR ST	2014, 2010, 2006, 2004, 2003, 2001, 2000, 1999, 1996, 1995, 1992, 1991, 1990, 1986, 1985, 1981, 1980, 1976, 1975, 1972, 1971, 1970, 1969, 1967, 1966, 1965, 1964, 1963, 1962, 1961, 1960, 1958, 1957, 1956, 1955, 1954, 1952, 1951, 1950, 1949, 1947, 1946, 1945, 1944, 1942, 1940, 1939, 1938, 1937, 1936, 1935, 1934, 1933, 1932, 1931, 1930, 1929, 1928, 1927, 1926, 1925, 1924, 1923, 1921, 1920
1708 PINE ST	2014, 2010, 2006, 2004, 2003, 2001, 2000, 1999, 1996, 1995, 1992, 1991, 1990, 1986, 1985, 1981, 1980, 1976, 1975, 1972, 1971, 1970, 1969, 1967, 1966, 1965, 1964, 1963, 1962, 1961, 1960, 1958, 1956, 1955, 1952, 1951, 1949, 1948, 1947, 1946, 1945, 1944, 1942, 1940, 1939, 1938, 1937, 1936, 1935, 1934, 1933, 1932, 1931, 1930, 1929, 1928, 1927, 1926, 1925, 1924, 1923, 1921, 1920
1709 PINE	2014, 2010, 2006, 2004, 2003, 2001, 1999, 1996, 1995, 1992, 1991, 1990, 1986, 1985, 1981, 1980, 1976, 1975, 1972, 1971, 1970, 1969, 1967, 1966, 1965, 1964, 1963, 1962, 1961, 1960, 1958, 1957, 1956, 1955, 1954, 1952, 1951, 1950, 1949, 1948, 1947, 1946, 1945, 1944, 1942, 1940, 1939, 1938, 1937, 1936, 1935, 1934, 1933, 1932, 1931, 1930, 1929, 1928, 1927, 1926, 1925, 1924, 1923, 1921, 1920
1709 PINE ST	2014, 2010, 2004, 2003, 2001, 2000, 1999, 1996, 1995, 1992, 1991, 1990, 1986, 1981, 1976, 1972, 1971, 1969, 1967, 1966, 1964, 1963, 1961, 1960, 1956, 1955, 1952, 1951, 1949, 1947, 1946, 1945, 1944, 1942, 1940, 1939, 1938, 1937, 1936, 1935, 1934, 1933, 1932, 1931, 1930, 1929, 1928, 1927, 1926, 1925, 1924, 1923, 1921, 1920
2512 16TH ST	2014, 2010, 2004, 2003, 2001, 1999, 1996, 1995, 1992, 1991, 1990, 1986, 1985, 1981, 1980, 1976, 1975, 1972, 1971, 1969, 1967, 1966, 1964, 1963, 1961, 1960, 1957, 1956, 1955, 1952, 1951, 1950, 1949, 1947, 1946, 1945, 1944, 1942, 1939, 1938, 1937, 1935, 1934, 1932, 1931, 1930, 1929, 1927, 1926, 1925, 1924, 1923, 1921, 1920

Address Researched	Address Not Identified in Research Source
1710 CEDAR	2014, 2010, 2006, 2004, 2003, 2001, 1999, 1996, 1995, 1992, 1991, 1990, 1986, 1985, 1981, 1980, 1976, 1975, 1972, 1971, 1970, 1969, 1967, 1966, 1965, 1964, 1963, 1962, 1961, 1960, 1958, 1957, 1956, 1955, 1954, 1952, 1951, 1950, 1949, 1948, 1947, 1946, 1945, 1944, 1942, 1940, 1939, 1938, 1937, 1936, 1935, 1934, 1933, 1932, 1931, 1930, 1929, 1928, 1927, 1926, 1925, 1924, 1923, 1921, 1920
1710 CEDAR ST	2014, 2010, 2004, 2003, 2001, 2000, 1999, 1996, 1995, 1992, 1990, 1986, 1981, 1976, 1972, 1971, 1970, 1969, 1967, 1966, 1964, 1963, 1961, 1960, 1958, 1957, 1956, 1955, 1952, 1951, 1950, 1949, 1948, 1947, 1946, 1945, 1944, 1942, 1940, 1939, 1938, 1937, 1936, 1935, 1934, 1933, 1932, 1931, 1930, 1929, 1928, 1927, 1926, 1925, 1924, 1923, 1921, 1920
1710 PINE	2014, 2010, 2006, 2004, 2003, 2001, 1999, 1996, 1995, 1992, 1991, 1990, 1986, 1985, 1981, 1980, 1976, 1975, 1972, 1971, 1970, 1969, 1967, 1966, 1965, 1964, 1963, 1962, 1961, 1960, 1958, 1957, 1956, 1955, 1954, 1952, 1951, 1950, 1949, 1948, 1947, 1946, 1945, 1944, 1942, 1940, 1939, 1938, 1937, 1936, 1935, 1934, 1933, 1932, 1931, 1930, 1929, 1928, 1927, 1926, 1925, 1924, 1923, 1921, 1920
1710 PINE ST	2014, 2010, 2004, 2003, 2001, 2000, 1999, 1996, 1995, 1992, 1991, 1990, 1986, 1981, 1976, 1972, 1971, 1969, 1967, 1966, 1964, 1963, 1962, 1961, 1960, 1957, 1956, 1955, 1952, 1951, 1950, 1949, 1947, 1946, 1945, 1944, 1942, 1940, 1939, 1938, 1937, 1936, 1935, 1934, 1933, 1932, 1931, 1930, 1929, 1928, 1927, 1926, 1925, 1924, 1923, 1921, 1920
1711 CEDAR	2014, 2010, 2006, 2004, 2003, 2001, 1999, 1996, 1995, 1992, 1991, 1990, 1986, 1985, 1981, 1980, 1976, 1975, 1972, 1971, 1970, 1969, 1967, 1966, 1965, 1964, 1963, 1962, 1961, 1960, 1958, 1957, 1956, 1955, 1954, 1952, 1951, 1950, 1949, 1948, 1947, 1946, 1945, 1944, 1942, 1940, 1939, 1938, 1937, 1936, 1935, 1934, 1933, 1932, 1931, 1930, 1929, 1928, 1927, 1926, 1925, 1924, 1923, 1921, 1920
1711 CEDAR ST	2014, 2010, 2004, 2003, 2001, 2000, 1999, 1996, 1995, 1992, 1991, 1990, 1986, 1985, 1981, 1980, 1976, 1975, 1972, 1971, 1970, 1969, 1967, 1966, 1964, 1963, 1961, 1960, 1957, 1956, 1955, 1952, 1951, 1950, 1949, 1947, 1946, 1945, 1944, 1942, 1940, 1939, 1938, 1937, 1936, 1935, 1934, 1933, 1932, 1931, 1930, 1929, 1928, 1927, 1926, 1925, 1924, 1923, 1921, 1920
1713 PINE	2014, 2010, 2006, 2004, 2003, 2001, 1999, 1996, 1995, 1992, 1991, 1990, 1986, 1985, 1981, 1980, 1976, 1975, 1972, 1971, 1970, 1969, 1967, 1966, 1965, 1964, 1963, 1962, 1961, 1960, 1958, 1957, 1956, 1955, 1954, 1952, 1951, 1950, 1949, 1948, 1947, 1946, 1945, 1944, 1942, 1940, 1939, 1938, 1937, 1936, 1935, 1934, 1933, 1932, 1931, 1930, 1929, 1928, 1927, 1926, 1925, 1924, 1923, 1921, 1920
1713 PINE ST	2014, 2010, 2004, 2003, 2001, 2000, 1999, 1996, 1995, 1992, 1991, 1990, 1986, 1985, 1981, 1976, 1975, 1972, 1971, 1969, 1967, 1966, 1963, 1961, 1960, 1957, 1956, 1955, 1952, 1951, 1950, 1949, 1947, 1946, 1945, 1944, 1942, 1940, 1939, 1938, 1937, 1936, 1935, 1934, 1933, 1932, 1931, 1930, 1929, 1928, 1927, 1926, 1925, 1924, 1923, 1921, 1920
1714 PINE	2014, 2010, 2006, 2004, 2003, 2001, 1999, 1996, 1995, 1992, 1991, 1990, 1986, 1985, 1981, 1980, 1976, 1975, 1972, 1971, 1970, 1969, 1967, 1966, 1965, 1964, 1963, 1962, 1961, 1960, 1958, 1957, 1956, 1955, 1954, 1952, 1951, 1950, 1949, 1948, 1947, 1946, 1945, 1944, 1942, 1940, 1939, 1938, 1937, 1936, 1935, 1934, 1933, 1932, 1931, 1930, 1929, 1928, 1927, 1926, 1925, 1924, 1923, 1921, 1920
1714 PINE ST	2014, 2010, 2004, 2003, 2001, 2000, 1999, 1996, 1995, 1992, 1991, 1990, 1986, 1981, 1980, 1976, 1975, 1972, 1971, 1970, 1969, 1967, 1966, 1965, 1964, 1963, 1962, 1961, 1960, 1957, 1956, 1955, 1952, 1950, 1949, 1947, 1946, 1945, 1944, 1942, 1940, 1939, 1938, 1937, 1936, 1935, 1934, 1933, 1932, 1931, 1930, 1929, 1928, 1927, 1926, 1925, 1924, 1923, 1921, 1920
1719 PINE	2014, 2010, 2006, 2004, 2003, 2001, 1999, 1996, 1995, 1992, 1991, 1990, 1986, 1985, 1981, 1980, 1976, 1975, 1972, 1971, 1970, 1969, 1967, 1966, 1965, 1964, 1963, 1962, 1961, 1960, 1958, 1957, 1956, 1955, 1954, 1952, 1951, 1950, 1949, 1948, 1947, 1946, 1945, 1944, 1942, 1940, 1939, 1938, 1937, 1936, 1935, 1934, 1933, 1932, 1931, 1930, 1929, 1928, 1927, 1926, 1925, 1924, 1923, 1921, 1920

Address Researched	Address Not Identified in Research Source
1719 PINE ST	2014, 2010, 2004, 2003, 2001, 2000, 1999, 1996, 1995, 1992, 1990, 1986, 1981, 1976, 1972, 1971, 1969, 1967, 1966, 1964, 1963, 1961, 1960, 1957, 1956, 1955, 1952, 1951, 1950, 1949, 1947, 1946, 1945, 1944, 1942, 1940, 1939, 1938, 1937, 1936, 1935, 1934, 1933, 1932, 1931, 1930, 1929, 1928, 1927, 1926, 1925, 1924, 1923, 1921, 1920
1721 PINE ST	2014, 2010, 2006, 2004, 2003, 2001, 2000, 1999, 1996, 1995, 1992, 1991, 1990, 1986, 1985, 1981, 1980, 1976, 1975, 1972, 1971, 1970, 1969, 1967, 1966, 1965, 1964, 1963, 1962, 1961, 1960, 1958, 1957, 1956, 1955, 1952, 1951, 1949, 1948, 1947, 1946, 1945, 1944, 1942, 1940, 1939, 1938, 1937, 1936, 1935, 1934, 1933, 1932, 1931, 1930, 1929, 1928, 1927, 1926, 1925, 1924, 1923, 1921, 1920
2304 1/2 16TH ST	2014, 2010, 2006, 2004, 2003, 2001, 2000, 1999, 1996, 1995, 1992, 1991, 1990, 1986, 1985, 1981, 1980, 1976, 1975, 1972, 1971, 1970, 1969, 1967, 1966, 1965, 1964, 1963, 1962, 1961, 1960, 1958, 1957, 1956, 1955, 1954, 1952, 1951, 1950, 1949, 1948, 1947, 1946, 1945, 1944, 1942, 1940, 1939, 1938, 1937, 1935, 1934, 1933, 1932, 1931, 1930, 1929, 1928, 1927, 1926, 1925, 1924, 1923, 1921, 1920
2304 16TH ST	2014, 2010, 2006, 2004, 2003, 2001, 2000, 1999, 1996, 1995, 1992, 1991, 1990, 1986, 1985, 1981, 1980, 1976, 1975, 1972, 1971, 1970, 1969, 1967, 1966, 1965, 1964, 1963, 1962, 1961, 1960, 1957, 1956, 1955, 1952, 1951, 1950, 1949, 1947, 1946, 1945, 1944, 1942, 1939, 1938, 1937, 1935, 1934, 1932, 1931, 1930, 1929, 1927, 1926, 1925, 1924, 1923, 1921, 1920
2306 16TH ST	2014, 2010, 2006, 2004, 2003, 2001, 2000, 1999, 1996, 1995, 1992, 1991, 1990, 1986, 1985, 1981, 1980, 1976, 1975, 1972, 1971, 1970, 1969, 1967, 1966, 1965, 1964, 1963, 1962, 1961, 1960, 1957, 1956, 1955, 1954, 1952, 1951, 1950, 1949, 1947, 1946, 1945, 1944, 1942, 1940, 1939, 1938, 1937, 1936, 1935, 1934, 1933, 1932, 1931, 1930, 1929, 1928, 1927, 1926, 1925, 1924, 1923, 1921, 1920
2311 16TH ST	2014, 2010, 2006, 2004, 2003, 2001, 2000, 1999, 1996, 1995, 1992, 1991, 1990, 1986, 1985, 1981, 1980, 1975, 1972, 1971, 1970, 1969, 1967, 1966, 1965, 1964, 1963, 1962, 1961, 1960, 1958, 1957, 1956, 1955, 1954, 1952, 1951, 1950, 1949, 1948, 1947, 1946, 1945, 1944, 1942, 1940, 1939, 1938, 1937, 1936, 1935, 1934, 1933, 1932, 1931, 1930, 1929, 1928, 1927, 1926, 1925, 1924, 1923, 1921, 1920
2316 16TH ST	2014, 2010, 2006, 2004, 2003, 2001, 2000, 1999, 1996, 1995, 1992, 1991, 1990, 1986, 1981, 1980, 1976, 1975, 1972, 1971, 1970, 1969, 1967, 1966, 1965, 1964, 1963, 1962, 1961, 1960, 1958, 1957, 1956, 1955, 1954, 1952, 1951, 1950, 1949, 1948, 1947, 1946, 1945, 1944, 1942, 1940, 1939, 1938, 1937, 1936, 1935, 1934, 1933, 1932, 1931, 1930, 1929, 1928, 1927, 1926, 1925, 1924, 1923, 1921, 1920
2318 16TH ST	2014, 2010, 2004, 2003, 2001, 1999, 1996, 1995, 1992, 1990, 1986, 1981, 1976, 1972, 1971, 1969, 1967, 1966, 1964, 1963, 1962, 1961, 1960, 1958, 1957, 1956, 1955, 1952, 1951, 1950, 1949, 1947, 1946, 1945, 1944, 1942, 1939, 1938, 1937, 1935, 1934, 1933, 1932, 1931, 1930, 1929, 1928, 1927, 1926, 1925, 1924, 1923, 1921, 1920
2318 16th St	2006, 2004, 2003, 2001, 2000, 1999, 1996, 1995, 1992, 1991, 1990, 1986, 1985, 1981, 1980, 1976, 1975, 1972, 1971, 1970, 1969, 1967, 1966, 1965, 1964, 1963, 1962, 1961, 1960, 1958, 1957, 1956, 1955, 1954, 1952, 1951, 1950, 1949, 1948, 1947, 1946, 1945, 1944, 1942, 1940, 1939, 1938, 1937, 1936, 1935, 1934, 1933, 1932, 1931, 1930, 1929, 1928, 1927, 1926, 1925, 1924, 1923, 1921, 1920
2320 17th St	2006, 2004, 2003, 2001, 2000, 1999, 1996, 1995, 1992, 1991, 1990, 1986, 1985, 1981, 1980, 1976, 1975, 1972, 1971, 1970, 1969, 1967, 1966, 1965, 1964, 1963, 1962, 1961, 1960, 1958, 1957, 1956, 1955, 1954, 1952, 1951, 1950, 1949, 1948, 1947, 1946, 1945, 1944, 1942, 1940, 1939, 1938, 1937, 1936, 1935, 1934, 1933, 1932, 1931, 1930, 1929, 1928, 1927, 1926, 1925, 1924, 1923, 1921, 1920
2323 14TH ST	2014, 2010, 2006, 2004, 2003, 2001, 2000, 1999, 1996, 1995, 1992, 1991, 1990, 1986, 1985, 1981, 1980, 1976, 1975, 1972, 1971, 1969, 1967, 1966, 1964, 1963, 1961, 1960, 1958, 1957, 1956, 1955, 1954, 1952, 1951, 1950, 1949, 1948, 1947, 1946, 1945, 1944, 1942, 1940, 1939, 1938, 1937, 1936, 1935, 1934, 1933, 1932, 1931, 1930, 1929, 1928, 1927, 1926, 1925, 1924, 1923, 1921, 1920

Address Researched	Address Not Identified in Research Source
2326 16TH ST	2014, 2010, 2004, 2003, 2001, 1999, 1996, 1995, 1992, 1990, 1986, 1981, 1976, 1972, 1971, 1969, 1967, 1966, 1964, 1963, 1961, 1960, 1957, 1956, 1955, 1954, 1952, 1951, 1950, 1949, 1948, 1947, 1946, 1945, 1944, 1942, 1940, 1939, 1938, 1937, 1936, 1935, 1934, 1933, 1932, 1931, 1930, 1929, 1928, 1927, 1926, 1925, 1924, 1923, 1921, 1920
2326 16th St	2006, 2004, 2003, 2001, 2000, 1999, 1996, 1995, 1992, 1991, 1990, 1986, 1985, 1981, 1980, 1976, 1975, 1972, 1971, 1970, 1969, 1967, 1966, 1965, 1964, 1963, 1962, 1961, 1960, 1958, 1957, 1956, 1955, 1954, 1952, 1951, 1950, 1949, 1948, 1947, 1946, 1945, 1944, 1942, 1940, 1939, 1938, 1937, 1936, 1935, 1934, 1933, 1932, 1931, 1930, 1929, 1928, 1927, 1926, 1925, 1924, 1923, 1921, 1920
2326C 16TH ST	2014, 2010, 2006, 2004, 2003, 2001, 2000, 1999, 1996, 1995, 1992, 1991, 1990, 1986, 1985, 1981, 1980, 1976, 1975, 1972, 1971, 1970, 1969, 1967, 1966, 1965, 1964, 1963, 1962, 1961, 1960, 1957, 1956, 1955, 1954, 1952, 1951, 1950, 1949, 1948, 1947, 1946, 1945, 1944, 1942, 1940, 1939, 1938, 1937, 1936, 1935, 1934, 1933, 1932, 1931, 1930, 1929, 1928, 1927, 1926, 1925, 1924, 1923, 1921, 1920
2335 14TH ST	2014, 2010, 2006, 2004, 2003, 2001, 2000, 1999, 1996, 1995, 1992, 1991, 1990, 1986, 1985, 1981, 1980, 1976, 1975, 1972, 1971, 1970, 1969, 1967, 1966, 1965, 1964, 1963, 1962, 1961, 1960, 1958, 1957, 1956, 1955, 1954, 1952, 1951, 1950, 1949, 1947, 1946, 1945, 1944, 1942, 1939, 1938, 1937, 1935, 1934, 1932, 1931, 1930, 1929, 1927, 1926, 1925, 1924, 1923, 1921, 1920
2345 14TH ST	2014, 2010, 2006, 2004, 2003, 2001, 2000, 1999, 1996, 1995, 1992, 1991, 1990, 1986, 1985, 1981, 1980, 1976, 1975, 1972, 1971, 1970, 1969, 1967, 1966, 1965, 1964, 1963, 1962, 1961, 1960, 1958, 1957, 1956, 1955, 1954, 1952, 1951, 1950, 1949, 1947, 1946, 1945, 1944, 1942, 1939, 1938, 1937, 1935, 1934, 1932, 1931, 1930, 1929, 1927, 1926, 1925, 1924, 1923, 1921, 1920
2347 14TH ST	2014, 2010, 2006, 2004, 2003, 2001, 2000, 1999, 1996, 1995, 1992, 1991, 1990, 1986, 1985, 1981, 1980, 1976, 1975, 1972, 1971, 1970, 1969, 1967, 1966, 1965, 1964, 1963, 1962, 1961, 1960, 1958, 1957, 1956, 1955, 1954, 1952, 1951, 1950, 1949, 1948, 1947, 1946, 1945, 1944, 1942, 1939, 1938, 1937, 1935, 1934, 1932, 1931, 1930, 1929, 1927, 1926, 1925, 1924, 1923, 1921, 1920
2360 16TH ST	2014, 2010, 2006, 2004, 2003, 2001, 2000, 1999, 1996, 1995, 1992, 1991, 1990, 1986, 1985, 1981, 1980, 1976, 1975, 1972, 1971, 1970, 1969, 1967, 1966, 1965, 1964, 1963, 1962, 1961, 1960, 1958, 1957, 1956, 1955, 1954, 1952, 1951, 1950, 1949, 1947, 1946, 1945, 1944, 1942, 1939, 1938, 1937, 1935, 1934, 1932, 1931, 1930, 1929, 1927, 1926, 1925, 1924, 1923, 1921, 1920
2361 16TH ST	2014, 2010, 2006, 2004, 2003, 2001, 2000, 1999, 1996, 1995, 1992, 1991, 1990, 1986, 1985, 1981, 1980, 1976, 1975, 1972, 1971, 1970, 1969, 1967, 1966, 1965, 1964, 1963, 1962, 1961, 1960, 1958, 1957, 1956, 1955, 1954, 1952, 1951, 1950, 1949, 1947, 1946, 1945, 1944, 1942, 1939, 1938, 1937, 1936, 1935, 1934, 1933, 1932, 1931, 1930, 1929, 1928, 1927, 1926, 1925, 1924, 1923, 1921, 1920
2401 14TH ST	2014, 2010, 2004, 2003, 2001, 1999, 1996, 1995, 1992, 1990, 1986, 1981, 1976, 1975, 1972, 1971, 1969, 1967, 1966, 1964, 1963, 1961, 1960, 1957, 1956, 1955, 1952, 1951, 1950, 1949, 1948, 1947, 1946, 1945, 1944, 1942, 1940, 1939, 1938, 1937, 1936, 1935, 1934, 1933, 1932, 1931, 1930, 1929, 1928, 1927, 1926, 1925, 1924, 1923, 1921, 1920
2401 14th St	2006, 2004, 2003, 2001, 2000, 1999, 1996, 1995, 1992, 1991, 1990, 1986, 1985, 1981, 1980, 1976, 1975, 1972, 1971, 1970, 1969, 1967, 1966, 1965, 1964, 1963, 1962, 1961, 1960, 1958, 1957, 1956, 1955, 1954, 1952, 1951, 1950, 1949, 1948, 1947, 1946, 1945, 1944, 1942, 1940, 1939, 1938, 1937, 1936, 1935, 1934, 1933, 1932, 1931, 1930, 1929, 1928, 1927, 1926, 1925, 1924, 1923, 1921, 1920
2402 16TH ST	2014, 2010, 2006, 2004, 2003, 2001, 2000, 1999, 1996, 1995, 1992, 1991, 1990, 1986, 1985, 1981, 1980, 1976, 1975, 1972, 1971, 1970, 1969, 1967, 1966, 1965, 1964, 1963, 1962, 1961, 1960, 1958, 1957, 1956, 1955, 1954, 1952, 1951, 1950, 1949, 1947, 1946, 1945, 1944, 1942, 1939, 1938, 1937, 1935, 1934, 1932, 1931, 1930, 1929, 1927, 1926, 1925, 1924, 1923, 1921, 1920

Address Researched	Address Not Identified in Research Source
2421 16TH	2014, 2010, 2006, 2004, 2003, 2001, 2000, 1999, 1996, 1995, 1992, 1991, 1990, 1985, 1981, 1980, 1976, 1975, 1972, 1971, 1970, 1969, 1967, 1966, 1965, 1964, 1963, 1962, 1961, 1960, 1958, 1957, 1956, 1955, 1954, 1952, 1951, 1950, 1949, 1948, 1947, 1946, 1945, 1944, 1942, 1940, 1939, 1938, 1937, 1936, 1935, 1934, 1933, 1932, 1931, 1930, 1929, 1928, 1927, 1926, 1925, 1924, 1923, 1921, 1920
2421 16TH ST	2014, 2010, 2006, 2004, 2003, 2001, 2000, 1999, 1996, 1995, 1992, 1991, 1990, 1986, 1985, 1981, 1980, 1975, 1972, 1971, 1970, 1969, 1967, 1966, 1965, 1964, 1963, 1962, 1961, 1960, 1958, 1957, 1956, 1955, 1954, 1952, 1951, 1950, 1949, 1948, 1947, 1946, 1945, 1944, 1942, 1940, 1939, 1938, 1937, 1936, 1935, 1934, 1933, 1932, 1931, 1930, 1929, 1928, 1927, 1926, 1925, 1924, 1923, 1921, 1920
2424 16TH ST	2014, 2010, 2006, 2004, 2003, 2001, 2000, 1999, 1996, 1995, 1992, 1991, 1990, 1986, 1985, 1981, 1980, 1976, 1975, 1972, 1971, 1970, 1969, 1967, 1966, 1965, 1964, 1963, 1962, 1961, 1960, 1958, 1957, 1956, 1955, 1954, 1952, 1951, 1950, 1949, 1947, 1946, 1945, 1944, 1942, 1939, 1938, 1937, 1935, 1934, 1932, 1931, 1930, 1929, 1927, 1926, 1925, 1924, 1923, 1921, 1920
2425 14TH ST	2014, 2010, 2006, 2004, 2003, 2001, 2000, 1999, 1996, 1995, 1992, 1991, 1990, 1986, 1985, 1981, 1980, 1976, 1975, 1972, 1971, 1970, 1969, 1967, 1966, 1965, 1964, 1963, 1962, 1961, 1960, 1958, 1957, 1956, 1955, 1954, 1952, 1951, 1950, 1949, 1947, 1946, 1945, 1944, 1942, 1939, 1938, 1937, 1935, 1934, 1932, 1931, 1930, 1929, 1927, 1926, 1925, 1924, 1923, 1921, 1920
2427 14TH ST	2014, 2010, 2006, 2004, 2003, 2001, 2000, 1999, 1996, 1995, 1992, 1991, 1990, 1986, 1985, 1981, 1980, 1975, 1972, 1971, 1970, 1969, 1966, 1965, 1964, 1963, 1962, 1961, 1960, 1958, 1957, 1956, 1955, 1954, 1952, 1951, 1950, 1949, 1948, 1947, 1946, 1945, 1944, 1942, 1940, 1939, 1938, 1937, 1936, 1935, 1934, 1933, 1932, 1931, 1930, 1929, 1928, 1927, 1926, 1925, 1924, 1923, 1921, 1920
2430 16TH ST	2014, 2010, 2006, 2004, 2003, 2001, 1999, 1996, 1995, 1992, 1991, 1990, 1986, 1985, 1981, 1980, 1976, 1975, 1972, 1971, 1970, 1969, 1967, 1966, 1965, 1964, 1963, 1962, 1961, 1960, 1958, 1957, 1956, 1955, 1954, 1952, 1951, 1950, 1949, 1948, 1947, 1946, 1945, 1944, 1942, 1940, 1939, 1938, 1937, 1936, 1935, 1934, 1933, 1932, 1931, 1930, 1929, 1928, 1927, 1926, 1925, 1924, 1923, 1921, 1920
2433 14TH ST	2014, 2010, 2004, 2003, 2001, 2000, 1999, 1996, 1995, 1992, 1991, 1990, 1986, 1985, 1981, 1976, 1975, 1972, 1971, 1969, 1967, 1966, 1964, 1963, 1961, 1960, 1957, 1956, 1955, 1952, 1951, 1950, 1949, 1947, 1946, 1945, 1944, 1942, 1940, 1939, 1938, 1937, 1936, 1935, 1934, 1933, 1932, 1931, 1930, 1929, 1928, 1927, 1926, 1925, 1924, 1923, 1921, 1920
2437 14TH ST	2014, 2010, 2004, 2003, 2001, 1999, 1996, 1995, 1992, 1991, 1990, 1986, 1985, 1981, 1980, 1975, 1972, 1971, 1969, 1967, 1966, 1964, 1963, 1961, 1960, 1957, 1956, 1955, 1952, 1951, 1950, 1949, 1947, 1946, 1945, 1944, 1942, 1940, 1939, 1938, 1937, 1936, 1935, 1934, 1933, 1932, 1931, 1930, 1929, 1928, 1927, 1926, 1925, 1924, 1923, 1921, 1920
2440 14TH ST	2014, 2010, 2006, 2004, 2003, 2001, 2000, 1999, 1996, 1995, 1992, 1991, 1990, 1986, 1985, 1981, 1980, 1975, 1972, 1971, 1970, 1969, 1967, 1966, 1965, 1964, 1963, 1962, 1961, 1960, 1958, 1957, 1956, 1955, 1954, 1952, 1951, 1950, 1949, 1948, 1947, 1946, 1945, 1944, 1942, 1940, 1939, 1938, 1937, 1936, 1935, 1934, 1933, 1932, 1931, 1930, 1929, 1928, 1927, 1926, 1925, 1924, 1923, 1921, 1920
2441 14TH ST	2014, 2010, 2004, 2003, 2001, 1999, 1996, 1995, 1992, 1990, 1986, 1981, 1976, 1972, 1971, 1970, 1969, 1967, 1966, 1964, 1963, 1961, 1960, 1958, 1957, 1956, 1955, 1952, 1951, 1950, 1949, 1947, 1946, 1945, 1944, 1942, 1940, 1939, 1938, 1937, 1936, 1935, 1934, 1933, 1932, 1931, 1930, 1929, 1928, 1927, 1926, 1925, 1924, 1923, 1921, 1920
2441 16th St	2014, 2006, 2004, 2003, 2001, 2000, 1999, 1996, 1995, 1992, 1991, 1990, 1986, 1985, 1981, 1980, 1976, 1975, 1972, 1971, 1970, 1969, 1967, 1966, 1965, 1964, 1963, 1962, 1961, 1960, 1958, 1957, 1956, 1955, 1954, 1952, 1951, 1950, 1949, 1948, 1947, 1946, 1945, 1944, 1942, 1940, 1939, 1938, 1937, 1936, 1935, 1934, 1933, 1932, 1931, 1930, 1929, 1928, 1927, 1926, 1925, 1924, 1923, 1921, 1920

Address Researched	Address Not Identified in Research Source
2502 16TH ST	2014, 2010, 2004, 2003, 2001, 1999, 1996, 1995, 1992, 1990, 1986, 1981, 1976, 1972, 1971, 1969, 1967, 1966, 1964, 1963, 1961, 1960, 1957, 1956, 1955, 1954, 1952, 1951, 1950, 1949, 1947, 1946, 1945, 1944, 1942, 1939, 1938, 1937, 1935, 1934, 1932, 1931, 1930, 1929, 1927, 1926, 1925, 1924, 1923, 1921, 1920
2505 14TH ST	2014, 2010, 2004, 2003, 2001, 1999, 1996, 1995, 1992, 1991, 1990, 1986, 1985, 1981, 1976, 1972, 1971, 1969, 1967, 1966, 1965, 1964, 1963, 1961, 1960, 1957, 1956, 1955, 1952, 1951, 1950, 1949, 1947, 1946, 1945, 1944, 1942, 1940, 1939, 1938, 1937, 1936, 1935, 1934, 1933, 1932, 1931, 1930, 1929, 1928, 1927, 1926, 1925, 1924, 1923, 1921, 1920
2505 16TH ST	2014, 2010, 2006, 2004, 2003, 2001, 2000, 1999, 1996, 1995, 1992, 1991, 1990, 1986, 1985, 1981, 1980, 1976, 1975, 1972, 1971, 1970, 1969, 1967, 1966, 1964, 1963, 1962, 1961, 1960, 1958, 1957, 1956, 1955, 1954, 1952, 1951, 1950, 1949, 1948, 1947, 1946, 1945, 1944, 1942, 1940, 1939, 1938, 1937, 1936, 1935, 1934, 1933, 1932, 1931, 1930, 1929, 1928, 1927, 1926, 1925, 1924, 1923, 1921, 1920
2505A 14TH ST	2014, 2010, 2006, 2004, 2003, 2001, 2000, 1999, 1996, 1995, 1992, 1991, 1990, 1986, 1985, 1981, 1980, 1976, 1975, 1972, 1971, 1970, 1969, 1967, 1966, 1965, 1964, 1963, 1962, 1961, 1960, 1957, 1956, 1955, 1954, 1952, 1951, 1950, 1949, 1948, 1947, 1946, 1945, 1944, 1942, 1940, 1939, 1938, 1937, 1936, 1935, 1934, 1933, 1932, 1931, 1930, 1929, 1928, 1927, 1926, 1925, 1924, 1923, 1921, 1920
2505B 14TH ST	2014, 2010, 2006, 2004, 2003, 2001, 2000, 1999, 1996, 1995, 1992, 1991, 1990, 1986, 1985, 1981, 1980, 1976, 1975, 1972, 1971, 1970, 1969, 1967, 1966, 1965, 1964, 1963, 1962, 1961, 1960, 1957, 1956, 1955, 1952, 1951, 1950, 1949, 1948, 1947, 1946, 1945, 1944, 1942, 1940, 1939, 1938, 1937, 1936, 1935, 1934, 1933, 1932, 1931, 1930, 1929, 1928, 1927, 1926, 1925, 1924, 1923, 1921, 1920
2506 14TH ST	2014, 2010, 2006, 2004, 2003, 2001, 2000, 1999, 1996, 1995, 1992, 1991, 1990, 1986, 1985, 1981, 1980, 1976, 1975, 1972, 1971, 1970, 1969, 1967, 1966, 1965, 1964, 1963, 1961, 1960, 1957, 1956, 1955, 1952, 1951, 1950, 1949, 1947, 1946, 1945, 1944, 1942, 1939, 1938, 1937, 1935, 1934, 1932, 1931, 1930, 1929, 1927, 1926, 1925, 1924, 1923, 1921, 1920
2506 16TH ST	2014, 2010, 2004, 2003, 2001, 1999, 1996, 1995, 1992, 1990, 1986, 1981, 1976, 1972, 1971, 1970, 1969, 1967, 1966, 1964, 1963, 1961, 1960, 1957, 1956, 1955, 1954, 1952, 1951, 1950, 1949, 1947, 1946, 1945, 1944, 1942, 1939, 1938, 1937, 1936, 1935, 1934, 1933, 1932, 1931, 1930, 1929, 1928, 1927, 1926, 1925, 1924, 1923, 1921, 1920
2506A 16TH ST	2014, 2010, 2006, 2004, 2003, 2001, 2000, 1999, 1996, 1995, 1992, 1991, 1990, 1986, 1985, 1981, 1980, 1976, 1975, 1972, 1971, 1970, 1969, 1967, 1966, 1965, 1964, 1963, 1962, 1961, 1960, 1958, 1957, 1956, 1955, 1952, 1951, 1950, 1949, 1948, 1947, 1946, 1945, 1944, 1942, 1940, 1939, 1938, 1937, 1936, 1935, 1934, 1933, 1932, 1931, 1930, 1929, 1928, 1927, 1926, 1925, 1924, 1923, 1921, 1920
2506C 16TH ST	2014, 2010, 2006, 2004, 2003, 2001, 2000, 1999, 1996, 1995, 1992, 1991, 1990, 1986, 1985, 1981, 1980, 1976, 1975, 1972, 1971, 1970, 1969, 1967, 1966, 1965, 1964, 1963, 1962, 1961, 1960, 1958, 1957, 1956, 1955, 1952, 1951, 1950, 1949, 1948, 1947, 1946, 1945, 1944, 1942, 1940, 1939, 1938, 1937, 1936, 1935, 1934, 1933, 1932, 1931, 1930, 1929, 1928, 1927, 1926, 1925, 1924, 1923, 1921, 1920
2508 14TH ST	2014, 2010, 2006, 2004, 2003, 2001, 2000, 1999, 1996, 1995, 1992, 1991, 1990, 1986, 1985, 1981, 1980, 1976, 1975, 1972, 1971, 1970, 1969, 1967, 1966, 1965, 1964, 1963, 1962, 1961, 1960, 1958, 1957, 1956, 1955, 1952, 1951, 1950, 1949, 1947, 1946, 1945, 1944, 1942, 1939, 1938, 1937, 1935, 1934, 1932, 1931, 1930, 1929, 1927, 1926, 1925, 1924, 1923, 1921, 1920
2511 14TH ST	2014, 2010, 2004, 2003, 2001, 1999, 1996, 1995, 1992, 1991, 1990, 1986, 1985, 1981, 1980, 1976, 1972, 1971, 1969, 1967, 1966, 1964, 1963, 1961, 1960, 1957, 1956, 1955, 1952, 1951, 1950, 1949, 1947, 1946, 1945, 1944, 1942, 1940, 1939, 1938, 1937, 1936, 1935, 1934, 1933, 1932, 1931, 1930, 1929, 1928, 1927, 1926, 1925, 1924, 1923, 1921, 1920

Address Researched	Address Not Identified in Research Source
2511C 14TH ST	2014, 2010, 2006, 2004, 2003, 2001, 2000, 1999, 1996, 1995, 1992, 1991, 1990, 1986, 1985, 1981, 1980, 1976, 1975, 1972, 1971, 1970, 1969, 1967, 1966, 1965, 1964, 1963, 1962, 1961, 1960, 1958, 1957, 1956, 1955, 1952, 1951, 1950, 1949, 1948, 1947, 1946, 1945, 1944, 1942, 1940, 1939, 1938, 1937, 1936, 1935, 1934, 1933, 1932, 1931, 1930, 1929, 1928, 1927, 1926, 1925, 1924, 1923, 1921, 1920
2516 16TH ST	2014, 2010, 2006, 2004, 2003, 2001, 2000, 1999, 1996, 1995, 1992, 1991, 1990, 1986, 1985, 1981, 1980, 1976, 1975, 1972, 1971, 1969, 1967, 1966, 1964, 1963, 1961, 1960, 1957, 1956, 1955, 1952, 1951, 1950, 1949, 1947, 1946, 1945, 1944, 1942, 1940, 1939, 1938, 1937, 1936, 1935, 1934, 1933, 1932, 1931, 1930, 1929, 1928, 1927, 1926, 1925, 1924, 1923, 1921, 1920
2525 16TH ST	2014, 2010, 2006, 2004, 2003, 2001, 2000, 1999, 1996, 1995, 1992, 1991, 1990, 1986, 1985, 1981, 1980, 1976, 1975, 1972, 1971, 1969, 1967, 1966, 1964, 1963, 1961, 1960, 1957, 1956, 1955, 1952, 1951, 1950, 1949, 1948, 1947, 1946, 1945, 1944, 1942, 1940, 1939, 1938, 1937, 1936, 1935, 1934, 1933, 1932, 1931, 1930, 1929, 1928, 1927, 1926, 1925, 1924, 1923, 1921, 1920

JAMS 2425 16th Street Santa Monica, CA 90405

Inquiry Number: 4974644.3 June 22, 2017

Certified Sanborn® Map Report



6 Armstrong Road, 4th floor Shelton, CT 06484 Toll Free: 800.352.0050 www.edrnet.com

Certified Sanborn® Map Report

Site Name:

Client Name:

JAMS	Converse Consult Inland Empire
2425 16th Street	10391 Corporate Drive
Santa Monica, CA 90405	Redlands, CA 92374
EDR Inquiry # 4974644.3	Contact: Sue Krobthong



06/22/17

The Sanborn Library has been searched by EDR and maps covering the target property location as provided by Converse Consult Inland Empire were identified for the years listed below. The Sanborn Library is the largest, most complete collection of fire insurance maps. The collection includes maps from Sanborn, Bromley, Perris & Browne, Hopkins, Barlow, and others. Only Environmental Data Resources Inc. (EDR) is authorized to grant rights for commercial reproduction of maps by the Sanborn Library LLC, the copyright holder for the collection. Results can be authenticated by visiting www.edrnet.com/sanborn.

The Sanborn Library is continually enhanced with newly identified map archives. This report accesses all maps in the collection as of the day this report was generated.

Certified Sanborn Results:		
Certification #	C0A8-4FA8-8C9D	
PO #	17-16-135-01	
Project	JAMS	
Maps Provided:		SEAL OF AUTOMATIN
		Sanborn® Library search results
1986		Certification #: C0A8-4FA8-8C9D
1965		The Contain Litrary includes more than 4.0 million
1950		The Sanborn Library includes more than 1.2 million fire insurance maps from Sanborn, Bromley, Perris & Browne, Hopkins, Barlow and others which track historical property usage in approximately 12,000 American cities and towns. Collections searched:
		Library of Congress
		University Publications of America
		EDR Private Collection
		The Sanborn Library LLC Since 1866™

Limited Permission To Make Copies

Converse Consult Inland Empire (the client) is permitted to make up to FIVE photocopies of this Sanborn Map transmittal and each fire insurance map accompanying this report solely for the limited use of its customer. No one other than the client is authorized to make copies. Upon request made directly to an EDR Account Executive, the client may be permitted to make a limited number of additional photocopies. This permission is conditioned upon compliance by the client, its customer and their agents with EDR's copyright policy; a copy of which is available upon request.

Disclaimer - Copyright and Trademark Notice

This Report contains certain information obtained from a variety of public and other sources reasonably available to Environmental Data Resources, Inc. It cannot be concluded from this Report that coverage information for the target and surrounding properties does not exist from other sources. NO WARRANTY EXPRESSED OR IMPLIED, IS MADE WHATSOEVER IN CONNECTION WITH THIS REPORT. ENVIRONMENTAL DATA RESOURCES, INC. SPECIFICALLY DISCLAIMS THE MAKING OF ANY SUCH WARRANTIES, INCLUDING WITHOUT LIMITATION, MERCHANTABILITY OR FITNESS FOR A PARTICULAR USE OR PURPOSE. ALL RISK IS ASSUMED BY THE USER. IN NO EVENT SHALL ENVIRONMENTAL DATA RESOURCES, INC. BE LIABLE TO ANYONE, WHETHER ARISING OUT OF ERRORS OR OMISSIONS, NEGLIGENCE, ACCIDENT OR ANY OTHER CAUSE, FOR ANY LOSS OF DAMAGE, INCLUDING, WITHOUT LIMITATION, SPECIAL, INCIDENTAL, CONSEQUENTIAL, OR EXEMPLARY DAMAGES. ANY LIABILITY ON THE PART OF ENVIRONMENTAL DATA RESOURCES, INC. IS STRICTLY LIMITED TO A REFUND OF THE AMOUNT PAID FOR THIS REPORT. Purchaser accepts this Report "AS IS". Any analyses, estimates, ratings, environmental risk levels or risk codes provided in this Report are provided for any property. Only a Phase I Environmental Ste Assessment performed by an environmental professional can provide information regarding the environmental risk for any property.

Copyright 2017 by Environmental Data Resources, Inc. All rights reserved. Reproduction in any media or format, in whole or in part, of any report or map of Environmental Data Resources, Inc., or its affiliates, is prohibited without prior written permission.


EDR and its logos (including Sanborn and Sanborn Map) are trademarks of Environmental Data Resources, Inc. or its affiliates. All other trademarks used herein are the property of their respective owners.


Sanborn Sheet Key

This Certified Sanborn Map Report is based upon the following Sanborn Fire Insurance map sheets.



1986 Source Sheets





Volume 1S, Sheet 64a 1986



Volume 1S, Sheet 65 1986



Volume 1S, Sheet 66c 1986

1986

1965

1965 Source Sheets





Volume 1S, Sheet 64a 1965



Volume 1S, Sheet 66c 1965



Volume 1, Sheet 65 1950



Volume 1, Sheet 66 1950

1950 Source Sheets

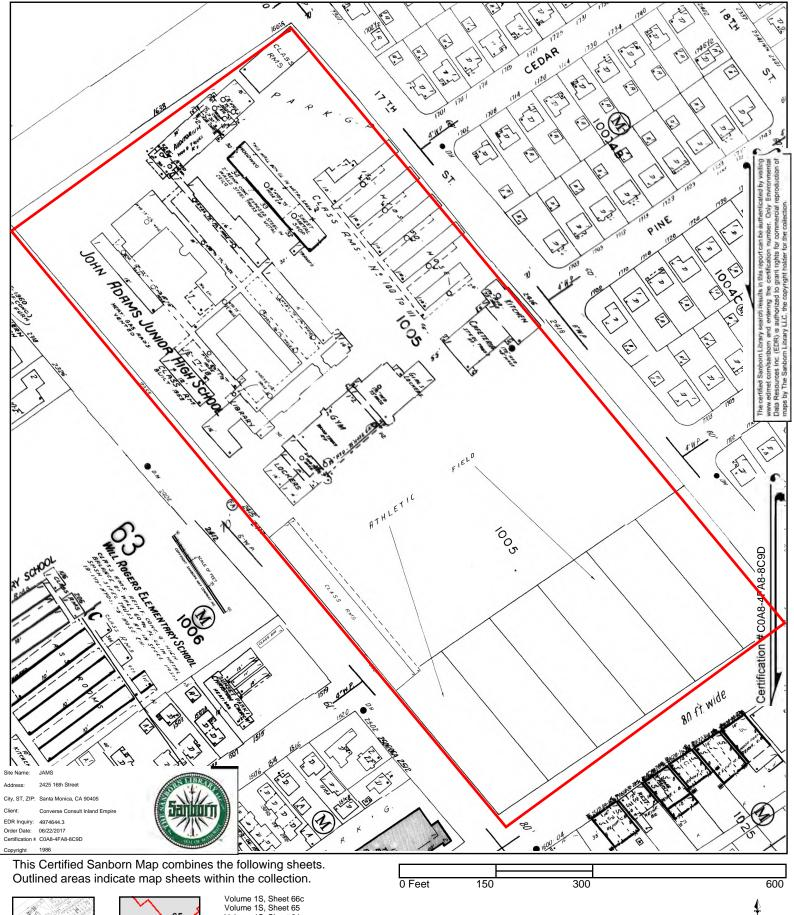


Volume 1, Sheet 63 1950



Volume 1, Sheet 64 1950

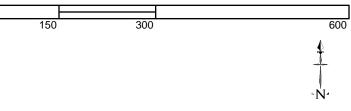


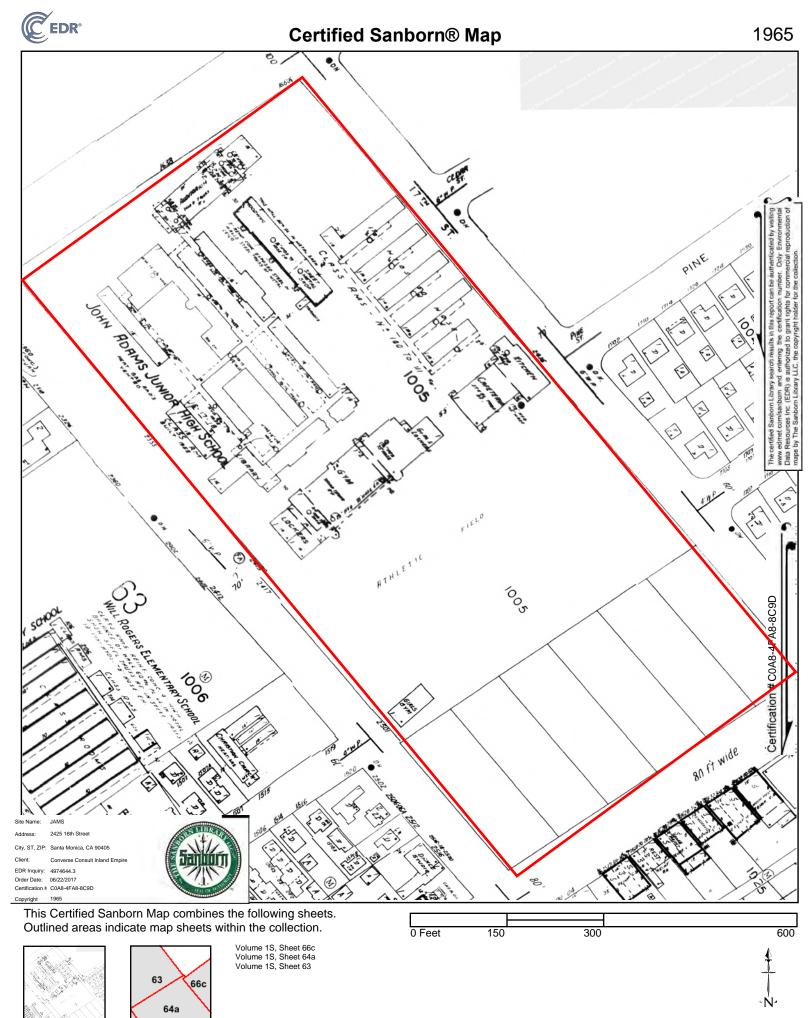






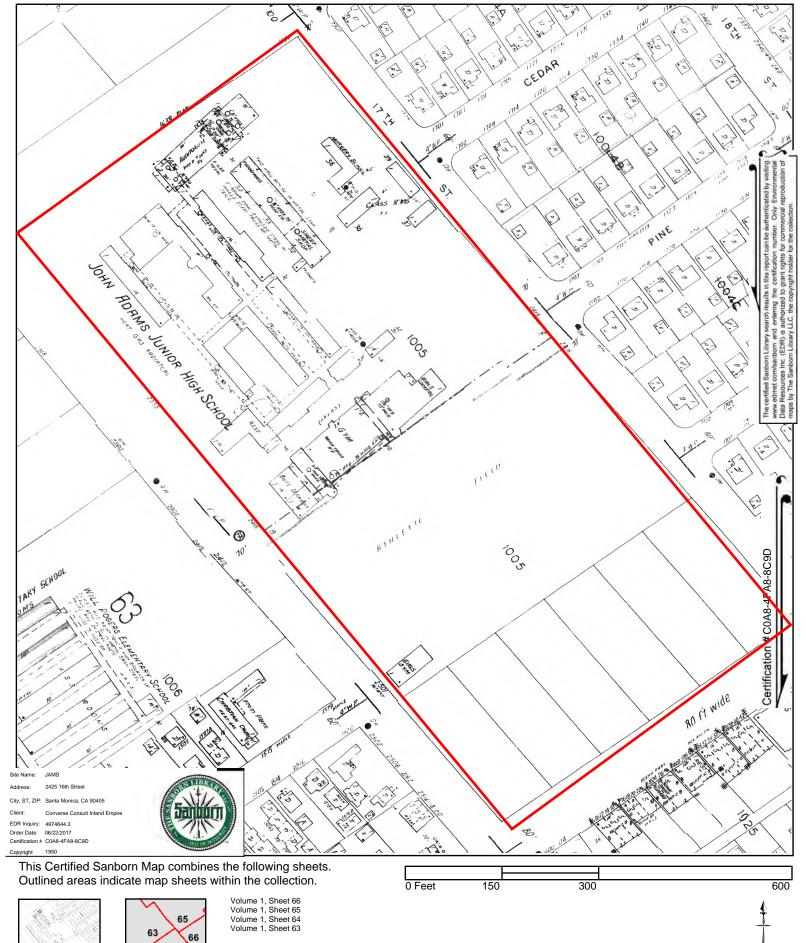








64



JAMS

2425 16th Street Santa Monica, CA 90405

Inquiry Number: 4974644.6 June 22, 2017

The EDR Property Tax Map Report



6 Armstrong Road Shelton, CT 06484 800.352.0050 www.edrnet.com

EDR Property Tax Map Report

Environmental Data Resources, Inc.'s EDR Property Tax Map Report is designed to assist environmental professionals in evaluating potential environmental conditions on a target property by understanding property boundaries and other characteristics. The report includes a search of available property tax maps, which include information on boundaries for the target property and neighboring properties, addresses, parcel identification numbers, as well as other data typically used in property location and identification.

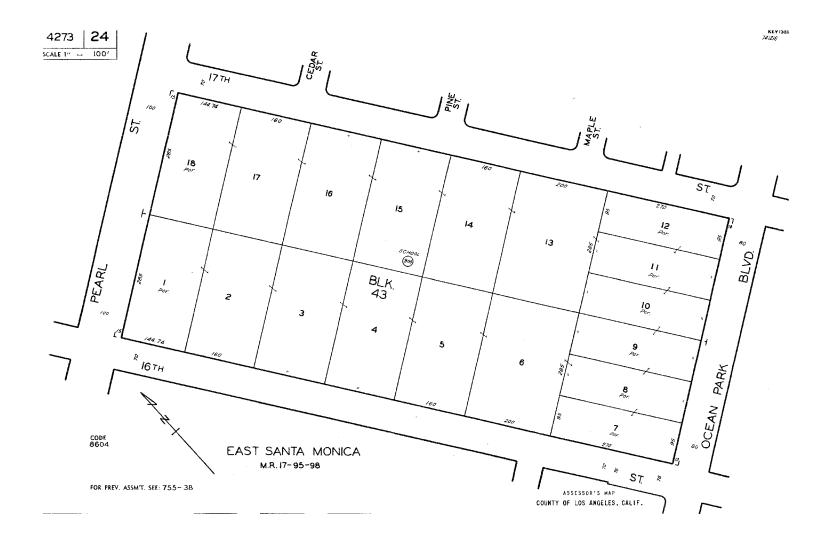
Thank you for your business. Please contact EDR at 1-800-352-0050 with any questions or comments.

Disclaimer - Copyright and Trademark Notice

This Report contains certain information obtained from a variety of public and other sources reasonably available to Environmental Data Resources, Inc. It cannot be concluded from this Report that coverage information for the target and surrounding properties does not exist from other sources. NO WARRANTY EXPRESSED OR IMPLIED, IS MADE WHATSOEVER IN CONNECTION WITH THIS REPORT. ENVIRONMENTAL DATA RESOURCES, INC. SPECIFICALLY DISCLAIMS THE MAKING OF ANY SUCH WARRANTIES, INCLUDING WITHOUT LIMITATION, MERCHANTABILITY OR FITNESS FOR A PARTICULAR USE OR PURPOSE. ALL RISK IS ASSUMED BY THE USER. IN NO EVENT SHALL ENVIRONMENTAL DATA RESOURCES, INC. BE LIABLE TO ANYONE, WHETHER ARISING OUT OF ERRORS OR OMISSIONS, NEGLIGENCE, ACCIDENT OR ANY OTHER CAUSE, FOR ANY LOSS OR DAMAGE, INCLUDING, WITHOUT LIMITATION, SPECIAL, INCIDENTAL, CONSEQUENTIAL, OR EXEMPLARY DAMAGES. ANY LIABILITY ON THE PART OF ENVIRONMENTAL DATA RESOURCES, INC. IS STRICTLY LIMITED TO A REFUND OF THE AMOUNT PAID FOR THIS REPORT. Purchaser accepts this Report "AS IS". Any analyses, estimates, ratings, environmental risk levels or risk codes provided in this Report are provided for illustrative purposes only, and are not intended to provide, nor should they be interpreted as providing any facts regarding, or prediction orforecast of, any environmental risk for any property. Only a Phase I Environmental Site Assessment performed by an environmental professional can provide information regarding the environmental risk for any property. Additionally, the information provided in this Report is not to be construed as legal advice.

Copyright 2017 by Environmental Data Resources, Inc. All rights reserved. Reproduction in any media or format, in whole or in part, of any report or map of Environmental Data Resources, Inc. or its affiliates is prohibited without prior written permission.

EDR and its logos (including Sanborn and Sanborn Map) are trademarks of Environmental Data Resources, Inc. or its affiliates. All other trademarks used herein are the property of their respective owners.



4974644.6 Page 1

JAMS

2425 16th Street Santa Monica, CA 90405

Inquiry Number: 4974644.8 June 22, 2017

EDR Building Permit Report

Target Property and Adjoining Properties



6 Armstrong Road Shelton, CT 06484 800.352.0050 www.edrnet.com

TABLE OF CONTENTS

SECTION

About This Report Executive Summary Findings Glossary

> *Thank you for your business.* Please contact EDR at 1-800-352-0050 with any questions or comments.

Disclaimer - Copyright and Trademark Notice

This Report contains certain information obtained from a variety of public and other sources reasonably available to Environmental Data Resources, Inc. It cannot be concluded from this Report that coverage information for the target and surrounding properties does not exist from other sources. NO WARRANTY EXPRESSED OR IMPLIED, IS MADE WHATSOEVER IN CONNECTION WITH THIS REPORT. ENVIRONMENTAL DATA RESOURCES, INC. SPECIFICALLY DISCLAIMS THE MAKING OF ANY SUCH WARRANTIES, INCLUDING WITHOUT LIMITATION, MERCHANTABILITY OR FITNESS FOR A PARTICULAR USE OR PURPOSE. ALL RISK IS ASSUMED BY THE USER. IN NO EVENT SHALL ENVIRONMENTAL DATA RESOURCES, INC. BE LIABLE TO ANYONE, WHETHER ARISING OUT OF ERRORS OR OMISSIONS, NEGLIGENCE, ACCIDENT OR ANY OTHER CAUSE, FOR ANY LOSS OR DAMAGE, INCLUDING. WITHOUT LIMITATION, SPECIAL, INCIDENTAL, CONSEQUENTIAL, OR EXEMPLARY DAMAGES. ANY LIABILITY ON THE PART OF ENVIRONMENTAL DATA RESOURCES, INC. IS STRICTLY LIMITED TO A REFUND OF THE AMOUNT PAID FOR THIS REPORT. Purchaser accepts this Report "AS IS". Any analyses, estimates, ratings, environmental risk levels or risk codes provided in this Report are provided for illustrative purposes only, and are not intended to provide, nor should they be interpreted as providing any facts regarding, or prediction orforecast of, any environmental risk for any property. Only a Phase I Environmental Site Assessment performed by an environmental professional can provide information regarding the environmental risk for any property. Additionally, the information provided in this Report is not to be construed as legal advice.

Copyright 2017 by Environmental Data Resources, Inc. All rights reserved. Reproduction in any media or format, in whole or in part, of any report or map of Environmental Data Resources, Inc. or its affiliates is prohibited without prior written permission.

EDR and its logos (including Sanborn and Sanborn Map) are trademarks of Environmental Data Resources, Inc. or its affiliates. All other trademarks used herein are the property of their respective owners.

EDR BUILDING PERMIT REPORT

About This Report

The EDR Building Permit Report provides a practical and efficient method to search building department records for indications of environmental conditions. Generated via a search of municipal building permit records gathered from more than 1,600 cities nationwide, this report will assist you in meeting the search requirements of EPA's Standards and Practices for All Appropriate Inquiries (40 CFR Part 312), the ASTM Standard Practice for Environmental Site Assessments (E 1527-13), or custom requirements developed for the evaluation of environmental risk associated with a parcel of real estate.

Building permit data can be used to identify current and/or former operations and structures/features of environmental concern. The data can provide information on a target property and adjoining properties such as the presence of underground storage tanks, pump islands, sumps, drywells, etc., as well as information regarding water, sewer, natural gas, electrical connection dates, and current/former septic tanks.

ASTM and EPA Requirements

ASTM E 1527-13 lists building department records as a "standard historical source," as detailed in § 8.3.4.7: "Building Department Records - The term building department records means those records of the local government in which the property is located indicating permission of the local government to construct, alter, or demolish improvements on the property." ASTM also states that "Uses in the area surrounding the property shall be identified in the report, but this task is required only to the extent that this information is revealed in the course of researching the property itself."

EPA's Standards and Practices for All Appropriate Inquires (AAI) states: "§312.24: Reviews of historical sources of information. (a) Historical documents and records must be reviewed for the purposes of achieving the objectives and performance factors of §312.20(e) and (f). Historical documents and records may include, but are not limited to, aerial photographs, fire insurance maps, building department records, chain of title documents, and land use records."

Methodology

EDR has developed the EDR Building Permit Report through our partnership with BuildFax, the nation's largest repository of building department records. BuildFax collects, updates, and manages building department records from local municipal governments. The database now includes 30 million permits, on more than 10 million properties across 1,600 cities in the United States.

The EDR Building Permit Report comprises local municipal building permit records, gathered directly from local jurisdictions, including both target property and adjoining properties. Years of coverage vary by municipality. Data reported includes (where available): date of permit, permit type, permit number, status, valuation, contractor company, contractor name, and description.

Incoming permit data is checked at seven stages in a regimented quality control process, from initial data source interview, to data preparation, through final auditing. To ensure the building department is accurate, each of the seven quality control stages contains, on average, 15 additional quality checks, resulting in a process of approximately 105 quality control "touch points."

For more information about the EDR Building Permit Report, please contact your EDR Account Executive at (800) 352-0050.





EXECUTIVE SUMMARY: SEARCH DOCUMENTATION

A search of building department records was conducted by Environmental Data Resources, Inc (EDR) on behalf of Converse Consult Inland Empire on Jun 22, 2017.

TARGET PROPERTY

2425 16th Street Santa Monica, CA 90405

SEARCH METHODS

EDR searches available lists for both the Target Property and Surrounding Properties.

RESEARCH SUMMARY

Building permits identified: YES

The following research sources were consulted in the preparation of this report. An "X" indicates where information was identified in the source and provided in this report.

Santa Monica

<u>Year</u>	Source	<u>TP</u>	<u>Adjoining</u>
2017	City of Santa Monica, Building and Safety		Х
2016	City of Santa Monica, Building and Safety		Х
2015	City of Santa Monica, Building and Safety		Х
2014	City of Santa Monica, Building and Safety		Х
2013	City of Santa Monica, Building and Safety		Х
2012	City of Santa Monica, Building and Safety		Х
	City of Santa Monica, Building and Safety	Х	
2011	City of Santa Monica, Building and Safety		Х
2010	City of Santa Monica, Building and Safety		Х
2009	City of Santa Monica, Building and Safety		Х
2008	City of Santa Monica, Building and Safety		Х
2007	City of Santa Monica, Building and Safety		Х
2006	City of Santa Monica, Building and Safety		Х
2005	City of Santa Monica, Building and Safety		Х
2004	City of Santa Monica, Building and Safety		Х
2003	City of Santa Monica, Building and Safety		Х
2002	City of Santa Monica, Building and Safety		Х
2001	City of Santa Monica, Building and Safety		Х
2000	City of Santa Monica, Building and Safety		Х
1999	City of Santa Monica, Building and Safety		Х
1998	City of Santa Monica, Building and Safety		Х
1997	City of Santa Monica, Building and Safety		Х
1996	City of Santa Monica, Building and Safety		Х
1995	City of Santa Monica, Building and Safety		Х
1994	City of Santa Monica, Building and Safety	Х	
1993	City of Santa Monica, Building and Safety		
1992	City of Santa Monica, Building and Safety		Х
1991	City of Santa Monica, Building and Safety		Х

EXECUTIVE SUMMARY: SEARCH DOCUMENTATION

<u>Year</u>	<u>Source</u>	<u>TP</u>	<u>Adjoining</u>
1990	City of Santa Monica, Building and Safety		Х
1989	City of Santa Monica, Building and Safety		
1988	City of Santa Monica, Building and Safety		
1987	City of Santa Monica, Building and Safety		
1986	City of Santa Monica, Building and Safety		
1985	City of Santa Monica, Building and Safety		
1984	City of Santa Monica, Building and Safety		
1983	City of Santa Monica, Building and Safety		
1982	City of Santa Monica, Building and Safety		
1981	City of Santa Monica, Building and Safety		
1980	City of Santa Monica, Building and Safety		
1979	City of Santa Monica, Building and Safety		

BUILDING DEPARTMENT RECORDS SEARCHED

Name:	Santa Monica
Years:	1979-2017
Source:	City of Santa Monica, Building and Safety, SANTA MONICA, CA
Phone:	(310) 458-8355
Name:	Los Angeles
Years:	1988-2017
Source:	City of Los Angeles, Department of Building and Safety, LOS ANGELES, CA
Phone:	(213) 482-6800
Name:	Los Angeles County
Years:	1988-2017
Source:	Los Angeles County, Building and Safety, SANTA CLARITA, CA
Phone:	(626) 458-6368
Name:	San Bernardino County
Years:	2002-2017
Source:	San Bernardino County, Land Use, Building & Safety, BLOOMINGTON, CA
Phone:	(909) 387-8311
Name:	Santa Maria
Years:	1993-2016
Source:	City of Santa Maria, Community Development Department, SANTA MARIA, CA
Phone:	(805) 925-0951 x 241
Name:	Huntington Beach
Years:	1996-2017
Source:	Huntington Beach, Dept. of Building and Safety, HUNTINGTON BEACH, CA
Phone:	(714) 536-5241
Name:	Inglewood
Years:	1991-2016
Source:	City of Inglewood, Planning Division, INGLEWOOD, CA
Phone:	(310) 412-5230

TARGET PROPERTY FINDINGS

TARGET PROPERTY DETAIL

2425 16th Street Santa Monica, CA 90405

2425 16TH ST

Date:11/5/2012Permit Type:BUILDINGDescription:Concrete placement, lath, plaster and drywall.

Permit Description: Work Class: Proposed Use: Permit Number: 12AF-072 Status: COMPLETE Valuation: \$0.00 Contractor Company: Contractor Name: JAIME PACE

Status:COMPLETEValuation:\$0.00Contractor Company:JAIME PALE

TARGET PROPERTY FINDINGS

Date: **12/27/1994** Permit Type:

CONCRETE WALKWAYS

Permit Description: Work Class: Proposed Use: Permit Number: 94SB-103 Status: 94AD Valuation: \$0.00 Contractor Company: Contractor Name:

Description:

ADJOINING PROPERTY DETAIL

The following Adjoining Property addresses were researched for this report. Detailed findings are provided for each address.

<u>14TH ST</u>

2433 14TH ST

Date: Permit Type: Description:	8/18/2014 Commercial 2433 14th ST - 1st and 2nd floor addition to an existing single family home. 2433 14th ST - 1st and 2nd floor addition to an existing single family home.
Permit Description: Work Class: Proposed Use:	Building Combo
Permit Number:	14CBP0719
Status:	Finaled
Valuation:	\$155,749.00
Contractor Company:	
Contractor Name:	BAYVIEW CONSTRUCTION INC

Date:	6/10/2014
Permit Type:	Commercial
Description:	2433 14th ST - 1st and 2nd floor addition to an existing single family home. 2433 14th ST - 1st and 2nd floor addition to an existing single family home.

Permit Description: Work Class: Proposed Use: Permit Number: 14PC0923 Status: COMPLETE Valuation: \$155,749.00 Contractor Company: Contractor Name: TOM AVILA

Date:	4/14/2014
Permit Type:	Commercial
Description:	Replace existing water heater.
-	Replace existing water heater.

Permit Description:	Plumbing
Work Class:	
Proposed Use:	
Permit Number:	14STP0687
Status:	FINAL
Valuation:	\$900.00
Contractor Company:	
Contractor Name:	LIQUID PLUMBING INC

 Date:
 3/12/1997

 Permit Type:
 2433 14 ST NEW 100 AMP SERVICE

Permit Description: Work Class: Proposed Use: Permit Number: E24503 Status: FINAL Valuation: \$0.00 Contractor Company: Contractor Name:

Date:8/14/1996Permit Type:STOCCO'D AREAS ON HOUSE

Permit Description: Work Class: Proposed Use: Permit Number: 96SB-054 Status: 9AID Valuation: \$0.00 Contractor Company: Contractor Name:

2437 14TH ST

Date:	4/25/2000
Permit Type:	
	ELEC; PLUM FIXTURES;RE-ROOF; STUCCO;WTR HTR;RE-TILE;ORIG ISSUED 8/16/99

Permit Description: Work Class: Proposed Use: Permit Number: C07467 Status: FINAL Valuation: \$10,000.00 Contractor Company: Contractor Name:

Date:8/18/1999Permit Type:Description:SANDBLAST HOUSE & GARAGE

Permit Description: Work Class: Proposed Use: Permit Number: 99SB-042 Status: 99SB-042 Status: CLOSED Valuation: \$0.00 Contractor Company: Contractor Name:

Date:4/11/1991Permit Type:GAS PIPING INSTALL EQUIPMENT

Permit Description: Work Class: Proposed Use: Permit Number: P16167 Status: P16167 Status: FINAL Valuation: \$0.00 Contractor Company: Contractor Name:

2441 14TH ST

Date:	7/23/2015
Permit Type:	Residential Building Report
Description:	RBR- 2441 14th Street
	REPORT FOR ESCROW - RESID

Permit Description: Work Class: Proposed Use: Permit Number: 15RB-0560 Status: Issued Valuation: \$0.00 Contractor Company: Contractor Name:

Date:	6/19/2015
Permit Type:	Residential
Description:	2441 14th St
	Tear off and reroof house & attached garagge with 30yr comp shingles.

Permit Description: Roofing Work Class: Proposed Use: Permit Number: 15BLD-2368 Status: Finaled Valuation: \$4,000.00 Contractor Company: Contractor Name:

Date:	8/19/2005
Permit Type:	
Description:	build 8' fence in sideyard and 42- fence in front yard and portion of sideyard

Permit Description: Work Class: Proposed Use: Permit Number: 05STP0991 Status: 05STP0991 Status: EXPIRED Valuation: \$850.00 Contractor Company: Contractor Name:

Date:	9/8/2003
Permit Type:	
Description:	New 200 amp service install (3) smoke detectors.

Permit Description: Work Class: Proposed Use: Permit Number: 03STP1026 Status: FINAL Valuation: \$2,800.00 Contractor Company: Contractor Name:

5/12/2003

Date: Permit Type: Bathroom remodel, install new tub, toilet and sink includes electrical, mechnical Description: and plumbing.

Permit Description: Work Class: Proposed Use: Permit Number: C10841 Status: FINAL Valuation: \$4,800.00 Contractor Company: Contractor Name:

2505 14TH ST

Date:	5/2/2017
Permit Type:	Seismic Retrofit Program
Description:	Soft Story - 6
·	2505 14TH ST

Permit Description: Work Class: Proposed Use: Permit Number: 17PSVB-1239 Status: Valuation: \$0.00 Contractor Company: Contractor Name:

5/10/2006

Date: Permit Type: Description: 1 existing meter. 2 meters previously removed and would like to re-install 2 meters.

Permit Description: Work Class: Proposed Use: Permit Number: 06STP0507 Status: **EXPIRED** \$500.00 Valuation: Contractor Company: Contractor Name:

Date: 8/2/2005 Permit Type: Description: Unit C, remodel bathroom, replace plumbing fixtures and retile per 05COM0781

Permit Description: Work Class: Proposed Use: Permit Number: C13274 Status: **EXPIRED** \$2,500.00 Valuation: Contractor Company: Contractor Name:

11/26/1997

Permit Type: Description:

Date:

2505 14 ST;SOFT STORY SOFT STORY NEW SHEARWALL DRAG STRUTS

Permit Description: Work Class: Proposed Use: Permit Number: ORD-0427 Status: FINAL Valuation: \$6,000.00 Contractor Company: Contractor Name:

11/26/1997

2505 14 ST-SEE ORD0427 EXTERIOR STAIR ALTERATION

Permit Description: Work Class: Proposed Use: Permit Number: C06269 Status: FINAL Valuation: \$6,900.00 Contractor Company: Contractor Name:

Date:

Permit Type: Description:

Date:2/24/1997Permit Type:2505 14 ST UNDERGROUND RE-CONNECT

Permit Description: Work Class: Proposed Use: Permit Number: E24475 Status: FINAL Valuation: \$0.00 Contractor Company: Contractor Name:

2511 14TH ST

Date:	5/2/2017
Permit Type:	Seismic Retrofit Program
Description:	Soft Story - 6
·	2511 14TH ST

Permit Description: Work Class: Proposed Use: Permit Number: 17PSVB-1242 Status: Valuation: \$0.00 Contractor Company: Contractor Name:

Permit Description: Work Class: Proposed Use: Permit Number: C13275 Status: FINAL Valuation: \$4,000.00 Contractor Company: Contractor Name:

11/26/1997

Date: Permit Type: Description:

2511 14 ST; SOFT STORY NEW SHEAR WALL DRAG STRUCTS & MST STRAPS

Permit Description: Work Class: Proposed Use: Permit Number: ORD-0426 Status: FINAL Valuation: \$6,000.00 Contractor Company: Contractor Name:

Date:	11/26/1997
Permit Type:	
Description:	2511 14 ST-SEE ORD-0426 EXTERIOR STAIR ALTERATION

Permit Description: Work Class: Proposed Use: Permit Number: C06268 Status: FINAL Valuation: \$6,900.00 Contractor Company: Contractor Name:

<u>16TH ST</u>

2326 16TH ST

Date:	4/4/2017
Permit Type:	Residential
Description:	Back house 2326 16th St (back house) - Restore basement back to original condition per code compliance #17COM-0667: Remove unpermitted electrical, plumbing & mechanical. Remove unpermitted (3) HVAC. Inspect unpermitted water heater in basement. 4/20/17 Rev.Add 100amp service.
Permit Description: Work Class: Proposed Use:	Building Combo-STRUCTURE
Permit Number:	17BLD-1070
Status:	Issued
Valuation:	\$1,500.00
Contractor Company:	
Contractor Name:	

Date:	10/17/2013
Permit Type:	Commercial
Description:	2326 16th st- copper repipe.
	2326 16th st- copper repipe.

Permit Description:	Plumbing
Work Class:	
Proposed Use:	
Permit Number:	13STP1941
Status:	FINAL
Valuation:	\$29,000.00
Contractor Company:	
Contractor Name:	A - 1 APEX PLUMBING INC

Date:	10/16/2013
Permit Type:	Commercial
Description:	2326 16th st- copper repipe.
	2326 16th st- copper repipe.

Permit Description: Work Class: Proposed Use: Permit Number: 13PC1452 Status: EXPIRED Valuation: \$29,000.00 Contractor Company: Contractor Name: MICHEL GABAY

Date:1/17/2012Permit Type:BUILDINGDescription:Unit H: Replace wall heater and vent.

Permit Description:	Mechanical
Work Class:	
Proposed Use:	
Permit Number:	12STP0093
Status:	FINAL
Valuation:	\$1,400.00
Contractor Company:	
Contractor Name:	WEST COAST CHIEF REPAIR INC

Date:	12/15/2011
Permit Type:	BUILDING
Description:	Unit E - replace wall heater with vent in Living room.

Permit Description:	Mechanical
Work Class:	
Proposed Use:	
Permit Number:	11STP2492
Status:	EXPIRED
Valuation:	\$1,200.00
Contractor Company:	
Contractor Name:	WEST COAST CHIEF REPAIR INC

Date:	11/18/2009
Permit Type:	
Description:	Back house: Replace 9 windows.

Permit Description:Work Class:Proposed Use:Add or alter dwellings, apartments, condominiums, remodels with or without additionalPermit Number:09STP1979Status:EXPIREDValuation:\$1,400.00Contractor Company:EXGER,MURRAY T

 Date:
 9/18/2003

 Permit Type:
 remove existing flat roof and install new flat roof 1/4- ft. slope minimum

 Permit Description:
 remove existing flat roof and install new flat roof 1/4- ft. slope minimum

Work Class: Proposed Use: Permit Number: 03STP1084 Status: 03STP1084 Valuation: \$7,600.00 Contractor Company: Contractor Name:

2441 16TH ST

 Date:
 7/24/2007

 Permit Type:
 7/24/2007

 Description:
 American Cancer Society Relay for Life - July 28 - 29;Temp power generatorJohn Adams Middle School

Permit Description: Work Class: Proposed Use: Permit Number: 07STP0929 Status: 07STP0929 Status: EXPIRED Valuation: \$2,000.00 Contractor Company: Contractor Name:

2502 16TH ST

Date:	10/3/2001
Permit Type:	
Description:	New sewer from property line
Permit Description:	

Work Class: Proposed Use: Permit Number: P22660 Status: FINAL Valuation: \$3,980.00 Contractor Company: Contractor Name:

Date:12/27/2000Permit Type:WET SANDBLAST EXTERIOR RESIDENCE

Permit Description: Work Class: Proposed Use: Permit Number: 00SB-050 Status: PAID Valuation: \$0.00 Contractor Company: Contractor Name:

CEDAR ST

1707 CEDAR ST

Date:9/25/2014Permit Type:CommercialDescription:1707 Cedar St- OTC Revision to 14CBP0783- remove ceiling and open ceiling.
1707 Cedar St- OTC Revision to 14CBP0783- remove ceiling and open ceiling.
cathedral ceiling.

Permit Description: Work Class: Proposed Use: Permit Number: 14PC1550 Status: Expired Valuation: \$0.00 Contractor Company: Contractor Name: KOMPLETE INC

Date:	9/5/2014
Permit Type:	Commercial
Description:	Kitchen Remodel. 9/25/14- OTC Revision- cathedral ceiling. 10/2/14- OTC- Revision footing detail change. Kitchen Remodel. 9/25/14- OTC Revision- cathedral ceiling. 10/2/14- OTC- Revision footing detail change.

Permit Description:Building ComboWork Class:Proposed Use:Permit Number:14CBP0783Status:ExpiredValuation:\$17,500.00Contractor Company:Contractor Name:KOMPLETE INC

Date:	2/4/2014
Permit Type:	Commercial
Description:	1707 Cedar St - Install solar PV system (2.16KW) 1707 Cedar St - Install solar PV system (2.16KW)

Permit Description:	Building
Work Class:	
Proposed Use:	
Permit Number:	14PC0205
Status:	Expired
Valuation:	\$19,980.00
Contractor Company:	
Contractor Name:	DON TONIC

Date:	2/4/2014
Permit Type:	Commercial
Description:	1707 Cedar St - Install solar PV system (2.16KW) 1707 Cedar St - Install solar PV system (2.16KW)

Permit Description:PhotovoltaicWork Class:Proposed Use:Permit Number:14STP0192Status:FINALValuation:\$19,980.00Contractor Company:Contractor Name:DON TONIC

Date:6/12/2013Permit Type:Residential Building ReportDescription:NONE RESALENONE RESALE

Permit Description: Work Class: Proposed Use: Permit Number: 13RB0396 Status: Expired Valuation: \$0.00 Contractor Company: Contractor Name: NAMSINH PAULINE

Date:12/12/2002Permit Type:install new central heat and air installation

Permit Description: Work Class: Proposed Use: Permit Number: M12693 Status: FINAL Valuation: \$3,500.00 Contractor Company: Contractor Name:

Date: 12/12/2002 Permit Type: new central heating and air installation

Permit Description: Work Class: Proposed Use: Permit Number: E27765 Status: FINAL Valuation: \$3,500.00 Contractor Company: Contractor Name:

Date:3/21/2002Permit Type:upgrade electrical to 200 amp

Permit Description: Work Class: Proposed Use: Permit Number: E27492 Status: FINAL Valuation: \$2,500.00 Contractor Company: Contractor Name:

Date:7/29/1997Permit Type:1707 CEDAR ST FRONT PORCH ADDITION

Permit Description: Work Class: Proposed Use: Permit Number: B64501 Status: FINAL Valuation: \$2,000.00 Contractor Company: Contractor Name:

Date:12/4/1990Permit Type:APPL & EQ INSTALL ONE APPL & EQ

Permit Description: Work Class: Proposed Use: Permit Number: M08199 Status: FINAL Valuation: \$0.00 Contractor Company: Contractor Name:

1711 CEDAR ST

Date: Permit Type:	9/18/1996
Description:	1711 CEDAR ST - REPLACE SHOWER STALL, WINDOWS, ADD WASHER & DRYER
Permit Description:	
Work Class:	
Proposed Use:	
Permit Number:	C05713
Status:	FINAL
Valuation:	\$5,000.00
Contractor Company	<i>I</i> .
Contractor Name:	

MAPLE ST

1402 MAPLE ST

Date:3/22/2005Permit Type:Dwelling 1412 - Construct new deck (107 square feet).

Permit Description: Work Class: Proposed Use: Permit Number: C12821 Status: EXPIRED Valuation: \$5,000.00 Contractor Company: Contractor Name:

Date:8/19/2003Permit Type:6x6 bathroom addition.Description:6x6 bathroom addition.Permit Description:Work Class:Proposed Use:Permit Number:C11122Status:EXPIREDValuation:\$2,000.00

Contractor Company: Contractor Name:

Description:	Install new water service to units 1402, 1404 and 1412, all work to be done on outside of foundation in flower beds and grass area.
Permit Description: Work Class: Proposed Use: Permit Number: Status: Valuation: Contractor Company: Contractor Name:	03STP0953 EXPIRED \$2,500.00
Date: Permit Type: Description:	7/28/2003 Tear off old shingles & felf replace any rotted.(5% only) 30 felt. (3 units).
Permit Description: Work Class: Proposed Use: Permit Number: Status: Valuation: Contractor Company: Contractor Name:	03STP0853 FINAL \$5,400.00
Date: Permit Type: Description:	5/22/2003 replace holly wall heater new vent, heater, strut, gas hook up

Permit Description: Work Class: Proposed Use: Permit Number: 03STP0585 Status: 03STP0585 Status: 1000 Valuation: \$1,200.00 Contractor Company: Contractor Name:

Date:

Permit Type:

8/18/2003

1417 MAPLE ST

Date:	12/12/2006
Permit Type:	
Description:	Repair fire damage per Code Compliance Order 06COM1269

Permit Description: Work Class: Proposed Use: Permit Number: 06CBP0975 Status: 06CBP0975 Status: FINAL Valuation: \$0.00 Contractor Company: Contractor Name:

1419 MAPLE ST

Date: Permit Type: Description:	6/16/2014 Commercial Install 3 earthquake gas shut off valves. Install 3 earthquake gas shut off valves.
Permit Description: Work Class: Proposed Use:	Plumbing
Permit Number:	14STP1105
Status:	FINAL
Valuation:	\$250.00
Contractor Company:	
· · · · · ·	

Contractor Name: METROPOLIS PLUMBING

Date:	6/6/2014
Permit Type:	Commercial
Description:	RE-roof entire roof on existing duplex. min class b, less than 5lb/ft2 RE-roof entire roof on existing duplex. min class b, less than 5lb/ft2

Permit Description:	Roofing
Work Class:	
Proposed Use:	
Permit Number:	14STP1035
Status:	FINAL
Valuation:	\$15,200.00
Contractor Company:	
Contractor Name:	QUALITY PERFORMANCE ROOFING INC

 Date:
 12/11/2000

 Permit Type:
 SERVICE UPGRADE 200 AMP PANEL (3 METER UNIT)

Permit Description: Work Class: Proposed Use: Permit Number: E27063 Status: FINAL Valuation: \$0.00 Contractor Company: Contractor Name:

1420 MAPLE ST

Date:	11/23/2015
Permit Type:	Residential Building Report
Description:	RBR- 1420 Maple St.
·	Lots 7 and 8 of A.A. Montano's Subdivision of Lots 16, 17, 18, 22, 23 and 24 of
	Block 42 of East Santa Monica, in the City of Santa Monica, County of Los Angeles,
	State of California, as per Map recorded in Book 18, Page 1 of Miscellaneous
	Records, in the Office of the County Recorder of said County.

Permit Description: Work Class: Proposed Use: Permit Number: 15RB-0814 Status: Issued Valuation: \$0.00 Contractor Company: Contractor Name:

Date:	8/13/2015
Permit Type:	Residential
Description:	1420 Maple St Install 9 earthquake shut-off valves (8 units and laundry room)

Permit Description: Plumbing Work Class: Proposed Use: Permit Number: 15BLD-3189 Status: Finaled Valuation: \$2,000.00 Contractor Company: Contractor Name:

Date:3/9/2015Permit Type:ResidentialDescription:1420 Maple St.
Install 5/wa11 heaters in all units. Unit 1420 1/2, Unit 1422, Unit 1422 1/2, Unit 1424
1/2, Unit 1426. Per Mike Pauly.

Permit Description: Mechanical Work Class: Proposed Use: Permit Number: 15BLD-0912 Status: Finaled Valuation: \$4,100.00 Contractor Company: Contractor Name:

Date:3/6/2015Permit Type:Residential - MechanicalDescription:

Permit Description: Work Class: Proposed Use: Permit Number: 15TMP-000271 Status: Valuation: \$0.00 Contractor Company: Contractor Name:

Date:	5/14/2013
Permit Type:	Commercial
Description:	Partial repipe of cold horizontal water piping under building and laundry room per 13COM0689 - Edwin Hacopian 06/04/2013 - Revise Partial repipe of cold horizontal water piping under building and laundry room per 13COM0689 - Edwin Hacopian 06/04/2013 - Revised description to include repair and replacement of hot and cold risers Units# 1422 and 1422 1/2

Permit Description:PlumbingWork Class:Proposed Use:13STP0820Permit Number:13STP0820Status:FINALValuation:\$2,500.00Contractor Company:Contractor Name:BORGHESE PLUMBING

 Date:
 5/17/2006

 Permit Type:
 Unit # 1422. Repair waterline replace hot water line from water heater to fixtures risers. Replace horizontal supply line as needed.

Permit Description: Work Class: Proposed Use: Permit Number: 06STP0542 Status: 06STP0542 Status: EXPIRED Valuation: \$1,000.00 Contractor Company: Contractor Name:

replace four 40-gallon water heaters in laundry room

Status:	05STP0896 FINAL \$1,000.00

8/4/2005

repair laundry room ceiling to 1-hour construction with type X 5/8 inch gypsum board, repair landing with post with epoxy injection add knee brace at top of post, repair per Code Compliance Order 05com0012 Revision: install water heater in Unit 1424, repair walls in bathroom and near bathtub, repair floor in bathroom by bathtub

Permit Description: Work Class: Proposed Use: Permit Number: C12800 Status: FINAL Valuation: \$2,000.00 Contractor Company: Contractor Name:

Date:

Permit Type: Description:

Date:12/3/2001Permit Type:Repipe two onw bathroomapt & repipe main.

Permit Description: Work Class: Proposed Use: Permit Number: P22729 Status: P1NAL Valuation: \$4,000.00 Contractor Company: Contractor Name:

Date: Permit Type:	1/28/1999
Description:	REPIPE 4 UNITS/WORK STARTED WITHOUT PERMIT / 1429 1/2, 1426, 1426 1/2, 1424
Permit Description: Work Class: Proposed Use:	
Permit Number:	P21425
Status:	FINAL
Valuation:	\$0.00
Contractor Company Contractor Name:	:

1425 MAPLE ST

Date:	12/16/2010
Permit Type:	
Description:	Remove Patio Heater. Gas Line that supports Portable BBQ (in sideyard) to remain. 10COM1756 J. Tucker

Permit Description:Work Class:Proposed Use:Add or alter dwellings, apartments, condominiums, remodels with or without additionalPermit Number:10STP2171Status:FINALValuation:\$60.00Contractor Company:STEINBERG,BARRY

Date:	7/6/1992
Permit Type:	
Description:	1 FAU, 9 REGISTERS NA

Permit Description: Work Class: Proposed Use: Permit Number: M09053 Status: FINAL Valuation: \$0.00 Contractor Company: Contractor Name:

1502 MAPLE ST

Date:	2/22/2011
Permit Type:	BUILDING
Description:	Replace existing wall furnace.

Permit Description:	Plumbing
Work Class:	
Proposed Use:	
Permit Number:	11STP0379
Status:	EXPIRED
Valuation:	\$1,200.00
Contractor Company	:
Contractor Name:	GONZALEZ JAIME ANDRES

Date: Permit Type:	6/14/2010
Description:	to permit 2 bootleg units per 04COM1038 - expired 06PC0332
Permit Description:	
Work Class:	
Proposed Use:	Add or alter dwellings, apartments, condominiums, remodels with or without additional
Permit Number:	08CBP0573
Status:	EXPIRED
Valuation:	\$10,000.00
Contractor Company:	
Contractor Name:	CHUNG,GEORGE S TR

Date:	5/25/2010	
Permit Type:		
Description:	Install water heater - per 10COM0334 - Pat Martin	
Permit Description:		
Work Class:		
Proposed Use:	Add or alter dwellings, apartments, condominiums, remodels with or without additional	
Permit Number:	10STP0738	
Status:	FINAL	
Valuation:	\$200.00	
Contractor Company:		
Contractor Name:	CHUNG,GEORGE S T	

Date: Permit Type:	4/8/2010
Description:	Apt. #1502 1/2 - Changeout wall heater and remove/ install new tile in shower stall. Per 10COM0334 - Pat Martin
Permit Description: Work Class:	
Proposed Use: Permit Number: Status: Valuation:	Add or alter dwellings, apartments, condominiums, remodels with or without additional 10CBP0304 EXPIRED \$2,000,00
Contractor Company: Contractor Name:	CHUNG,GEORGE S TR

Date:11/17/1992Permit Type:1502 MAPLE ST SERV (2)/SWBD PANELS

Permit Description: Work Class: Proposed Use: Permit Number: E21464 Status: FINAL Valuation: \$0.00 Contractor Company: Contractor Name:

1503 MAPLE ST

Date:	9/9/1999
Permit Type:	
	UNIT B (REAR) EXT. DOORS/KITCHEN BATH/SINKS/ELEC/TILE (WORK STARTED WITHOUT PERMIT)

Permit Description: Work Class: Proposed Use: Permit Number: C07552 Status: FINAL Valuation: \$2,500.00 Contractor Company: Contractor Name:

1507 MAPLE ST

Date: Permit Type: Description:	5/22/2017 Residential Rebuild & Restore Garage 1507 Maple Street Remove damaged materials from detached garage and rebuild to restore.
Permit Description:	Building Combo-STRUCTURE
Work Class:	
Proposed Use:	
Permit Number:	17BLD-1702
Status:	Received
Valuation:	\$0.00
Contractor Company:	
Contractor Name:	

Date:	5/8/2017
Permit Type:	Residential
Description:	Demo of Garage
·	1507 Maple St Demo detached Garage.

Permit Description:DemolitionWork Class:Proposed Use:Permit Number:17BLD-1485Status:In ReviewValuation:\$40,000.00Contractor Company:Contractor Name:

Date:1/28/2014Permit Type:CommercialDescription:1507 Maple St - Revision to 13CBP1001 - move wall 3' on north bathroom to enlarge
bathroom
1507 Maple St - Revision to 13CBP1001 - move wall 3' on north bathroom to enlarge
bathroom

Permit Description:Work Class:Proposed Use:Permit Number:14PC0169Status:ExpiredValuation:\$10,000.00Contractor Company:DAVIS HOUSTON,WHITNEY L

Date:	11/14/2013
Permit Type:	Commercial
Description:	B 1507 Maple St; Remodel condo, remove wall, replace w/kitchen island, combing 2/units into 1 (1/kitchen allowed). Revision 1/28/1 B 1507 Maple St; Remodel condo, remove wall, replace w/kitchen island, combing 2/units into 1 (1/kitchen allowed). Revision 1/28/14 - move wall 3' on north bathroom to enlarge bathroom

Permit Description:Building ComboWork Class:Proposed Use:Permit Number:13CBP1001Status:EXPIREDValuation:\$25,000.00Contractor Company:DAVIS HOUSTON,WHITNEY L

Date:11/14/2013Permit Type:CommercialDescription:1507 Maple St; Remodel condo, remove wall, replace w/kitchen island, combing
2/units into 1 (1/kitchen allowed).
1507 Maple St; Remodel condo, remove wall, replace w/kitchen island, combing
2/units into 1 (1/kitchen allowed).

Permit Description:Work Class:Proposed Use:Permit Number:13PC1632Status:APPLIEDValuation:\$0.00Contractor Company:Contractor Name:DAVIS HOUSTON,WHITNEY L

Date:	8/1/2013
Permit Type:	Commercial
Description:	Pull newswires in block conduit, new200 amp subpanel(3), rewire garage , new underground service , pull box, safety box. Electrica Pull newswires in block conduit, new200 amp subpanel(3), rewire garage , new underground service , pull box, safety box. Electrical shed under 6'.

Permit Description: Electrical Work Class: Proposed Use: Permit Number: 13STP1399 Status: EXPIRED Valuation: \$17,980.00 Contractor Company: Contractor Name:

Date:	6/3/2004
Permit Type:	
Description:	Per Code Compliance Order 02COM1598 - Remove 195 square feet nonconforming storage shed
Permit Description:	
Work Class:	
Proposed Use:	

Permit Number: C11906 Status: EXPIRED Valuation: \$2,000.00 Contractor Company: Contractor Name:

1514 MAPLE ST

Contractor Company:

Contractor Name: SAFE GAS SERVICES INCORPORATED

Date: Permit Type: Description:	6/7/2016 Residential SeismicRetrofit 1514 Maple St Voluntary seismic upgrade per LA Clty standard plan
Permit Description: Work Class: Proposed Use: Permit Number: Status: Valuation: Contractor Company Contractor Name:	Seismic Retrofit SMMC 8.68~-STRUCTURE 16BLD-2042 Issued \$2,500.00
Date: Permit Type: Description:	9/26/2011 BUILDING repair/replace 1" existing gas line from gas meter to front of house.
Permit Description: Work Class: Proposed Use: Permit Number: Status: Valuation:	Plumbing 11STP1902 FINAL \$1,500.00

Date:	6/14/2010
Permit Type:	
Description:	Install french door, pass through door from garage to storage, electrical sub-panel in garage, update electrical in garage and storage per 10COM0484 - Patrick Martin

Permit Description:	
Work Class:	
Proposed Use:	Add or alter residential garages & carports
Permit Number:	10CBP0596
Status:	FINAL
Valuation:	\$3,500.00
Contractor Company:	
Contractor Name:	FRALEIGH,PATRIC

Contractor Company: Contractor Name:

Date:	10/23/2009
Permit Type:	
Description:	Replace sewer line from house to property line. and extend line to back of party.
Permit Description:	
Work Class:	
Proposed Use:	Add or alter dwellings, apartments, condominiums, remodels with or without additional
Permit Number:	09STP1798
Status:	FINAL
Valuation:	\$4,500.00
Contractor Company	r.
Contractor Name:	FRALEIGH,PATRIC K K

Date:	12/2/2004
Permit Type:	
Description:	Install new electrical meter main (100 amp) and re-feed existing sub-panel.
Permit Description:	
Work Class:	
Proposed Use:	
Permit Number:	04STP1382
Status:	FINAL
Valuation:	\$1,000.00

Date:	1/28/2004
Permit Type:	
Description:	Temporary power pole.

Permit Description: Work Class: Proposed Use: Permit Number: 04STP0117 Status: 04STP0117 Valuation: \$260.00 Contractor Company: Contractor Name:

Contractor Company: Contractor Name:

Date: Permit Type:	8/19/2003	
Description:	Build two unit apartment building over parking. Revision to 2nd floor, expand bedroom, add laundry room, change windows, some structural framing.	
Permit Description: Work Class: Proposed Use:	011100	
Permit Number:	C11123	
Status:	EXPIRED	
Valuation:	\$200,000.00	

1516 MAPLE ST

Date: 12/16/2011 Permit Type: BUILDING Description: KITCHEN REMODEL REMOVE AND REPLACE COUNTERS AND CABINETS APPLIANCE AND FIXTURES IN SAME LOCATION. UPGRADE ELECTRICAL TO CURRENT BUILDING CODE

Permit Description: Work Class: Proposed Use: Permit Number: 11CBP1452 Status: VOID Valuation: \$0.00 Contractor Company: Contractor Name: STUDER KEVIN

 Date:
 12/16/2011

 Permit Type:
 BUILDING

 Description:
 KITCHEN REMODEL REMOVE AND REPLACE COUNTERS AND CABINETS APPLIANCE AND FIXTURES IN SAME LOCATION. UPGRADE ELECTRICAL TO CURRENT BUILDING CODE

Permit Description:	
Work Class:	
Proposed Use:	
Permit Number:	11CBP1453
Status:	FINAL
Valuation:	\$9,901.00
Contractor Company:	
Contractor Name:	STUDER KEVIN

Date: Permit Type: Description:	1/14/2010 remodel kitchen, 8 light fixtures, new cabinets, open ceiling per 10COM0052 - Edwin Hacopian Revision:add new exterior window, add skylight, vault existing, kitchen ceilings.
Permit Description: Work Class: Proposed Use: Permit Number: Status: Valuation: Contractor Company: Contractor Name:	Add or alter dwellings, apartments, condominiums, remodels with or without additional 10CBP0033 FINAL \$22,300.00 HORGAN WILLIAM D
Date: Permit Type: Description:	7/24/2009 replace old hot water heater with tankless water heater per 09COM1084 - Rochelle Brooks
Permit Description: Work Class:	

 Proposed Use:
 Add or alter dwellings, apartments, condominiums, remodels with or without additional

 Permit Number:
 09STP1220

 Status:
 FINAL

 Valuation:
 \$2,800.00

 Contractor Company:
 HORGAN BILL

Date:	6/24/1996
Permit Type:	
Description:	3 HOUSES

Permit Description: Work Class: Proposed Use: Permit Number: 96SB-039 Status: 9AID Valuation: \$0.00 Contractor Company: Contractor Name:

OCEAN PARK BLVD

1515 OCEAN PARK BLVD

Date:	5/2/2017
Permit Type:	Seismic Retrofit Program
Description:	Concrete Tilt-Up - 1 1515 OCEAN PARK BLVD

Permit Description: Work Class: Proposed Use: Permit Number: 17PSVB-0708 Status: Valuation: \$0.00 Contractor Company: Contractor Name:

Date:	4/25/2013
Permit Type:	Building - After Hours
Description:	Crane to remove and replace verizon equipment.
	Crane to remove and replace verizon equipment.

Permit Description:Work Class:Proposed Use:Permit Number:13AF-021Status:ExpiredValuation:\$0.00Contractor Company:Contractor Name:MR CRANE SERVICES

Date:6/5/2002Permit Type:Relocateing wall switches for existing lighting fi

Permit Description: Work Class: Proposed Use: Permit Number: E27583 Status: FINAL Valuation: \$600.00 Contractor Company: Contractor Name:

Date:	5/2/2002
Permit Type:	
Description:	install underground fuel storage tank

Permit Description: Work Class: Proposed Use: Permit Number: C09905 Status: EXPIRED Valuation: \$105,000.00 Contractor Company: Contractor Name:

Date:	1/14/2002
Permit Type:	
Description:	Extend duct, new fire smoke damper

Permit Description: Work Class: Proposed Use: Permit Number: M12540 Status: FINAL Valuation: \$3,500.00 Contractor Company: Contractor Name:

Date:12/20/2001Permit Type:enclose batteries w/drywall;structural support

Permit Description: Work Class: Proposed Use: Permit Number: B67834 Status: EXPIRED Valuation: \$15,000.00 Contractor Company: Contractor Name:

Date: 2/27/2001
Permit Type:
Description: POWER PANEL ADDITIONS/4 400 AMP SERVICES
Permit Description:
Work Class:

Work Class: Proposed Use: Permit Number: E27128 Status: FINAL Valuation: \$0.00 Contractor Company: Contractor Name:

Description:	INSTALL OF 3 LIGHT FIXTURES, SWITCHES, OUTLETS
Permit Description: Work Class: Proposed Use: Permit Number: Status: Valuation: Contractor Company: Contractor Name:	E27108 FINAL \$0.00
Date: Permit Type: Description:	1/3/2001 REPLACE 750KW GENERATOR SET W/1000KW
Permit Description: Work Class: Proposed Use: Permit Number: Status: Valuation: Contractor Company: Contractor Name:	C08830 FINAL \$85,000.00

1/24/2001

Date: 11/1/2000 Permit Type: Description: INSTALL 10 LIGHTS/FIXTURES/OUTLETS Permit Description: Work Class:

Proposed Use: Permit Number: E27022 Status: FINAL Valuation: \$0.00 Contractor Company: Contractor Name:

Date:

Permit Type:

Date: Permit Type:	9/27/2000
Description:	2ND FL DUCT WORK ONLY 7 INLETS/OUTLETS/ 1 EXHAUST FAN
Permit Description: Work Class: Proposed Use: Permit Number: Status: Valuation: Contractor Company: Contractor Name:	M12231 EXPIRED \$0.00
Date: Permit Type:	9/20/2000
Description:	500 KW (TEMPORARY) TEMP POWER GENERATOR (30' TRAILER)
Permit Description: Work Class: Proposed Use: Permit Number: Status: Valuation: Contractor Company: Contractor Name:	E26976 EXPIRED \$0.00
Date: Permit Type: Description:	5/24/2000 INSTALL LIGHTS, PLUGS & SWITCHES FOR MGC
Permit Description: Work Class: Proposed Use: Permit Number: Status: Valuation:	E26838 FINAL \$0.00

Contractor Company: Contractor Name:

Date:	1/4/2000
Permit Type:	
Description:	1ST FLOOR; INSTALL SURFACE MTD. LIGHTS, PLUGS, AND SWITCHES

Permit Description: Work Class: Proposed Use: Permit Number: E26647 Status: FINAL \$0.00 Valuation: Contractor Company: Contractor Name:

Date: 10/27/1999 Permit Type: Description: **1ST FLOOR 3 OUTLETS/FIXTURES**

Permit Description: Work Class: Proposed Use: Permit Number: E26552 Status: FINAL \$0.00 Valuation: Contractor Company: Contractor Name:

Date:

6/11/1999 Permit Type: ADD EXTERIOR DOOR AND CONCRETE LANDING Description:

Permit Description: Work Class: Proposed Use: Permit Number: B66194 Status: FINAL Valuation: \$10,000.00 Contractor Company: Contractor Name:

Date:	6/8/1999
Permit Type:	
Description:	ENCLOSE HVAC EQUIP

Permit Description: Work Class: Proposed Use: Permit Number: B66183 Status: EXPIRED Valuation: \$5,800.00 Contractor Company: Contractor Name:

Date:	6/8/1999
Permit Type:	
Description:	COOLING TOWERS 20 OUTLETS/FIXTURES;24 MOTORS/APPL/EQUIP
Permit Description:	

Vermit Description: Work Class: Proposed Use: Permit Number: E26290 Status: EXPIRED Valuation: \$0.00 Contractor Company: Contractor Name:

Date: 2/16/1999
Permit Type:
Description: #420 4 A/C UNITS;2 EXHAUST FANS;100 INLETS & OUTLETS
Permit Description:
Work Class:
Proposed Use:
Permit Number: M11706

Status: FINAL Valuation: \$0.00 Contractor Company: Contractor Name:

Date:	9/25/1990
Permit Type:	
Description:	REPLACE A/C

Permit Description: Work Class: Proposed Use: Permit Number: B61733 Status: B61733 Status: EXPIRED Valuation: \$30,000.00 Contractor Company: Contractor Name:

1600 OCEAN PARK BLVD

Date: Permit Type:	5/7/2008
Description:	Repair building damage by vehicle. Compliance Order 08COM0462.
Permit Description:	
Work Class:	
Proposed Use:	Add or alter all other buildings & structures except residential garages & carports, TI's,
Permit Number:	08CBP0367
Status:	FINAL
Valuation:	\$7,500.00
Contractor Company	
Contractor Name:	J B M CONSTRUCTIO

 Date:
 4/25/2002

 Permit Type:
 Permit Type:

 Description:
 Repair work to damaged wall replace studs plates &

Permit Description:	
Work Class:	
Proposed Use:	
Permit Number:	B68019
Status:	FINAL
Valuation:	\$3,200.00
Contractor Company:	
Contractor Name:	

2/22/1996

Date: Permit Type: Description: 1600 OCEAN PARK BLVD REPAIR DAMAGE FROM CAR ACCIDENT

Permit Description: Work Class: Proposed Use: Permit Number: B63781 Status: EXPIRED \$2,300.00 Valuation: Contractor Company: Contractor Name:

1612 OCEAN PARK BLVD

Date:	11/27/2001
Permit Type:	
Description:	Install new gas lines;space heater
Permit Description:	
Work Class:	
Proposed Use:	
Permit Number:	P22718

Status: FINAL \$2,800.00 Valuation: Contractor Company: Contractor Name:

1616 OCEAN PARK BLVD

Date:	5/28/1998
Permit Type:	
Description:	1616 OCEAN PARK BLVD REPLACE WATER MAIN

Permit Description: Work Class: Proposed Use: Permit Number: P20956 Status: P1NAL Valuation: \$0.00 Contractor Company: Contractor Name:

1618 OCEAN PARK BLVD

Date:	11/14/2008
Permit Type:	
Description:	Tenant improvement

Date:	10/29/2008
Permit Type:	
Description:	Moving outlets and adding circuits

Permit Description:Work Class:Proposed Use:Add or alter dwellings, apartments, condominiums, remodels with or without additionalPermit Number:08STP1792Status:EXPIREDValuation:\$1,000.00Contractor Company:MCCARTHY DAVID

1620 OCEAN PARK BLVD

Date: Permit Type:	2/11/2009
Description:	Unit 1620: Replace header and permit opening created by tenants as per 08COM1813 (1618 Ocean Park Blvd)-Code Compliance Officer Pat Martin.
Permit Description: Work Class:	
Proposed Use:	Add or alter all other buildings & structures except residential garages & carports, TI's,
Permit Number:	09CBP0153
Status:	FINAL
Valuation:	\$2,000.00
Contractor Company	:
Contractor Name:	MORRIS AND MIL

1622 OCEAN PARK BLVD

Date:	8/21/1991
Permit Type:	
Description:	AIR HANDLING COMPONENTS 5 REGISTERS

Permit Description: Work Class: Proposed Use: Permit Number: M08578 Status: FINAL Valuation: \$0.00 Contractor Company: Contractor Name:

Date: Permit Type:	8/16/1991
Description:	40 ELECTRICAL OUTLETS 1 400 A SERV/4 PANELS/3 APPLIANCES
Permit Description:	
Work Class:	
Proposed Use:	
Permit Number:	E20286
Status:	FINAL

Status: FINAL Valuation: \$0.00 Contractor Company: Contractor Name:

Date: 8/6/1991 Permit Type: Description: REMODEL COMM RESTAURANT

Permit Description:	
Work Class:	
Proposed Use:	
Permit Number:	B62288
Status:	FINAL
Valuation:	\$50,000.00
Contractor Company:	
Contractor Name:	

PEARL ST

1501 PEARL ST

Date:	4/21/2014
Permit Type:	Commercial
Description:	Install 12 earthquake gas shut-off valves Install 12 earthquake gas shut-off valves

Permit Description:	Plumbing
Work Class:	
Proposed Use:	
Permit Number:	14STP0746
Status:	FINAL
Valuation:	\$3,600.00
Contractor Company:	
Contractor Name:	R & D PLUMBING & ROOTER INC

Date:	3/10/2014
Permit Type:	Commercial
Description:	All units - replace 65 windows and 6 sliding glass doors All units - replace 65 windows and 6 sliding glass doors

14STP0411
FINAL
\$20,000.00
WINDOWS N THINGS

Date: Permit Type: Description: Permit Description: Work Class: Proposed Use: Permit Number: Status: Valuation: Contractor Company: Contractor Name:	7/20/2010 Repair (5) damaged floor joists in units #2 and #3. Add or alter dwellings, apartments, condominiums, remodels with or without additional 10STP1124 FINAL \$750.00 MALLERY LARRY
Date: Permit Type: Description: Permit Description: Work Class: Proposed Use: Permit Number: Status: Valuation: Contractor Company: Contractor Name:	6/17/2010 Re pipe hot and cold water pipes. 11 units Seismic shutoff required. Add or alter dwellings, apartments, condominiums, remodels with or without additional 10STP0885 EXPIRED \$26,000.00 NEW PIPE PLUMBING & ROOTER
Date: Permit Type: Description: Permit Description: Work Class: Proposed Use: Permit Number: Status: Valuation: Contractor Company: Contractor Name:	1/24/2008 Front unit: Tear off and install 4 ply built up rock roof. Add or alter dwellings, apartments, condominiums, remodels with or without additional 08STP0097 COMPLET \$15,000.00 MIDWEST ROOFIN

1504 PEARL ST

Date:	2/28/2001
Permit Type:	
Description:	REPLACE 2 INTERIOR WALLS WITH BEAMS

Permit Description:	
Work Class:	
Proposed Use:	
Permit Number:	C08954
Status:	FINAL
Valuation:	\$2,000.00
Contractor Company:	
Contractor Name:	

1509 PEARL ST

Date:	12/26/2012
Permit Type:	Commercial
Description:	1509 Pearl St - Revision to 12CBP1043 -Removing door side lites in master bedroom.
	1509 Pearl St - Revision to 12CBP1043 -Removing door side lites in master bedroom.

Permit Description:	
Work Class:	
Proposed Use:	
Permit Number:	12PC1590
Status:	EXPIRED
Valuation:	\$0.00
Contractor Company:	
Contractor Name:	GARO NAZARIAN

Date:11/13/2012Permit Type:BUILDINGDescription:Interior remodel of existing single family residence to create a new walk in closet
and upgrade the existing bathroom, eliminate the tandom bedroom situation
creating a new corridor; legalize tandem garage and add HVAC split unit to main
dwelling 1509 Pearl St - Revision to 12/26/12 -Removing door side lites in master
bedroom.

Permit Description: Work Class: Proposed Use: Permit Number: 12CBP1043 Status: FINAL Valuation: \$95,629.10 Contractor Company: Contractor Name: GARO NAZARIAN

Date:	5/14/2012
Permit Type:	BUILDING
Description:	change old electrical panel from 100 amps to a 200 amp panel

Permit Description:	Electrical
Work Class:	
Proposed Use:	
Permit Number:	12STP0854
Status:	FINAL
Valuation:	\$2,000.00
Contractor Company:	
Contractor Name:	DEIRMENJIAN RAFFE

Date:	4/23/2012
Permit Type:	BUILDING
Description:	1509 Pearl St - Interior remodel of existing single family residence to create a new walk in closet and upgrade the existing bathroom, eliminate the tandom bedroom situation creating a new corridor; legalize tandem garage

Permit Description:Medium ProjectWork Class:Proposed Use:12PC0513Permit Number:12PC0513Status:EXPIREDValuation:\$66,267.50Contractor Company:Contractor Name:Contractor Name:GARO NAZARIAN

Date:	11/7/2011
Permit Type:	BUILDING
Description:	owner

Electrical
11STP2214
VOID
\$0.00
DEIRMENJIAN RAFFE

Date:10/25/2011Permit Type:BUILDINGDescription:report for escrow on what is permited and what is not

Permit Description:	Residential
Work Class:	
Proposed Use:	
Permit Number:	11RB0579
Status:	VOID
Valuation:	\$0.00
Contractor Company:	
Contractor Name:	DEIRMENJIAN RAFFE

Date:	10/25/2011
Permit Type:	BUILDING
Description:	report for escrow

Permit Description:	Residential
Work Class:	
Proposed Use:	
Permit Number:	11RB0580
Status:	ISSUED
Valuation:	\$0.00
Contractor Company:	
Contractor Name:	DEIRMENJIAN RAFFE

\$10,000.00

Valuation:

Contractor Company: Contractor Name:

Date:3/2/2007Permit Type:legalize unpermitted construction per Code Compliance Order 05COM1135;remove
the existing garage and un-permitted addition and build new garage and
family/study/bedroom/laudry/bathroom; legalize porte-cocherePermit Description:Work Class:Proposed Use:Permit Number:07CBP0189Status:EXPIRED

4974644-8

1512 PEARL ST

Date:	8/8/1991
Permit Type:	
Description:	ELECT FIXTURES 25 OUTLETS/1 SUB PANEL/1(UP TO 2)HP

Permit Description: Work Class: Proposed Use: Permit Number: E20263 Status: EXPIRED Valuation: \$0.00 Contractor Company: Contractor Name:

Date: 7/17/1991 Permit Type: В Description: Permit Description: Building Work Class: Proposed Use: Permit Number: B62248 Status: FINAL \$7,000.00 Valuation: Contractor Company: Contractor Name:

1515 PEARL ST

Date:	12/12/2011
Permit Type:	BUILDING
Description:	1515 Pearl St OTC_Revision 11CBP1400, modify roof framing of additiion. Remove celing joist and intall rigebeam in place of ridge board .

Permit Description:Over-the-CounterWork Class:Proposed Use:11PC1235Permit Number:11PC1235Status:COMPLETEValuation:\$0.00Contractor Company:TENENBAUM CONSTRUCTION

Date:	11/28/2011
Permit Type:	BUILDING
Description:	(324Sf) Addition to existing garage (to be used as storage area)

Permit Description:Work Class:Proposed Use:Permit Number:11CBP1400Status:FINALValuation:\$15,000.00Contractor Company:ENENBAUM CONSTRUCTION

Date:	11/28/2011
Permit Type:	BUILDING
Description:	OTC 1515 Pearl St (324Sf) Addition to existing garage (to be used as storage area)

Permit Description:Over-the-CounterWork Class:Proposed Use:11PC1167Permit Number:11PC1167Status:COMPLETEValuation:\$0.00Contractor Company:IRA AARON TENENBAUM

Date:3/26/2010Permit Type:gas earthquake shut off valve

Permit Description:Work Class:Proposed Use:Add or alter dwellings, apartments, condominiums, remodels with or without additionalPermit Number:10STP0394Status:FINALValuation:\$400.00Contractor Company:EITING TAMARA

Date:	3/11/2010
Permit Type:	
Description:	Installation of roof mounted photovoltaic system occupying 281 sf.
Permit Description:	
Work Class:	
Proposed Use:	Add or alter dwellings, apartments, condominiums, remodels with or without additional
Permit Number:	10STP0314
Status:	FINAL
Valuation:	\$15,000.00
Contractor Company	:
Contractor Name:	HELIOPOWER INC

Date:	3/30/2004
Permit Type:	
Description:	temporary power pole

Permit Description: Work Class: Proposed Use: Permit Number: 04STP0357 Status: 04STP0357 Status: FINAL Valuation: \$400.00 Contractor Company: Contractor Name:

Date: 2/17/2004 Permit Type: single family house addition of 368 square feet and remodel existing portion includes all electrical, mechanical and plumbing

Permit Description: Work Class: Proposed Use: Permit Number: C11602 Status: FINAL Valuation: \$120,000.00 Contractor Company: Contractor Name:

Date:	10/16/1997
Permit Type:	
Description:	1515 PEARL ST ADD FACTORY BLT FIREPLACE

Permit Description: Work Class: Proposed Use: Permit Number: C06199 Status: FINAL Valuation: \$2,750.00 Contractor Company: Contractor Name:

1520 PEARL ST

Date:	7/17/1997
Permit Type:	
Description:	1520 PEARL ST; BAPTIST CHURCH REP. MAIN WATER LINE FROM METER TO BLDG

Permit Description: Work Class: Proposed Use: Permit Number: P20381 Status: P20381 Status: FINAL Valuation: \$0.00 Contractor Company: Contractor Name:

Date: Permit Type:	8/10/1995	
Description:	1520 PEARL ST RE-OPEN TWO EXISTING WINDOWS	
Permit Description: Work Class [.]		

WOIN OIU33.	
Proposed Use:	
Permit Number:	C05041
Status:	FINAL
Valuation:	\$200.00
Contractor Company:	
Contractor Name:	

1525 PEARL ST

Date:	11/4/2014
Permit Type:	Commercial
Description:	1525 Pearl St- OTC- revision to 14CBP0382- clarification of outdoor shower. 1525 Pearl St- OTC- revision to 14CBP0382- clarification of outdoor shower.

Permit Description:	
Work Class:	
Proposed Use:	
Permit Number:	14PC1778
Status:	Expired
Valuation:	\$0.00
Contractor Company:	
Contractor Name:	UNIVERSAL CROSS CONSTRUCTION

Date:7/29/2014Permit Type:CommercialDescription:1525 Pearl St- Revision to 14CBP0382- new electrical meter added to work
description minor layout changes, room name, outdoor show
1525 Pearl St- Revision to 14CBP0382- new electrical meter added to work
description minor layout changes, room name, outdoor shower.

Permit Description:	
Work Class:	
Proposed Use:	
Permit Number:	14PC1238
Status:	Expired
Valuation:	\$0.00
Contractor Company:	
Contractor Name:	GREGORY GINTER

Date: Permit Type: Description:	5/6/2014 Commercial New 2nd story dwelling unit #B (668 s.f.) with cistern - one story addition to existing dwelling unit #A (N) 209s.f. and remodel e New 2nd story dwelling unit #B (668 s.f.) with cistern - one story addition to existing dwelling unit #A (N) 209s.f. and remodel existing (325SF), add 149 sf to existing garage. 7/29/14- Revision -new electrical meter added to work description minor layout changes, room name, outdoor shower.
Permit Description: Work Class: Proposed Use: Permit Number: Status: Valuation:	Building Combo 14CBP0382 FINAL \$128.975.70
Contractor Company Contractor Name:	

Date:	12/16/2013
Permit Type:	Commercial
Description:	1525 Pearl St New 2nd story dwelling unit (668 s.f.) with cistern - one story addition to existing dwelling unit (N) 351s.f.+(E) 1525 Pearl St New 2nd story dwelling unit (668 s.f.) with cistern - one story addition to existing dwelling unit (N) 351s.f.+(E) 1080s.f. and one story addition to existing garage.

Permit Description:	Combo Trades
Work Class:	
Proposed Use:	
Permit Number:	13PC1821
Status:	Expired
Valuation:	\$104,600.70
Contractor Company:	
Contractor Name:	GREGORY H GINTER

Date:7/19/2013Permit Type:Residential Building ReportDescription:NONE RES REPORT
NONE RES REPORT

Permit Description: Work Class: Proposed Use: Permit Number: 13RB0514 Status: Expired Valuation: \$0.00 Contractor Company: Contractor Name: BROWNE PHOEBE

 Date:
 11/9/2010

 Permit Type:
 INSTALL SEISMIC GAS SHUT-OFF VALVE

Permit Description:Work Class:Proposed Use:Add or alter dwellings, apartments, condominiums, remodels with or without additionalPermit Number:10STP1912Status:FINALValuation:\$480.00Contractor Company:FORAT YAIR

Date:	5/23/2006
Permit Type:	
Description:	Tear off existing roof, install plywood and 30 year asphalt shingles.

Permit Description: Work Class: Proposed Use: Permit Number: 06STP0572 Status: FINAL Valuation: \$7,000.00 Contractor Company: Contractor Name:

Date:6/30/1998Permit Type:1525 PEARL ST SERVICE CHANGE

Permit Description: Work Class: Proposed Use: Permit Number: E25548 Status: FINAL Valuation: \$0.00 Contractor Company: Contractor Name:

Date:6/16/1997Permit Type:Description:1525 PEARL ST INSTALL 3 SMOKE ALARMS

Permit Description: Work Class: Proposed Use: Permit Number: E24733 Status: FINAL Valuation: \$0.00 Contractor Company: Contractor Name:

PINE ST

1703 PINE ST

Date:2/28/2006Permit Type:install landscape sprinkler system for rear lawn

Permit Description: Work Class: Proposed Use: Permit Number: 06STP0217 Status: 06STP0217 Status: FINAL Valuation: \$4,790.00 Contractor Company: Contractor Name:

1709 PINE ST

Date: Permit Type: Description:	6/1/2016 Residential Revision 2 15BLD-3043 1709 Pine St - Garage 1/2 bath and outdoor shower not built
Permit Description: Work Class: Proposed Use:	Building Combo
Permit Number:	16BLD-1968
Status:	In Review
Valuation:	\$0.00
Contractor Company	
Contractor Name:	

Date:	1/28/2016
Permit Type:	Residential
Description:	1709 Pine Street 1709 Pine Street - Install power pole. (15BLD-3043)

Permit Description: Electrical-STRUCTURE Work Class: Proposed Use: Permit Number: 16BLD-0266 Status: C of O Valuation: \$480.00 Contractor Company: Contractor Name:

Date:	8/4/2015
Permit Type:	Residential
Description:	Neil Morley and Rachel Bennahum 1709 Pine St- New master bedroom and bath and expand kitchen and new garage 1/2 bath.

Permit Description:Building ComboWork Class:Proposed Use:Permit Number:15BLD-3043Status:In ReviewValuation:\$87,194.88Contractor Company:Contractor Name:

10/28/2004

Date: Permit Type: install new FAU in attic - five supply register, one return grill, gas and 110v to attic, Description: vent

Permit Description: Work Class: Proposed Use: Permit Number: 04STP1237 Status: FINAL Valuation: \$4,000.00 Contractor Company: Contractor Name:

Date: 11/18/2002 Permit Type: Description: new main water supply line to the existing sfd

Permit Description: Work Class: Proposed Use: Permit Number: P23153 Status: FINAL Valuation: \$100.00 Contractor Company: Contractor Name:

1710 PINE ST

Date: Permit Type: Description:	10/30/2014 Commercial Tear off existing roof. Plywood in re-roof with 40 year fiberglass shingle. Re-roof flat area with class A built up hor mop sys Tear off existing roof. Plywood in re-roof with 40 year fiberglass shingle. Re-roof flat area with class A built up hor mop system min class B less than 5lb per sq foot.
Permit Description: Work Class: Proposed Use:	Roofing
Permit Number:	14STP2115
Status:	FINAL
Valuation: Contractor Company	\$17,000.00 :
Contractor Name:	CASSADY ROOFING INC

Date:	1/19/2005
Permit Type:	
Description:	Remodel kitchen - replace cabinets, electrical, plumbing, fixtures, appliances and drywall. Replace sewer line (same location).

Permit Description: Work Class: Proposed Use: Permit Number: C12639 Status: FINAL Valuation: \$21,000.00 Contractor Company: Contractor Name:

Date:	8/10/2004
Permit Type:	
Description:	Service panel upgrade.

Permit Description: Work Class: Proposed Use: Permit Number: 04STP0854 Status: 04STP0854 Status: FINAL Valuation: \$2,000.00 Contractor Company: Contractor Name:

Date:10/22/2002Permit Type:Replacing gas main from to house.

3/1/1999

Permit Description: Work Class: Proposed Use: Permit Number: P23116 Status: FINAL Valuation: \$1,500.00 Contractor Company: Contractor Name:

Date: Permit Type: Description:

VOLUNTARY FOUNDATION RETROFIT; INSTALL ANCHORS

Permit Description: Work Class: Proposed Use: Permit Number: B65919 Status: FINAL Valuation: \$1,500.00 Contractor Company: Contractor Name:

Date:	7/16/1998
Permit Type:	
Description:	1710 PINE ST 115 FAU & 4 TON CONDENSOR

Permit Description: Work Class: Proposed Use: Permit Number: M11398 Status: FINAL Valuation: \$0.00 Contractor Company: Contractor Name:

1713 PINE ST

Date:	3/8/2004
Permit Type:	
Description:	Kitchen remodel - no structural work

Permit Description: Work Class: Proposed Use: Permit Number: C11659 Status: EXPIRED Valuation: \$18,000.00 Contractor Company: Contractor Name:

Date: 2/22/1995
Permit Type:
Description: 1713 PINE ST 200 AMP SERVICE,1 APPLIANCE/EQUIP

Permit Description: Work Class: Proposed Use: Permit Number: E23043 Status: E23043 Valuation: \$100 Contractor Company: Contractor Name:

1714 PINE ST

Date:	11/19/2003
Permit Type:	
Description:	provide 18 solar photovoltaic module over roof, connected by mounts and racks

Permit Description:	
Work Class:	
Proposed Use:	
Permit Number:	C11398
Status:	FINAL
Valuation:	\$12,500.00
Contractor Company:	
Contractor Name:	

Date:	8/26/2003
Permit Type:	
Description:	Addition of 473 sf to single family residence and reroof.

Permit Description: Work Class: Proposed Use: Permit Number: C11138 Status: C11138 Status: FINAL Valuation: \$60,000.00 Contractor Company: Contractor Name:

Date: 11/14/1995 Permit Type: 1714 PINE ST KITCHEN REMODEL

C05236
FINAL
\$9,200.00

Date:	1/3/1995
Permit Type:	
Description:	1714 PINE ST GAS PIPE, APPLIANCE, REGISTERS

Permit Description: Work Class: Proposed Use: Permit Number: M09996 Status: FINAL Valuation: \$0.00 Contractor Company: Contractor Name:

1719 PINE ST

Date: Permit Type:	7/17/2008
Description:	Temporary power pole
Permit Description:	
Work Class:	
Proposed Use:	Pools, spas, signs, temporary tents, stages, bleachers, structures other than buildings
Permit Number:	08STP1129
Status:	FINAL
Valuation:	\$100.00
Contractor Company	y:
Contractor Name:	PATRICK J CONSTR

Date:	7/1/2008
Permit Type:	
Description:	New single family dwelling (3532SF) and attached garage (474SF)
Permit Description:	

Single family dwelling, detached guest houses	
08CBP0343	
FINAL	
\$650,000.00	
Contractor Name:	

Date: Permit Type:	6/30/2008
Description:	Demolish Single family dwelling and two car detached garage.
Permit Description: Work Class:	
Proposed Use:	Demolish single family dwellings, dwellings with garages, guest houses
Permit Number:	08STP1044
Status:	FINAL
Valuation:	\$5,000.00
Contractor Company	
Contractor Name:	J. PATRICK

GLOSSARY

General Building Department concepts

- ICC: The International Code Council. The governing body for the building/development codes used by all jurisdictions who've adopted the ICC guidelines. MOST of the US has done this. Canada, Mexico, and other countries use ICC codes books and guides as well. There are a few states who have added guidelines to the ICC codes to better fit their needs. For example, California has added seismic retrofit requirements for most commercial structures.
- Building Department (Permitting Authority, Building Codes, Inspections Department, Building and Inspections): This is the department in a jurisdiction where an owner or contractor goes to obtain permits and inspections for building, tearing down, remodeling, adding to, re-roofing, moving or otherwise making changes to any structure, Residential or Commercial.
- Jurisdiction: This is the geographic area representing the properties over which a Permitting Authority has responsibility.
- GC: General Contractor. Usually the primary contractor hired for any Residential or Commercial construction work.
- Sub: Subordinate contracting companies or subcontractors. Usually a "trades" contractor working for the GC. These contractors generally have an area of expertise in which they are licensed like Plumbing, Electrical, Heating and Air systems, Gas Systems, Pools etc. (called "trades").
- Journeymen: Sub contractors who have their own personal licenses in one or more trades and work for different contracting companies, wherever they are needed or there is work.
- HVAC (Mechanical, Heating & Air companies): HVAC = Heating, Ventilation, and Air Conditioning.
- ELEC (Electrical, TempPole, TPole, TPower, Temporary Power, Panel, AMP Change, Power Release): Electrical permits can be pulled for many reasons. The most common reason is to increase the AMPs of power in an electrical power panel. This requires a permit in almost every jurisdiction. Other commons reason for Electrical permits is to insert a temporary power pole at a new construction site. Construction requires electricity, and in a new development, power has yet to be run to the lot. The temporary power pole is usually the very first permit pulled for new development. The power is released to the home owner when construction is complete and this sometimes takes the form of a Power Release permit or inspection.
- "Pull" a permit: To obtain and pay for a building permit.
- CBO: Chief Building Official
- Planning Department: The department in the development process where the building /structural plans are reviewed for their completeness and compliance with building codes
- Zoning Department: The department in the development process where the site plans are reviewed for their compliance with the regulations associated with the zoning district in which they are situated.
- Zoning District: A pre-determined geographic boundary within a jurisdiction where certain types of structures are permitted / prohibited. Examples are Residential structure, Commercial/Retail structures, Industrial/Manufacturing structures etc. Each zoning district has regulations associated with it like the sizes of the lots, the density of the structures on the lots, the number of parking spaces required for certain types of structures on the lots etc.
- PIN (TMS, GIS ID, Parcel#): Property Identification Number and Tax Map System number.
- State Card (Business license): A license card issued to a contractor to conduct business.
- Building Inspector (Inspector): The inspector is a building department employee that inspects building construction for compliance to codes.
- C.O.: Certificate of Occupancy. This is the end of the construction process and designates that the owners now have permission to occupy a structure after its building is complete. Sometimes also referred to as a Certificate of Compliance.

GLOSSARY

Permit Content Definitions

- Permit Number: The alphanumerical designation assigned to a permit for tracking within the building department system. Sometimes the permit number gives clues to its role, e.g. a "PL" prefix may designate a plumbing permit.
- Description: A field on the permit form that allows the building department to give a brief description of the work being done. More often than not, this is the most important field for EP's to find clues to the prior use(s) of the property.
- Permit Type: Generally a brief designation of the type of job being done. For example BLDG-RES, BLDG-COM, ELEC, MECH etc.

Sample Building Permit Data

Date: Nov 09, 2000 Permit Type: Bldg -New Permit Number: 10100000405 Status: Valuation: \$1,000,000.00 Contractor Company: OWNER-BUILDER Contractor Name:

Description: New one store retail (SAV-ON) with drive-thru pharmacy. Certificate of Occupancy.

JAMS 2425 16th Street Santa Monica, CA 90405

Inquiry Number: 4974644.4 June 22, 2017

EDR Historical Topo Map Report with QuadMatch™



6 Armstrong Road, 4th floor Shelton, CT 06484 Toll Free: 800.352.0050 www.edrnet.com

EDR Historical Topo Map Report		
Site Name:	Client Name:	
JAMS	Converse Consult Inland Empire	<i>A</i>
2425 16th Street	10391 Corporate Drive	
Santa Monica, CA 90405	Redlands, CA 92374	e

Contact: Sue Krobthong

EDR Inquiry # 4974644.4

EDR Topographic Map Library has been searched by EDR and maps covering the target property location as provided by Converse Consult Inland Empire were identified for the years listed below. EDR's Historical Topo Map Report is designed to assist professionals in evaluating potential liability on a target property resulting from past activities. EDRs Historical Topo Map Report includes a search of a collection of public and private color historical topographic maps, dating back to the late 1800s.

Search Results:		Coordinates:	
P.O.#	17-16-135-01	Latitude:	34.013346 34° 0' 48" North
Project:	JAMS	Longitude:	-118.469152 -118° 28' 9" West
-		UTM Zone:	Zone 11 North
		UTM X Meters:	364342.61
		UTM Y Meters:	3764608.79
		Elevation:	143.00' above sea level
Maps Provid	led:		
2012	1925		
1995	1921		
1994	1920		
1981	1902		
1972	1900		
1966	1898		
1950	1896		
1934	1894		

Disclaimer - Copyright and Trademark Notice

This Report contains certain information obtained from a variety of public and other sources reasonably available to Environmental Data Resources, Inc. It cannot be concluded from this Report that coverage information for the target and surrounding properties does not exist from other sources. NO WARRANTY EXPRESSED OR IMPLIED, IS MADE WHATSOEVER IN CONNECTION WITH THIS REPORT. ENVIRONMENTAL DATA RESOURCES, INC. SPECIFICALLY DISCLAIMS THE MAKING OF ANY SUCH WARRANTIES, INCLUDING WITHOUT LIMITATION, MERCHANTABILITY OR FITNESS FOR A PARTICULAR USE OR PURPOSE. ALL RISK IS ASSUMED BY THE USER. IN NO EVENT SHALL ENVIRONMENTAL DATA RESOURCES, INC. BE LIABLE TO ANYONE, WHETHER ARISING OUT OF ERRORS OR OMISSIONS, NEGLIGENCE, ACCIDENT OR ANY OTHER CAUSE, FOR ANY LOSS OF DAMAGE, INCLUDING, WITHOUT LIMITATION, SPECIAL, INCIDENTAL, CONSEQUENTIAL, OR EXEMPLARY DAMAGES. ANY LIABILITY ON THE PART OF ENVIRONMENTAL DATA RESOURCES, INC. IS STRICTLY LIMITED TO A REFUND OF THE AMOUNT PAID FOR THIS REPORT. Purchaser accepts this Report "AS IS". Any analyses, estimates, ratings, environmental risk levels or risk codes provided in this Report are provided for illustrative purposes only, and are not intended to provide, nor should they be interpreted as providing any facts regarding, or prediction or forecast of, any environmental risk for any property. Only a Phase I Environmental Site Assessment performed by an environmental professional can provide information regarding the environmental risk for any property. Additionally, the information provided in this Report is not to be construed as legal advice.

Copyright 2017 by Environmental Data Resources, Inc. All rights reserved. Reproduction in any media or format, in whole or in part, of any report or map of Environmental Data Resources, Inc., or its affiliates, is prohibited without prior written permission.

EDR and its logos (including Sanborn and Sanborn Map) are trademarks of Environmental Data Resources, Inc. or its affiliates. All other trademarks used herein are the property of their respective owners.

This EDR Topo Map Report is based upon the following USGS topographic map sheets.

2012 Source Sheets





Beverly Hills 2012 7.5-minute, 24000

2012 7.5-minute, 24000

1995 Source Sheets



Beverly Hills 1995 7.5-minute, 24000 Aerial Photo Revised 1978

1994 Source Sheets



Beverly Hills 1994 7.5-minute, 24000 Aerial Photo Revised 1978

1981 Source Sheets



Venice 1981 7.5-minute, 24000 Aerial Photo Revised 1978



Beverly Hills 1981 7.5-minute, 24000 Aerial Photo Revised 1978

This EDR Topo Map Report is based upon the following USGS topographic map sheets.

1972 Source Sheets



Venice 1972 7.5-minute, 24000 Aerial Photo Revised 1972

1966 Source Sheets



Beverly Hills 1966 7.5-minute, 24000 Aerial Photo Revised 1964

1950 Source Sheets



Beverly Hills 1950 7.5-minute, 24000 Aerial Photo Revised 1947

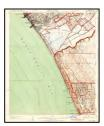


Venice 1950 7.5-minute, 24000 Aerial Photo Revised 1947

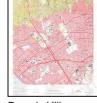
1934 Source Sheets



Sawtelle 1934 7.5-minute, 24000




Venice 1934 7.5-minute, 24000



Beverly Hills 1972 7.5-minute, 24000 Aerial Photo Revised 1972

This EDR Topo Map Report is based upon the following USGS topographic map sheets.

1925 Source Sheets



Sawtelle 1925 7.5-minute, 24000

1921 Source Sheets



Santa Monica 1921 15-minute, 62500

1920 Source Sheets



SANTA MONICA 1920 15-minute, 62500

1902 Source Sheets



Santa Monica 1902 15-minute, 62500

This EDR Topo Map Report is based upon the following USGS topographic map sheets.

1900 Source Sheets




Los Angeles 1900 15-minute, 62500

1898 Source Sheets



Santa Monica 1898 15-minute, 62500

1896 Source Sheets



Redondo 1896 15-minute, 62500

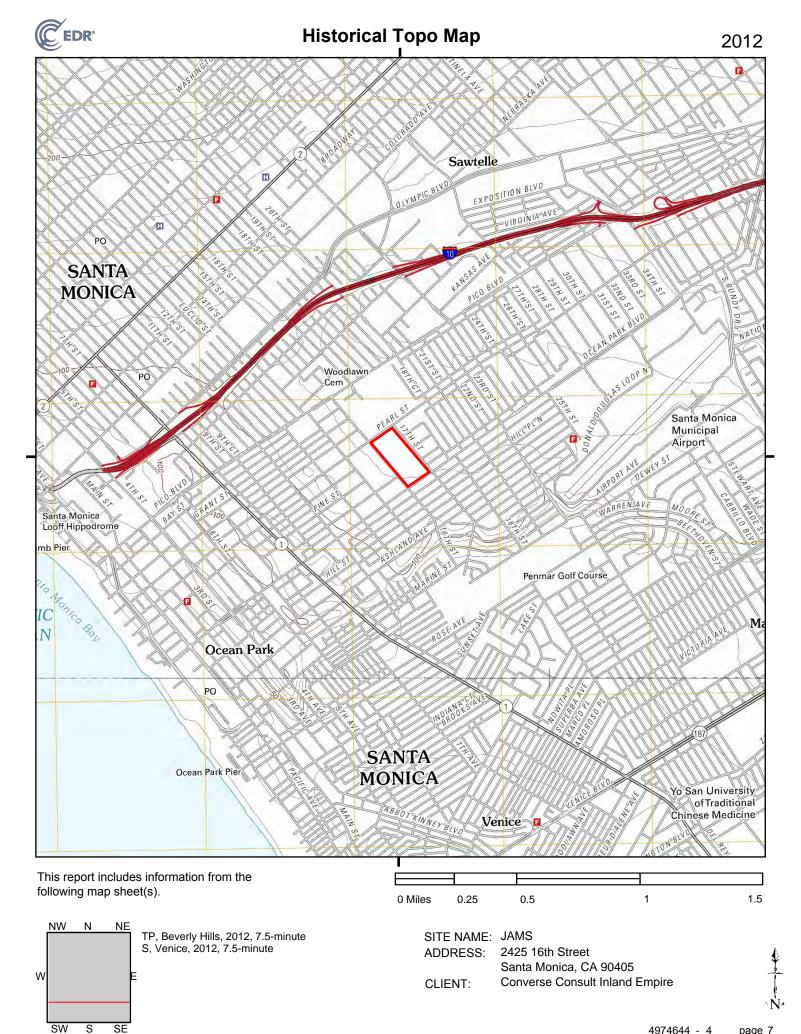


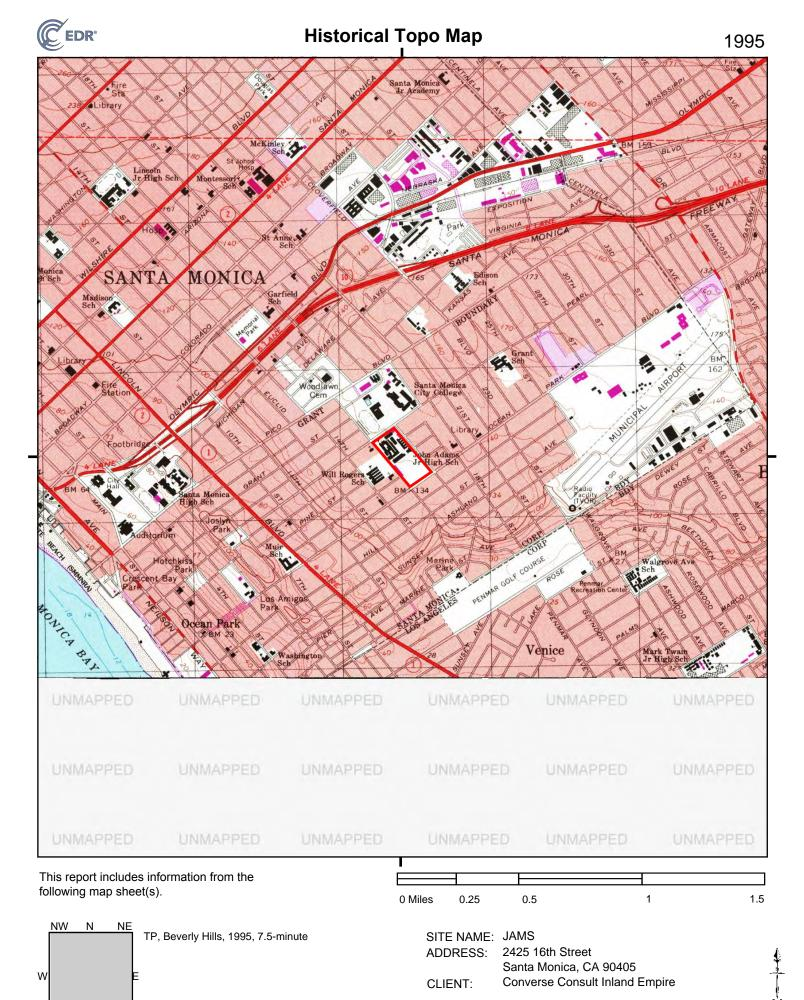
Santa Monica 1896 15-minute, 62500

1894 Source Sheets



Los Angeles 1894 15-minute, 62500



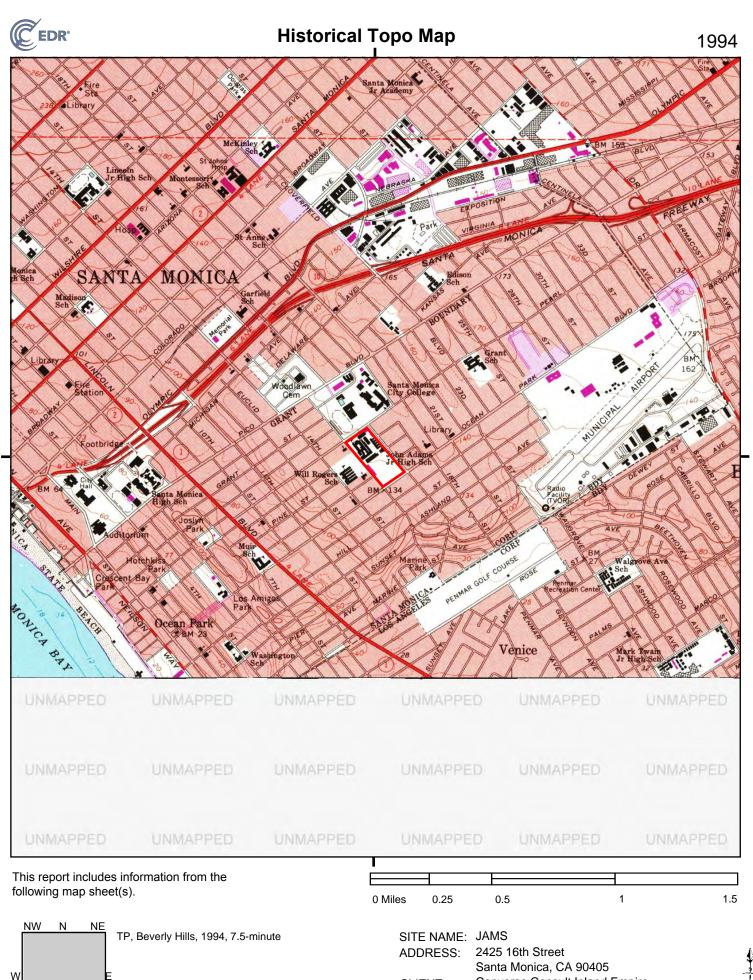


S

SE

4974644 - 4

page 8

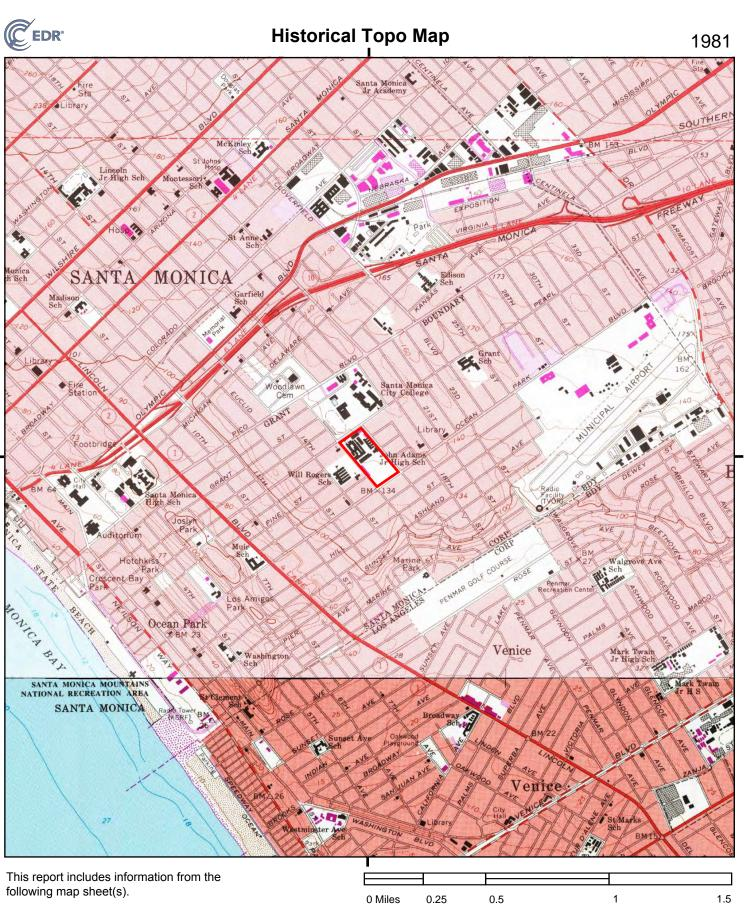


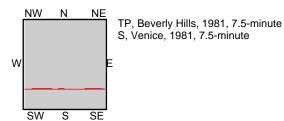
CLIENT:

E S SE

SW

Converse Consult Inland Empire





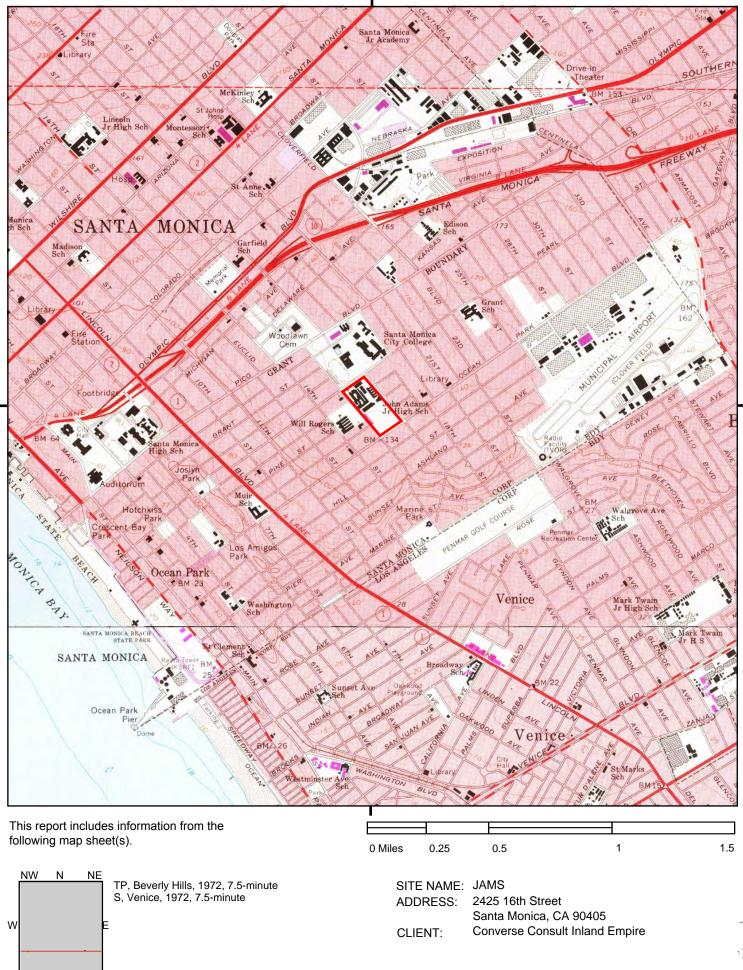
SITE NAME:	JAMS
ADDRESS:	2425 16th Street
	Santa Monica, CA 90405
CLIENT:	Converse Consult Inland Empire



S

SE

Historical Topo Map

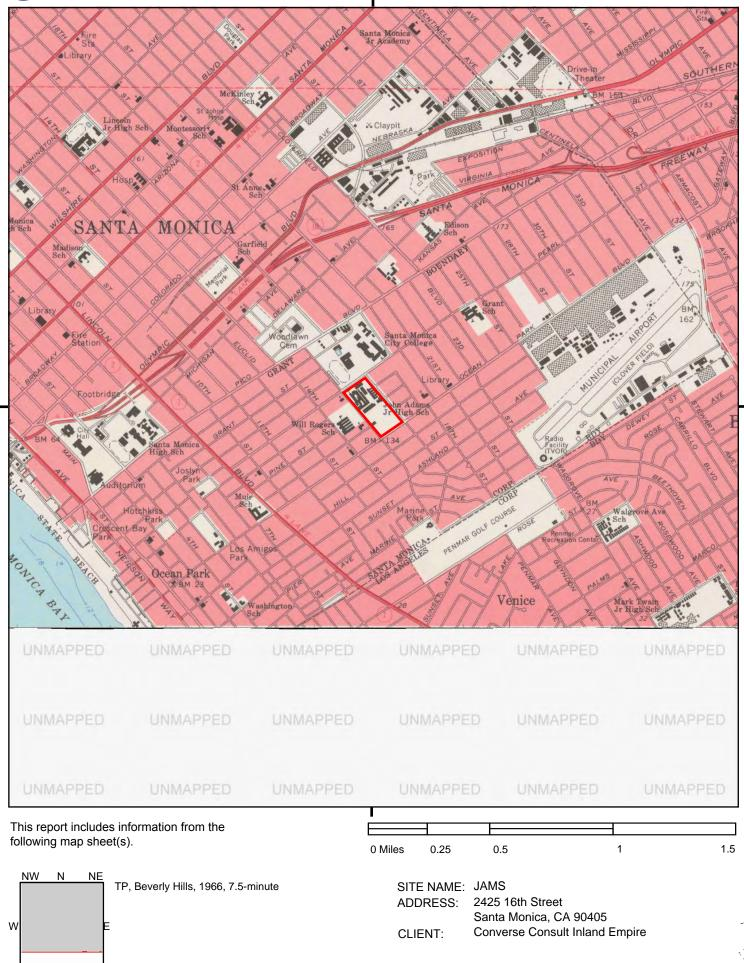


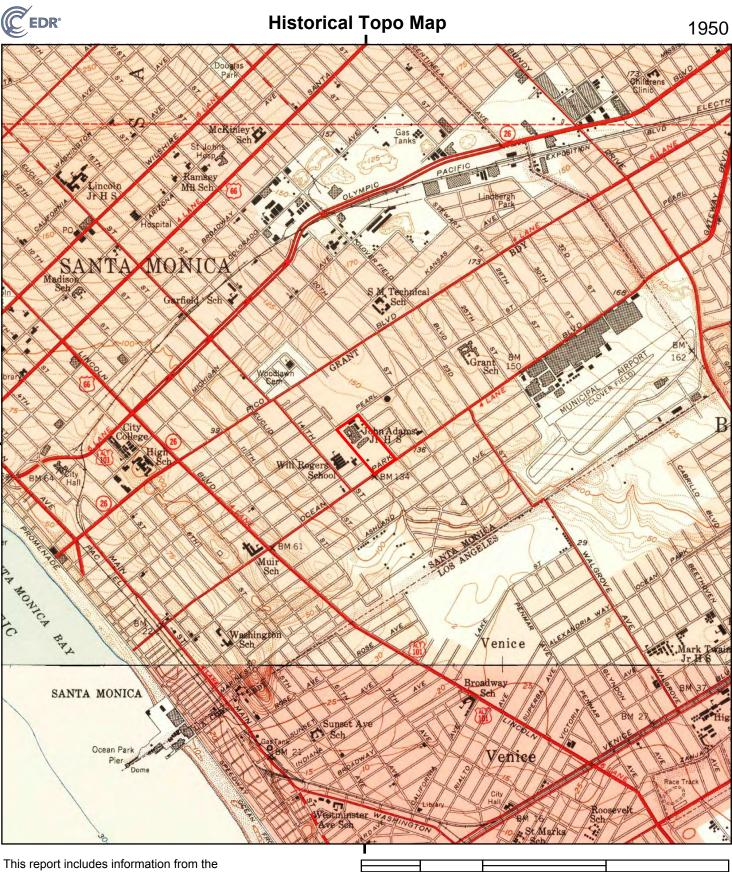


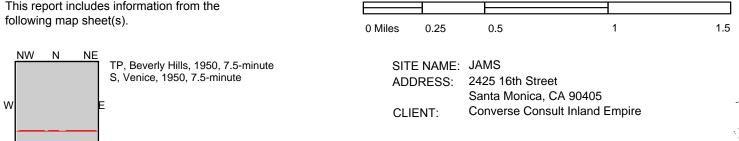
S

SE

Historical Topo Map

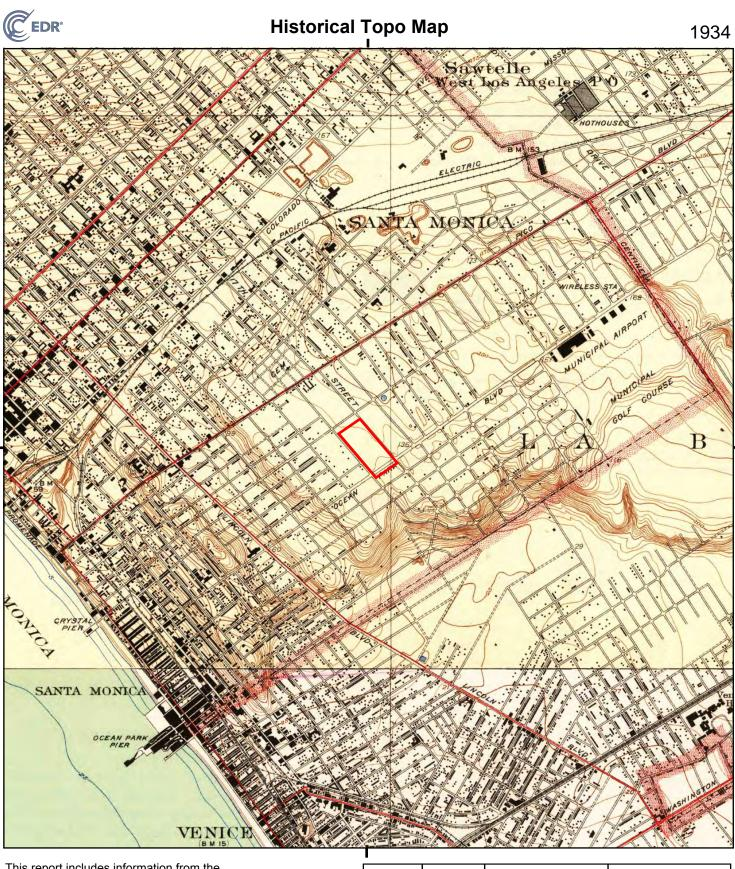


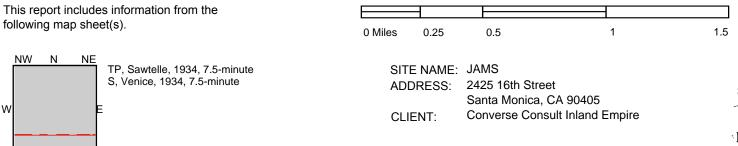




S

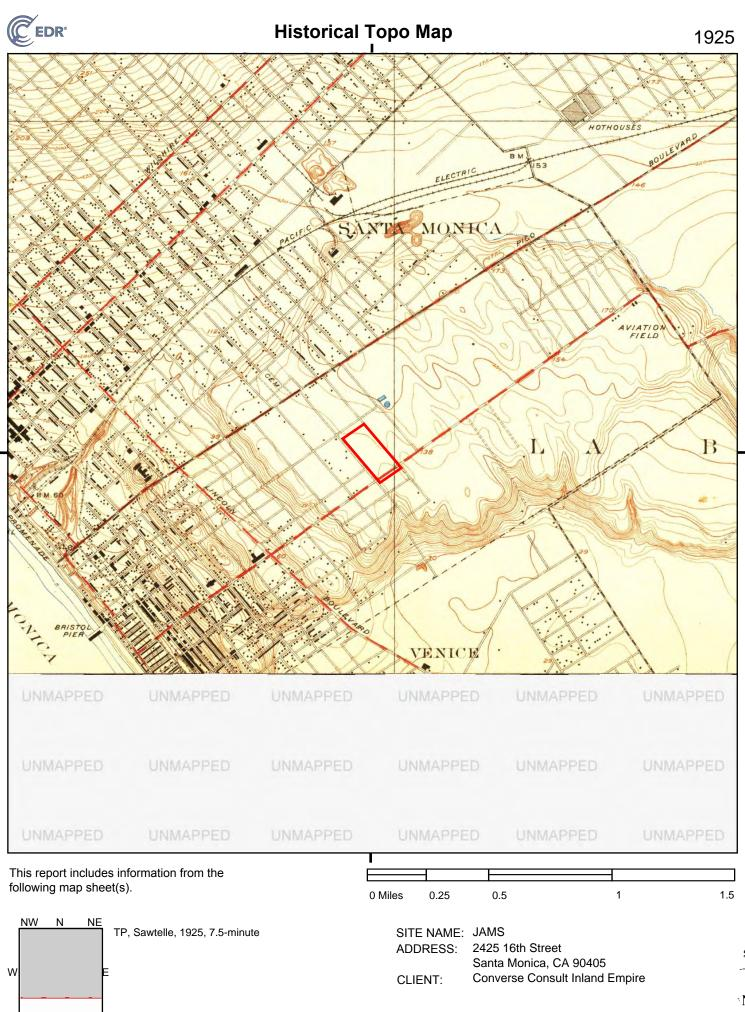
SE





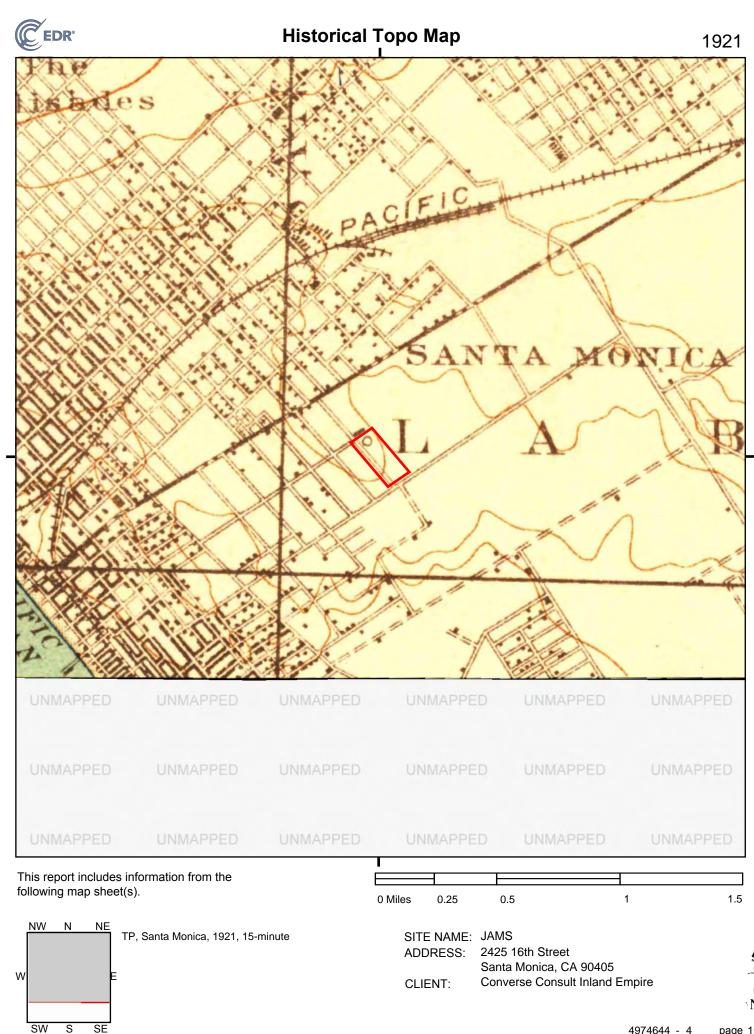
S

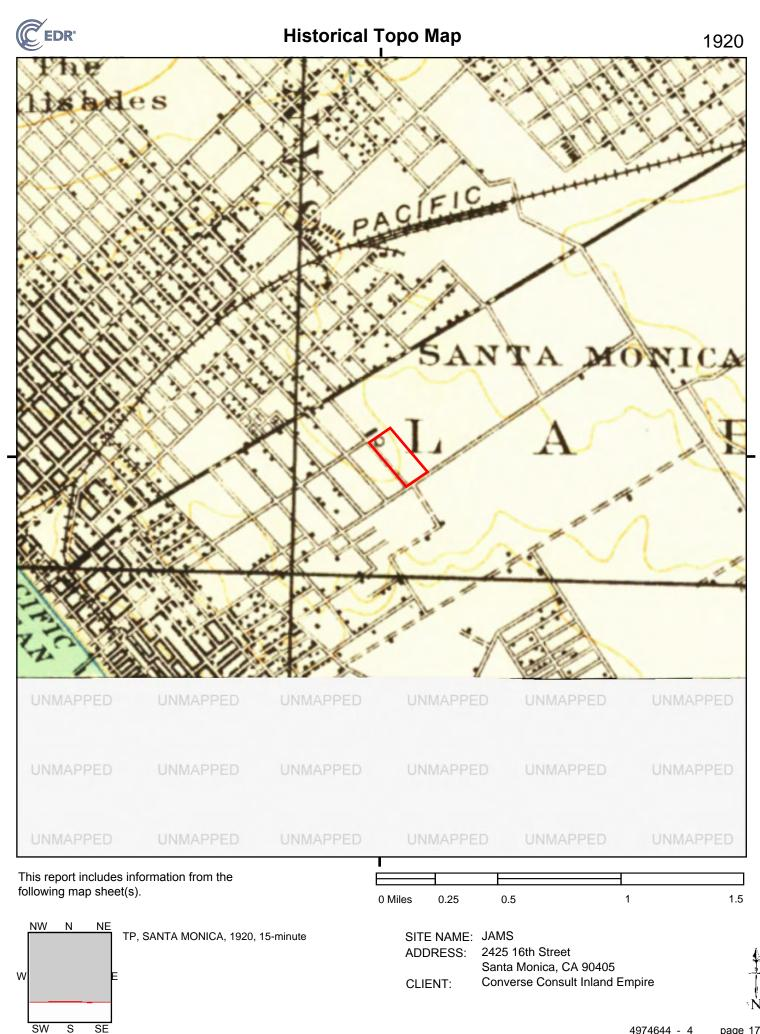
SE

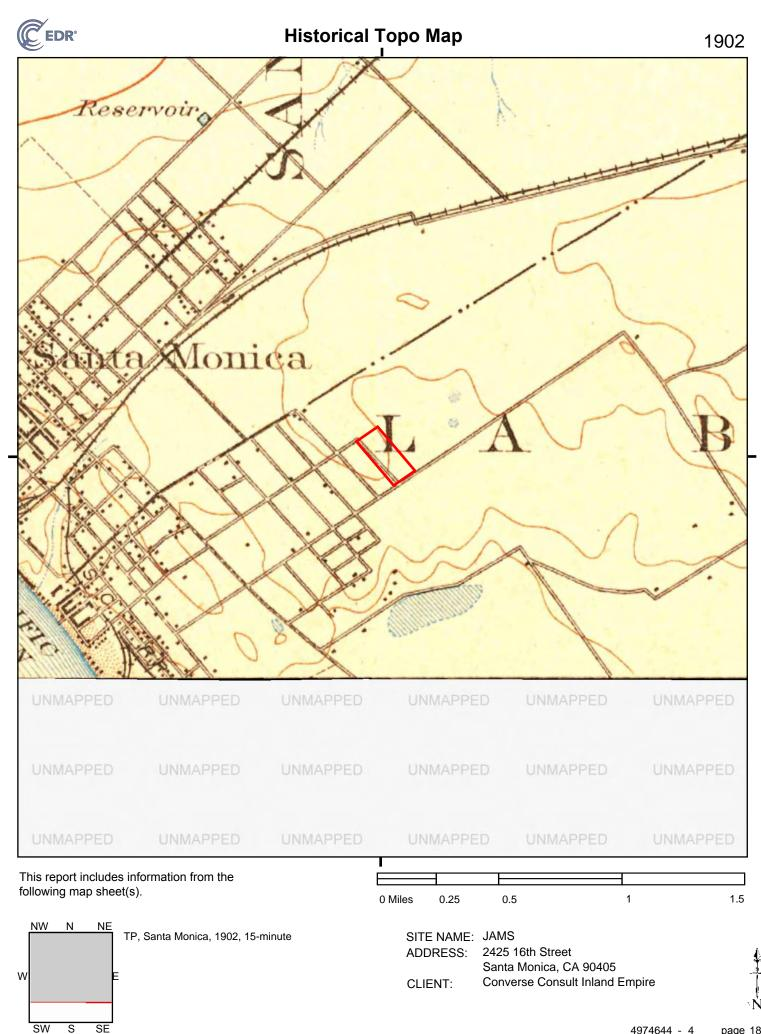


S SE

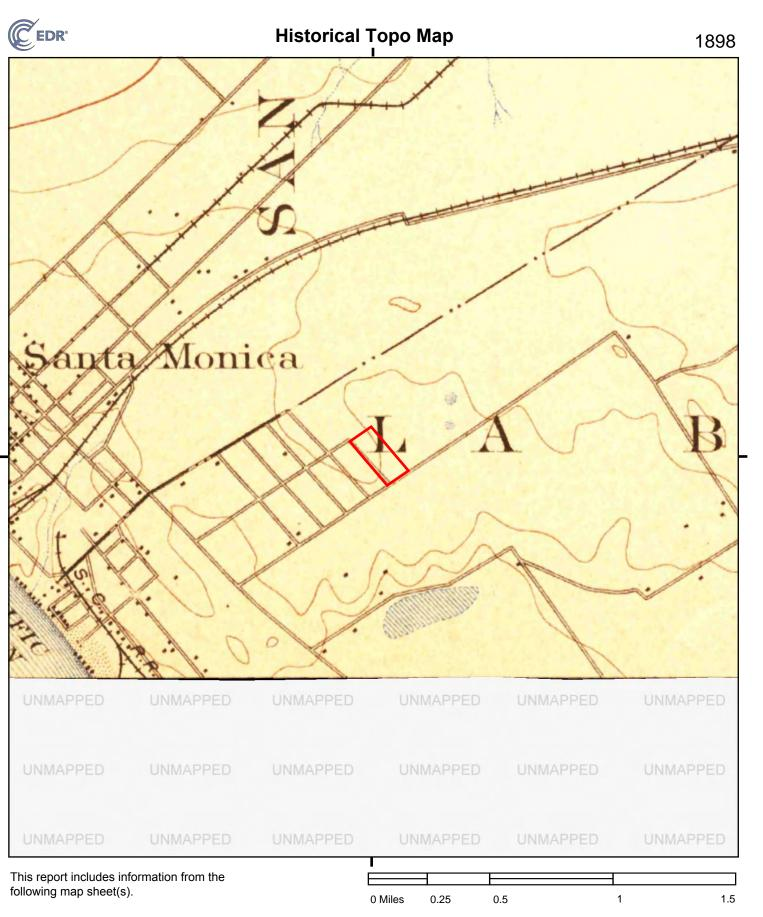
SW

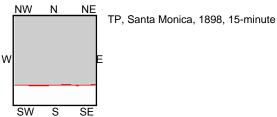




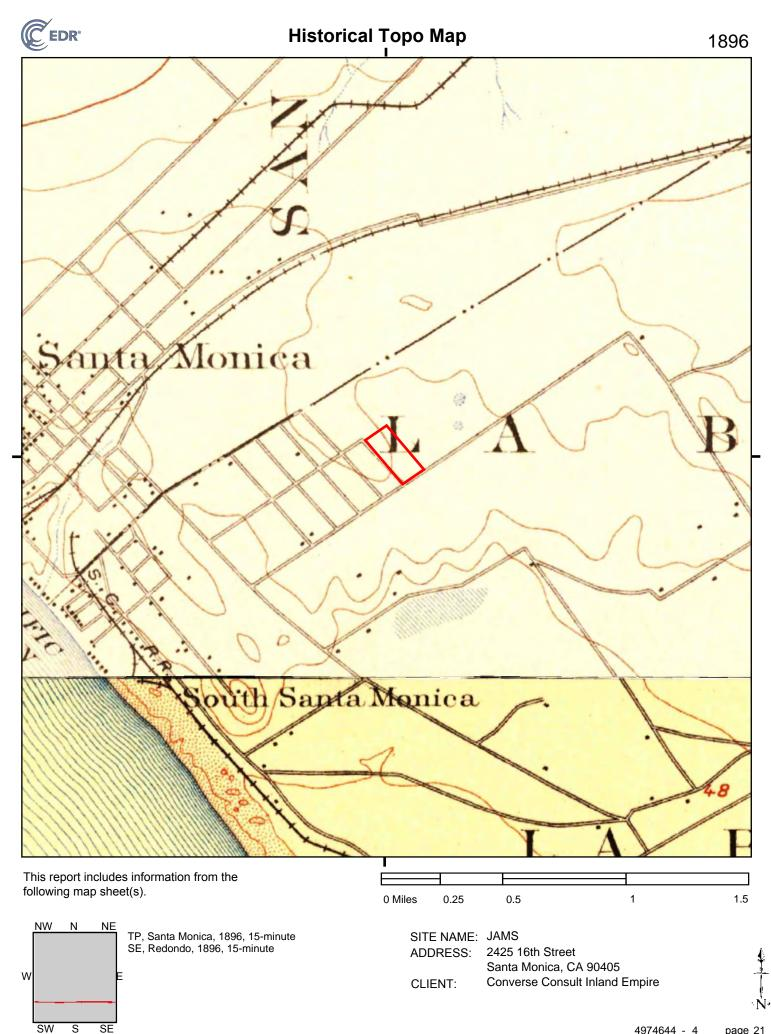


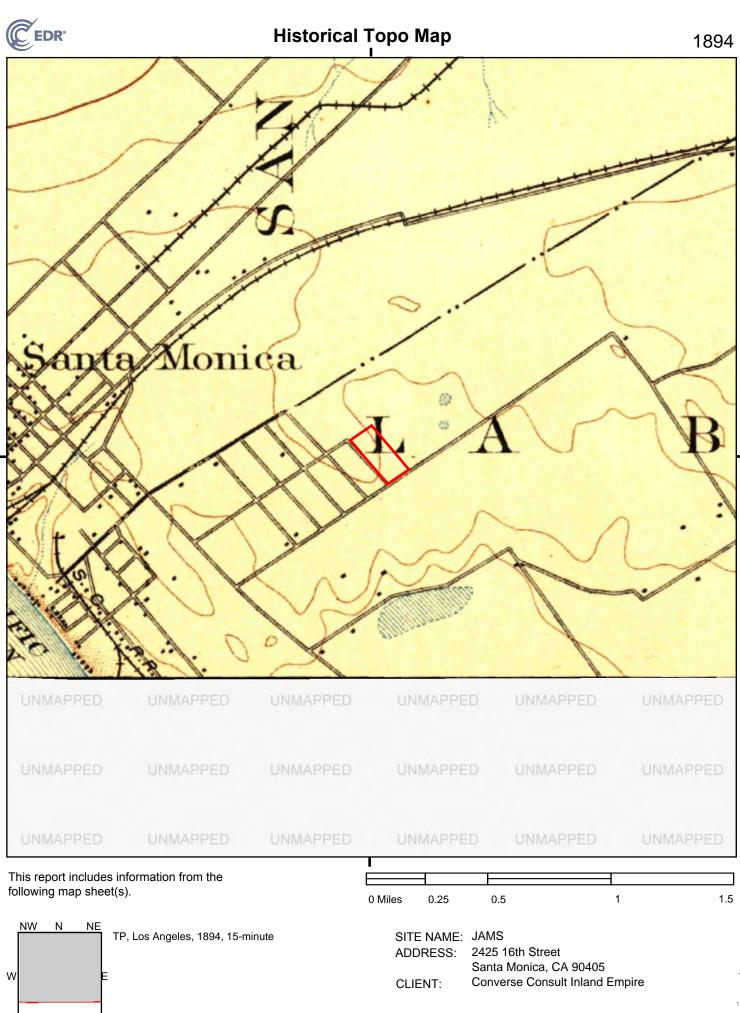






SITE NAME:	JAMS
ADDRESS:	2425 16th Street
	Santa Monica, CA 90405
CLIENT:	Converse Consult Inland Empire





SW S SE

Appendix F - Regulatory Database Report

JAMS 2425 16th Street Santa Monica, CA 90405

Inquiry Number: 4974644.2s June 22, 2017

The EDR Radius Map[™] Report with GeoCheck®



6 Armstrong Road, 4th floor Shelton, CT 06484 Toll Free: 800.352.0050 www.edrnet.com

FORM-LBB-RG

TABLE OF CONTENTS

SECTION

PAGE

Executive Summary	ES1
Overview Map	2
Detail Map	3
Map Findings Summary	4
Map Findings	8
Orphan Summary	109
Government Records Searched/Data Currency Tracking	GR-1

GEOCHECK ADDENDUM

Physical Setting Source Addendum	A-1
Physical Setting Source Summary	A-2
Physical Setting Source Map	A-8
Physical Setting Source Map Findings	A-9
Physical Setting Source Records Searched	PSGR-1

Thank you for your business. Please contact EDR at 1-800-352-0050 with any questions or comments.

Disclaimer - Copyright and Trademark Notice

This Report contains certain information obtained from a variety of public and other sources reasonably available to Environmental Data Resources, Inc. It cannot be concluded from this Report that coverage information for the target and surrounding properties does not exist from other sources. NO WARRANTY EXPRESSED OR IMPLIED, IS MADE WHATSOEVER IN CONNECTION WITH THIS REPORT. ENVIRONMENTAL DATA RESOURCES, INC. SPECIFICALLY DISCLAIMS THE MAKING OF ANY SUCH WARRANTIES, INCLUDING WITHOUT LIMITATION, MERCHANTABILITY OR FITNESS FOR A PARTICULAR USE OR PURPOSE. ALL RISK IS ASSUMED BY THE USER. IN NO EVENT SHALL ENVIRONMENTAL DATA RESOURCES, INC. BE LIABLE TO ANYONE, WHETHER ARISING OUT OF ERRORS OR OMISSIONS, NEGLIGENCE, ACCIDENT OR ANY OTHER CAUSE, FOR ANY LOSS OF DAMAGE, INCLUDING, WITHOUT LIMITATION, SPECIAL, INCIDENTAL, CONSEQUENTIAL, OR EXEMPLARY DAMAGES. ANY LIABILITY ON THE PART OF ENVIRONMENTAL DATA RESOURCES, INC. IS STRICTLY LIMITED TO A REFUND OF THE AMOUNT PAID FOR THIS REPORT. Purchaser accepts this Report "AS IS". Any analyses, estimates, ratings, environmental risk levels or risk codes provided in this Report are provided for illustrative purposes only, and are not intended to provide, nor should they be interpreted as providing any facts regarding, or prediction or forecast of, any environmental risk for any property. Only a Phase I Environmental St Assessment performed by an environmental professional can provide information regarding the environmental risk for any property. Additionally, the information provided in this Report is not to be construed as legal advice.

Copyright 2017 by Environmental Data Resources, Inc. All rights reserved. Reproduction in any media or format, in whole or in part, of any report or map of Environmental Data Resources, Inc., or its affiliates, is prohibited without prior written permission.

EDR and its logos (including Sanborn and Sanborn Map) are trademarks of Environmental Data Resources, Inc. or its affiliates. All other trademarks used herein are the property of their respective owners.

A search of available environmental records was conducted by Environmental Data Resources, Inc (EDR). The report was designed to assist parties seeking to meet the search requirements of EPA's Standards and Practices for All Appropriate Inquiries (40 CFR Part 312), the ASTM Standard Practice for Environmental Site Assessments (E 1527-13) or custom requirements developed for the evaluation of environmental risk associated with a parcel of real estate.

TARGET PROPERTY INFORMATION

ADDRESS

2425 16TH STREET SANTA MONICA, CA 90405

COORDINATES

Latitude (North):	34.0133460 - 34° 0' 48.04''
Longitude (West):	118.4691520 - 118° 28' 8.94"
Universal Tranverse Mercator:	Zone 11
UTM X (Meters):	364339.6
UTM Y (Meters):	3764414.2
Elevation:	143 ft. above sea level

USGS TOPOGRAPHIC MAP ASSOCIATED WITH TARGET PROPERTY

Target Property Map:	5630733 BEVERLY HILLS, CA
Version Date:	2012
South Map:	5640438 VENICE, CA
Version Date:	2012

AERIAL PHOTOGRAPHY IN THIS REPORT

Portions of Photo from:	20140513
Source:	USDA

Target Property Address: 2425 16TH STREET SANTA MONICA, CA 90405

Click on Map ID to see full detail.

MAP ID	SITE NAME	ADDRESS	DATABASE ACRONYMS	RELATIVE ELEVATION	DIST (ft. & mi.) DIRECTION
A1	JOHN ADAMS MIDDLE SC	2425 16TH STREET	HAZNET		TP
A2	JOHN ADAMS ELEMENTAR	2425 - 16TH ST	HAZNET		TP
A3	SANTA MONICA-MALIBU	2425 SIXTEENTH ST	HAZNET		TP
A4	JOHN ADAMS MIDDLE SC	2425 16TH STREET	NPDES		ТР
A5	CITY OF SANTA MONICA	2425 16TH ST	HAZNET		ТР
A6	JOHN ADAMS MIDDLE SC	2425 16TH ST	HAZNET		ТР
A7	SANTA MONICA-MALIBU	2425 16TH STREET	HAZNET		TP
B 8	PLATT SIMON	2586 W 16TH ST	EDR Hist Cleaner	Lower	42, 0.008, SSE
B 9	BELL G C	2575 W 16TH ST	EDR Hist Auto	Lower	42, 0.008, South
B10	YOUR LAUNDRY	1616 OCEAN PARK BL	EDR Hist Cleaner	Lower	86, 0.016, SSE
11	MEE KONG LAUNDRY	1632 OCEAN PARK BL	EDR Hist Cleaner	Lower	102, 0.019, SE
B12	MODEL CLEANERS	1618 OCEAN PARK BLVD	RCRA-SQG, FINDS, ECHO, EMI	Lower	103, 0.020, SSE
B13	MODEL CLEANERS	1618 OCEAN PARK BL	EDR Hist Cleaner	Lower	103, 0.020, SSE
C14	MC NINCH DALLAS W	1703 OCEAN PARK BL	EDR Hist Auto	Lower	121, 0.023, ESE
B15	SPICER R A SERVICE S	1523 OCEAN PARK BL	EDR Hist Auto	Lower	146, 0.028, South
B16	VERIZON CALIFORNIA I	1515 OCEAN PARK BLVD	SWEEPS UST, CA FID UST, HAZNET	Lower	205, 0.039, South
B17	FRONTIER CALIFORNIA	1515 OCEAN PARK BLVD	UST	Lower	205, 0.039, South
C18	PARIS BELL CSTM QLTY	1706 OCEAN PARK BLVD	EDR Hist Cleaner	Lower	206, 0.039, ESE
C19	PARTS BELL CLEANERS	1706 OCEAN PARK BLVD	DRYCLEANERS, EMI, Notify 65	Lower	206, 0.039, ESE
C20	I AND I INVESTMENTS	1706 OCEAN PARK BLVD	RCRA NonGen / NLR, FINDS, ECHO	Lower	206, 0.039, ESE
B21	CHEM DRY OF SANTA MO	1501 OCEAN PARK BLVD	EDR Hist Cleaner	Lower	235, 0.045, South
D22	LLOYD B M	1734 OCEAN PARK BL	EDR Hist Cleaner	Lower	410, 0.078, East
23	CITY OF SANTA MONICA	2225 16TH ST	RCRA-SQG	Lower	424, 0.080, NW
D24	SUNSET PARK LAUNDRET	1737 OCEAN PARK BL	EDR Hist Cleaner	Lower	448, 0.085, East
D25	KRAVETT ALEX ASSOCIA	1750 OCEAN PARK BL	EDR Hist Auto	Lower	586, 0.111, East
D26	SILVERNALE JOHN D	1801 OCEAN PARK BL	EDR Hist Auto	Higher	605, 0.115, East
27	SANTA MONICA COLLEGE	2121 16TH ST	HIST UST, CHMIRS	Lower	950, 0.180, NW
E28	SANTA MONICA COMMUNI	1900 PICO BLVD.	RCRA-LQG, FINDS	Higher	1103, 0.209, NNW
E29	SANTA MONICA COLLEGE	1900 PICO BLVD	ENVIROSTOR, LUST, CHMIRS, EMI, HAZNET, HIST	Higher	1103, 0.209, NNW
F30	GEORGE'S TEXACO	1410 PICO BLVD	LUST, SWEEPS UST	Lower	1388, 0.263, WNW
F31	MARC GUIRGUIS TEXACO	1410 PICO BLVD	LUST, HIST UST, HIST CORTESE	Lower	1388, 0.263, WNW
F32	TEXACO	1410 PICO BLVD	LUST	Lower	1388, 0.263, WNW
G33	MACDOWELL TRUST PROP	1348 PICO BLVD W	LUST	Lower	1552, 0.294, WNW
G34	MACDOWELL TRUST PROP	1348 PICO	HIST CORTESE	Lower	1552, 0.294, WNW
H35	TOSCO S.S. #1974	1944 PICO	LUST, HIST CORTESE	Higher	1564, 0.296, North
H36	TOSCO S.S. #1974	1944 PICO BLVD	LUST	Higher	1564, 0.296, North
G37	FITZPATRICK'S SERVIC	1325 PICO BLVD.	LUST, HIST UST	Lower	1707, 0.323, WNW
138	CHEVRON STATION 9 37	2328 PICO BLVD	LUST, RCRA NonGen / NLR, FINDS, ECHO	Higher	2469, 0.468, NNE
139	CHEVRON #9-3779	2328 PICO	LUST, HIST CORTESE	Higher	2469, 0.468, NNE

Target Property Address: 2425 16TH STREET SANTA MONICA, CA 90405

Click on Map ID to see full detail.

MAP ID	SITE NAME	ADDRESS	DATABASE ACRONYMS	RELATIVE ELEVATION	DIST (ft. & mi.) DIRECTION
40	FISHER AUTO WRECKING	2827 LINCOLN BLVD.	ENVIROSTOR	Lower	2850, 0.540, SSW
41	BUDGET CLEANERS	201 LINCOLN	RCRA-SQG, ENVIROSTOR, VCP, FINDS, ECHO, HAZNI	ET Lower	3713, 0.703, South
J42	CLOVER MIL AIRFIELD		ENVIROSTOR	Higher	3811, 0.722, ENE
J43	SAN YSIDRO GFA P76B		ENVIROSTOR	Higher	3811, 0.722, ENE
44	EXTRA SPACE	1707 CLOVERFIELD BLV	ENVIROSTOR, SLIC, VCP, DEED	Higher	4276, 0.810, North
45	SANTA MONICA HOUSING		ENVIROSTOR	Higher	4309, 0.816, North
46	SANTA MONICA HIGH SC	601 PICO BOULEVARD	ENVIROSTOR, SCH, NPDES	Lower	4337, 0.821, West
47	GUARANTEED MUFFLER	609 LINCOLN BLVD.	ENVIROSTOR, LA Co. Site Mitigation	Lower	4348, 0.823, SSE
48	SANTA MONICA USAR CN		ENVIROSTOR	Lower	4768, 0.903, East
49	WALGROVE ELEM COMMUN	1630 WALGROVE AVENUE	ENVIROSTOR, SCH	Lower	5069, 0.960, ESE
50	SANFORD PAPERMATE	1681 26TH STREET	ENVIROSTOR, SLIC, FINDS, ECHO, ENF, HIST CORTE	SE Higher	5126, 0.971, North
K51	EDISON/SANTA MONICA	819 COLORADO AVE	ENVIROSTOR, VCP	Lower	5148, 0.975, WNW
K52	EDISON/SANTA MONICA	819 COLORADO AVE	EDR MGP	Lower	5148, 0.975, WNW

TARGET PROPERTY SEARCH RESULTS

The target property was identified in the following records. For more information on this property see page 8 of the attached EDR Radius Map report:

Site	Database(s)	EPA ID
JOHN ADAMS MIDDLE SC 2425 16TH STREET SANTA MONICA, CA 90405	HAZNET GEPAID: CAC000722600	N/A
JOHN ADAMS ELEMENTAR 2425 - 16TH ST SANTA MONICA, CA 90405	HAZNET GEPAID: CAC000954272	N/A
SANTA MONICA-MALIBU 2425 SIXTEENTH ST SANTA MONICA, CA 90405	HAZNET GEPAID: CAC000869824	N/A
JOHN ADAMS MIDDLE SC 2425 16TH STREET SANTA MONICA, CA 90405	NPDES Facility Status: Terminated	N/A
CITY OF SANTA MONICA 2425 16TH ST SANTA MONICA, CA 90405	HAZNET GEPAID: CAH777000800	N/A
JOHN ADAMS MIDDLE SC 2425 16TH ST SANTA MONICA, CA 90405	HAZNET GEPAID: CAL000258029	N/A
SANTA MONICA-MALIBU 2425 16TH STREET SANTA MONICA, CA 90405	HAZNET GEPAID: CAC002325513	N/A

DATABASES WITH NO MAPPED SITES

No mapped sites were found in EDR's search of available ("reasonably ascertainable ") government records either on the target property or within the search radius around the target property for the following databases:

STANDARD ENVIRONMENTAL RECORDS

Federal NPL site list

NPL..... National Priority List

Proposed NPL_____ Proposed National Priority List Sites NPL LIENS_____ Federal Superfund Liens

Federal Delisted NPL site list

Delisted NPL..... National Priority List Deletions

Federal CERCLIS list

FEDERAL FACILITY______ Federal Facility Site Information listing SEMS______ Superfund Enterprise Management System

Federal CERCLIS NFRAP site list

SEMS-ARCHIVE...... Superfund Enterprise Management System Archive

Federal RCRA CORRACTS facilities list

CORRACTS..... Corrective Action Report

Federal RCRA non-CORRACTS TSD facilities list

RCRA-TSDF..... RCRA - Treatment, Storage and Disposal

Federal RCRA generators list

RCRA-CESQG...... RCRA - Conditionally Exempt Small Quantity Generator

Federal institutional controls / engineering controls registries

LUCIS	Land Use Control Information System
	Engineering Controls Sites List
	Sites with Institutional Controls

Federal ERNS list

ERNS..... Emergency Response Notification System

State- and tribal - equivalent NPL

RESPONSE..... State Response Sites

State and tribal landfill and/or solid waste disposal site lists

SWF/LF_____ Solid Waste Information System

State and tribal leaking storage tank lists

INDIAN LUST..... Leaking Underground Storage Tanks on Indian Land SLIC..... Statewide SLIC Cases

State and tribal registered storage tank lists

FEMA UST	Underground Storage Tank Listing
AST	Aboveground Petroleum Storage Tank Facilities

INDIAN UST..... Underground Storage Tanks on Indian Land

State and tribal voluntary cleanup sites

State and tribal Brownfields sites

BROWNFIELDS..... Considered Brownfieds Sites Listing

ADDITIONAL ENVIRONMENTAL RECORDS

Local Brownfield lists

US BROWNFIELDS..... A Listing of Brownfields Sites

Local Lists of Landfill / Solid Waste Disposal Sites

WMUDS/SWAT	Waste Management Unit Database
SWRCY	Recycler Database
HAULERS	Registered Waste Tire Haulers Listing
INDIAN ODI	Report on the Status of Open Dumps on Indian Lands
ODI	Open Dump Inventory
DEBRIS REGION 9	. Torres Martinez Reservation Illegal Dump Site Locations
IHS OPEN DUMPS	Open Dumps on Indian Land

Local Lists of Hazardous waste / Contaminated Sites

AOCONCERN	San Gabriel Valley Areas of Concern
US HIST CDL	Delisted National Clandestine Laboratory Register
HIST Cal-Sites	Historical Calsites Database
SCH	. School Property Evaluation Program
CDL	
Toxic Pits	. Toxic Pits Cleanup Act Sites
US CDL	National Clandestine Laboratory Register

Local Land Records

LIENS	Environmental Liens Listing
LIENS 2	
DEED	Deed Restriction Listing

Records of Emergency Release Reports

HMIRS	Hazardous Materials Information Reporting System
	California Hazardous Material Incident Report System
LDS	Land Disposal Sites Listing
MCS	Military Cleanup Sites Listing
	SPILLS 90 data from FirstSearch

Other Ascertainable Records

FUDS..... Formerly Used Defense Sites

DOD	Department of Defense Sites
SCRD DRYCLEANERS	State Coalition for Remediation of Drycleaners Listing
	. Financial Assurance Information
EPA WATCH LIST	EPA WATCH LIST
2020 COR ACTION	2020 Corrective Action Program List
	_ Toxic Substances Control Act
TRIS	_ Toxic Chemical Release Inventory System
	Section 7 Tracking Systems
ROD	Records Of Decision
RMP	Risk Management Plans
	RCRA Administrative Action Tracking System
	Potentially Responsible Parties
	PCB Activity Database System
	Integrated Compliance Information System
	FIFRA/ TSCA Tracking System - FIFRA (Federal Insecticide, Fungicide, & Rodenticide
MITS	Act)/TSCA (Toxic Substances Control Act) _ Material Licensing Tracking System
	. Steam-Electric Plant Operation Data
	Coal Combustion Residues Surface Impoundments List
	PCB Transformer Registration Database
	Radiation Information Database
	- FIFRA/TSCA Tracking System Administrative Case Listing
	Incident and Accident Data
	_ Superfund (CERCLA) Consent Decrees
INDIAN RESERV	
FUSRAP	Formerly Utilized Sites Remedial Action Program
UMTRA	Uranium Mill Talings Sites
LEAD SMELTERS	Lead Smelter Sites
	Aerometric Information Retrieval System Facility Subsystem
US MINES	
ABANDONED MINES	
	Facility Index System/Facility Registry System
UXO	Unexploded Ordnance Sites
DOCKET HWC	- Hazardous Waste Compliance Docket Listing
ECHO	Enforcement & Compliance History Information
FUELS PROGRAM	EPA Fuels Program Registered Listing
CA BOND EXP. PLAN	Bond Expenditure Plan
Cortese	Cortese" Hazardous Waste & Substances Sites List
CUPA Listings	CUPA Resources List
EMI	_ Emissions Inventory Data
ENF	Enforcement Action Listing
Financial Assurance	Financial Assurance Information Listing
ICE	
LOS ANGELES CO. HMS	- HMS: Street Number List
HWP	_ EnviroStor Permitted Facilities Listing
HWT	_ Registered Hazardous Waste Transporter Database
MINES	_ Mines Site Location Listing
	_ Medical Waste Management Program Listing
	Pesticide Regulation Licenses Listing
	Certified Processors Database
LA Co. Site Mitigation	
UIC	
WASTEWATER PITS	Oil Wastewater Pits Listing
WDS	Waste Discharge System
WIP	Well Investigation Program Case List
••••	

EDR RECOVERED GOVERNMENT ARCHIVES

Exclusive Recovered Govt. Archives

RGA LF	Recovered Government Archive Solid W	aste Facilities List	
RGA LUST	Recovered Government Archive Leaking	Underground Storage Ta	ank

SURROUNDING SITES: SEARCH RESULTS

Surrounding sites were identified in the following databases.

Elevations have been determined from the USGS Digital Elevation Model and should be evaluated on a relative (not an absolute) basis. Relative elevation information between sites of close proximity should be field verified. Sites with an elevation equal to or higher than the target property have been differentiated below from sites with an elevation lower than the target property. Page numbers and map identification numbers refer to the EDR Radius Map report where detailed

Page numbers and map identification numbers refer to the EDR Radius Map report where detailed data on individual sites can be reviewed.

Sites listed in **bold italics** are in multiple databases.

Unmappable (orphan) sites are not considered in the foregoing analysis.

STANDARD ENVIRONMENTAL RECORDS

Federal RCRA generators list

RCRA-LQG: RCRAInfo is EPA's comprehensive information system, providing access to data supporting the Resource Conservation and Recovery Act (RCRA) of 1976 and the Hazardous and Solid Waste Amendments (HSWA) of 1984. The database includes selective information on sites which generate, transport, store, treat and/or dispose of hazardous waste as defined by the Resource Conservation and Recovery Act (RCRA). Large quantity generators (LQGs) generate over 1,000 kilograms (kg) of hazardous waste, or over 1 kg of acutely hazardous waste per month.

A review of the RCRA-LQG list, as provided by EDR, and dated 12/12/2016 has revealed that there is 1 RCRA-LQG site within approximately 0.25 miles of the target property.

Equal/Higher Elevation	Address	Direction / Distance	Map ID	Page
SANTA MONICA COMMUNI	1900 PICO BLVD.	NNW 1/8 - 1/4 (0.209 mi.)	E28	32

RCRA-SQG: RCRAInfo is EPA's comprehensive information system, providing access to data supporting the Resource Conservation and Recovery Act (RCRA) of 1976 and the Hazardous and Solid Waste Amendments (HSWA) of 1984. The database includes selective information on sites which generate, transport, store, treat and/or dispose of hazardous waste as defined by the Resource Conservation and Recovery Act (RCRA). Small quantity generators (SQGs) generate between 100 kg and 1,000 kg of hazardous waste per month.

A review of the RCRA-SQG list, as provided by EDR, and dated 12/12/2016 has revealed that there are 2 RCRA-SQG sites within approximately 0.25 miles of the target property.

Lower Elevation	Address	Direction / Distance	Map ID	Page
MODEL CLEANERS	1618 OCEAN PARK BLVD	SSE 0 - 1/8 (0.020 mi.)	B12	18
CITY OF SANTA MONICA	2225 16TH ST	NW 0 - 1/8 (0.080 mi.)	23	28

State- and tribal - equivalent CERCLIS

ENVIROSTOR: The Department of Toxic Substances Control's (DTSC's) Site Mitigation and Brownfields Reuse Program's (SMBRP's) EnviroStor database identifes sites that have known contamination or sites for which there may be reasons to investigate further. The database includes the following site types: Federal Superfund sites (National Priorities List (NPL)); State Response, including Military Facilities and State Superfund; Voluntary Cleanup; and School sites. EnviroStor provides similar information to the information that was available in CalSites, and provides additional site information, including, but not limited to, identification of formerly-contaminated properties that have been released for reuse, properties where environmental deed restrictions have been recorded to prevent inappropriate land uses, and risk characterization information that is used to assess potential impacts to public health and the environment at contaminated sites.

A review of the ENVIROSTOR list, as provided by EDR, and dated 01/30/2017 has revealed that there are 13 ENVIROSTOR sites within approximately 1 mile of the target property.

Equal/Higher Elevation	Address	Direction / Distance	Map ID	Page
SANTA MONICA COLLEGE Facility Id: 19750102 Status: Refer: 1248 Local Agency	1900 PICO BLVD	NNW 1/8 - 1/4 (0.209 mi.)	E29	33
CLOVER MIL AIRFIELD Facility Id: 80000009 Status: Inactive - Needs Evaluation		ENE 1/2 - 1 (0.722 mi.)	J42	74
SAN YSIDRO GFA P76B Facility Id: 80000465 Status: Inactive - Needs Evaluation		ENE 1/2 - 1 (0.722 mi.)	J43	75
EXTRA SPACE Facility Id: 60000517 Status: Certified O&M - Land Use Rest	1707 CLOVERFIELD BLV rictions Only	N 1/2 - 1 (0.810 mi.)	44	76
SANTA MONICA HOUSING Facility Id: 80001138 Status: Inactive - Needs Evaluation		N 1/2 - 1 (0.816 mi.)	45	84
SANFORD PAPERMATE Facility Id: 19390024 Status: Refer: Other Agency	1681 26TH STREET	N 1/2 - 1 (0.971 mi.)	50	98
Lower Elevation	Address	Direction / Distance	Map ID	Page
FISHER AUTO WRECKING Facility Id: 19750074 Status: Refer: Other Agency	2827 LINCOLN BLVD.	SSW 1/2 - 1 (0.540 mi.)	40	65
BUDGET CLEANERS Facility Id: 60000337 Status: Certified	201 LINCOLN	S 1/2 - 1 (0.703 mi.)	41	66
SANTA MONICA HIGH SC Facility Id: 60001203 Status: No Further Action	601 PICO BOULEVARD	W 1/2 - 1 (0.821 mi.)	46	85
GUARANTEED MUFFLER Facility Id: 19000040 Status: Refer: 1248 Local Agency	609 LINCOLN BLVD.	SSE 1/2 - 1 (0.823 mi.)	47	93
SANTA MONICA USAR CN		E 1/2 - 1 (0.903 mi.)	48	94

Facility Id: 80000549 Status: Inactive - Needs Evaluation				
WALGROVE ELEM COMMUN Facility Id: 19820087 Status: No Action Required	1630 WALGROVE AVENUE	ESE 1/2 - 1 (0.960 mi.)	49	95
EDISON/SANTA MONICA Facility Id: 19490228 Status: No Further Action	819 COLORADO AVE	WNW 1/2 - 1 (0.975 mi.)	K51	105

State and tribal leaking storage tank lists

LUST: Leaking Underground Storage Tank (LUST) Sites included in GeoTracker. GeoTracker is the Water Boards data management system for sites that impact, or have the potential to impact, water quality in California, with emphasis on groundwater.

A review of the LUST list, as provided by EDR, has revealed that there are 10 LUST sites within approximately 0.5 miles of the target property.

Equal/Higher Elevation	Address	Direction / Distance	Map ID	Page
SANTA MONICA COLLEGE Database: LUST REG 4, Date of Governmen Status: Completed - Case Closed Facility Id: 904040316 Status: Case Closed Global Id: T0603701412 Global ID: T0603701412		NNW 1/8 - 1/4 (0.209 mi.)	E29	33
TOSCO S.S. #1974 Database: LUST, Date of Governmen Status: Completed - Case Closed Global Id: T0603701432	1944 PICO t Version: 03/13/2017	N 1/4 - 1/2 (0.296 mi.)	H35	55
TOSCO S.S. #1974 Database: LUST REG 4, Date of Gove Facility Id: 904050125 Status: Leak being confirmed Global ID: T0603701432	1944 PICO BLVD ernment Version: 09/07/2004	N 1/4 - 1/2 (0.296 mi.)	H36	56
CHEVRON STATION 9 37 Database: LUST REG 4, Date of Gove Facility Id: 904050198 Status: Preliminary site assessment u Global ID: T0603701439		NNE 1/4 - 1/2 (0.468 mi.)	138	61
CHEVRON #9-3779 Database: LUST, Date of Governmen Status: Completed - Case Closed Global Id: T0603701439	2328 PICO t Version: 03/13/2017	NNE 1/4 - 1/2 (0.468 mi.)	139	64
Lower Elevation	Address	Direction / Distance	Map ID	Page
GEORGE'S TEXACO Database: LUST REG 4, Date of Gove	1410 PICO BLVD ernment Version: 09/07/2004	WNW 1/4 - 1/2 (0.263 mi.)	F30	47

Facility Id: 904050216 Status: Preliminary site assessment under Global ID: T0603701441	way			
MARC GUIRGUIS TEXACO Database: LUST, Date of Government Ver Status: Completed - Case Closed Global Id: T0603701441 Global Id: T0603700045	1410 PICO BLVD rsion: 03/13/2017	WNW 1/4 - 1/2 (0.263 mi.)	F31	48
TEXACO Database: LUST REG 4, Date of Governm Facility Id: 006054 Status: Case Closed Global ID: T0603700045	1410 PICO BLVD nent Version: 09/07/2004	WNW 1/4 - 1/2 (0.263 mi.)	F32	51
MACDOWELL TRUST PROP Database: LUST REG 4, Date of Governm Database: LUST, Date of Government Ver Status: Completed - Case Closed Facility Id: 904050116 Status: Case Closed Global Id: T0603701431 Global ID: T0603701431		WNW 1/4 - 1/2 (0.294 mi.)	G33	52
FITZPATRICK'S SERVIC Database: LUST REG 4, Date of Governm Database: LUST, Date of Government Ver Status: Completed - Case Closed Facility Id: 904050234 Status: Preliminary site assessment under Global Id: T0603759171 Global ID: T0603759171	rsion: 03/13/2017	WNW 1/4 - 1/2 (0.323 mi.)	G37	58

State and tribal registered storage tank lists

UST: The Underground Storage Tank database contains registered USTs. USTs are regulated under Subtitle I of the Resource Conservation and Recovery Act (RCRA). The data come from the State Water Resources Control Board's Hazardous Substance Storage Container Database.

A review of the UST list, as provided by EDR, has revealed that there is 1 UST site within approximately 0.25 miles of the target property.

Lower Elevation	Address	Direction / Distance	Map ID	Page
FRONTIER CALIFORNIA	1515 OCEAN PARK BLVD	S 0 - 1/8 (0.039 mi.)	B17	23
Database: UST, Date of Government Vers	ion: 03/12/2017			
Facility Id: 90-1143.01				

ADDITIONAL ENVIRONMENTAL RECORDS

Local Lists of Registered Storage Tanks

SWEEPS UST: Statewide Environmental Evaluation and Planning System. This underground storage tank listing was updated and maintained by a company contacted by the SWRCB in the early 1990's. The listing is no longer updated or maintained. The local agency is the contact for more information on a site on the SWEEPS list.

A review of the SWEEPS UST list, as provided by EDR, and dated 06/01/1994 has revealed that there is 1 SWEEPS UST site within approximately 0.25 miles of the target property.

Lower Elevation	Address	Direction / Distance	Map ID	Page
VERIZON CALIFORNIA I Status: A Tank Status: A Comp Number: 60	1515 OCEAN PARK BLVD	S 0 - 1/8 (0.039 mi.)	B16	21

HIST UST: Historical UST Registered Database.

A review of the HIST UST list, as provided by EDR, and dated 10/15/1990 has revealed that there is 1 HIST UST site within approximately 0.25 miles of the target property.

Lower Elevation	Address	Direction / Distance	Map ID	Page
SANTA MONICA COLLEGE	2121 16TH ST	NW 1/8 - 1/4 (0.180 mi.)	27	30
Facility Id: 00000029606				

CA FID UST: The Facility Inventory Database contains active and inactive underground storage tank locations. The source is the State Water Resource Control Board.

A review of the CA FID UST list, as provided by EDR, and dated 10/31/1994 has revealed that there is 1 CA FID UST site within approximately 0.25 miles of the target property.

Lower Elevation	Address	Direction / Distance	Map ID	Page
VERIZON CALIFORNIA I Facility Id: 19019385	1515 OCEAN PARK BLVD	S 0 - 1/8 (0.039 mi.)	B16	21

Status: A

Other Ascertainable Records

RCRA NonGen / NLR: RCRAInfo is EPA's comprehensive information system, providing access to data supporting the Resource Conservation and Recovery Act (RCRA) of 1976 and the Hazardous and Solid Waste Amendments (HSWA) of 1984. The database includes selective information on sites which generate, transport, store, treat and/or dispose of hazardous waste as defined by the Resource Conservation and Recovery Act (RCRA). Non-Generators do not presently generate hazardous waste.

A review of the RCRA NonGen / NLR list, as provided by EDR, and dated 12/12/2016 has revealed that

there is 1 RCRA NonGen / NLR site within approximately 0.25 miles of the target property.

Lower Elevation	Address	Direction / Distance	Map ID	Page
I AND I INVESTMENTS	1706 OCEAN PARK BLVD	ESE 0 - 1/8 (0.039 mi.)	C20	25

DRYCLEANERS: A list of drycleaner related facilities that have EPA ID numbers. These are facilities with certain SIC codes: power laundries, family and commercial; garment pressing and cleaners' agents; linen supply; coin-operated laundries and cleaning; drycleaning plants except rugs; carpet and upholster cleaning; industrial launderers; laundry and garment services.

A review of the DRYCLEANERS list, as provided by EDR, and dated 03/09/2017 has revealed that there is 1 DRYCLEANERS site within approximately 0.25 miles of the target property.

Lower Elevation	Address	Direction / Distance	Map ID	Page
PARTS BELL CLEANERS EPA Id: CAL000311021	1706 OCEAN PARK BLVD	ESE 0 - 1/8 (0.039 mi.)	C19	24
EPA ld: CAD981622152				

HIST CORTESE: The sites for the list are designated by the State Water Resource Control Board [LUST], the Integrated Waste Board [SWF/LS], and the Department of Toxic Substances Control [CALSITES]. This listing is no longer updated by the state agency.

A review of the HIST CORTESE list, as provided by EDR, and dated 04/01/2001 has revealed that there are 5 HIST CORTESE sites within approximately 0.5 miles of the target property.

Equal/Higher Elevation	Address	Direction / Distance	Map ID	Page
SANTA MONICA COLLEGE Reg Id: 904040316	1900 PICO BLVD	NNW 1/8 - 1/4 (0.209 mi.)	E29	33
TOSCO S.S. #1974 Reg Id: 904050125	1944 PICO	N 1/4 - 1/2 (0.296 mi.)	H35	55
CHEVRON #9-3779 Reg Id: 904050198	2328 PICO	NNE 1/4 - 1/2 (0.468 mi.)	139	64
Lower Elevation	Address	Direction / Distance	Map ID	Page
MARC GUIRGUIS TEXACO Reg Id: 904050216 Reg Id: 006054	1410 PICO BLVD	WNW 1/4 - 1/2 (0.263 mi.)	F31	48
MACDOWELL TRUST PROP Reg Id: 904050116	1348 PICO	WNW 1/4 - 1/2 (0.294 mi.)	G34	55

Notify 65: Listings of all Proposition 65 incidents reported to counties by the State Water Resources Control Board and the Regional Water Quality Control Board. This database is no longer updated by the reporting agency.

A review of the Notify 65 list, as provided by EDR, and dated 12/16/2016 has revealed that there is 1 Notify 65 site within approximately 1 mile of the target property.

Lower Elevation	Address	Direction / Distance	Map ID	Page
PARTS BELL CLEANERS	1706 OCEAN PARK BLVD	ESE 0 - 1/8 (0.039 mi.)	C19	24

EDR HIGH RISK HISTORICAL RECORDS

EDR Exclusive Records

EDR MGP: The EDR Proprietary Manufactured Gas Plant Database includes records of coal gas plants (manufactured gas plants) compiled by EDR's researchers. Manufactured gas sites were used in the United States from the 1800's to 1950's to produce a gas that could be distributed and used as fuel. These plants used whale oil, rosin, coal, or a mixture of coal, oil, and water that also produced a significant amount of waste. Many of the byproducts of the gas production, such as coal tar (oily waste containing volatile and non-volatile chemicals), sludges, oils and other compounds are potentially hazardous to human health and the environment. The byproduct from this process was frequently disposed of directly at the plant site and can remain or spread slowly, serving as a continuous source of soil and groundwater contamination.

A review of the EDR MGP list, as provided by EDR, has revealed that there is 1 EDR MGP site within approximately 1 mile of the target property.

Lower Elevation	Address	Direction / Distance	Map ID	Page
EDISON/SANTA MONICA	819 COLORADO AVE	WNW 1/2 - 1 (0.975 mi.)	K52	108

EDR Hist Auto: EDR has searched selected national collections of business directories and has collected listings of potential gas station/filling station/service station sites that were available to EDR researchers. EDR's review was limited to those categories of sources that might, in EDR's opinion, include gas station/filling station/service station establishments. The categories reviewed included, but were not limited to gas, gas station, gasoline station, filling station, auto, automobile repair, auto service station, service station, etc. This database falls within a category of information EDR classifies as "High Risk Historical Records", or HRHR. EDR's HRHR effort presents unique and sometimes proprietary data about past sites and operations that typically create environmental concerns, but may not show up in current government records searches.

A review of the EDR Hist Auto list, as provided by EDR, has revealed that there are 5 EDR Hist Auto sites within approximately 0.125 miles of the target property.

Equal/Higher Elevation	Address	Direction / Distance	Map ID	Page
SILVERNALE JOHN D	1801 OCEAN PARK BL	E 0 - 1/8 (0.115 mi.)	D26	30
Lower Elevation	Address	Direction / Distance	Map ID	Page
BELL G C	2575 W 16TH ST	S 0 - 1/8 (0.008 mi.)	B9	17
MC NINCH DALLAS W	1703 OCEAN PARK BL	ESE 0 - 1/8 (0.023 mi.)	C14	20
SPICER R A SERVICE S	1523 OCEAN PARK BL	S 0 - 1/8 (0.028 mi.)	B15	21
KRAVETT ALEX ASSOCIA	1750 OCEAN PARK BL	E 0 - 1/8 (0.111 mi.)	D25	29

EDR Hist Cleaner: EDR has searched selected national collections of business directories and has collected listings of potential dry cleaner sites that were available to EDR researchers. EDR's review was limited to those categories of sources that might, in EDR's opinion, include dry cleaning establishments. The categories reviewed included, but were not limited to dry cleaners, cleaners, laundry, laundromat, cleaning/laundry, wash & dry etc. This database falls within a category of information EDR classifies as "High Risk Historical Records", or HRHR. EDR's HRHR effort presents unique and sometimes proprietary data about past sites and operations that typically create environmental concerns, but may not show up in current government records searches.

A review of the EDR Hist Cleaner list, as provided by EDR, has revealed that there are 8 EDR Hist

Cleaner sites within approximately 0.125 miles of the target property.

Lower Elevation	Address	Direction / Distance	Map ID	Page
PLATT SIMON	2586 W 16TH ST	SSE 0 - 1/8 (0.008 mi.)	B8	17
YOUR LAUNDRY	1616 OCEAN PARK BL	SSE 0 - 1/8 (0.016 mi.)	B10	17
MEE KONG LAUNDRY	1632 OCEAN PARK BL	SE 0 - 1/8 (0.019 mi.)	11	17
MODEL CLEANERS	1618 OCEAN PARK BL	SSE 0 - 1/8 (0.020 mi.)	B13	20
PARIS BELL CSTM QLTY	1706 OCEAN PARK BLVD	ESE 0 - 1/8 (0.039 mi.)	C18	23
CHEM DRY OF SANTA MO	1501 OCEAN PARK BLVD	S 0 - 1/8 (0.045 mi.)	B21	27
LLOYD B M	1734 OCEAN PARK BL	E 0 - 1/8 (0.078 mi.)	D22	28
SUNSET PARK LAUNDRET	1737 OCEAN PARK BL	E 0 - 1/8 (0.085 mi.)	D24	29

Due to poor or inadequate address information, the following sites were not mapped. Count: 4 records.

Site Name

DUMPSITE #1 DOW CHEMICAL CO VENICE PICO-LINCOLN PARTNERSHIP, LLC ANIMO VENICE CHARTER HIGH SCHOOL Database(s)

SEMS-ARCHIVE SEMS-ARCHIVE ENVIROSTOR, VCP ENVIROSTOR, SCH

OVERVIEW MAP - 4974644.2S



This report includes Interactive Map Layers to display and/or hide map information. The legend includes only those icons for the default map view.

DETAIL MAP - 4974644.2S



- Sites at elevations higher than or equal to the target property
- Sites at elevations lower than the target property
- Manufactured Gas Plants
- Sensitive Receptors 4
- National Priority List Sites
- Dept. Defense Sites



Indian Reservations BIA Power transmission lines 100-year flood zone 500-year flood zone

Areas of Concern

Ħ

This report includes Interactive Map Layers to display and/or hide map information. The legend includes only those icons for the default map view.

SITE NAME: ADDRESS:		Converse Consult Inland Empire Sue Krobthong
LAT/LONG:		4974644.2s June 22, 2017 3:48 pm

Copyright © 2017 EDR, Inc. © 2015 TomTom Rel. 2015.

Database	Search Distance (Miles)	Target Property	< 1/8	1/8 - 1/4	1/4 - 1/2	1/2 - 1	> 1	Total Plotted
STANDARD ENVIRONMEN	TAL RECORDS							
Federal NPL site list								
NPL Proposed NPL NPL LIENS	1.000 1.000 0.001		0 0 0	0 0 NR	0 0 NR	0 0 NR	NR NR NR	0 0 0
Federal Delisted NPL sit	te list							
Delisted NPL	1.000		0	0	0	0	NR	0
Federal CERCLIS list								
FEDERAL FACILITY SEMS	0.500 0.500		0 0	0 0	0 0	NR NR	NR NR	0 0
Federal CERCLIS NFRA	P site list							
SEMS-ARCHIVE	0.500		0	0	0	NR	NR	0
Federal RCRA CORRAC	TS facilities li	ist						
CORRACTS	1.000		0	0	0	0	NR	0
Federal RCRA non-COR	RACTS TSD f	acilities list						
RCRA-TSDF	0.500		0	0	0	NR	NR	0
Federal RCRA generato	rs list							
RCRA-LQG RCRA-SQG RCRA-CESQG	0.250 0.250 0.250		0 2 0	1 0 0	NR NR NR	NR NR NR	NR NR NR	1 2 0
Federal institutional cor engineering controls re								
LUCIS	0.500		0	0	0	NR	NR	0
US ENG CONTROLS US INST CONTROL	0.500 0.500		0 0	0 0	0 0	NR NR	NR NR	0 0
Federal ERNS list								
ERNS	0.001		0	NR	NR	NR	NR	0
State- and tribal - equiva	alent NPL							
RESPONSE	1.000		0	0	0	0	NR	0
State- and tribal - equiva	alent CERCLIS	5						
ENVIROSTOR	1.000		0	1	0	12	NR	13
State and tribal landfill a solid waste disposal site								
SWF/LF	0.500		0	0	0	NR	NR	0
State and tribal leaking	storage tank l	lists						
LUST	0.500		0	1	9	NR	NR	10

Database	Search Distance (Miles)	Target Property	< 1/8	1/8 - 1/4	1/4 - 1/2	1/2 - 1	> 1	Total Plotted
INDIAN LUST SLIC	0.500 0.500		0 0	0 0	0 0	NR NR	NR NR	0 0
State and tribal register	ed storage tai	nk lists						
FEMA UST UST AST INDIAN UST	0.250 0.250 0.250 0.250 0.250		0 1 0 0	0 0 0 0	NR NR NR NR	NR NR NR NR	NR NR NR NR	0 1 0 0
State and tribal volunta	ry cleanup site	es						
VCP INDIAN VCP	0.500 0.500		0 0	0 0	0 0	NR NR	NR NR	0 0
State and tribal Brownfi	elds sites							
BROWNFIELDS	0.500		0	0	0	NR	NR	0
ADDITIONAL ENVIRONME	NTAL RECORD	S						
		_						
Local Brownfield lists								
US BROWNFIELDS	0.500		0	0	0	NR	NR	0
Local Lists of Landfill / Waste Disposal Sites	Solid							
WMUDS/SWAT SWRCY HAULERS INDIAN ODI ODI DEBRIS REGION 9 IHS OPEN DUMPS	0.500 0.500 0.001 0.500 0.500 0.500 0.500		0 0 0 0 0 0	0 0 NR 0 0 0 0	0 0 NR 0 0 0 0	NR NR NR NR NR NR	NR NR NR NR NR NR	0 0 0 0 0 0 0
Local Lists of Hazardou Contaminated Sites	s waste /							
AOCONCERN US HIST CDL HIST Cal-Sites SCH CDL Toxic Pits US CDL	1.000 0.001 1.000 0.250 0.001 1.000 0.001		0 0 0 0 0 0	0 NR 0 NR 0 NR	0 NR 0 NR 0 NR	0 NR 0 NR NR 0 NR	NR NR NR NR NR NR	0 0 0 0 0 0 0
Local Lists of Registere	d Storage Tai	nks						
SWEEPS UST HIST UST CA FID UST	0.250 0.250 0.250		1 0 1	0 1 0	NR NR NR	NR NR NR	NR NR NR	1 1 1
Local Land Records								
LIENS LIENS 2 DEED	0.001 0.001 0.500		0 0 0	NR NR 0	NR NR 0	NR NR NR	NR NR NR	0 0 0

Database	Search Distance (Miles)	Target Property	< 1/8	1/8 - 1/4	1/4 - 1/2	1/2 - 1	> 1	Total Plotted
Records of Emergency I	Release Repo	orts						
HMIRS CHMIRS LDS MCS SPILLS 90	0.001 0.001 0.001 0.001 0.001		0 0 0 0	NR NR NR NR NR	NR NR NR NR NR	NR NR NR NR NR	NR NR NR NR NR	0 0 0 0
Other Ascertainable Rec	ords							
Other Ascertainable Red RCRA NonGen / NLR FUDS DOD SCRD DRYCLEANERS US FIN ASSUR EPA WATCH LIST 2020 COR ACTION TSCA TRIS SSTS ROD RMP RAATS PRP PADS ICIS FTTS MLTS COAL ASH DOE COAL ASH DOE COAL ASH DOE COAL ASH EPA PCB TRANSFORMER RADINFO HIST FTTS DOT OPS CONSENT INDIAN RESERV FUSRAP UMTRA LEAD SMELTERS US AIRS US MINES ABANDONED MINES FINDS UXO DOCKET HWC ECHO FUELS PROGRAM CA BOND EXP. PLAN	Cords 0.250 1.000 1.000 0.500 0.001 0.001 0.001 0.001 0.001 0.001 0.001 0.001 0.001 0.001 0.001 0.001 0.001 0.001 0.001 0.001 0.001 0.001 1.000 0.001 0.		$\begin{array}{c}1\\0\\0\\0\\0\\0\\0\\0\\0\\0\\0\\0\\0\\0\\0\\0\\0\\0\\0\\0$	0 0 0 0 RR 0 RR R 0 RR RR RR RR RR 0 R 0 0 RR 0 RR 0 RR 0 RR RR	NR 0 0 0 RR RR R NR O R RR RR RR RR NR O RR O NR NR RR NR O NR NR RR RR NR NR NR NR NR NR NR NR NR	NR 0 0 RR RR R N 0 R R R R R R R R R R R	NR R R R R R R R R R R R R R R R R R R	$ \begin{array}{c} 1 \\ 0 \\ $
Cortese CUPA Listings DRYCLEANERS EMI	0.500 0.250 0.250 0.001		0 0 1 0	0 0 0 NR	0 NR NR NR	NR NR NR NR	NR NR NR NR	0 0 1 0

Database	Search Distance (Miles)	Target Property	< 1/8	1/8 - 1/4	1/4 - 1/2	1/2 - 1	> 1	Total Plotted
ENF	0.001		0	NR	NR	NR	NR	0
Financial Assurance	0.001		Ō	NR	NR	NR	NR	Ō
HAZNET	0.001	6	0	NR	NR	NR	NR	6
ICE	0.001	-	Ō	NR	NR	NR	NR	Ō
HIST CORTESE	0.500		Õ	1	4	NR	NR	5
LOS ANGELES CO. HMS	0.001		0	NR	NR	NR	NR	Ō
HWP	1.000		0	0	0	0	NR	Ō
HWT	0.250		Ō	Ō	NR	NR	NR	Ō
MINES	0.001		0	NR	NR	NR	NR	0
MWMP	0.250		0	0	NR	NR	NR	0
NPDES	0.001	1	0	NR	NR	NR	NR	1
PEST LIC	0.001		0	NR	NR	NR	NR	0
PROC	0.500		0	0	0	NR	NR	0
Notify 65	1.000		1	0	0	0	NR	1
LA Co. Site Mitigation	0.001		0	NR	NR	NR	NR	0
UIC	0.001		0	NR	NR	NR	NR	0
WASTEWATER PITS	0.500		0	0	0	NR	NR	0
WDS	0.001		0	NR	NR	NR	NR	0
WIP	0.250		0	0	NR	NR	NR	0
EDR HIGH RISK HISTORICAL RECORDS								
EDR Exclusive Records								
EDR MGP	1.000		0	0	0	1	NR	1
EDR Hist Auto	0.125		5	NR	NŘ	NR	NR	5
EDR Hist Cleaner	0.125		8	NR	NR	NR	NR	8
EDR RECOVERED GOVERN		/ES						
Exclusive Recovered Gov	/t. Archives							
RGA LF			0	NR	NR	NR	NR	0
RGA LF RGA LUST	0.001 0.001		0 0	NR	NR NR	NR NR	NR NR	0
RGA LUSI	0.001		U	INF	INF	INF	INIK	0
- Totals		7	21	5	13	13	0	59

NOTES:

TP = Target Property

NR = Not Requested at this Search Distance

Sites may be listed in more than one database

Database(s)

EDR ID Number EPA ID Number

A1 Target Property	2425 16TH STREET	JOHN ADAMS MIDDLE SCHOOL 2425 16TH STREET SANTA MONICA, CA 90405		
	Site 1 of 7 in cluster A			
Actual: 143 ft.	HAZNET: envid: Year: GEPAID: Contact: Telephone: Mailing Name: Mailing Address: Mailing City,St,Zip: Gen County: TSD EPA ID: TSD County: Waste Category: Disposal Method: Tons: Cat Decode: Method Decode: Facility County: envid: Year: GEPAID: Contact: Telephone: Mailing Name: Mailing Address: Mailing Address: Mailing City,St,Zip: Gen County: TSD EPA ID: TSD County: Waste Category: Disposal Method: Tons: Cat Decode:	S112840274 1995 CAC000722600 CONTACT/GREG SNOWDEN 8053789112 Not reported 2425 16TH STREET SANTA MONICA, CA 904050000 Not reported AZD983478322 Not reported Polychlorinated biphenyls and material containing PCBs Not reported .2755 Not reported Los Angeles S112840274 1994 CAC000722600 CONTACT/GREG SNOWDEN 8053789112 Not reported 2425 16TH STREET SANTA MONICA, CA 904050000 Not reported 2425 16TH STREET SANTA MONICA, CA 904050000 Not reported AZD983478322 Not reported AZD983478322 Not reported Polychlorinated biphenyls and material containing PCBs Not reported .3306 Not reported		
	Method Decode: Facility County:	Not reported Los Angeles		

A2JOHN ADAMS ELEMENTARYTarget2425 - 16TH STPropertySANTA MONICA, CA 90405

Site 2 of 7 in cluster A

Actual:	HAZNET:	
143 ft.	envid:	S112855913
	Year:	1995
	GEPAID:	CAC000954272
	Contact:	SANTA MONICA/MALIBU UNIFIED
	Telephone:	000000000
	Mailing Name:	Not reported
	Mailing Address:	2425 16TH ST RM 30
	Mailing City,St,Zip:	SANTA MONICA, CA 904052621
	Gen County:	Not reported
	TSD EPA ID:	CAD067786749

HAZNET S112855913 N/A

Database(s)

EDR ID Number EPA ID Number

JOHN ADAMS ELEMENTARY (Continued)

	· · ·
TSD County:	Not reported
Waste Category:	Asbestos containing waste
Disposal Method:	Disposal, Land Fill
Tons:	96.0792
Cat Decode:	Not reported
Method Decode:	Not reported
Facility County:	Los Angeles
envid:	S112855913
Year:	1994
GEPAID:	CAC000954272
Contact:	SANTA MONICA/MALIBU UNIFIED
Telephone:	000000000
Mailing Name:	Not reported
Mailing Address:	2425 16TH ST RM 30
Mailing City,St,Zip:	SANTA MONICA, CA 904052621
Gen County:	Not reported
TSD EPA ID:	CAD067786749
TSD County:	Not reported
Waste Category:	Asbestos containing waste
Disposal Method:	Disposal, Land Fill
Tons:	21.0700
Cat Decode:	Not reported
Method Decode:	Not reported
Facility County:	Los Angeles

A3SANTA MONICA-MALIBU USD/JOHN ADAMS SCHOLTarget2425 SIXTEENTH STPropertySANTA MONICA, CA 90405

Site 3 of 7 in cluster A

Actual: 143 ft.	HAZNET: envid: Year: GEPAID: Contact: Telephone: Mailing Name: Mailing Address: Mailing Address: Mailing City,St,Zip: Gen County: TSD EPA ID: TSD EPA ID: TSD County: Waste Category: Disposal Method: Tons: Cat Decode: Method Decode: Facility County:	S112848701 1997 CAC000869824 SANTA MONICA-MALIBU USD 000000000 Not reported SANTA MONICA-MALIBU USD SANTA MONICA, CA 904040000 Not reported CAD009007626 Not reported Asbestos containing waste Disposal, Land Fill 33.7120 Not reported Not reported Not reported Los Angeles
	envid: Year: GEPAID: Contact: Telephone: Mailing Name: Mailing Address:	S112848701 1994 CAC000869824 SANTA MONICA-MALIBU USD 0000000000 Not reported

S112855913

HAZNET S112848701 N/A

Database(s)

EDR ID Number EPA ID Number

SAN	SANTA MONICA-MALIBU USD/JOHN ADAMS SCHOL (Continued)			
	Mailing City,St,Zip:	SANTA MONICA, CA 904040000		
	Gen County:	Not reported		
	TSD EPA ID:	CAD067786749		
	TSD County:	Not reported		
	Waste Category:	Asbestos containing waste		
	Disposal Method:	Not reported		
	Tons:	77.5376		
	Cat Decode:	Not reported		
	Method Decode:	Not reported		
	Facility County:	Los Angeles		
	envid:	S112848701		
	Year:	1994		
	GEPAID:	CAC000869824		
	Contact:	SANTA MONICA-MALIBU USD		
	Telephone:	00000000		
	Mailing Name:	Not reported		
	Mailing Address:	SANTA MONICA-MALIBU USD		
	Mailing City,St,Zip:	SANTA MONICA, CA 904040000		
	Gen County:	Not reported		
	TSD EPA ID:	CAD009007626		
	TSD County:	Not reported		
	Waste Category:	Asbestos containing waste		
	Disposal Method:	Not reported		
	Tons:	16.0132		
	Cat Decode:	Not reported		
	Method Decode:	Not reported		
	Facility County:	Los Angeles		
	envid:	S112848701		
	Year:	1994		
	GEPAID:	CAC000869824		
	Contact:	SANTA MONICA-MALIBU USD		
	Telephone:	00000000		
	Mailing Name:	Not reported		
	Mailing Address:	SANTA MONICA-MALIBU USD		
	Mailing City,St,Zip:	SANTA MONICA, CA 904040000		
	Gen County:	Not reported		
	TSD EPA ID:	CAD067786749		
	TSD County:	Not reported		
	Waste Category:	Not reported		
	Disposal Method:	Disposal, Land Fill		
	Tons:	.0000		
	Cat Decode: Method Decode:	Not reported		
	Facility County:	Not reported		
	Facility County.	Los Angeles		
	envid:	S112848701		
	Year:	1994		
	GEPAID:	CAC000869824		
	Contact:	SANTA MONICA-MALIBU USD		
	Telephone:	000000000		
	Mailing Name:	Not reported		
	Mailing Address:	SANTA MONICA-MALIBU USD		
	Mailing City,St,Zip:	SANTA MONICA, CA 904040000		
	Gen County: TSD EPA ID:	Not reported		
	ISU EFAID.	CAD009007626		

S112848701

Map ID	
Direction	
Distance	
Elevation	Site

Database(s)

EDR ID Number EPA ID Number

S112848701

SANTA MONICA-MALIBU USD/JOHN ADAMS SCHOL (Continued)

TSD County: Waste Category: Disposal Method: Tons: Cat Decode: Method Decode: Facility County:

Not reported Asbestos containing waste Disposal, Land Fill 99.4504 Not reported Not reported Los Angeles

<u>Click this hyperlink</u> while viewing on your computer to access 3 additional CA_HAZNET: record(s) in the EDR Site Report.

A4JOHN ADAMS MIDDLE SCHOOLTarget2425 16TH STREETPropertySANTA MONICA, CA 90405

Site 4 of 7 in cluster A

NPDES: Actual: Not reported 143 ft. Npdes Number: Facility Status: Not reported Agency Id: Not reported Region: 4 Regulatory Measure Id: 415864 Order No: Not reported Regulatory Measure Type: Construction Place Id: Not reported WDID: 4 19C361494 Program Type: Not reported Adoption Date Of Regulatory Measure: Not reported Effective Date Of Regulatory Measure: Not reported Expiration Date Of Regulatory Measure: Not reported Termination Date Of Regulatory Measure: 12/2/2013 Discharge Name: Not reported Discharge Address: Not reported **Discharge City:** Not reported **Discharge State:** Not reported Discharge Zip: Not reported RECEIVED DATE: 7/12/2011 PROCESSED DATE: 7/22/2011 STATUS CODE NAME: Terminated STATUS DATE: 4/10/2014 PLACE SIZE: 2.3 PLACE SIZE UNIT: Acres FACILITY CONTACT NAME: Stuart Sam FACILITY CONTACT TITLE: Not reported FACILITY CONTACT PHONE: 310-450-8338 FACILITY CONTACT PHONE EXT: Not reported ssam@smmusd.org FACILITY CONTACT EMAIL: Santa Monica Malibu Unified School District **OPERATOR NAME: OPERATOR ADDRESS:** 2828 4th Street **OPERATOR CITY:** Santa Monica California **OPERATOR STATE:** 90405 **OPERATOR ZIP:** OPERATOR CONTACT NAME: Stuart Sam OPERATOR CONTACT TITLE: Not reported OPERATOR CONTACT PHONE: 310-450-8338 OPERATOR CONTACT PHONE EXT: Not reported **OPERATOR CONTACT EMAIL:** ssam@smmusd.org

NPDES S103957361 N/A

Other

EDR ID Number Database(s) EPA ID Number

JOHN ADAMS MIDDLE SCHOOL (Continued)

OPERATOR TYPE: DEVELOPER NAME: DEVELOPER ADDRESS: **DEVELOPER CITY:** DEVELOPER STATE: DEVELOPER ZIP: DEVELOPER CONTACT NAME: DEVELOPER CONTACT TITLE: CONSTYPE LINEAR UTILITY IND: EMERGENCY PHONE NO: EMERGENCY PHONE EXT: CONSTYPE ABOVE GROUND IND: CONSTYPE BELOW GROUND IND: CONSTYPE CABLE LINE IND: CONSTYPE COMM LINE IND: CONSTYPE COMMERTIAL IND: CONSTYPE ELECTRICAL LINE IND: CONSTYPE GAS LINE IND: CONSTYPE INDUSTRIAL IND: CONSTYPE OTHER DESRIPTION: CONSTYPE OTHER IND: CONSTYPE RECONS IND: CONSTYPE RESIDENTIAL IND: CONSTYPE TRANSPORT IND: CONSTYPE UTILITY DESCRIPTION: CONSTYPE UTILITY IND: CONSTYPE WATER SEWER IND: **DIR DISCHARGE USWATER IND:** RECEIVING WATER NAME: CERTIFIER NAME: CERTIFIER TITLE: CERTIFICATION DATE: PRIMARY SIC: SECONDARY SIC: TERTIARY SIC: Npdes Number: Facility Status: Agency Id: Region: Regulatory Measure Id: Order No: Regulatory Measure Type:

Place Id:

Program Type:

Discharge Name:

Discharge City:

Discharge Zip:

Discharge State:

RECEIVED DATE:

PROCESSED DATE:

Discharge Address:

Adoption Date Of Regulatory Measure:

Effective Date Of Regulatory Measure:

Expiration Date Of Regulatory Measure:

Termination Date Of Regulatory Measure:

WDID:

1634 17th street Santa Monica California 90404 Stuart Sam Not reported Ν Not reported School Modernization Υ Y Not reported Not reported Not reported Not reported Not reported Ν Not reported stuart sam Not reported 12-JUL-11 Not reported Not reported Not reported CAS000002 Terminated 0 4 415864 2009-0009-DWQ Enrollee Not reported 4 19C361494 Construction Not reported 07/22/2011 Not reported 12/02/2013 Santa Monica Malibu Unified School District 2828 4th Street Santa Monica California 90405 Not reported Not reported

Santa Monica Malibu Unified School district

S103957361

Not reported

Not reported

Not reported

Not reported

Not reported

Not reported Not reported Database(s)

EDR ID Number EPA ID Number

JOHN ADAMS MIDDLE SCHOOL (Continued)

STATUS CODE NAME: STATUS DATE: PLACE SIZE: PLACE SIZE UNIT: FACILITY CONTACT NAME: FACILITY CONTACT TITLE: FACILITY CONTACT PHONE: FACILITY CONTACT PHONE EXT: FACILITY CONTACT EMAIL: OPERATOR NAME: OPERATOR ADDRESS: **OPERATOR CITY: OPERATOR STATE:** OPERATOR ZIP: OPERATOR CONTACT NAME: OPERATOR CONTACT TITLE: OPERATOR CONTACT PHONE: OPERATOR CONTACT PHONE EXT: OPERATOR CONTACT EMAIL: OPERATOR TYPE: DEVELOPER NAME: DEVELOPER ADDRESS: **DEVELOPER CITY: DEVELOPER STATE:** DEVELOPER ZIP: DEVELOPER CONTACT NAME: DEVELOPER CONTACT TITLE: CONSTYPE LINEAR UTILITY IND: EMERGENCY PHONE NO: EMERGENCY PHONE EXT: CONSTYPE ABOVE GROUND IND: CONSTYPE BELOW GROUND IND: CONSTYPE CABLE LINE IND: CONSTYPE COMM LINE IND: CONSTYPE COMMERTIAL IND: CONSTYPE ELECTRICAL LINE IND: CONSTYPE GAS LINE IND: CONSTYPE INDUSTRIAL IND: CONSTYPE OTHER DESRIPTION: CONSTYPE OTHER IND: CONSTYPE RECONS IND: CONSTYPE RESIDENTIAL IND: CONSTYPE TRANSPORT IND: CONSTYPE UTILITY DESCRIPTION: CONSTYPE UTILITY IND: CONSTYPE WATER SEWER IND: DIR DISCHARGE USWATER IND: RECEIVING WATER NAME: CERTIFIER NAME: CERTIFIER TITLE: CERTIFICATION DATE: PRIMARY SIC: SECONDARY SIC: TERTIARY SIC:

Not reported Not reported

S103957361

Database(s)

EDR ID Number EPA ID Number

A5 Target Property	CITY OF SANTA MONIC 2425 16TH ST SANTA MONICA, CA 90	-	HAZNET	S113021036 N/A
	Site 5 of 7 in cluster A			
Actual: 143 ft.	Site 5 of 7 in cluster A HAZNET: envid: Year: GEPAID: Contact: Telephone: Mailing Name: Mailing Address: Mailing City,St,Zip: Gen County: TSD EPA ID: TSD COUNTY: Waste Category: Disposal Method: Tons: Cat Decode: Method Decode: Facility County: envid: Year: GEPAID: Contact: Telephone: Mailing Name: Mailing Address: Mailing Address: Mailing City,St,Zip: Gen County: TSD EPA ID: TSD EPA ID: TSD County: Waste Category: Disposal Method: Tons: Cat Decode:	S113021036 1996 CAH777000800 CITY OF SANTA MONICA 3104508338 Not reported ENVIRONMENTAL PROGRAMS SANTA MONICA, CA 904010000 Not reported OHD083377010 Not reported Household waste Not reported Los Angeles S113021036 1996 CAH777000800 CITY OF SANTA MONICA 3104508338 Not reported ENVIRONMENTAL PROGRAMS SANTA MONICA, CA 904010000 Not reported ENVIRONMENTAL PROGRAMS SANTA MONICA, CA 904010000 Not reported OHD083377010 Not reported Household waste Invalid Code 6.5246 Not reported		
	Method Decode: Facility County:	Not reported Los Angeles		

A6JOHN ADAMS MIDDLE SCHOOLTarget2425 16TH STPropertySANTA MONICA, CA 90405

Site 6 of 7 in cluster A

Actual:	HAZNET:	
143 ft.	envid:	S113121609
	Year:	2014
	GEPAID:	CAL000258029
	Contact:	TERRY KAMIBAYASHI
	Telephone:	3104508338
	Mailing Name:	Not reported
	Mailing Address:	1651 16TH ST
	Mailing City,St,Zip:	SANTA MONICA, CA 904043801
	Gen County:	Los Angeles
	TSD EPA ID:	CAD009007626

HAZNET S113121609 N/A

Database(s) E

EDR ID Number EPA ID Number

S113121609

JOHN ADAMS MIDDLE SCHOOL (Continued)

IN ADAMIS MIDDLE 3	CHOOL (Continued)
TSD County: Waste Category: Disposal Method:	Los Angeles Asbestos containing waste Landfill Or Surface Impoundment That Will Be Closed As Landfill(To Include On-Site Treatment And/Or Stabilization)
Tons: Cat Decode: Method Decode: Facility County:	5.03 Not reported Not reported Los Angeles
envid: Year: GEPAID: Contact: Telephone: Mailing Name: Mailing Address: Mailing City,St,Zip: Gen County: TSD EPA ID: TSD County: Waste Category: Disposal Method: Tons: Cat Decode: Method Decode: Facility County:	S113121609 2013 CAL000258029 Terry Kamibayashi 3104508338 Not reported 1651 16TH ST SANTA MONICA, CA 904043801 Los Angeles AZC950823111 99 Not reported Landfill Or Surface Impoundment That Will Be Closed As Landfill(To Include On-Site Treatment And/Or Stabilization) 0.4 Not reported Not reported Not reported Not reported
envid: Year: GEPAID: Contact: Telephone: Mailing Name: Mailing Address: Mailing City,St,Zip: Gen County: TSD EPA ID: TSD County: Waste Category: Disposal Method: Tons: Cat Decode: Method Decode: Facility County:	S113121609 2012 CAL000258029 Not reported 000000000 Not reported 1651 16TH ST SANTA MONICA, CA 904043801 Los Angeles AZC950823111 99 Not reported Landfill Or Surface Impoundment That Will Be Closed As Landfill(To Include On-Site Treatment And/Or Stabilization) 4.4 Not reported Not reported Los Angeles
envid: Year: GEPAID: Contact: Telephone: Mailing Name: Mailing Address: Mailing City,St,Zip: Gen County: TSD EPA ID:	S113121609 2012 CAL000258029 Not reported 000000000 Not reported 1651 16TH ST SANTA MONICA, CA 904043801 Los Angeles AZC950823111

Database(s)

EDR ID Number EPA ID Number

JOHN ADAMS MIDDLE SCHOOL (Continued)

S113121609

envid:S113121609Year:2011GEPAID:CAL000258029Contact:T KAMIBAYASHI MGR MAINT&CONST.Telephone:3104508338Mailing Name:Not reportedMailing Address:1651 16TH STMailing City,St,Zip:SANTA MONICA, CA 904040000Gen County:Not reportedTSD EPA ID:AZC950823111TSD County:Not reportedWaste Category:Asbestos containing wasteDisposal Method:Landfill Or Surface Impoundment That Will Be Closed As Landfill(To Include On-Site Treatment And/Or Stabilization)Tons:108Cat Decode:Not reportedMethod Decode:Not reportedFacility County:Los Angeles	TSD County: Waste Category: Disposal Method: Tons: Cat Decode: Method Decode: Facility County:	99 Not reported Landfill Or Surface Impoundment That Will Be Closed As Landfill(To Include On-Site Treatment And/Or Stabilization) 4.214 Not reported Not reported Los Angeles
GEPAID:CAL000258029Contact:T KAMIBAYASHI MGR MAINT&CONST.Telephone:3104508338Mailing Name:Not reportedMailing Address:1651 16TH STMailing City,St,Zip:SANTA MONICA, CA 904040000Gen County:Not reportedTSD EPA ID:AZC950823111TSD County:Not reportedWaste Category:Asbestos containing wasteDisposal Method:Landfill Or Surface Impoundment That Will Be Closed As Landfill(To Include On-Site Treatment And/Or Stabilization)Tons:108Cat Decode:Not reportedMethod Decode:Not reported	envid:	S113121609
Contact:T KAMIBAYASHI MGR MAINT&CONST.Telephone:3104508338Mailing Name:Not reportedMailing Address:1651 16TH STMailing City,St,Zip:SANTA MONICA, CA 904040000Gen County:Not reportedTSD EPA ID:AZC950823111TSD County:Not reportedWaste Category:Asbestos containing wasteDisposal Method:Landfill Or Surface Impoundment That Will Be Closed As Landfill(To Include On-Site Treatment And/Or Stabilization)Tons:108Cat Decode:Not reportedMethod Decode:Not reported	Year:	2011
Telephone:3104508338Mailing Name:Not reportedMailing Address:1651 16TH STMailing City,St,Zip:SANTA MONICA, CA 904040000Gen County:Not reportedTSD EPA ID:AZC950823111TSD County:Not reportedWaste Category:Asbestos containing wasteDisposal Method:Landfill Or Surface Impoundment That Will Be Closed As Landfill(To Include On-Site Treatment And/Or Stabilization)Tons:108Cat Decode:Not reportedMethod Decode:Not reported	GEPAID:	CAL000258029
Mailing Name:Not reportedMailing Address:1651 16TH STMailing City,St,Zip:SANTA MONICA, CA 904040000Gen County:Not reportedTSD EPA ID:AZC950823111TSD County:Not reportedWaste Category:Asbestos containing wasteDisposal Method:Landfill Or Surface Impoundment That Will Be Closed As Landfill(To Include On-Site Treatment And/Or Stabilization)Tons:108Cat Decode:Not reportedMethod Decode:Not reported	Contact:	T KAMIBAYASHI MGR MAINT&CONST.
Mailing Address:1651 16TH STMailing City,St,Zip:SANTA MONICA, CA 904040000Gen County:Not reportedTSD EPA ID:AZC950823111TSD County:Not reportedWaste Category:Asbestos containing wasteDisposal Method:Landfill Or Surface Impoundment That Will Be Closed As Landfill(To Include On-Site Treatment And/Or Stabilization)Tons:108Cat Decode:Not reportedMethod Decode:Not reported	Telephone:	3104508338
Mailing City,St,Zip:SANTA MONICA, CA 904040000Gen County:Not reportedTSD EPA ID:AZC950823111TSD County:Not reportedWaste Category:Asbestos containing wasteDisposal Method:Landfill Or Surface Impoundment That Will Be Closed As Landfill(To Include On-Site Treatment And/Or Stabilization)Tons:108Cat Decode:Not reportedMethod Decode:Not reported	Mailing Name:	Not reported
Gen County:Not reportedTSD EPA ID:AZC950823111TSD County:Not reportedWaste Category:Asbestos containing wasteDisposal Method:Landfill Or Surface Impoundment That Will Be Closed As Landfill(To Include On-Site Treatment And/Or Stabilization)Tons:108Cat Decode:Not reportedMethod Decode:Not reported	Mailing Address:	1651 16TH ST
TSD EPA ID: AZC950823111 TSD County: Not reported Waste Category: Asbestos containing waste Disposal Method: Landfill Or Surface Impoundment That Will Be Closed As Landfill(To Include On-Site Treatment And/Or Stabilization) Tons: 108 Cat Decode: Not reported Method Decode: Not reported	Mailing City,St,Zip:	SANTA MONICA, CA 904040000
TSD County: Not reported Waste Category: Asbestos containing waste Disposal Method: Landfill Or Surface Impoundment That Will Be Closed As Landfill(To Include On-Site Treatment And/Or Stabilization) Tons: 108 Cat Decode: Not reported Method Decode: Not reported	Gen County:	Not reported
Waste Category: Asbestos containing waste Disposal Method: Landfill Or Surface Impoundment That Will Be Closed As Landfill(To Include On-Site Treatment And/Or Stabilization) Tons: 108 Cat Decode: Not reported Method Decode: Not reported	TSD EPA ID:	AZC950823111
Disposal Method:Landfill Or Surface Impoundment That Will Be Closed As Landfill(To Include On-Site Treatment And/Or Stabilization)Tons:108Cat Decode:Not reportedMethod Decode:Not reported		Not reported
Include On-Site Treatment And/Or Stabilization)Tons:108Cat Decode:Not reportedMethod Decode:Not reported		5
Tons:108Cat Decode:Not reportedMethod Decode:Not reported	Disposal Method:	
Cat Decode: Not reported Method Decode: Not reported		,
Method Decode: Not reported		
•		•
Facility County: Los Angeles		•
	Facility County:	Los Angeles

<u>Click this hyperlink</u> while viewing on your computer to access 8 additional CA_HAZNET: record(s) in the EDR Site Report.

A7SANTA MONICA-MALIBU USD/JOHN ADAMS MIDDLTarget2425 16TH STREETPropertySANTA MONICA, CA 90405

Site 7 of 7 in cluster A

Actual:	HAZNET:	
143 ft.	envid:	S112912442
	Year:	2007
	GEPAID:	CAC002325513
	Contact:	BILLIE HARGER/ADMIN ASST TO
	Telephone:	3104508338
	Mailing Name:	Not reported
	Mailing Address:	1651 16TH STREET
	Mailing City, St, Zip:	SANTA MONICA, CA 904040000
	Gen County:	Not reported
	TSD EPA ID:	NVT330010000
	TSD County:	Not reported
	Waste Category:	Other inorganic solid waste
	Disposal Method:	Landfill Or Surface Impoundment That Will Be Closed As Landfill(To
		Include On-Site Treatment And/Or Stabilization)
	Tons:	0.2
	Cat Decode:	Not reported
	Method Decode:	Not reported
	Facility County:	Los Angeles
	Cat Decode: Method Decode:	0.2 Not reported Not reported

HAZNET S112912442

N/A

Map ID		MAP FINDINGS
Direction Distance Elevation	Site	EDR ID Number Database(s) EPA ID Number
B8 SSE < 1/8 0.008 mi. 42 ft.	PLATT SIMON 2586 W 16TH ST LOS ANGELES, CA Site 1 of 9 in cluster B	EDR Hist Cleaner 1009185613 N/A
Relative: Lower	EDR Hist Cleaner	
Actual: 139 ft.	Year: Name: 1924 PLATT SIMON	Type: CLOTHES CLEANERS PRESSERS AND DYERS
B9 South < 1/8 0.008 mi.	BELL G C 2575 W 16TH ST LOS ANGELES, CA	EDR Hist Auto 1009079290 N/A
42 ft.	Site 2 of 9 in cluster B	
Relative: Lower	EDR Hist Auto	
Actual: 139 ft.	Year: Name: 1924 BELL G C	Type: AUTOMOBILE SERVICE STATIONS
B10 SSE < 1/8 0.016 mi.	YOUR LAUNDRY 1616 OCEAN PARK BLVD SANTA MONICA, CA	EDR Hist Cleaner 1009144877 N/A
86 ft.	Site 3 of 9 in cluster B	
Relative: Lower	EDR Hist Cleaner	
Actual: 138 ft.	Year: Name: 1954 YOUR LAUNDRY 1954 YOUR LAUNDRY 1987 STAR LAUNDROMAT	Type: LAUNDRIES LAUNDRIES Laundry And Garment Services, NEC
11 SE < 1/8 0.019 mi. 102 ft.	MEE KONG LAUNDRY 1632 OCEAN PARK BLVD SANTA MONICA, CA	EDR Hist Cleaner 1009144054 N/A
Relative: Lower	EDR Hist Cleaner	
Actual: 139 ft.	Year: Name: 1954 MEE KONG LAUNDRY 1954 MEE KONG LAUNDRY	Type: LAUNDRIES LAUNDRIES

Database(s)

EDR ID Number EPA ID Number

B12 SSE < 1/8 0.020 mi.	MODEL CLEANERS 1618 OCEAN PARK BLVD SANTA MONICA, CA 90405	RCR	A-SQG FINDS ECHO EMI	1000203446 CAD981634322
103 ft.	Site 4 of 9 in cluster B			
Relative: Lower Actual: 138 ft.	RCRA-SQG: Date form received by agency Facility name: Facility address: EPA ID: Mailing address: Contact: Contact address: Contact address: Contact country: Contact telephone: Contact telephone: Contact email: EPA Region: Classification: Description:	MODEL CLEANERS 1618 OCEAN PARK BLVD SANTA MONICA, CA 90405 CAD981634322 OCEAN PARK BLVD SANTA MONICA, CA 90405 Not reported Not reported Not reported US Not reported US Not reported Not reported O9 Small Small Quantity Generator Handler: generates more than 100 and less than 1000 kg of haza waste during any calendar month and accumulates less than 600 hazardous waste at any time; or generates 100 kg or less of haza waste during any calendar month, and accumulates more than 1	00 kg of ardous	
	Owner/Operator Summary: Owner/operator name: Owner/operator address: Owner/operator country: Owner/operator telephone: Legal status: Owner/Operator Type: Owner/Op start date: Owner/Op end date:	hazardous waste at any time KUHARIK KAMBAN NOT REQUIRED NOT REQUIRED, ME 99999 Not reported (415) 555-1212 Private Owner Not reported Not reported Not reported		
	Owner/operator name: Owner/operator address: Owner/operator country: Owner/operator telephone: Legal status: Owner/Operator Type: Owner/Op start date: Owner/Op end date: Handler Activities Summary: U.S. importer of hazardous was Mixed waste (haz. and radioa Recycler of hazardous waste Transporter of hazardous was Treater, storer or disposer of Underground injection activity On-site burner exemption: Furnace exemption:	ctive): No No ste: No HW: No		

Database(s)

EDR ID Number EPA ID Number

1000203446

MODEL CLEANERS (Continued)

Used oil fuel burner:	No
Used oil processor:	No
User oil refiner:	No
Used oil fuel marketer to burner:	No
Used oil Specification marketer:	No
Used oil transfer facility:	No
Used oil transporter:	No

Violation Status:

FINDS:

Registry ID:

110002732099

No violations found

Environmental Interest/Information System

RCRAInfo is a national information system that supports the Resource Conservation and Recovery Act (RCRA) program through the tracking of events and activities related to facilities that generate, transport, and treat, store, or dispose of hazardous waste. RCRAInfo allows RCRA program staff to track the notification, permit, compliance, and corrective action activities required under RCRA.

<u>Click this hyperlink</u> while viewing on your computer to access additional FINDS: detail in the EDR Site Report.

ECHO:

Envid:	1000203446
Registry ID:	110002732099
DFR URL:	http://echo.epa.gov/detailed-facility-report?fid=110002732099

EMI:

Year:	1987			
County Code:	19			
Air Basin:	SC			
Facility ID:	54873			
Air District Name:	SC			
SIC Code:	7216			
Air District Name:	SOUTH COAST AQMD			
Community Health Air Pollution Info System:	Not reported			
Consolidated Emission Reporting Rule:	Not reported			
Total Organic Hydrocarbon Gases Tons/Yr:	2			
Reactive Organic Gases Tons/Yr:	0			
Carbon Monoxide Emissions Tons/Yr:	0			
NOX - Oxides of Nitrogen Tons/Yr:	0			
SOX - Oxides of Sulphur Tons/Yr:	0			
Particulate Matter Tons/Yr:	0			
Part. Matter 10 Micrometers and Smllr Tons/Yr:0				

1954

1954

MC NINCH DALLAS W

MC NINCH DALLAS W

MAP FINDINGS

Database(s)

EDR ID Number EPA ID Number

B13 SSE < 1/8 0.020 mi.	MODEL CLEANERS 1618 OCEAN PARK BLVD SANTA MONICA, CA	EDR Hist Cleaner 1009144104 N/A
103 ft.	Site 5 of 9 in cluster B	
Relative: Lower	EDR Hist Cleaner	
	Year: Name:	Туре:
Actual:	1948 CLARK K J	CLOTHES PRESSERS AND CLEANERS
138 ft.	1948 CLARK K J	CLOTHES PRESSERS AND CLEANERS
	1954 MODEL CLEANERS	CLEANERS AND DYERS
	1954 MODEL CLEANERS	CLEANERS AND DYERS
	1969 MODEL CLEANERS	Drycleaning Plants, Except Rugs
	1971 MODEL CLEANERS	Drycleaning Plants, Except Rugs
	1972 MODEL CLEANERS	Drycleaning Plants, Except Rugs
	1973 MODEL CLEANERS	Drycleaning Plants, Except Rugs
	1974 MODEL CLEANERS	Drycleaning Plants, Except Rugs
	1975 MODEL CLEANERS	Drycleaning Plants, Except Rugs
	1976 MODEL CLEANERS	Drycleaning Plants, Except Rugs
	1977 MODEL CLEANERS	Drycleaning Plants, Except Rugs
	1978 MODEL CLEANERS	Drycleaning Plants, Except Rugs
	1979 MODEL CLEANERS 1980 MODEL CLEANERS	Drycleaning Plants, Except Rugs
		Drycleaning Plants, Except Rugs
	1982 MODEL CLEANERS 1983 MODEL CLEANERS	Drycleaning Plants, Except Rugs Drycleaning Plants, Except Rugs
	1985 MODEL CLEANERS	Drycleaning Plants, Except Rugs
	1986 MODEL CLEANERS	Drycleaning Plants, Except Rugs
	1987 MODEL CLEANERS	Drycleaning Plants, Except Rugs
	1988 MODEL CLEANERS	Drycleaning Plants, Except Rugs
	1989 MODEL CLEANERS	Drycleaning Plants, Except Rugs
	1990 MODEL CLEANERS	Drycleaning Plants, Except Rugs
	1991 MODEL CLEANERS	Drycleaning Plants, Except Rugs
	1992 MODEL CLEANERS	Drycleaning Plants, Except Rugs
	1993 MODEL CLEANERS	Drycleaning Plants, Except Rugs
	2004 MODEL CLEANERS	Drycleaning Plants, Except Rugs
	2005 MODEL CLEANERS	Drycleaning Plants, Except Rugs
	2006 MODEL CLEANERS	Drycleaning Plants, Except Rugs
	2007 MODEL CLEANERS	Drycleaning Plants, Except Rugs
	2008 MODEL CLEANERS	Drycleaning Plants, Except Rugs
C14 ESE < 1/8	MC NINCH DALLAS W 1703 OCEAN PARK BLVD SANTA MONICA, CA	EDR Hist Auto 1009018711 N/A
0.023 mi. 121 ft.	Site 1 of 4 in cluster C	
Datat	EDR Hist Auto	
Relative: Lower		
	Year: Name:	Туре:
Actual:	1948 MC NINCH D W	GASOLINE AND OIL SERVICE STATIONS
141 ft.	1948 MC NINCH DALLAS W	GASOLINE AND OIL SERVICE STATIONS

GASOLINE STATIONS GASOLINE STATIONS

Map ID Direction		MAP FINDINGS		
Distance				EDR ID Number
Elevation	Site		Database(s)	EPA ID Number

ſ

B15 South < 1/8 0.028 mi.	SPICER R A SERVICE STATION 1523 OCEAN PARK BLVD SANTA MONICA, CA	EDR Hist Auto 1009019071 N/A
146 ft.	Site 6 of 9 in cluster B	
Relative: Lower	EDR Hist Auto	
Actual: 138 ft.	Year: Name: 1948 DUNN J H 1948 DUNN J H 1954 SPICER R A SERVICE STATION 1954 SPICER R A SERVICE STATION 1969 PATRICK JAMES	Type: GASOLINE AND OIL SERVICE STATIONS GASOLINE AND OIL SERVICE STATIONS GASOLINE STATIONS GASOLINE STATIONS Gasoline Service Stations
B16 South < 1/8 0.039 mi.	VERIZON CALIFORNIA INC. 1515 OCEAN PARK BLVD SANTA MONICA, CA 90405	SWEEPS UST S101585082 CA FID UST N/A HAZNET
205 ft.	Site 7 of 9 in cluster B	
Relative:	SWEEPS UST:	

Relative:	SWEEPS UST:	
Lower	Status:	Active
	Comp Number:	60
Actual:	Number:	1
138 ft.	Board Of Equalization:	44-007526
	Referral Date:	07-02-92
	Action Date:	07-02-92
	Created Date:	01-12-90
	Owner Tank Id:	1
	SWRCB Tank Id:	19-033-000060-000001
	Tank Status:	A
	Capacity:	4000
	Active Date:	07-02-92
	Tank Use:	M.V. FUEL
	STG:	Р
	Content:	DIESEL
	Number Of Tanks:	1

CA FID UST:

Facility ID:	19019385
Regulated By:	UTNKA
Regulated ID:	CAD980890
Cortese Code:	Not reported
SIC Code:	Not reported
Facility Phone:	2134500009
Mail To:	Not reported
Mailing Address:	P.O. BOX
Mailing Address 2:	Not reported
Mailing City,St,Zip:	SANTA MONICA 90401
Contact:	Not reported
Contact Phone:	Not reported
DUNs Number:	Not reported
NPDES Number:	Not reported
EPA ID:	Not reported
Comments:	Not reported
Status:	Active

Database(s)

EDR ID Number EPA ID Number

VERIZON CALIFORNIA INC. (Continued)

HAZNET: S101585082 envid: Year: 2015 GEPAID: CAC002837808 Contact: MASOOD CHOUDHURY Telephone: 9096205962 Mailing Name: Not reported Mailing Address: PO BOX 725 Mailing City, St, Zip: CHINO, CA 917080725 Gen County: Los Angeles CAD028409019 TSD EPA ID: TSD County: Los Angeles Waste Category: Other organic solids **Disposal Method:** Storage, Bulking, And/Or Transfer Off Site--No Treatment/Reovery (H010-H129) Or (H131-H135) 0.04 Tons: Cat Decode: Other organic solids Method Decode: Storage, Bulking, And/Or Transfer Off Site--No Treatment/Reovery (H010-H129) Or (H131-H135) Facility County: Los Angeles envid: S101585082 Year: 2015 CAC002837808 GEPAID: MASOOD CHOUDHURY Contact: 9096205962 Telephone: Mailing Name: Not reported Mailing Address: **PO BOX 725** CHINO, CA 917080725 Mailing City, St, Zip: Gen County: Los Angeles TSD EPA ID: CAD028409019 TSD County: Los Angeles Waste Category: Hydrocarbon solvents (benzene, hexane, Stoddard, Etc.) Storage, Bulking, And/Or Transfer Off Site--No Treatment/Reovery **Disposal Method:** (H010-H129) Or (H131-H135) Tons: 0.22935 Cat Decode: Hydrocarbon solvents (benzene, hexane, Stoddard, Etc.) Method Decode: Storage, Bulking, And/Or Transfer Off Site--No Treatment/Reovery (H010-H129) Or (H131-H135) Facility County: Los Angeles envid: S101585082 Year: 2015 CAC002837808 GEPAID: Contact: MASOOD CHOUDHURY Telephone: 9096205962 Mailing Name: Not reported PO BOX 725 Mailing Address: Mailing City, St, Zip: CHINO, CA 917080725 Gen County: Los Angeles TSD EPA ID: CAD028409019 TSD County: Los Angeles Waste Category: Unspecified oil-containing waste Storage, Bulking, And/Or Transfer Off Site--No Treatment/Reovery **Disposal Method:** (H010-H129) Or (H131-H135) Tons: 0.22935 Cat Decode: Unspecified oil-containing waste

Map ID Direction			MAP F	INDINGS		
Distance Elevation	Site				Database(s)	EDR ID Number EPA ID Number
	Method	(H01		nsfer Off SiteNo Treatment/Reove)	ry	S101585082
B17 South < 1/8 0.039 mi. 205 ft.	1515 OCEAN	CALIFORNIA INC.: N PARK BLVD NICA, CA 90405 n cluster B	SUNSET CO		UST	U004262848 N/A
Relative: Lower Actual: 138 ft.	UST: Facility Permitti Latitude Longitu	ing Agency: e:	90-1143.01 Santa Monica Fire I 34.01121 -118.4691	Department		
C18 ESE < 1/8 0.039 mi. 206 ft.	1706 OCEAN	. CSTM QLTY DRF N PARK BLVD NCA, CA 90405 n cluster C	ΡRΥ	E	DR Hist Cleaner	1009144541 N/A
Relative: Lower	EDR Hist			-		
Actual: 140 ft.	Year: 1948 1948 1954 1954 1954 1957 1977 1978 1979 1980 1982 1983 1985 1986 1987 1988 1989 1990 1991 1992 1993 1994 1995 1996 1997 1998 1999 2000 2001 2002 2003 2004	PARIS BELL CT C PARIS BELL CST PARIS BELL CST PARIS BELL CST	ANERS ANERS ANERS QUALITY DRPY SV QULTY DRAPERY SV M QLTY DRAPERY SV M QLTY DRPERY SV M QLTY DRPERY M QLTY DRPRY M QLTY DRPRY	Type: CLOTHES PRESSERS AND C CLOTHES PRESSERS AND C CLEANERS AND DYERS CLEANERS AND DYERS Power Laundries, Family And Power Laundries, Family And Power Laundries, Family And Power Laundries, Family And Drycleaning Plants, Except Ru Drycleaning Plants, Except Ru	CLEANERS Commercial Commercial Commercial Commercial gs gs gs gs gs gs gs gs gs gs gs gs gs	

Database(s)

EDR ID Number EPA ID Number

1009144541

PARIS BELL CSTM QLTY DRPRY (Continued)

2005	PARIS BELL CSTM QLTY DRPRY
2006	PARIS BELL CSTM QLTY DRPRY
2007	PARIS BELL CSTM QLTY DRPRY
2008	PARIS BELL CSTM QLTY DRPRY
2009	PARIS BELL CSTM QLTY DRPRY
2010	PARIS BELL CSTM QLTY DRPRY

Drycleaning Plants, Except Rugs, NEC Drycleaning Plants, Except Rugs, NEC

C19 ESE < 1/8 0 039 mi	PARTS BELL CLEANERS / I & I 1706 OCEAN PARK BLVD SANTA MONICA, CA 90405	INVESTMENTS	DRYCLEANERS EMI Notify 65	S100177942 N/A
206 ft.	Site 3 of 4 in cluster C			
ESE < 1/8 0.039 mi.	1706 OCEAN PARK BLVD SANTA MONICA, CA 90405	CAL000311021 81232 Drycleaning and Laundry Services (except Coin-Oper 7211 Power Laundries, Family and Commercial 08/29/2006 No 06/30/2007 Not reported MIN SUNG LEE 1706 OCEAN PARK BLVD Not reported 3104522341 MIN SUNG LEE 1706 OCEAN PARK BLVD Not reported 3104522341 Not reported 3104522341 Not reported 1706 OCEAN PARK BLVD Not reported 3104522341 Not reported 3104522341 Not reported 3104522341 Not reported 3104522341 Not reported 3104522341 Not reported 3104522341 Not reported 32 CAD981622152 81232 Drycleaning and Laundry Services (except Coin-Oper 7211 Power Laundries, Family and Commercial 07/03/1987 No 07/05/2007	EMI Notify 65	
	Facility Addr2: Owner Name: Owner Address: Owner Address 2: Owner Telephone: Contact Name:	Not reported YEON HWI HWANG 1706 OCEAN PARK BLVD Not reported 8183537230 YEON HWI HWANG		
	Contact Address: Contact Address 2: Contact Telephone: Mailing Name:	1706 OCEAN PARK BLVD Not reported 3104522341 Not reported		

Database(s)

EDR ID Number **EPA ID Number**

PARTS BELL CLEANERS / I & I INVESTMENTS (Continued)

1706 OCEAN PARK BLVD
Not reported
SANTA MONICA
CA
904050000
Not reported
3

EMI:

Year:	1987
County Code:	19
Air Basin:	SC
Facility ID:	20660
Air District Name:	SC
SIC Code:	7216
Air District Name:	SOUTH COAST AQMD
Community Health Air Pollution Info System:	Not reported
Consolidated Emission Reporting Rule:	Not reported
Total Organic Hydrocarbon Gases Tons/Yr:	0
Reactive Organic Gases Tons/Yr:	0
Carbon Monoxide Emissions Tons/Yr:	0
NOX - Oxides of Nitrogen Tons/Yr:	0
SOX - Oxides of Sulphur Tons/Yr:	0
Particulate Matter Tons/Yr:	0
Part. Matter 10 Micrometers and Smllr Tons/Y	′r:0

I AND I INVESTMENTS LLC 1706 OCEAN PARK BLVD SANTA MONICA, CA 90405

SANTA MONICA, CA 90405

SANTA MONICA, CA 90405

JERRYGREEN2@HOTMAIL.COM

CAD981622152

1204 OZONE AVE

CORY ROTHROCK

1204 OZONE AVE

310-392-0454

US

09

Private

NOTIFY 65:

Not reported
Not reported

C20 I AND I INVESTMENTS LLC

1706 OCEAN PARK BLVD ESE

< 1/8	SANTA MONICA, CA 90405	
0.039 mi. 206 ft.	Site 4 of 4 in cluster C	
Relative:	RCRA NonGen / NLR:	
Lower	Date form received by	agency:07/12/2007
	Facility name:	I AND I INVE
Actual:	Facility address:	1706 OCEA
140 ft.	-	SANTA MOI
	EPA ID:	CAD981622

Contact:

Mailing address:

Contact address:

Contact country:

Contact email:

EPA Region:

Land type:

Contact telephone:

RCRA NonGen / NLR 1000261936 FINDS CAD981622152 ECHO

S100177942

EDR ID Number Database(s) EPA ID Number

ΙA

AND I INVESTMENTS LLC (Co Classification:	Non-Generator
Description:	Handler: Non-Generators do not presently generate hazardous waste
Owner/Operator Summary:	
Owner/operator name:	I AND I INVESTMENTS LLC
Owner/operator address:	Not reported
	Not reported
Owner/operator country:	Not reported
Owner/operator telephone:	Not reported
Legal status:	Private
Owner/Operator Type:	Operator
Owner/Op start date:	05/12/2007
Owner/Op end date:	Not reported
Owner/operator name:	I AND I INVESTMENTS LLC
Owner/operator address:	1204 OZONE AVE
	SANTA MONICA, CA 90405
Owner/operator country:	US
Owner/operator telephone:	Not reported
Legal status:	Private
Owner/Operator Type:	Owner
Owner/Op start date:	01/01/1971
Owner/Op end date:	Not reported
Handler Activities Summary:	
U.S. importer of hazardous w	vaste: No
Mixed waste (haz. and radioa	active): No
Recycler of hazardous waste	e: No
Transporter of hazardous wa	iste: No
Treater, storer or disposer of	HW: No
Underground injection activity	y: No
On-site burner exemption:	No
Furnace exemption:	No
Used oil fuel burner:	No
Used oil processor:	No
User oil refiner:	No
Used oil fuel marketer to bur	
Used oil Specification marke	
Used oil transfer facility:	No
Used oil transporter:	No
Historical Generators:	
Date form received by agence	
Site name:	I AND I INVESTMENTS LLC
Classification:	Small Quantity Generator
. Waste code:	F002
. Waste name:	THE FOLLOWING SPENT HALOGENATED SOLVENTS: TETRACHLOROETHYLENE,
	METHYLENE CHLORIDE, TRICHLOROETHYLENE, 1,1,1-TRICHLOROETHANE,
	CHLOROBENZENE, 1,1,2-TRICHLORO-1,2,2-TRIFLUOROETHANE,
	ORTHO-DICHLOROBENZENE, TRICHLOROFLUOROMETHANE, AND 1,1,2,
	TRICHLOROETHANE; ALL SPENT SOLVENT MIXTURES/BLENDS CONTAINING, BEFORE USE, A TOTAL OF TEN PERCENT OR MORE (BY VOLUME) OF ONE OR MORE OF THE
	ABOVE HALOGENATED SOLVENTS OR THOSE SOLVENTS LISTED IN F001, F004, AND
	F005; AND STILL BOTTOMS FROM THE RECOVERY OF THESE SPENT SOLVENTS AND
	Provide and still both of the Recovery of these spent solvents and

SPENT SOLVENT MIXTURES.

MAP FINDINGS

Database(s)

EDR ID Number EPA ID Number

	I AND I INVESTMENTS LLC (Continued)				
	Date form received by age Site name: Classification:	ncy: 09/01/1996 PARIS BELL CLE Small Quantity Ge	-		
	Date form received by ager Site name: Classification:	ncy: 12/27/1986 PARIS BELL CLE Small Quantity Ge			
	Violation Status:	No violations foun	d		
	Evaluation Action Summary: Evaluation date: Evaluation: Area of violation: Date achieved compliance: Evaluation lead agency: FINDS:	Not reported	ALUATION INSPECTION ON-SITE		
Registry ID: 110002727318					
	Environmental Interest/Information System RCRAInfo is a national information system that supports the Resource Conservation and Recovery Act (RCRA) program through the tracking of events and activities related to facilities that generate, transport, and treat, store, or dispose of hazardous waste. RCRAInfo allows RCRA program staff to track the notification, permit, compliance, and corrective action activities required under RCRA.				
<u>Click this hyperlink</u> while viewing on your computer to access additional FINDS: detail in the EDR Site Report.					
	ECHO: Envid: Registry ID: DFR URL:				
B21 South < 1/8 0.045 mi.	CHEM DRY OF SANTA MONIC 1501 OCEAN PARK BLVD SANTA MONICA, CA 90405	A	EDR Hist Cleaner	1018524367 N/A	
235 ft.	Site 9 of 9 in cluster B				
Relative: Lower	EDR Hist Cleaner		Tura		
Actual: 138 ft.	Year: Name: 2007 CHEM DRY OF S/ 2008 CHEM DRY OF S/ 2009 CHEM DRY OF S/ 2010 CHEM DRY OF S/	NTA MONICA NTA MONICA	Type: Carpet And Upholstery Cleaning On Customer I Carpet And Upholstery Cleaning On Customer I Carpet And Upholstery Cleaning On Customer I Carpet And Upholstery Cleaning On Customer I	Premises Premises	

Map ID		MAP FINDI	VGS			
Direction Distance Elevation	Site			Database(s)	EDR ID Number EPA ID Number	
D22 East < 1/8	LLOYD B M 1734 OCEAN PARK BLVD SANTA MONICA, CA			EDR Hist Cleaner	1009145743 N/A	
0.078 mi. 410 ft.	Site 1 of 4 in cluster D					
Relative:	EDR Hist Cleaner					
Lower	Year: Name:		Туре:			
Actual: 141 ft.	1948 LLOYD B M 1948 LLOYD B M 1954 LLOYD S OF SANTA 1954 LLOYD S OF SANTA	MONICA	CLOTHES PRESSERS A CLOTHES PRESSERS A CLEANERS AND DYERS CLEANERS AND DYERS	ND CLEANERS		
23 NW < 1/8 0.080 mi. 424 ft.	CITY OF SANTA MONICA 2225 16TH ST SANTA MONICA, CA 90405			RCRA-SQG	1009398215 CAR000171942	
Relative:	RCRA-SQG: Date form received by agence	1:03/03/2006				
Lower	Facility name:	CITY OF SANTA MONIC	A			
Actual: 142 ft.	Facility address:	2225 16TH ST SANTA MONICA, CA 90405				
	EPA ID: Mailing address:	CAR000171942 200 SANTA MONICA PIER STE C SANTA MONICA, CA 90401				
	Contact:	JAMES F CONWAY				
	Contact address:	200 SANTA MONICA PIE SANTA MONICA, CA 904				
	Contact country: Contact telephone:	US 310-458-8916				
	Telephone ext.:	2				
	Contact email: EPA Region:	Not reported 09				
	Classification: Description:	Small Small Quantity Ger Handler: generates more waste during any calenda hazardous waste at any t waste during any calenda hazardous waste at any t	than 100 and less than 1 ir month and accumulates ime; or generates 100 kg ir month, and accumulate	s less than 6000 kg of or less of hazardous		
	Owner/Operator Summary:		•			
	Owner/operator name: Owner/operator address:	CITY OF SANTA MONIC Not reported	A			
	Owner/operator country:	Not reported US				
	Owner/operator telephone:	Not reported				
	Legal status:	Municipal				
	Owner/Operator Type: Owner/Op start date:	Owner 01/01/2002				
	Owner/Op end date:	Not reported				
	Owner/operator name:	CITY OF SANTA MONIC	A			
	Owner/operator address:	Not reported				
	Owner/operator country:	Not reported US				

1954

1982

KRAVETT ALEX ASSOCIATED SERVICE

CURTS CHEVRON

MAP FINDINGS

Database(s)

EDR ID Number EPA ID Number

	CITY OF SANTA MONICA (Continued)			100939821	
	Owner/operator telephone:	Not reported			
	Legal status:	Municipal			
	Owner/Operator Type:	Operator			
	Owner/Op start date:	12/01/2002			
	Owner/Op end date:	Not reported			
	Handler Activities Summary: U.S. importer of hazardous wa	voto: No			
	•				
	Mixed waste (haz. and radioad Recycler of hazardous waste:	ctive): No No			
	Transporter of hazardous waste.				
	Treater, storer or disposer of h				
	Underground injection activity:				
	On-site burner exemption:	No			
	Furnace exemption:	No			
	Used oil fuel burner:	No			
	Used oil processor:	No			
	User oil refiner:	No			
	Used oil fuel marketer to burn				
	Used oil Specification markete				
	Used oil transfer facility:	No			
	Used oil transporter:	No			
	. Waste code:	D002			
	. Waste name:	CORROSIVE WASTE			
	Violation Status:	No violations found			
D24 East < 1/8	SUNSET PARK LAUNDRETTE 1737 OCEAN PARK BLVD SANTA MONICA, CA			EDR Hist Cleaner	1009144894 N/A
0.085 mi. 448 ft.	Site 2 of 4 in cluster D				
Relative: Lower	EDR Hist Cleaner				
	Year: Name:		Туре:		
Actual:	1954 SUNSET PARK LAUN		LAUNDRIES SELF SERVE		
141 ft.	1954 SUNSET PARK LAUN	NDRETTE	LAUNDRIES SELF SERVE		
5.05					400000040
D25 East < 1/8 0.111 mi.	KRAVETT ALEX ASSOCIATED SE 1750 OCEAN PARK BLVD SANTA MONICA, CA			EDR Hist Auto	1009020812 N/A
586 ft.	Site 3 of 4 in cluster D				
Relative: Lower	EDR Hist Auto				
	Year: Name:		Туре:		
Actual:	1948 ERB L E		GASOLINE AND OIL SERV		
141 ft.	1948 ERB L E		GASOLINE AND OIL SERV	ICE STATIONS	
	1954 KRAVETT ALEX ASS		GASOLINE STATIONS		

GASOLINE STATIONS

General Automotive Repair Shops

Map ID		MAP FINDINGS		
Direction Distance Elevation	Site		Database(s)	EDR ID Number EPA ID Number
D26 East < 1/8 0.115 mi. 605 ft.	SILVERNALE JOHN D 1801 OCEAN PARK BLVD SANTA MONICA, CA Site 4 of 4 in cluster D		EDR Hist Auto	1009019475 N/A
Relative: Higher	EDR Hist Auto Year: Name:	Туре:		
Actual: 143 ft.	1948 SMITH W W 1948 SMITH W W 1954 SILVERNALE JOHN D 1954 SILVERNALE JOHN D 1969 BERNARD CHARLES W	GASOLINE AND OIL SER GASOLINE AND OIL SER GASOLINE STATIONS GASOLINE STATIONS Gasoline Service Stations	VICE STATIONS	
27 NW 1/8-1/4 0.180 mi. 950 ft.	SANTA MONICA COLLEGE 2121 16TH ST SANTA MONICA, CA 90405		HIST UST CHMIRS	U001564019 N/A
Relative: Lower	HIST UST: File Number: URL:	00028195	/ndf/00028105 ndf	
Actual: 141 ft.	 Region: Facility ID: Facility Type: Other Type: Contact Name: Telephone: Owner Name: Owner Address: Owner City,St,Zip: Total Tanks: Tank Num: Container Num: Year Installed: Tank Capacity: Tank Used for: Type of Fuel: Container Num: Year Installed: Tank Num: Container Construction Thickness: Leak Detection: Tank Used for: Type of Fuel: Container Num: Year Installed: Tank Num: Container Num: Year Installed: Tank Capacity: Tank Capacity: Tank Used for: Type of Fuel: Container Construction Thickness: Leak Detection: 	http://geotracker.waterboards.ca.gov/ustpdfs/ STATE 00000029606 Gas Station FACILITIES VEHICLES HELM GRODD 2134529378 SANTA MONICA COMMUNITY COLLEGE 1900 PICO BLVD. SANTA MONICA, CA 90405 0002 001 I 1980 00005000 PRODUCT REGULAR 1/4" Stock Inventor 002 II 1980 00005000 PRODUCT UNLEADED 1/4" Stock Inventor	pai/00028195.pai	
	Click here for Geo Tracker PDF: CHMIRS:			
	OES Incident Number: OES notification: OES Date:	12-1619 03/19/2012 Not reported		

Not reported

Database(s)

EDR ID Number EPA ID Number

U001564019

SANTA MONICA COLLEGE (Continued)

OES Time: **Date Completed:** Property Use: Agency Id Number: Agency Incident Number: Time Notified: Time Completed: Surrounding Area: Estimated Temperature: Property Management: More Than Two Substances Involved?: Resp Agncy Personel # Of Decontaminated: Responding Agency Personel # Of Injuries: Responding Agency Personel # Of Fatalities: Others Number Of Decontaminated: Others Number Of Injuries: Others Number Of Fatalities: Vehicle Make/year: Vehicle License Number: Vehicle State: Vehicle Id Number: CA DOT PUC/ICC Number: Company Name: Reporting Officer Name/ID: Report Date: Facility Telephone: Waterway Involved: Waterway: Spill Site: Cleanup By: Containment: What Happened: Type: Measure: Other: Date/Time: Year: Agency: Incident Date: Admin Agency: Amount: Contained: Site Type: E Date: Substance: Quantity Released: Unknown: Substance #2: Substance #3: Evacuations: Number of Injuries: Number of Fatalities: #1 Pipeline: #2 Pipeline: #3 Pipeline: #1 Vessel >= 300 Tons: #2 Vessel >= 300 Tons:

Not reported No Not reported School **Responsible Party** Not reported Not reported Not reported Gal(s) Not reported 830 2012 City of Santa Monica 3/19/2012 City of Santa Monica Not reported Yes Not reported Not reported Raw Sewage 100 Not reported Not reported

SANTA MONICA COLLEGE (Continued)

MAP FINDINGS

Database(s)

EDR ID Number EPA ID Number

U001564019

	CANTA MONICA COLLEGE (CONUM	lacaj		0001304013
	#3 Vessel >= 300 Tons: Evacs: Injuries: Fatals: Comments: Description:	Not reported Not reported Not reported Not reported Not reported Caller states a debris blockage on a privat sewer lateral line resulted in the release of substance out of a clean out on private pro All of the release was cleaned up and reco	pperty.	
E28 NNW 1/8-1/4 0.209 mi.	SANTA MONICA COMMUNITY COLI 1900 PICO BLVD. SANTA MONICA, CA 90405	LEGE DISTRICT	RCRA-LQG FINDS	1007198815 CAD038735049
1103 ft.	Site 1 of 2 in cluster E			
Relative: Higher Actual: 149 ft.	Facility address: 11 S EPA ID: C Contact: P Contact address: N Contact country: U Contact telephone: (3 Contact email: N EPA Region: 09 Classification: La Description: H Kg 01 Contact free C Contact free C Contact email: N EPA Region: 09 Classification: La Description: H Contact free C Contact free C <td< th=""><th>ANTA MONICA COMMUNITY COLLEGE DISTRICT 900 PICO BLVD. ANTA MONICA, CA 904051628 AD038735049 HYLLIS AYERS ot reported ot reported S 810) 450-5150 ot reported 9 arge Quantity Generator andler: generates 1,000 kg or more of hazardous waste alendar month; or generates more than 1 kg of acutely ha uring any calendar month; or generates more than 100 kg esidue or contaminated soil, waste or other debris resultir eanup of a spill, into or on any land or water, of acutely h aste during any calendar month; or generates 1 kg or less azardous waste during any calendar month, and accumu g of acutely hazardous waste at any time; or generates 1 f any residue or contaminated soil, waste or other debris om the cleanup of a spill, into or on any land or water, of</th><th>azardous waste g of any ng from the nazardous ss of acutely ilates more than 00 kg or less resulting acutely</th><th></th></td<>	ANTA MONICA COMMUNITY COLLEGE DISTRICT 900 PICO BLVD. ANTA MONICA, CA 904051628 AD038735049 HYLLIS AYERS ot reported ot reported S 810) 450-5150 ot reported 9 arge Quantity Generator andler: generates 1,000 kg or more of hazardous waste alendar month; or generates more than 1 kg of acutely ha uring any calendar month; or generates more than 100 kg esidue or contaminated soil, waste or other debris resultir eanup of a spill, into or on any land or water, of acutely h aste during any calendar month; or generates 1 kg or less azardous waste during any calendar month, and accumu g of acutely hazardous waste at any time; or generates 1 f any residue or contaminated soil, waste or other debris om the cleanup of a spill, into or on any land or water, of	azardous waste g of any ng from the nazardous ss of acutely ilates more than 00 kg or less resulting acutely	
		azardous waste during any calendar month, and accumu 00 kg of that material at any time	liates more than	
	Handler Activities Summary: U.S. importer of hazardous wast Mixed waste (haz. and radioactiv Recycler of hazardous waste: Transporter of hazardous waste: Treater, storer or disposer of HW Underground injection activity: On-site burner exemption: Furnace exemption: Used oil fuel burner: Used oil fuel burner: Used oil processor: User oil refiner: Used oil fuel marketer to burner: Used oil fuel marketer to burner:	e: No /e): No No No /: No No No No No No No No		

Map ID Direction Distance		MAP FINDINGS		EDR ID Number
Elevation	Site		Database(s)	EPA ID Number
	SANTA MONICA COMMUNITY	COLLEGE DISTRICT (Continued)		1007198815
	Used oil transfer facility:	No		
	Used oil transporter:	No		
	Historical Generators:			
	Date form received by ager			
	Site name: Classification:	SANTA MONICA COMMUNITY COLLEGE DISTRICT		
	Classification.	Large Quantity Generator		
	Date form received by ager	ncy: 02/06/1992		
	Site name:	SANTA MONICA COMMUNITY		
	Classification:	Large Quantity Generator		
	Violation Status:	No violations found		
	FINDS:			
	Registry ID:	110055671839		
	Environmental Interest/Information System			
	STATE N	<i>I</i> ASTER		
	Click this	hyperlink while viewing on your computer to access		
	additiona			
E29 NNW	SANTA MONICA COLLEGE HE 1900 PICO BLVD	ALTH PE FITNESS DANCE AND C	ENVIROSTOR LUST	1000395231 N/A
1/8-1/4	SANTA MONICA, CA 90405		CHMIRS	N/A
0.209 mi. 1103 ft.	Site 2 of 2 in cluster E		EMI HAZNET	
			HIST CORTESE	
Relative: Higher			NPDES	

Higher

Actual: 149 ft.

ENVIROSTOR: 19750102 Facility ID: Status: Refer: 1248 Local Agency 03/16/2004 Status Date: Site Code: Not reported Site Type: Evaluation Site Type Detailed: Evaluation Acres: Not reported NPL: NO Regulatory Agencies: NONE SPECIFIED Lead Agency: NONE SPECIFIED Program Manager: Not reported Supervisor: Referred - Not Assigned Division Branch: Cleanup Cypress Assembly: 41 Senate: Not reported Special Program: Not reported Restricted Use: NO Site Mgmt Req: NONE SPECIFIED Funding: Not Applicable Latitude: 0 Longitude: 0 APN: NONE SPECIFIED Past Use: NONE SPECIFIED

LA Co. Site Mitigation

EDR ID Number Database(s) EPA ID Number

Potential COC: NO	NE SPECIFIED	
Confirmed COC: NO	NE SPECIFIED	
Potential Description: NO	NE SPECIFIED	
Alias Name:	19750102	
Alias Type:	Envirostor ID Number	
Completed Info:		
Completed Area Name:	Not reported	
Completed Sub Area Name:	Not reported	
Completed Document Type:	Not reported	
Completed Date:	Not reported	
Comments:	Not reported	
Future Area Name:	Not reported	
Future Sub Area Name:	Not reported	
Future Document Type:	Not reported	
Future Due Date:	Not reported	
Schedule Area Name:	Not reported	
Schedule Sub Area Name:	Not reported	
Schedule Document Type:	Not reported	
Schedule Due Date:	Not reported	
Schedule Revised Date:	Not reported	
LUST:	STATE	
Region: Global Id:	STATE T0603701412	
Latitude:	34.0170234	
Longitude:	-118.4697553	
Case Type:	LUST Cleanup Site	
Status:	Completed - Case Closed	
Status Date:	08/03/1991	
Lead Agency:	SANTA MONICA, CITY OF	
Case Worker:	Not reported	
Local Agency:	Not reported	
RB Case Number:	904040316	
LOC Case Number:	Not reported	
File Location:	Not reported	
Potential Media Affect:	Soil	
Potential Contaminants of Co		
Site History:	Not reported	
Click here to access the Calif	ornia GeoTracker records for this facility:	
Contact:	,	
Global Id:	T0603701412	
Contact Type:	Regional Board Caseworker	
Contact Name:	YUE RONG	
Organization Name:	LOS ANGELES RWQCB (REGION 4)	
Address:	320 W. 4TH ST., SUITE 200	
City:	Los Angeles	
Email:	yrong@waterboards.ca.gov	
Phone Number:	Not reported	
Status History:		
Global Id:	T0603701412	
Status:	Completed - Case Closed	
Status Date:	08/03/1991	

EDR ID Number Database(s) EPA ID Number

Global Id:	T060370141	2	
Status:	Open - Case	Begin Date	
Status Date:	09/20/1990		
Regulatory Activities:			
Global Id:	T060370141	2	
Action Type:	Other		
Date:	09/29/1990		
Action:	Leak Discov	ery	
Global Id:	T060370141	2	
Action Type:	Other		
Date:	09/20/1990		
Action:	Leak Stoppe	d	
Global Id:	T060370141	2	
Action Type:	Other		
Date:	11/14/1990		
Action:	Leak Report	ed	
LUST REG 4:			
Region:	4		
Regional Board:	04		
County:	Los Angeles		
Facility Id:	904040316		
Status:	Case Closed		
Substance:	Gasoline		
Substance Quantity:	Not reported		
Local Case No:	Not reported		
Case Type:	Soil		
Abatement Method Used at	the Site:	Not reported	
Global ID:	T0603701412		
W Global ID:	Not reported		
Staff:	UNK		
Local Agency:	19033		
Cross Street:	16TH ST		
Enforcement Type:	Not reported		
Date Leak Discovered:	9/29/1990	11/14/1000	
Date Leak First Reported: Date Leak Record Entered:	7/20/1002	11/14/1990	
Date Confirmation Began: Date Leak Stopped:	Not reported 9/20/1990		
Date Case Last Changed or		7/20/1993	
Date the Case was Closed:		8/3/1991	
How Leak Discovered:	ОМ	0,0,1001	
How Leak Stopped:	Not reported		
Cause of Leak:	UNK		
Leak Source:	UNK		
Operator:	Not reported		
Water System:	Not reported		
Well Name:	Not reported		
Approx. Dist To Production		2912.0581966976668022599814467	
Source of Cleanup Funding	· · /	UNK	
Preliminary Site Assessmer			

Map ID	
Direction	
Distance	
Elevation	Site

EDR ID Number Database(s) EPA ID Number

1000395231

Pollution Characterization	on Began:	Not reported
Remediation Plan Subm	nitted:	Not reported
Remedial Action Underv	vay:	Not reported
Post Remedial Action M	onitoring Began:	Not reported
Enforcement Action Dat	e:	Not reported
Historical Max MTBE Da	ate:	Not reported
Hist Max MTBE Conc in		Not reported
Hist Max MTBE Conc in		Not reported
Significant Interim Reme	edial Action Taken:	Not reported
GW Qualifier:	Not reported	
Soil Qualifier:	Not reported	
Organization:	Not reported	
Owner Contact:	Not reported	
Responsible Party:	SANTA MONICA	
RP Address:		D., SANTA MONICA, CA 90405-1628
Program:	LUST	
Lat/Long:	34.0194572 / -1	
Local Agency Staff:	UNK Nationalistical	
Beneficial Use:	Not reported	
Priority:	Not reported	
Cleanup Fund Id:	Not reported	
Suspended:	Not reported	
Assigned Name:	Not reported	
Summary:	Not reported	
HMIRS: OES Incident Number:		7-2630
OES notification:		07/03/1997
OES Date:		Not reported
OES Time:		Not reported
Date Completed:		Not reported
Property Use:		Not reported
Agency Id Number:		Not reported
Agency Incident Numbe	r:	Not reported
Time Notified:		Not reported
Time Completed:		Not reported
Surrounding Area:		Not reported
Estimated Temperature:		Not reported
Property Management:		Not reported
More Than Two Substar	nces Involved?:	Not reported
Resp Agncy Personel #		Not reported
Responding Agency Per		Not reported
Responding Agency Per	•	•
		Not reported
Others Number Of Deco		Not reported
Others Number Of Deco Others Number Of Injuri	es:	•
		Not reported
Others Number Of Injuri		Not reported
Others Number Of Injuri Others Number Of Fatal	ities:	•
Others Number Of Injuri Others Number Of Fatal Vehicle Make/year:	ities:	Not reported
Others Number Of Injuri Others Number Of Fatal Vehicle Make/year: Vehicle License Number	ities:	Not reported Not reported
Others Number Of Injuri Others Number Of Fatal Vehicle Make/year: Vehicle License Numbe Vehicle State:	ities: r:	Not reported Not reported Not reported
Others Number Of Injuri Others Number Of Fatal Vehicle Make/year: Vehicle License Number Vehicle State: Vehicle Id Number: CA DOT PUC/ICC Num Company Name:	ities: r: ber:	Not reported Not reported Not reported Not reported
Others Number Of Injuri Others Number Of Fatal Vehicle Make/year: Vehicle License Numbe Vehicle State: Vehicle Id Number: CA DOT PUC/ICC Num	ities: r: ber:	Not reported Not reported Not reported Not reported Not reported
Others Number Of Injuri Others Number Of Fatal Vehicle Make/year: Vehicle License Number Vehicle State: Vehicle Id Number: CA DOT PUC/ICC Num Company Name:	ities: r: ber:	Not reported Not reported Not reported Not reported Not reported Not reported
Others Number Of Injuri Others Number Of Fatal Vehicle Make/year: Vehicle License Number Vehicle State: Vehicle Id Number: CA DOT PUC/ICC Num Company Name: Reporting Officer Name, Report Date: Facility Telephone:	ities: r: ber:	Not reported Not reported Not reported Not reported Not reported Not reported Not reported
Others Number Of Injuri Others Number Of Fatal Vehicle Make/year: Vehicle License Number Vehicle State: Vehicle Id Number: CA DOT PUC/ICC Num Company Name: Reporting Officer Name, Report Date:	ities: r: ber:	Not reported Not reported Not reported Not reported Not reported Not reported Not reported Not reported

EDR ID Number Database(s) EPA ID Number

Spill Site:	Not reported
Cleanup By:	Co. Health
Containment:	Not reported
What Happened:	Not reported
Туре:	Not reported
Measure:	Not reported
Other:	Not reported
Date/Time:	Not reported
Year:	1997
Agency:	Santa Monica FD
Incident Date:	7/3/199712:00:00 AM
Admin Agency:	Not reported
Amount:	Not reported
Contained:	No
Site Type:	Road
E Date:	Not reported
Substance:	hydrochloric acid 37% concentration
Gallons:	0.000000
Unknown:	0
Substance #2:	Not reported
Substance #3:	Not reported
Evacuations:	200
Number of Injuries:	1
Number of Fatalities:	0
#1 Pipeline:	Not reported
#2 Pipeline:	Not reported
#3 Pipeline:	Not reported
#1 Vessel >= 300 Tons:	Not reported
#2 Vessel >= 300 Tons:	Not reported
#3 Vessel >= 300 Tons:	Not reported
Evacs:	Not reported
Injuries:	Not reported
Fatals:	Not reported
Comments:	Not reported
Description:	Transferring of chemical from storage site, cart
	tipped over spilling acid. Precautionary
	evacuations of a nearby pool, evacuees were
	returned.
OES Incident Number:	981
OES notification:	Not reported
OES Date:	7/6/1994
OES Time:	08:41:52 AM
Date Completed:	Not reported
Property Use:	Not reported
Agency Id Number:	Not reported
Agency Incident Number:	Not reported
Time Notified:	Not reported
Time Completed:	Not reported
Surrounding Area:	Not reported
Estimated Temperature:	Not reported
Property Management:	Not reported
More Than Two Substances Involved?:	Not reported
Resp Agncy Personel # Of Decontaminated:	Not reported
Responding Agency Personel # Of Decontaminated.	Not reported
Responding Agency Personel # Of Fatalities:	Not reported
responding regency i crounci # Or i alalitics.	Not reported

SANTA MONICA COLLEGE HEALTH PE FITNESS DANCE AND CENTRAL PLA (Continued)

EDR ID Number Database(s) EPA ID Number

1000395231

SANTA MONICA COLLEGE HEALTH P	E FITNESS DANCE AND CENTRAL PLA (Continued)	1000395231
Others Number Of Injuries:	Not reported	
Others Number Of Fatalities:	Not reported	
Vehicle Make/year:	Not reported	
Vehicle License Number:	Not reported	
Vehicle State:	Not reported	
Vehicle Id Number:	Not reported	
CA DOT PUC/ICC Number:	Not reported	
Company Name:	Not reported	
Reporting Officer Name/ID:	Not reported	
Report Date:	Not reported	
Facility Telephone:	Not reported	
Waterway Involved:	NO	
Waterway:	Not reported	
Spill Site:	Not reported	
Cleanup By:	•	
	none required	
Containment:	Not reported	
What Happened:	Not reported	
Type:	CHEMICAL	
Measure:	Not reported	
Other:	Not reported	
Date/Time:	Not reported	
Year:	1994	
Agency:	city of santa monica	
Incident Date:	1130 5 jul 94	
Admin Agency:	Not reported	
Amount:	300 pounds	
Contained:	NO	
Site Type:	Not reported	
E Date:	Not reported	
Substance:	pool chlorine	
Unknown:	Not reported	
Substance #2:	Not reported	
Substance #3:	Not reported	
Evacuations:	YES	
Number of Injuries:	YES	
Number of Fatalities:	NO	
	-	
#1 Pipeline:	Not reported	
#2 Pipeline:	Not reported	
#3 Pipeline:	Not reported	
#1 Vessel >= 300 Tons:	Not reported	
#2 Vessel >= 300 Tons:	Not reported	
#3 Vessel >= 300 Tons:	Not reported	
Evacs:	Not reported	
Injuries:	Not reported	
Fatals:	Not reported	
Comments:	Not reported	
Description:	leak in public pool system, two cylinders of	
	chlorine emptied 4 persons exposed and pool area	
	was evacuated also reported by Jones chem at 0940	
	6 jul 94 cby	
EMI:		
Year:	1990	
County Code:	19	
-	SC	
Air Basin:		
Facility ID:	44115	
Air District Name:	SC	

Map ID Direction		IAP FINDINGS		
Distance Elevation	Site		Database(s)	EDR ID Number EPA ID Number
	SANTA MONICA COLLEGE HEALTH PE FITNES	S DANCE AND CENTRAL PLA (Co	ntinued)	1000395231
	SIC Code:	8222		
	Air District Name: Community Health Air Pollution Info System:	SOUTH COAST AQMD Not reported		
	Consolidated Emission Reporting Rule:	Not reported		
	Total Organic Hydrocarbon Gases Tons/Yr:	1		
	Reactive Organic Gases Tons/Yr:	0		
	Carbon Monoxide Emissions Tons/Yr:	0		
	NOX - Oxides of Nitrogen Tons/Yr:	1 0		
	SOX - Oxides of Sulphur Tons/Yr: Particulate Matter Tons/Yr:	0		
	Part. Matter 10 Micrometers and Smllr Tons/Y	•		
	Year:	1995		
	County Code:	19		
	Air Basin:	SC		
	Facility ID:	44115		
	Air District Name: SIC Code:	SC 8222		
	Air District Name:	SOUTH COAST AQMD		
	Community Health Air Pollution Info System:	Not reported		
	Consolidated Emission Reporting Rule:	Not reported		
	Total Organic Hydrocarbon Gases Tons/Yr:	1		
	Reactive Organic Gases Tons/Yr: Carbon Monoxide Emissions Tons/Yr:	0 2		
	NOX - Oxides of Nitrogen Tons/Yr:	1		
	SOX - Oxides of Sulphur Tons/Yr:	0		
	Particulate Matter Tons/Yr:	0		
	Part. Matter 10 Micrometers and Smllr Tons/Y	ír:0		
	Year:	2002		
	County Code:	19		
	Air Basin:	SC 44445		
	Facility ID: Air District Name:	44115 SC		
	SIC Code:	8222		
	Air District Name:	SOUTH COAST AQMD		
	Community Health Air Pollution Info System:	Not reported		
	Consolidated Emission Reporting Rule:	Not reported		
	Total Organic Hydrocarbon Gases Tons/Yr: Reactive Organic Gases Tons/Yr:	0 0		
	Carbon Monoxide Emissions Tons/Yr:	1		
	NOX - Oxides of Nitrogen Tons/Yr:	1		
	SOX - Oxides of Sulphur Tons/Yr:	0		
	Particulate Matter Tons/Yr: Part. Matter 10 Micrometers and Smllr Tons/Y	0 ′r:0		
	Year: County Code:	2003 19		
	Air Basin:	SC		
	Facility ID:	44115		
	Air District Name:	SC		
	SIC Code:	8222		
	Air District Name:	SOUTH COAST AQMD		
	Community Health Air Pollution Info System: Consolidated Emission Reporting Rule:	Not reported Not reported		
	Total Organic Hydrocarbon Gases Tons/Yr:	0		
	Reactive Organic Gases Tons/Yr:	0		

Map ID Direction		M	IAP FINDINGS		
Distance Elevation	Site			Database(s)	EDR ID Number EPA ID Number
	SANTA MONICA COLLE	SANTA MONICA COLLEGE HEALTH PE FITNESS DANCE AND CENTRAL PLA (Continued)			
	Carbon Monoxide E	missions Tons/Yr:	1		
	NOX - Oxides of Nit	0	1		
	SOX - Oxides of Su		0		
	Particulate Matter T Part. Matter 10 Micr	ons/ fr: ometers and Smllr Tons/\	0 ⁄r:0		
	Year:		2004		
	County Code:		19		
	Air Basin:		SC		
	Facility ID:		44115		
	Air District Name:		SC		
	SIC Code:		8222		
	Air District Name:		SOUTH COAST AQMD		
		Air Pollution Info System:	Not reported		
	Consolidated Emiss		Not reported		
		carbon Gases Tons/Yr:	0.293955		
	Reactive Organic G		0.11		
	Carbon Monoxide E		0.78387		
	NOX - Oxides of Nit SOX - Oxides of Su	-	1.07468 0.0070849		
	Particulate Matter T		0.07878775		
		rometers and Smllr Tons/\			
	HAZNET: envid:	1000395231			
	Year:	2015			
	GEPAID:	CAC002727101			
	Contact:	ADRIENE DANIELS			
	Telephone:	3104344102			
	Mailing Name:	Not reported			
	Mailing Address:	1900 PICO BLVD			
	Mailing City,St,Zip:	SANTA MONICA, CA 9	0405		
	Gen County:	Los Angeles			
	TSD EPA ID:	TXD055141378			
	TSD County:	99 Dialaciaal waata athar th			
	Waste Category: Disposal Method:	Biological waste other the	estruction Other Than Use As A Fuel		
	Tons:	0.0025	estruction Other Than Ose As A Fuel		
	Cat Decode:	Biological waste other th	nan sewage sludge		
	Method Decode:	-	estruction Other Than Use As A Fuel		
	Facility County:	Los Angeles			
	envid:	1000395231			
	Year:	2015			
	GEPAID:	CAC002727101			
	Contact:	ADRIENE DANIELS			
	Telephone:	3104344102			
	Mailing Name:	Not reported			
	Mailing Address:	1900 PICO BLVD	2405		
	Mailing City,St,Zip:	SANTA MONICA, CA 9	J4U5		
	Gen County:	Los Angeles			
	TSD EPA ID: TSD County:	UTD981552177 99			
	Waste Category:	Biological waste other the	an sewage sludge		
	Disposal Method:		estruction Other Than Use As A Fuel		
	Tons: 0.0145				
	Cat Decode:	Biological waste other th	nan sewage sludge		
		Diological waste utiel ti	an sewaye siduye		

EDR ID Number Database(s) EPA ID Number

SANTA MONICA COLLEGE HEALTH PE FITNESS DANCE AND CENTRAL PLA (Continued) 1000395231 Method Decode: Incineration--Thermal Destruction Other Than Use As A Fuel Facility County: Los Angeles 1000395231 envid: Year: 2013 GEPAID: CAC002727101 Contact: ADRIENE DANIELS Telephone: 3104344102 Mailing Name: Not reported Mailing Address: 1900 PICO BLVD SANTA MONICA, CA 90405 Mailing City, St, Zip: Gen County: Los Angeles TSD EPA ID: UTD981552177 TSD County: 99 Waste Category: Not reported **Disposal Method:** Incineration--Thermal Destruction Other Than Use As A Fuel 0.0125 Tons: Cat Decode: Not reported Method Decode: Not reported Facility County: Not reported envid: 1000395231 Year: 2013 GEPAID: CAC002727101 Contact: ADRIENE DANIELS Telephone: 3104344102 Mailing Name: Not reported Mailing Address: 1900 PICO BLVD Mailing City, St, Zip: SANTA MONICA, CA 90405 Gen County: Los Angeles TSD EPA ID: CAD982444481 TSD County: San Bernardino Waste Category: Not reported **Disposal Method:** Storage, Bulking, And/Or Transfer Off Site--No Treatment/Reovery (H010-H129) Or (H131-H135) 1.14 Tons: Cat Decode: Not reported Method Decode: Not reported Facility County: Not reported HIST CORTESE: Region: CORTESE Facility County Code: 19 LTNKA Reg By: Reg Id: 904040316 NPDES: Npdes Number: Not reported Facility Status: Not reported Agency Id: Not reported Region: 4 Regulatory Measure Id: 454622 Order No: Not reported Regulatory Measure Type: Construction Place Id: Not reported WDID: 4 19C372884

EDR ID Number Database(s) EPA ID Number

SANTA MONICA COLLEGE HEALTH PE FITNE	SS DANCE AND CENTRAL PLA (Continued)	1000395231
Program Type:	Not reported	
Adoption Date Of Regulatory Measure:	Not reported	
Effective Date Of Regulatory Measure:	Not reported	
Expiration Date Of Regulatory Measure:	Not reported	
Termination Date Of Regulatory Measure:	Not reported	
Discharge Name:	•	
	Not reported	
Discharge Address:	Not reported	
Discharge City:	Not reported	
Discharge State:	Not reported	
Discharge Zip:	Not reported	
RECEIVED DATE:	5/12/2015	
PROCESSED DATE:	5/12/2015	
STATUS CODE NAME:	Active	
STATUS DATE:	5/12/2015	
PLACE SIZE:	1.84	
PLACE SIZE UNIT:	Acres	
FACILITY CONTACT NAME:	Greg Brown	
FACILITY CONTACT TITLE:	Not reported	
FACILITY CONTACT PHONE:	310-434-4203	
FACILITY CONTACT PHONE EXT:	Not reported	
FACILITY CONTACT EMAIL:	brown_gregory@smc.edu	
OPERATOR NAME:	Santa Monica Community College District	
OPERATOR ADDRESS:	1900 Pico Blvd	
OPERATOR CITY:	Santa Monica	
OPERATOR STATE:	California	
OPERATOR ZIP:	90405	
OPERATOR CONTACT NAME:	Greg Brown	
OPERATOR CONTACT TITLE:	Not reported	
OPERATOR CONTACT PHONE:	310-434-4203	
OPERATOR CONTACT PHONE EXT:	Not reported	
OPERATOR CONTACT EMAIL:	brown_gregory@smc.edu	
OPERATOR TYPE:	Special District	
DEVELOPER NAME:	Santa Monica Community College District	
DEVELOPER ADDRESS:	1900 Pico Blvd	
DEVELOPER CITY:	Santa Monica	
DEVELOPER STATE:	California	
DEVELOPER ZIP:	90405	
DEVELOPER CONTACT NAME:	Greg Brown	
DEVELOPER CONTACT TITLE:	Not reported	
CONSTYPE LINEAR UTILITY IND:	N	
EMERGENCY PHONE NO:	Not reported	
EMERGENCY PHONE EXT:	Not reported	
CONSTYPE ABOVE GROUND IND:	N	
CONSTYPE BELOW GROUND IND:	N	
CONSTYPE CABLE LINE IND:	N	
CONSTYPE COMM LINE IND:	N	
CONSTYPE COMMERTIAL IND:	N	
CONSTYPE ELECTRICAL LINE IND:	N	
CONSTYPE GAS LINE IND:	N	
CONSTYPE INDUSTRIAL IND:	N	
CONSTYPE OTHER DESRIPTION:	Not reported	
CONSTYPE OTHER IND:	N	
CONSTYPE RECONS IND:	Y	
CONSTITUE RECONSTRUCT CONSTYPE RESIDENTIAL IND:	N	
CONSTITUE RESIDENTIAL IND. CONSTYPE TRANSPORT IND:	N	
CONSTITUE TRANSPORTIND.	Not reported	
CONSTITUE UTILITY DESCRIPTION.	Notreponed	

Map ID	
Direction	
Distance	
Elevation	Site

EDR ID Number Database(s) EPA ID Number

CONSTYPE WATER SEWER IND:	Ν
DIR DISCHARGE USWATER IND:	Ν
RECEIVING WATER NAME:	Not reported
CERTIFIER NAME:	Greg Brown
CERTIFIER TITLE:	Director of Facilities Planning
CERTIFICATION DATE:	12-MAY-15
PRIMARY SIC:	Not reported
SECONDARY SIC:	Not reported
TERTIARY SIC:	Not reported
Npdes Number:	Not reported
Facility Status:	Not reported
Agency Id:	Not reported
Region:	4
Regulatory Measure Id:	362816
Order No:	Not reported
Regulatory Measure Type:	Construction
Place Id:	
WDID:	Not reported 4 19C355000
Program Type:	
	Not reported
Adoption Date Of Regulatory Measure:	Not reported
Effective Date Of Regulatory Measure:	Not reported
Expiration Date Of Regulatory Measure:	Not reported
Termination Date Of Regulatory Measure:	9/2/2010
Discharge Name:	Not reported
Discharge Address:	Not reported
Discharge City:	Not reported
Discharge State:	Not reported
Discharge Zip:	Not reported
RECEIVED DATE:	3/20/2009
PROCESSED DATE:	4/2/2009
STATUS CODE NAME:	Active
STATUS DATE:	2/21/2013
PLACE SIZE:	4.78
PLACE SIZE UNIT:	Acres
FACILITY CONTACT NAME:	Lee Paul
FACILITY CONTACT TITLE:	Not reported
FACILITY CONTACT PHONE:	310-434-4730
FACILITY CONTACT PHONE EXT:	Not reported
FACILITY CONTACT EMAIL:	ej011@me.com
	Santa Monica Community College District
OPERATOR ADDRESS:	1900 Pico Blvd
OPERATOR CITY:	Santa Monica
OPERATOR STATE:	California
OPERATOR ZIP:	90405
OPERATOR CONTACT NAME:	Lee Paul
OPERATOR CONTACT TITLE:	Construction Manager
OPERATOR CONTACT PHONE:	310-434-4730
OPERATOR CONTACT PHONE EXT:	Not reported
OPERATOR CONTACT EMAIL:	ej011@me.com
OPERATOR TYPE:	Special District
DEVELOPER NAME:	Santa Monica Community College District
DEVELOPER ADDRESS:	1900 Pico Blvd
DEVELOPER CITY:	Santa Monica
DEVELOPER STATE:	California
	90405
DEVELOPER ZIP:	

Map ID Direction	MAP FINDINGS				
Distance Elevation	Site		Database(s)	EDR ID Number EPA ID Number	
	SANTA MONICA COLLEGE HEALTH PE FITNES	SS DANCE AND CENTRAL PLA (Continu	ued)	1000395231	
	DEVELOPER CONTACT TITLE: CONSTYPE LINEAR UTILITY IND:	Construction Manager N			
	EMERGENCY PHONE NO:	310-863-2201			
	EMERGENCY PHONE EXT:	Not reported			
	CONSTYPE ABOVE GROUND IND:	N			
	CONSTYPE BELOW GROUND IND: CONSTYPE CABLE LINE IND:	N N			
	CONSTYPE COMM LINE IND:	N			
	CONSTYPE COMMERTIAL IND:	N			
	CONSTYPE ELECTRICAL LINE IND:	Ν			
	CONSTYPE GAS LINE IND:	Ν			
	CONSTYPE INDUSTRIAL IND:	N Not reported			
	CONSTYPE OTHER DESRIPTION: CONSTYPE OTHER IND:	Not reported N			
	CONSTYPE RECONS IND:	N			
	CONSTYPE RESIDENTIAL IND:	Ν			
	CONSTYPE TRANSPORT IND:	Ν			
	CONSTYPE UTILITY DESCRIPTION:	Not reported			
	CONSTYPE UTILITY IND: CONSTYPE WATER SEWER IND:	N N			
	DIR DISCHARGE USWATER IND:	N			
	RECEIVING WATER NAME:	Ocean			
	CERTIFIER NAME:	Greg Brown			
	CERTIFIER TITLE:	Not reported			
	CERTIFICATION DATE: PRIMARY SIC:	21-SEP-10 Not reported			
	SECONDARY SIC:	Not reported			
	TERTIARY SIC:	Not reported			
	Npdes Number:	CAS000002			
	Facility Status:	Active			
	Agency Id: Region:	0 4			
	Regulatory Measure Id:	362816			
	Order No:	2009-0009-DWQ			
	Regulatory Measure Type:	Enrollee			
	Place Id:	Not reported			
	WDID: Program Type:	4 19C355000 Construction			
	Adoption Date Of Regulatory Measure:	Not reported			
	Effective Date Of Regulatory Measure:	04/02/2009			
	Expiration Date Of Regulatory Measure:	Not reported			
	Termination Date Of Regulatory Measure:	09/02/2010			
	Discharge Name: Discharge Address:	Santa Monica Community College Distric 1900 Pico Blvd	L .		
	Discharge City:	Santa Monica			
	Discharge State:	California			
	Discharge Zip:	90405			
	RECEIVED DATE: PROCESSED DATE:	Not reported			
	STATUS CODE NAME:	Not reported Not reported			
	STATUS DATE:	Not reported			
	PLACE SIZE:	Not reported			
	PLACE SIZE UNIT:	Not reported			
	FACILITY CONTACT NAME:	Not reported			
	FACILITY CONTACT TITLE: FACILITY CONTACT PHONE:	Not reported Not reported			

EDR ID Number Database(s) EPA ID Number

ACILITY CONTACT PHONE EXT:	Not reported
ACILITY CONTACT EMAIL:	Not reported
DPERATOR NAME:	Not reported
PERATOR ADDRESS:	Not reported
DPERATOR CITY:	Not reported
DPERATOR STATE:	Not reported
DPERATOR ZIP:	Not reported
DPERATOR CONTACT NAME:	Not reported
DPERATOR CONTACT TITLE:	Not reported
DPERATOR CONTACT PHONE:	Not reported
DPERATOR CONTACT PHONE EXT:	Not reported
PERATOR CONTACT EMAIL:	Not reported
DPERATOR TYPE:	Not reported
DEVELOPER NAME:	Not reported
DEVELOPER ADDRESS:	Not reported
DEVELOPER CITY:	Not reported
DEVELOPER STATE:	Not reported
DEVELOPER ZIP:	Not reported
DEVELOPER CONTACT NAME:	Not reported
DEVELOPER CONTACT TITLE:	Not reported
CONSTYPE LINEAR UTILITY IND:	Not reported
MERGENCY PHONE NO:	Not reported
MERGENCY PHONE EXT:	Not reported
CONSTYPE ABOVE GROUND IND:	Not reported
CONSTYPE BELOW GROUND IND:	Not reported
CONSTYPE CABLE LINE IND:	Not reported
CONSTYPE COMM LINE IND:	Not reported
CONSTYPE COMMERTIAL IND:	Not reported
CONSTYPE ELECTRICAL LINE IND:	Not reported
CONSTYPE GAS LINE IND:	Not reported
CONSTYPE INDUSTRIAL IND:	Not reported
CONSTYPE OTHER DESRIPTION:	Not reported
CONSTYPE OTHER IND:	Not reported
CONSTYPE RECONS IND:	Not reported
CONSTYPE RESIDENTIAL IND:	Not reported
CONSTYPE TRANSPORT IND:	Not reported
CONSTYPE UTILITY DESCRIPTION:	Not reported
CONSTYPE UTILITY IND:	Not reported
CONSTYPE WATER SEWER IND:	Not reported
	Not reported
CERTIFICATION DATE:	Not reported
	Not reported
	Not reported
ERTIARY SIC:	Not reported
Ipdes Number:	CAS000002
acility Status:	Active
Id:	0
Region:	4
Regulatory Measure Id:	454622
Order No:	2009-0009-DWQ
Regulatory Measure Type:	Enrollee
Place Id:	Not reported
VDID:	4 19C372884

EDR ID Number Database(s) EPA ID Number

1000395231

SANTA MONICA COLLEGE HEALTH PE FITNE	SS DANCE AND CENTRAL PLA (Continued)
Program Type:	Construction
Adoption Date Of Regulatory Measure:	Not reported
Effective Date Of Regulatory Measure:	05/12/2015
Expiration Date Of Regulatory Measure:	Not reported
Termination Date Of Regulatory Measure:	Not reported
Discharge Name:	Santa Monica Community College District
Discharge Address:	1900 Pico Blvd
Discharge City:	Santa Monica
Discharge State:	California
	90405
Discharge Zip: RECEIVED DATE:	
PROCESSED DATE:	Not reported
	Not reported
STATUS CODE NAME:	Not reported
STATUS DATE:	Not reported
PLACE SIZE:	Not reported
PLACE SIZE UNIT:	Not reported
FACILITY CONTACT NAME:	Not reported
FACILITY CONTACT TITLE:	Not reported
FACILITY CONTACT PHONE:	Not reported
FACILITY CONTACT PHONE EXT:	Not reported
FACILITY CONTACT EMAIL:	Not reported
OPERATOR NAME:	Not reported
OPERATOR ADDRESS:	Not reported
OPERATOR CITY:	Not reported
OPERATOR STATE:	Not reported
OPERATOR ZIP:	Not reported
OPERATOR CONTACT NAME:	Not reported
OPERATOR CONTACT TITLE:	Not reported
OPERATOR CONTACT PHONE:	Not reported
OPERATOR CONTACT PHONE EXT:	Not reported
OPERATOR CONTACT EMAIL:	Not reported
OPERATOR TYPE:	Not reported
DEVELOPER NAME:	Not reported
DEVELOPER ADDRESS:	Not reported
DEVELOPER CITY:	Not reported
DEVELOPER STATE:	Not reported
DEVELOPER ZIP:	Not reported
DEVELOPER CONTACT NAME:	Not reported
DEVELOPER CONTACT TITLE:	Not reported
CONSTYPE LINEAR UTILITY IND:	Not reported
EMERGENCY PHONE NO:	Not reported
EMERGENCY PHONE EXT:	Not reported
CONSTYPE ABOVE GROUND IND:	Not reported
CONSTYPE BELOW GROUND IND:	Not reported
CONSTYPE CABLE LINE IND:	Not reported
CONSTYPE COMM LINE IND:	Not reported
CONSTYPE COMMERTIAL IND:	Not reported
CONSTYPE ELECTRICAL LINE IND:	Not reported
CONSTYPE GAS LINE IND:	Not reported
CONSTYPE INDUSTRIAL IND:	Not reported
CONSTYPE OTHER DESRIPTION:	Not reported
CONSTYPE OTHER IND:	Not reported
CONSTYPE RECONS IND:	Not reported
CONSTYPE RESIDENTIAL IND:	Not reported
CONSTYPE TRANSPORT IND:	Not reported
CONSTYPE UTILITY DESCRIPTION:	Not reported
CONSTYPE UTILITY IND:	Not reported

Map ID		MA	AP FINDINGS		
Direction Distance Elevation	Site			Database(s)	EDR ID Number EPA ID Number
·					
	SANTA MONICA COLLEGE HE CONSTYPE WATER SEW DIR DISCHARGE USWAT	ER IND:	DANCE AND CENTRAL PLA (Con Not reported Not reported	tinued)	1000395231
	RECEIVING WATER NAM CERTIFIER NAME: CERTIFIER TITLE: CERTIFICATION DATE: PRIMARY SIC: SECONDARY SIC: TERTIARY SIC:		Not reported Not reported Not reported Not reported Not reported Not reported		
	LA Co. Site Mitigation: Facility ID: Not repo Site ID: SD00000 Jurisdiction: County Case ID: RO00000 Abated: Yes Assigned To: Don Tho Entered Date: 03/09/20 Abated Date: 05/07/20	092 096 mpson 04			
F30 WNW 1/4-1/2 0.263 mi.	GEORGE'S TEXACO 1410 PICO BLVD SANTA MONICA, CA 90405			LUST SWEEPS UST	U003783647 N/A
1388 ft.	Site 1 of 3 in cluster F LUST REG 4:				
Relative: Lower	Region:	4			
Actual:	Regional Board:	04			
138 ft.	County: Facility Id:	Los Angeles 904050216			
	Status:		sessment underway		
	Substance:	Hydrocarbons			
	Substance Quantity: Local Case No:	Not reported Not reported			
	Case Type:	Soil			
	Abatement Method Used a Global ID:	t the Site: T0603701441	Not reported		
	W Global ID:	Not reported			
	Staff:	UNK			
	Local Agency: Cross Street:	19033 14TH ST			
	Enforcement Type:	Not reported			
	Date Leak Discovered: Date Leak First Reported:	1/12/1999	1/21/2000		
	Date Leak Record Entered	Not reported	1/21/2000		
	Date Confirmation Began:	Not reported			
	Date Leak Stopped: Date Case Last Changed o	6/25/1999 n Database [:]	7/31/2000		
	Date the Case was Closed		Not reported		
	How Leak Discovered:	OM			
	How Leak Stopped: Cause of Leak:	Not reported Not reported			
	Leak Source:	UNK			
	Operator:	MARC GUIRGUIS			
	Water System: Well Name:	Not reported Not reported			
		·			

Database(s)

EDR ID Number EPA ID Number

GEORGE'S TEXACO (Continued)

		inacaj	
	Approx. Dist To Product	ion Well (ft):	4722.2811691606660663739301447
	Source of Cleanup Fund		UNK
		ment Workplan Submitted:	-
	Preliminary Site Assess		1/21/2000
	Pollution Characterizatio	U U	Not reported
	Remediation Plan Subm	U	Not reported
	Remedial Action Underv		Not reported
	Post Remedial Action M		Not reported
	Enforcement Action Dat		Not reported
	Historical Max MTBE Da		Not reported
	Hist Max MTBE Conc in		Not reported
	Hist Max MTBE Conc in		.018
	Significant Interim Reme		Not reported
	GW Qualifier:	Not reported	Not reported
	Soil Qualifier:	•	
	Organization:	Not reported Not reported	
	Owner Contact:	•	
	Responsible Party:	Not reported EQUIVA SERVICES	
	Responsible Party. RP Address:		R., HUNTINGTON BEACH, CA 92646
	Program:	LUST	K., HUNTINGTON BEACH, CA 92040
	0	34.0162572 / -1	
	Lat/Long: Local Agency Staff:	UNK	
	Beneficial Use:		
		Not reported	
	Priority:	Not reported	
	Cleanup Fund Id:	Not reported	
	Suspended:	Not reported	
	Assigned Name:	Not reported	
	Summary:	Not reported	
S	WEEPS UST:		
	Status:	Active	
	Comp Number:	6151	
	Number:	2	
	Board Of Equalization:	Not reported	
	Referral Date:	02-25-93	
	Action Date:	02-25-93	
	Created Date:	02-29-88	
	Owner Tank Id:	Not reported	
	SWRCB Tank Id:	Not reported	
	Tank Status:	Not reported	
	Capacity:	Not reported	
	Active Date:	Not reported	
	Tank Use:	Not reported	
	STG:	Not reported	
	Content:	Not reported	
	Number Of Tanks:	Not reported	

Latitude:

Actual: 138 ft.

STATE

T0603701441

34.016088

LUST S103630126 HIST UST N/A HIST CORTESE

U003783647

Database(s)

EDR ID Number EPA ID Number

S103630126

MARC GUIRGUIS TEXACO (Continued)

-118.475254
LUST Cleanup Site
Completed - Case Closed
01/21/2000
SANTA MONICA, CITY OF
RB
SANTA MONICA, CITY OF
904050216
Not reported
Not reported
Soil
Other Solvent or Non-Petroleum Hydrocarbon
Not reported

Click here to access the California GeoTracker records for this facility:

Contact:

Global Id: Contact Type: Contact Name: Organization Name: Address: City: Email: Phone Number: Global Id: Contact Type: Contact Name: Organization Name: Address: City: Email: Phone Number: Status History: Global Id: Status: Status Date: Global Id: Status: Status Date: Global Id: Status: Status Date: **Regulatory Activities:** Global Id: Action Type: Date:

Action: Global Id: Action Type: Date: T0603701441 Local Agency Caseworker RICHARD H. BERMAN SANTA MONICA, CITY OF Not reported SANTA MONICA Not reported Not reported

T0603701441 Regional Board Caseworker YUE RONG LOS ANGELES RWQCB (REGION 4) 320 W. 4TH ST., SUITE 200 Los Angeles yrong@waterboards.ca.gov Not reported

T0603701441 Completed - Case Closed 01/21/2000

T0603701441 Open - Case Begin Date 01/12/1999

T0603701441 Open - Site Assessment 01/20/2000

T0603701441 Other 01/12/1999 Leak Discovery

T0603701441 Other 06/25/1999

Database(s)

EDR ID Number EPA ID Number

MARC GUIRGUIS TEXACO (Continued)

Action:	Leak Stopped
Global Id: Action Type: Date: Action:	T0603701441 Other 01/21/2000 Leak Reported

Region:	STATE
Global Id:	T0603700045
Latitude:	34.016088
Longitude:	-118.475254
Case Type:	LUST Cleanup Site
Status:	Completed - Case Closed
Status Date:	04/02/1991
Lead Agency:	SANTA MONICA, CITY OF
Case Worker:	Not reported
Local Agency:	Not reported
RB Case Number:	006054
LOC Case Number:	Not reported
File Location:	Not reported
Potential Media Affect:	Soil
Potential Contaminants of Concern:	Gasoline
Site History:	Not reported

Click here to access the California GeoTracker records for this facility:

Contact:

Global Id: Contact Type: Contact Name: Organization Name: Address: City: Email: Phone Number:

Status History: Global Id: Status: Status Date:

> Global Id: Status: Status Date:

Regulatory Activities: Global Id: Action Type: Date: Action:

> Global Id: Action Type: Date: Action:

T0603700045 Regional Board Caseworker YUE RONG LOS ANGELES RWQCB (REGION 4) 320 W. 4TH ST., SUITE 200 Los Angeles yrong@waterboards.ca.gov Not reported

T0603700045 Completed - Case Closed 04/02/1991

T0603700045 Open - Case Begin Date 08/30/1985

T0603700045 Other 08/30/1985 Leak Reported

T0603700045 Other 08/30/1985 Leak Discovery

S103630126

EDR ID Number Database(s) EPA ID Number

MARC GUIRGUIS TEXACO (Continued)

S103630126

HIST UST:	
File Number:	00028A38
URL:	http://geotracker.waterboards.ca.gov/ustpdfs/pdf/00028A38.pdf
Region:	Not reported
Facility ID:	Not reported
Facility Type:	Not reported
Other Type:	Not reported
Contact Name:	Not reported
Telephone:	Not reported
Owner Name:	Not reported
Owner Address:	Not reported
Owner City,St,Zip:	Not reported
Total Tanks:	Not reported
Tank Num:	Not reported
Container Num:	Not reported
Year Installed:	Not reported
Tank Capacity:	Not reported
Tank Used for:	Not reported
Type of Fuel:	Not reported
Container Construction Thickness:	Not reported
Leak Detection:	Not reported
Click here for Geo Tracker PDF:	
HIST CORTESE:	
Region: COR	RTESE
Facility County Code: 19	
Reg By: LTN	KA
Reg Id: 9040	050216
HIST CORTESE: Region: COR Facility County Code: 19 Reg By: LTN	KA

5	
Region:	CORTESE
Facility County Code:	19
Reg By:	LTNKA
Reg Id:	006054

F32 WNW 1/4-1/2 0.263 mi.	TEXACO 1410 PICO BLVD SANTA MONICA, CA 90405			LUST	S1 N
1388 ft.	Site 3 of 3 in cluster F				
Relative:	LUST REG 4:				
Lower	Region:	4			
	Regional Board:	04			
Actual:	County:	Los Angeles			
138 ft.	Facility Id:	006054			
	Status:	Case Closed			
	Substance:	Gasoline			
	Substance Quantity:	Not reported			
	Local Case No:	Not reported			
	Case Type:	Soil			
	Abatement Method Used	at the Site:	Not reported		
	Global ID:	T0603700045			
	W Global ID:	Not reported			
	Staff:	UNK			
	Local Agency:	19033			

LUST S105033713 N/A **TEXACO** (Continued)

MAP FINDINGS

Database(s)

EDR ID Number EPA ID Number

S105033713

Cross Street:	14TH	
Enforcement Type:	Not reported	
Date Leak Discovered:	8/30/1985	
Date Leak First Reported:	0/00/1000	8/30/1985
Date Leak Record Entered:	8/27/1087	0/00/1000
Date Confirmation Began:		
0	Not reported	
Date Leak Stopped:	Not reported	4/10/1001
Date Case Last Changed o		4/10/1991
Date the Case was Closed:		4/2/1991
How Leak Discovered:	Not reported	
How Leak Stopped:	Not reported	
Cause of Leak:	UNK	
Leak Source:	UNK	
Operator:	Not reported	
Water System:	Not reported	
Well Name:	Not reported	
Approx. Dist To Production	Well (ft):	4722.2811691606660663739301447
Source of Cleanup Funding		UNK
Preliminary Site Assessme		Not reported
Preliminary Site Assessme	nt Began:	Not reported
Pollution Characterization E	Began:	Not reported
Remediation Plan Submitte	ed:	Not reported
Remedial Action Underway	:	Not reported
Post Remedial Action Moni	toring Began:	Not reported
Enforcement Action Date:		Not reported
Historical Max MTBE Date:		Not reported
Hist Max MTBE Conc in Gr	oundwater:	Not reported
Hist Max MTBE Conc in So	il:	Not reported
Significant Interim Remedia	al Action Taken:	Not reported
GW Qualifier:	Not reported	
Soil Qualifier:	Not reported	
Organization:	Not reported	
Owner Contact:	Not reported	
Responsible Party:	TEXACO USA	
RP Address:	PO BOX 3756, LOS A	NGELES, CA 90056
Program:	LUST	
Lat/Long:	34.0162572 / -1	
Local Agency Staff:	UNK	
Beneficial Use:	Not reported	
Priority:	Not reported	
Cleanup Fund Id:	Not reported	
Suspended:	Not reported	
Assigned Name:	Not reported	
Summary:	Not reported	
Caninary.		

G33 WNW 1/4-1/2 0.294 mi.	MACDOWELL TRUST PROPERTY 1348 PICO BLVD W SANTA MONICA, CA 90405	
1552 ft.	Site 1 of 3 in cluster G	
Relative: Lower	LUST: Region: Global Id:	STATE T0603701431
Actual: 137 ft.	Latitude: Longitude: Case Type: Status:	34.015657 -118.476086 LUST Cleanup Site Completed - Case Closed

LUST S103891108 N/A

TC4974644.2s Page 52

Database(s)

EDR ID Number EPA ID Number

MACDOWELL TRUST PROPERTY (Continued)

Status Date: 03/07/1996 SANTA MONICA, CITY OF Lead Agency: Case Worker: Not reported Local Agency: Not reported 904050116 **RB** Case Number: LOC Case Number: Not reported File Location: Not reported Potential Media Affect: Soil Potential Contaminants of Concern: Gasoline Site History: Not reported Click here to access the California GeoTracker records for this facility: Contact: T0603701431 Global Id: Contact Type: Regional Board Caseworker Contact Name: YUE RONG Organization Name: LOS ANGELES RWQCB (REGION 4) Address: 320 W. 4TH ST., SUITE 200 City: Los Angeles Email: yrong@waterboards.ca.gov Phone Number: Not reported Status History: Global Id: T0603701431 Status: Completed - Case Closed Status Date: 03/07/1996 T0603701431 Global Id: Status: Open - Case Begin Date Status Date: 11/29/1990 Global Id: T0603701431 Status: **Open - Remediation** Status Date: 07/16/1992 Global Id: T0603701431 Status: **Open - Site Assessment** 12/19/1990 Status Date: Regulatory Activities: Global Id: T0603701431 Action Type: Other 11/29/1990 Date: Action: Leak Discovery T0603701431 Global Id: Action Type: Other 11/29/1990 Date: Action: Leak Stopped T0603701431 Global Id: Action Type: Other 12/19/1990 Date:

Leak Reported

Action:

S103891108

Database(s)

EDR ID Number EPA ID Number

MACDOWELL TRUST PROPERTY (Continued)

LUST REG 4: Region: 4 Regional Board: 04 County: Los Angeles Facility Id: 904050116 Case Closed Status: Substance: Gasoline Substance Quantity: Not reported Local Case No: Not reported Case Type: Soil Abatement Method Used at the Site: Not reported Global ID: T0603701431 W Global ID: Not reported Staff: UNK Local Agency: 19033 Cross Street: 014TH ST. Enforcement Type: Not reported Date Leak Discovered: 11/29/1990 Date Leak First Reported: 12/19/1990 Date Leak Record Entered: 1/11/1991 Not reported Date Confirmation Began: Date Leak Stopped: 11/29/1990 Date Case Last Changed on Database: 3/7/1996 Date the Case was Closed: 3/7/1996 How Leak Discovered: Tank Closure How Leak Stopped: Not reported UNK Cause of Leak: Leak Source: UNK HAN, CONNIE Operator: Not reported Water System: Well Name: Not reported Approx. Dist To Production Well (ft): 5150.0162075200881151498336899 Source of Cleanup Funding: UNK Preliminary Site Assessment Workplan Submitted: Not reported Preliminary Site Assessment Began: 12/19/1990 Pollution Characterization Began: Not reported Remediation Plan Submitted: Not reported Remedial Action Underway: 7/16/1992 Post Remedial Action Monitoring Began: Not reported Not reported Enforcement Action Date: Historical Max MTBE Date: Not reported Hist Max MTBE Conc in Groundwater: Not reported Hist Max MTBE Conc in Soil: Not reported Significant Interim Remedial Action Taken: Not reported GW Qualifier: Not reported Soil Qualifier: Not reported Organization: Not reported **Owner Contact:** Not reported NORTHERN TRUST OF CALIFORNIA Responsible Party: **RP Address:** 355 S. GRAND AVE., SUITE #2600, LOS ANGELES, CA 90071 Program: LUST Lat/Long: 34.0155712 / -1 Local Agency Staff: UNK Beneficial Use: Not reported Priority: Not reported Cleanup Fund Id: Not reported Suspended: Not reported

		1		
Map ID		MAP FINDINGS		
Direction	чч			
Distance Elevation	Site		Database(s)	EDR ID Number EPA ID Number
	Site			
	MACDOWELL TRUST PROPERTY (C	ontinued)		S103891108
	-	ported ported		
G34	MACDOWELL TRUST PROPERTY		HIST CORTESE	S102436825
WNW	1348 PICO			N/A
1/4-1/2 0.294 mi.	SANTA MONICA, CA 90405			
1552 ft.	Site 2 of 3 in cluster G			
Relative:	HIST CORTESE:			
Lower		RTESE		
	Facility County Code: 19			
Actual:	5,	NKA		
137 ft.	Reg Id: 904	050116		
H35	TOSCO S.S. #1974		LUST	S100876964
North	1944 PICO		HIST CORTESE	N/A
1/4-1/2	SANTA MONICA, CA 90405			
0.296 mi.				
1564 ft.	Site 1 of 2 in cluster H			
Relative:	LUST:			
Higher	Region:	STATE		
Actual:	Global Id: Latitude:	T0603701432 34.0194872		
158 ft.	Longitude:	-118.4693938		
	Case Type:	LUST Cleanup Site		
	Status:	Completed - Case Closed		
	Status Date:	04/24/2008		
	Lead Agency:	SANTA MONICA, CITY OF		
	Case Worker:	MH		
	Local Agency:	SANTA MONICA, CITY OF		
	RB Case Number: LOC Case Number:	904050125		
	File Location:	Not reported Not reported		
	Potential Media Affect:	Soil		
	Potential Contaminants of Concern			
	Site History:	Not reported		
	Click here to access the California	GeoTracker records for this facility:		
	Contact:			
	Global Id:	T0603701432		
	Contact Type:	Local Agency Caseworker		
	Contact Name:	MONICA HANLEY		
	Organization Name:	SANTA MONICA, CITY OF		
	Address:	333 Olympic Drive - 2nd Floor		
	City: Email:	SANTA MONICA monica.hanley@smgov.net		
	Phone Number:	Not reported		
	Global Id:	T0603701432		
	Global Id: Contact Type:	T0603701432 Regional Board Caseworker		
	Contact Type: Contact Name:	YUE RONG		
	Organization Name:	LOS ANGELES RWQCB (REGION 4)		
	Address:	320 W. 4TH ST., SUITE 200		
	City:	Los Angeles		

yrong@waterboards.ca.gov

Completed - Case Closed

Open - Case Begin Date

Open - Site Assessment

Closure/No Further Action Letter

Not reported

T0603701432

T0603701432

T0603701432

T0603701432

T0603701432

09/15/1997

04/24/2008

ENFORCEMENT

04/24/2008

09/15/1997

09/15/1997

Database(s)

EDR ID Number EPA ID Number

TOSCO S.S. #1974 (Continued)

Email: Phone Number:

Status History: Global Id: Status: Status Date:

> Global Id: Status: Status Date:

Global Id: Status: Status Date:

Regulatory Activities: Global Id: Action Type: Date: Action:

> Global Id: Action Type: Date: Action:

> Global Id: Action Type: Date: Action:

Leak Discovery T0603701432 Other 09/15/1997 Leak Reported

Other

HIST CORTESE: Region: Facility County Code:

Reg By:

Reg Id:

CORTESE 19 LTNKA 904050125

H36 North 1/4-1/2 0.296 mi. 1564 ft.	TOSCO S.S. #1974 1944 PICO BLVD SANTA MONICA, CA 90405 Site 2 of 2 in cluster H		
Relative:	LUST REG 4:		
Higher	Region:	4	
U	Regional Board:	04	
Actual:	County:	Los Angeles	
158 ft.	Facility Id:	904050125	
	Status:	Leak being confirmed	l
	Substance:	Benzene	
	Substance Quantity:	Not reported	
	Local Case No:	Not reported	
	Case Type:	Soil	
	Abatement Method Used a	at the Site:	Not reported

LUST S103282043 N/A

Database(s)

EDR ID Number EPA ID Number

TOSCO S.S. #1974 (Continued) S103282043 T0603701432 Global ID: W Global ID: Not reported Staff: UNK Local Agency: 19033 Cross Street: Not reported Enforcement Type: Not reported Date Leak Discovered: 9/15/1997 Date Leak First Reported: 9/15/1997 Date Leak Record Entered: 3/10/1998 Date Confirmation Began: 9/15/1997 Date Leak Stopped: Not reported Date Case Last Changed on Database: 1/16/2001

Date the Case was Closed:		Not reported
How Leak Discovered:	Subsurface Monitoring	3
How Leak Stopped:	Not reported	-
Cause of Leak:	Not reported	
Leak Source:	Not reported	
Operator:	Not reported	
Water System:	Not reported	
Well Name:	Not reported	
Approx. Dist To Production	Well (ft):	2914.6875786787715174836596792
Source of Cleanup Funding	:	Not reported
Preliminary Site Assessmer	nt Workplan Submitted:	Not reported
Preliminary Site Assessmer	nt Began:	Not reported
Pollution Characterization E	Began:	Not reported
Remediation Plan Submitte	d:	Not reported
Remedial Action Underway		Not reported
Post Remedial Action Monit	toring Began:	Not reported
Enforcement Action Date:		Not reported
Historical Max MTBE Date:		Not reported
Hist Max MTBE Conc in Gr	oundwater:	Not reported
Hist Max MTBE Conc in So	il:	3.8
Significant Interim Remedial Action Taken:		Not reported
GW Qualifier:	Not reported	
Soil Qualifier:	Not reported	
Organization:	Not reported	
Owner Contact:	Not reported	
Responsible Party:	TOSCO MARKETING	CO
RP Address:	P.O. BOX 25376, SAM	JTA ANA, CA 92799
Program:	LUST	
Lat/Long:	34.0194872 / -1	
Local Agency Staff:	UNK	
Beneficial Use:	Not reported	
Priority:	Not reported	
Cleanup Fund Id:	Not reported	
Suspended:	Not reported	
Assigned Name:	Not reported	
Summary:	Not reported	

Database(s)

EDR ID Number EPA ID Number

G37 WNW 1/4-1/2 0.323 mi. 1707 ft.	FITZPATRICK'S SERVICE CENTER 1325 PICO BLVD. SANTA MONICA, CA 90401 Site 3 of 3 in cluster G		LUST HIST UST	U001564006 N/A
1707 11.	Sile 5 of 5 in cluster G			
Relative: Lower Actual: 136 ft.	LUST: Region: Global Id: Latitude: Longitude: Case Type: Status: Status Date: Lead Agency: Case Worker: Local Agency: RB Case Number: LOC Case Number: File Location: Potential Media Affect: Potential Contaminants of Concern: Site History:	STATE T0603759171 34.015742 -118.476508 LUST Cleanup Site Completed - Case Closed 09/10/2002 SANTA MONICA, CITY OF RB SANTA MONICA, CITY OF 904050234 Not reported Not reported Not reported Other Solvent or Non-Petroleum Hydrocarbon Not reported		
	,	• * * * *		
	Click here to access the California G	eoTracker records for this facility:		
	Contact: Global Id: Contact Type: Contact Name: Organization Name: Address: City: Email: Phone Number: Global Id: Contact Type: Contact Name: Organization Name: Address: City: Email: Phone Number:	T0603759171 Regional Board Caseworker CURT M. CHARMLEY LOS ANGELES RWQCB (REGION 4) 320 W. 4TH ST., SUITE 200 LOS ANGELES ccharmley@waterboards.ca.gov Not reported T0603759171 Local Agency Caseworker RICHARD H. BERMAN SANTA MONICA, CITY OF Not reported SANTA MONICA Not reported Not reported		
	Status History: Global Id: Status: Status Date: Global Id: Status: Status Date: Global Id: Status: Status: Status Date:	T0603759171 Completed - Case Closed 09/10/2002 T0603759171 Open - Case Begin Date 05/17/2002 T0603759171 Open - Site Assessment 09/09/2002		

Database(s)

EDR ID Number EPA ID Number

FITZPATRICK'S SERVICE CENTER (Continued)

Regulatory Activities: Global Id: Action Type: Date: Action: Global Id: Action Type: Date:	T060375917 Other 09/10/2002 Leak Report T060375917 Other 05/17/2002	ed
Action:	Leak Discov	erv
Action.	Loak Discov	ci y
LUST REG 4: Region: Regional Board:	4 04	
County:	Los Angeles	
Facility Id:	904050234	
Status:	Preliminary site asses	ssment underway
Substance:	Hydrocarbons	sinen underway
Substance Quantity:	Not reported	
Local Case No:	Not reported	
Case Type:	Not reported	
Abatement Method Used a		Not reported
Global ID:	T0603759171	
W Global ID:	Not reported	
Staff:	Not reported	
Local Agency:	19033	
Cross Street:	14TH ST.	
Enforcement Type:	Not reported	
Date Leak Discovered:	5/17/2002	
Date Leak First Reported:		9/10/2002
Date Leak Record Entered		
Date Confirmation Began:	Not reported	
Date Leak Stopped:	Not reported	Net we we attend
Date Case Last Changed o		Not reported
Date the Case was Closed: How Leak Discovered:		Not reported
How Leak Stopped:	Subsurface Monitorin Close Tank	g
Cause of Leak:	UNK	
Leak Source:	UNK	
Operator:	Not reported	
Water System:	Not reported	
Well Name:	Not reported	
Approx. Dist To Production		Not reported
Source of Cleanup Funding		UNK
Preliminary Site Assessme	nt Workplan Submitted	: Not reported
Preliminary Site Assessme	nt Began:	9/10/2002
Pollution Characterization E		Not reported
Remediation Plan Submitte		Not reported
Remedial Action Underway		Not reported
Post Remedial Action Moni	toring Began:	Not reported
Enforcement Action Date:		Not reported
Historical Max MTBE Date:		Not reported
Hist Max MTBE Conc in Gr		Not reported
Hist Max MTBE Conc in Sc		0 Not reported
Significant Interim Remedia	a Action Taken:	Not reported

U001564006

Database(s)

EDR ID Number EPA ID Number

FITZPATRICK'S SERVICE CENTER (Continued)

GW Qualifier: Not reported Soil Qualifier: ND Organization: Not reported Owner Contact: Not reported Responsible Party: DON FITZPATRICK 1325 PICO BLVD. **RP Address:** LUST Program: Lat/Long: 0/0 Local Agency Staff: Not reported Beneficial Use: Not reported Priority: Not reported Cleanup Fund Id: Not reported Suspended: Not reported Assigned Name: Not reported Summary: Not reported HIST UST: File Number: 0002776D URL: http://geotracker.waterboards.ca.gov/ustpdfs/pdf/0002776D.pdf Region: STATE Facility ID: 0000004956 Facility Type: Gas Station Other Type: Not reported DON FITZPATRICK Contact Name: Telephone: 2134501712 **Owner Name:** DONALD J FITZPATRICK 1325 PICO BL **Owner Address:** Owner City, St, Zip: SANTA MONICA, CA 90405 Total Tanks: 0004 Tank Num: 001 Container Num: 2 Year Installed: 1964 Tank Capacity: 0008000 Tank Used for: PRODUCT PREMIUM Type of Fuel: **Container Construction Thickness:** Not reported Leak Detection: Stock Inventor 002 Tank Num: Container Num: 4 Year Installed: 1964 Tank Capacity: 00000500 Tank Used for: WASTE Type of Fuel: WASTE OIL Not reported **Container Construction Thickness:** Leak Detection: Stock Inventor Tank Num: 003 Container Num: 3 Year Installed: 1964 Tank Capacity: 00010000 Tank Used for: PRODUCT REGULAR Type of Fuel: **Container Construction Thickness:** Not reported Leak Detection: Stock Inventor

U001564006

Database(s)

EDR ID Number EPA ID Number

U001564006

Tank Num:	004
Container Num:	1
Year Installed:	1964
Tank Capacity:	0008000
Tank Used for:	PRODUCT
Type of Fuel:	UNLEADED
Container Construction Thickness:	Not reported
Leak Detection:	Stock Inventor

Click here for Geo Tracker PDF:

138	CHEVRON STATION 9 3779			LUST	1000685930
NNE	2328 PICO BLVD		R	CRA NonGen / NLR	CAD983628926
1/4-1/2	SANTA MONICA, CA 90405			FINDS	
0.468 mi.				ECHO	
2469 ft.	Site 1 of 2 in cluster I				
Relative:	LUST REG 4:				
Higher	Region:	4			
	Regional Board:	04			
Actual:	County:	Los Angeles			
165 ft.	Facility Id:	904050198			
	Status:	Preliminary site asses	sment underway		
	Substance:	Hydrocarbons			
	Substance Quantity:	Not reported			
	Local Case No:	Not reported			
	Case Type:	Soil			
	Abatement Method Used a		Not reported		
	Global ID:	T0603701439			
	W Global ID:	Not reported			
	Staff:	UNK			
	Local Agency:	19033			
	Cross Street:	CLOVERFIELD BLVD)		
	Enforcement Type:	Not reported			
	Date Leak Discovered:	11/11/1999			
	Date Leak First Reported:	N <i>i i i</i>	11/30/1999		
	Date Leak Record Entered:	•			
	Date Confirmation Began:	Not reported			
	Date Leak Stopped:	Not reported	40/4/4000		
	Date Case Last Changed o		12/1/1999		
	Date the Case was Closed:		Not reported		
	How Leak Discovered:	Subsurface Monitoring	9		
	How Leak Stopped: Cause of Leak:	Not reported UNK			
		-			
	Leak Source:	UNK Not reported			
	Operator: Water System:	Not reported			
	Well Name:	Not reported			
	Approx. Dist To Production	Not reported	2188.63541356938931454771	18807	
	Source of Cleanup Funding	.,	UNK	10007	
	Preliminary Site Assessme				
	Preliminary Site Assessme		11/11/1999		
	Pollution Characterization E	0	Not reported		
	Remediation Plan Submitte	0	Not reported		
	Remedial Action Underway		Not reported		
	Post Remedial Action Moni		Not reported		
	Enforcement Action Date:	toning boguin.	Not reported		
	Historical Max MTBE Date:		Not reported		
	motoriou mux in De Dato.				

Database(s)

EDR ID Number EPA ID Number

1000685930

CHEVRON STATION 9 3779 (Continued)

HEVRON STATION 9 3779 (C	ontinued)	
Hist Max MTBE Conc in Gro	oundwater:	Not reported
Hist Max MTBE Conc in So		Not reported
Significant Interim Remedia		Not reported
GW Qualifier:	Not reported	
Soil Qualifier:	Not reported	
Organization:	Not reported	
Owner Contact:	Not reported	
Responsible Party:	CHEVRON PRODUC	CTS CO
RP Address:		D., LA HABRA CA 90632
Program:	LUST	_ ,
Lat/Long:	34.0212962 / -1	
Local Agency Staff:	UNK	
Beneficial Use:	Not reported	
Priority:	Not reported	
Cleanup Fund Id:	Not reported	
Suspended:	Not reported	
Assigned Name:	Not reported	
Summary:	Not reported	
RCRA NonGen / NLR:		
Date form received by agen	cy:03/13/2013	
Facility name:	CHEVRON 93779	
Facility address:	2328 PICO BLVD	
	SANTA MONICA,	CA 90405
EPA ID:	CAD983628926	
Mailing address:	PO BOX 6004	
	SAN RAMON, CA	94583
Contact:	KATHY NORRIS	SLUSHER
Contact address:	PO BOX 6004	
	SAN RAMON, CA	94583
Contact country:	US	
Contact telephone:	877-386-6044	
Contact email:	NAWTDESK@CH	EVRON.COM
EPA Region:	09	
Classification:	Non-Generator	
Description:	Handler: Non-Gen	erators do not presently generate hazardous waste
Owner/Operator Summary:		
Owner/operator name:	KATHY NORRIS S	DLUSHER
Owner/operator address:	Not reported	
Owner/energies	Not reported US	
Owner/operator country:		
Owner/operator telephone: Legal status:	Not reported Private	
Owner/Operator Type:	Operator	
Owner/Op start date:	09/30/2003	
Owner/Op end date:	Not reported	
owner op end date.	Not reported	
Owner/operator name:	CHEVRON USA	
Owner/operator address:	PO BOX 6004	
-	SAN RAMON, CA	94583
Owner/operator country:	US	
Owner/operator telephone:	877-386-6044	
Legal status:	Private	
Owner/Operator Type:	Owner	
Owner/Op start date:	09/30/2003	

Database(s)

EDR ID Number EPA ID Number

0	A Net a		
Owner/Op end da	te: Not r	eported	
Handler Activities Su	mmary:		
U.S. importer of h	azardous waste:	No	
Mixed waste (haz	and radioactive):	No	
Recycler of hazar	dous waste:	No	
Transporter of haz	zardous waste:	No	
Treater, storer or	disposer of HW:	No	
Underground inject	ction activity:	No	
On-site burner exe	emption:	No	
Furnace exemption	n:	No	
Used oil fuel burn	er:	No	
Used oil processo	r:	No	
User oil refiner:		No	
Used oil fuel mark	eter to burner:	No	
Used oil Specifica	tion marketer:	No	
Used oil transfer f		No	
Used oil transport		No	
Historical Generators	. .		
Date form receive		5/2002	
Site name:		VRON STATION NO 93779	
Classification:		Il Quantity Generator	
Classification.	Onia		
. Waste code:	D001		
. Waste name:		TABLE WASTE	
. Waste code:	D018	3	
. Waste name:	BEN	ZENE	
Violation Status:	No vi	iolations found	
FINDS:			
Registry ID:	1100	02872874	
Environmental Inte			
		ous Waste Tracking System - Datamart (HWTS-DATAMART)	
		a with information on hazardous waste shipments for	
	facilities.	porters, and treatment, storage, and disposal	
	RCRAInfo is a na	tional information system that supports the Resource	
	Conservation and	Recovery Act (RCRA) program through the tracking of	
	events and activit	ies related to facilities that generate, transport,	
	and treat, store, o	r dispose of hazardous waste. RCRAInfo allows RCRA	
	program staff to the	rack the notification, permit, compliance, and	
	corrective action a	activities required under RCRA.	
	STATE MASTER		
	Click this hyperlin	k while viewing on your computer to access	

Map ID		MAP FINDINGS		
Direction Distance Elevation	Site		Database(s)	EDR ID Number EPA ID Number
	CHEVRON STATION 9 3779 (Continued	d)		1000685930
	Envid:	1000685930		
	Registry ID:	110002872874		
	DFR URL:	http://echo.epa.gov/detailed-facility-report?fi	d=110002872874	
139	CHEVRON #9-3779		LUST	S103946866
NNE 1/4-1/2	2328 PICO SANTA MONICA, CA 90405		HIST CORTESE	N/A
0.468 mi. 2469 ft.	Site 2 of 2 in cluster I			
Relative:	LUST:			
Higher	Region:	STATE TOPOSTOL 400		
Actual:	Global Id: Latitude:	T0603701439		
165 ft.	Longitude:	34.0212962 -118.4657738		
	Case Type:	LUST Cleanup Site		
	Status:	Completed - Case Closed		
	Status Date:	02/23/2005		
	Lead Agency:	SANTA MONICA, CITY OF		
	Case Worker: Local Agency:	MH SANTA MONICA, CITY OF		
	RB Case Number:	904050198		
	LOC Case Number:	Not reported		
	File Location:	Not reported		
	Potential Media Affect:	Soil		
	Potential Contaminants of Concern: Site History:	Other Solvent or Non-Petroleum Hydrocarbon Not reported		
	Click here to access the California G	GeoTracker records for this facility:		
	Contact:			
	Global Id:	T0603701439		
	Contact Type: Contact Name:	Local Agency Caseworker MONICA HANLEY		
	Organization Name:	SANTA MONICA, CITY OF		
	Address:	333 Olympic Drive - 2nd Floor		
	City:	SANTA MONICA		
	Email:	monica.hanley@smgov.net		
	Phone Number:	Not reported		
	Global Id:	T0603701439		
	Contact Type:	Regional Board Caseworker		
	Contact Name:	YUE RONG		
	Organization Name: Address:	LOS ANGELES RWQCB (REGION 4)		
	City:	320 W. 4TH ST., SUITE 200 Los Angeles		
	Email:	yrong@waterboards.ca.gov		
	Phone Number:	Not reported		
	Status History:	T0000704400		
	Global Id: Status:	T0603701439 Completed - Case Closed		
	Status Date:	02/23/2005		
	Global Id:	T0603701439		
	Status:	Open - Case Begin Date		
	Status Date:	11/11/1999		

Database(s)

EDR ID Number EPA ID Number

CHEVRON #9-3779 (Continued)

Global Id: Status: Status Date:

Regulatory Activities: Global Id: Action Type: Date: Action:

> Global Id: Action Type: Date: Action:

Global Id: Action Type: Date: Action: Leak Reported T0603701439 Other 11/11/1999 Leak Discovery

T0603701439

T0603701439

T0603701439

11/30/1999

Other

02/23/2005

ENFORCEMENT

11/11/1999

Open - Site Assessment

Closure/No Further Action Letter

HIST CORTESE:

Region:	CORTESE
Facility County Code:	19
Reg By:	LTNKA
Reg ld:	904050198

40FISHER AUTO WRECKINGSSW2827 LINCOLN BLVD.1/2-1SANTA MONICA, CA 90407

1/2-1 SANTA MONICA, CA 90 0.540 mi. 2850 ft.

Relative:	ENVIROSTOR:	
Lower	Facility ID:	19750074
	Status:	Refer: Other Agency
Actual:	Status Date:	08/29/1995
49 ft.	Site Code:	Not reported
	Site Type:	Historical
	Site Type Detailed:	* Historical
	Acres:	Not reported
	NPL:	NO
	Regulatory Agencies:	NONE SPECIFIED
	Lead Agency:	NONE SPECIFIED
	Program Manager:	Not reported
	Supervisor:	* Mmonroy
	Division Branch:	Cleanup Chatsworth
	Assembly:	50
	Senate:	26
	Special Program:	Not reported
	Restricted Use:	NO
	Site Mgmt Req:	NONE SPECIFIED
	Funding:	Not reported
	Latitude:	34.00555
	Longitude:	-118.4738
	APN:	NONE SPECIFIED
	Past Use:	NONE SPECIFIED

S103946866

ENVIROSTOR S101481054 N/A

41

South

0.703 mi. 3713 ft. Relative:

1/2-1

MAP FINDINGS

EDR ID Number Database(s) EPA ID Number

FISHER AUTO WRECKING (Continued)

S101481054

Completed Area Name: Completed Sub Area Name Completed Document Type	
Completed Document Type Completed Date: Comments:	 Site Screening 10/27/1992 The site is a City of Santa Monica Development Project. The site investigation report submitted to the Department shows evidence of TPH contamination at the site. The results of the Phase I assessment indicated the potential for soil contamination and groundwater contamination due to the past land use and gw contamination from an unauthorized gasoline release at the adjecent Bonus Car Wash. Groundwater was encountered at 10-12 feet bags. Staff recommends PEA due to the evidence of contamination.
Future Area Name:	Not reported
Future Sub Area Name:	Not reported
Future Document Type:	Not reported
Future Due Date:	Not reported
	•
Schedule Area Name:	Not reported
Schedule Sub Area Name:	Not reported
Schedule Document Type:	Not reported
71	•
Schedule Due Date:	Not reported
Schedule Revised Date:	Not reported

Lower	RCRA-SQG:			
	Date form received by	Date form received by agency: 03/30/1993		
Actual: 33 ft.	Facility name:	BUDGET CLEANERS		

Database(s)

EDR ID Number EPA ID Number

1000820320

BUDGET CLEANERS (Contin	nued)	1
Facility address:	201	LINCOLN
	VEN	ICE, CA 90291
EPA ID:	CAD	983663543
Mailing address:	LINC	COLN
	VEN	ICE, CA 90291
Contact:		E LOPEZ
Contact address:		LINCOLN
		ICE, CA 90291
Contact country:	US	303 6163
Contact telephone: Contact email:	• •) 392-6162
EPA Region:	09	reported
Classification:		II Small Quantity Generator
Description:		der: generates more than 100 and less than 1000 kg of hazardous
Decomption	wast haza wast	e during any calendar month and accumulates less than 6000 kg of irdous waste at any time; or generates 100 kg or less of hazardous e during any calendar month, and accumulates more than 1000 kg of
	haza	rdous waste at any time
a (a) -		
Owner/Operator Summary:		
Owner/operator name:		
Owner/operator address:	-	
Owner/operator country:		ICE, CA 90291 reported
Owner/operator telephone) 392-6162
Legal status:	Priva	
Owner/Operator Type:	Own	
Owner/Op start date:	Not r	reported
Owner/Op end date:		eported
Handler Activities Summary: U.S. importer of hazardous waste: Mixed waste (haz. and radioactive): Recycler of hazardous waste: Transporter of hazardous waste: Treater, storer or disposer of HW: Underground injection activity: On-site burner exemption: Furnace exemption: Used oil fuel burner: Used oil fuel burner: Used oil processor: User oil refiner:		No No No No No No No
Used oil fuel marketer to		No
Used oil Specification ma	rketer:	No
Used oil transfer facility: Used oil transporter:		No No
Violation Status:	No v	iolations found
ENVIROSTOR:		
Facility ID:	60000337	
Status:	Certified	
Status Date:	06/09/200	19
Site Code:	301272	Cleanup
Site Type: Site Type Detailed:	Voluntary Voluntary	
Acres:	0.62	ordanup

Database(s)

EDR ID Number EPA ID Number

1000820320

BUDGET CLEANERS (Continued)

500	OEI OLEANENO (OONA	nucu	,
	NPL:	NO	
	Regulatory Agencies:	SME	BRP
	Lead Agency:	SME	BRP
	Program Manager:	Jess	sy Fierro
	Supervisor:	Juli	Propes
	Division Branch:		anup Chatsworth
	Assembly:	62	
	Senate:	26	
	Special Program:	Volu	Intary Cleanup Program
	Restricted Use:	NO	
	Site Mgmt Reg:	NO	NE SPECIFIED
	Funding:		ponsible Party
	Latitude:		0134
	Longitude:		3.4685
	APN:		0019056
	Past Use:		(CLEANING
	Potential COC:		achloroethylene (PCE Trichloroethylene (TCE
	Confirmed COC:		achloroethylene (PCE Trichloroethylene (TCE
	Potential Description:		L, SV
	Alias Name:		99 Cent Store
	Alias Type:		Alternate Name
	Alias Name:		CPI
	Alias Type:		Alternate Name
	Alias Name:		Former Budget Dry Cleaners
	Alias Type:		Alternate Name
	Alias Name:		4240019056
	Alias Type:		APN
	Alias Name:		110033613472
	Alias Type:		EPA (FRS #)
	Alias Name:		301272
	Alias Type:		Project Code (Site Code)
	Alias Name:		60000337
	Alias Type:		Envirostor ID Number
~			
C	ompleted Info:		
	Completed Area Name:		PROJECT WIDE
	Completed Sub Area Nar		Not reported
	Completed Document Ty	pe:	Pilot/Treatability Study Report
	Completed Date:		04/08/2008
	Comments:		The report summarized previous site data and data from recent SVE
			pilot testing. The report also proposes to continue the soil vapor
			extraction.
	Completed Area Name:		PROJECT WIDE
	Completed Sub Area Nar		•
	Completed Document Ty	pe.	Fieldwork
	Completed Date:		06/17/2008
	Comments:		SVE shut-off. Rebound test to be scheduled in 30 days.
	Completed Area Name:		PROJECT WIDE
	Completed Sub Area Nar		Not reported
	Completed Document Ty		Site Characterization Workplan
	Completed Document Ty	pe.	05/08/2008
	Completed Date.		The Workplan proposes to conduct off-site soil gas and groundwater
	Commonto.		sampling.
			oumping.
	Completed Area Name:		PROJECT WIDE
	Completed Sub Area Nar	me.	Not reported
	Completed Out Alea Nal	. i.c.	notropolicu

Database(s)

EDR ID Number EPA ID Number

1000820320

BUDGET CLEANERS (Continued	BUDGET CLEANERS (Continued)			
Completed Document Type: Completed Date: Comments:	Fact Sheets 05/08/2008 Work Notice for supplemental off-site soil gas and groundwater sampling.			
Completed Area Name: Completed Sub Area Name: Completed Document Type: Completed Date: Comments:	PROJECT WIDE Not reported Fieldwork 06/30/2008 Well installation took place on June 26 (MW-2 and 3) and on June 30 (MW-1) with the limited access.			
Completed Area Name: Completed Sub Area Name: Completed Document Type: Completed Date: Comments:	PROJECT WIDE Not reported Fieldwork 09/19/2008 s			
Completed Area Name: Completed Sub Area Name: Completed Document Type: Completed Date: Comments:	PROJECT WIDE Not reported Remedial Action Completion Report 04/09/2009 DTSC approved Completion Report which described SVE activities and confirmation sampling and removed elevated levels of PCE from the Site.			
Completed Area Name: Completed Sub Area Name: Completed Document Type: Completed Date: Comments:	PROJECT WIDE Not reported Certification 04/09/2009 Proponent, Combined Properties Inc. completed Soil Vapor Extraction activities with confirmation sampling. DTSC certified Site.			
Completed Area Name: Completed Sub Area Name: Completed Document Type: Completed Date: Comments:	PROJECT WIDE Not reported Voluntary Cleanup Agreement 06/28/2006 Not reported			
Completed Area Name: Completed Sub Area Name: Completed Document Type: Completed Date: Comments:	PROJECT WIDE Not reported Site Characterization Workplan 08/10/2006 Workplan to conduct soil, soil vapor, groundwater and indoor air sampling has been approved.			
Completed Area Name: Completed Sub Area Name: Completed Document Type: Completed Date: Comments:	PROJECT WIDE Not reported Fieldwork 08/25/2006 Fieldwork included soil matrix, soil gas, groundwater, indoor air sampling.			
Completed Area Name: Completed Sub Area Name: Completed Document Type: Completed Date:	PROJECT WIDE Not reported Site Characterization Report 12/06/2006			

EDR ID Number Database(s)

EPA ID Number

BUDGET CLEANERS (Continued)	1000820320
Comments:	The report summarized limited soil vapor sampling. Additional Characterization is required.	
Completed Area Name: Completed Sub Area Name: Completed Document Type: Completed Date: Comments:	PROJECT WIDE Not reported Removal Action Workplan 08/17/2007 Proponent has proposed installing a Soil Vapor Extraction well for Pilot Testing along with monitoring wells. Proponent will also evaluate off-site and on-site impact.	
Completed Area Name: Completed Sub Area Name: Completed Document Type: Completed Date: Comments:	PROJECT WIDE Not reported Quality Assurance Workplan 05/08/2007 Not reported	
Completed Area Name: Completed Sub Area Name: Completed Document Type: Completed Date: Comments:	PROJECT WIDE Not reported Fieldwork 09/12/2007 Testing was conducted to determine if extraction will be effective.	
Future Area Name: Future Sub Area Name: Future Document Type: Future Due Date: Schedule Area Name: Schedule Sub Area Name: Schedule Document Type: Schedule Due Date: Schedule Revised Date:	Not reported Not reported Not reported Not reported Not reported Not reported Not reported Not reported Not reported	
VCP:		
Facility ID: Site Type: Site Type Detail: Site Mgmt. Req.: Acres: National Priorities List: Cleanup Oversight Agencies: Lead Agency: Lead Agency Description: Project Manager: Supervisor: Division Branch: Site Code: Assembly: Senate: Special Programs Code: Status: Status Date: Restricted Use: Funding: Lat/Long: APN: Past Use:	60000337 Voluntary Cleanup NONE SPECIFIED 0.62 NO SMBRP DTSC - Site Cleanup Program Jessy Fierro Juli Propes Cleanup Chatsworth 301272 62 26 Voluntary Cleanup Program Certified 06/09/2009 NO Responsible Party 34.00134 / -118.4685 4240019056 DRY CLEANING	

Database(s)

EDR ID Number EPA ID Number

BUDGET CLEANERS (Continued)

1000820320

Potential COC: Confirmed COC: Potential Description: Alias Name: Alias Type: Alias Name: Alias Type:	30022, 30027 30022,30027 SOIL, SV 99 Cent Store Alternate Name CPI Alternate Name Former Budget Dry Cleaners Alternate Name 4240019056 APN 110033613472 EPA (FRS #) 301272 Project Code (Site Code) 60000337 Envirostor ID Number
Completed Info: Completed Area Name: Completed Sub Area Name: Completed Document Type: Completed Date: Comments:	PROJECT WIDE Not reported Pilot/Treatability Study Report 04/08/2008 The report summarized previous site data and data from recent SVE pilot testing. The report also proposes to continue the soil vapor extraction.
Completed Area Name: Completed Sub Area Name: Completed Document Type: Completed Date: Comments:	PROJECT WIDE Not reported Fieldwork 06/17/2008 SVE shut-off. Rebound test to be scheduled in 30 days.
Completed Area Name: Completed Sub Area Name: Completed Document Type: Completed Date: Comments:	PROJECT WIDE Not reported Site Characterization Workplan 05/08/2008 The Workplan proposes to conduct off-site soil gas and groundwater sampling.
Completed Area Name: Completed Sub Area Name: Completed Document Type: Completed Date: Comments:	PROJECT WIDE Not reported Fact Sheets 05/08/2008 Work Notice for supplemental off-site soil gas and groundwater sampling.
Completed Area Name: Completed Sub Area Name: Completed Document Type: Completed Date: Comments:	PROJECT WIDE Not reported Fieldwork 06/30/2008 Well installation took place on June 26 (MW-2 and 3) and on June 30 (MW-1) with the limited access.
Completed Area Name: Completed Sub Area Name: Completed Document Type: Completed Date:	PROJECT WIDE Not reported Fieldwork 09/19/2008

Database(s)

EDR ID Number EPA ID Number

1000820320

BUDGET CLEANERS (Continued) Comments: s PROJECT WIDE Completed Area Name: Completed Sub Area Name: Not reported Completed Document Type: **Remedial Action Completion Report** Completed Date: 04/09/2009 Comments: DTSC approved Completion Report which described SVE activities and confirmation sampling and removed elevated levels of PCE from the Site. PROJECT WIDE Completed Area Name: Completed Sub Area Name: Not reported Completed Document Type: Certification Completed Date: 04/09/2009 Comments: Proponent, Combined Properties Inc. completed Soil Vapor Extraction activities with confirmation sampling. DTSC certified Site. PROJECT WIDE Completed Area Name: Completed Sub Area Name: Not reported Voluntary Cleanup Agreement Completed Document Type: Completed Date: 06/28/2006 Comments: Not reported Completed Area Name: PROJECT WIDE Completed Sub Area Name: Not reported Site Characterization Workplan Completed Document Type: Completed Date: 08/10/2006 Comments: Workplan to conduct soil, soil vapor, groundwater and indoor air sampling has been approved. PROJECT WIDE Completed Area Name: Completed Sub Area Name: Not reported Completed Document Type: Fieldwork Completed Date: 08/25/2006 Comments: Fieldwork included soil matrix, soil gas, groundwater, indoor air sampling. Completed Area Name: PROJECT WIDE Completed Sub Area Name: Not reported Completed Document Type: Site Characterization Report Completed Date: 12/06/2006 Comments: The report summarized limited soil vapor sampling. Additional Characterization is required. Completed Area Name: PROJECT WIDE Completed Sub Area Name: Not reported Completed Document Type: Removal Action Workplan Completed Date: 08/17/2007 Comments: Proponent has proposed installing a Soil Vapor Extraction well for Pilot Testing along with monitoring wells. Proponent will also evaluate off-site and on-site impact. PROJECT WIDE Completed Area Name: Completed Sub Area Name: Not reported Completed Document Type: Quality Assurance Workplan Completed Date: 05/08/2007 Comments: Not reported

Database(s)

EDR ID Number EPA ID Number

1000820320

BUDGET CLEANERS (Continued)

SUL	GET CLEANERS (Continu	ed)
	Completed Area Name: Completed Sub Area Name Completed Document Type Completed Date: Comments:	
	Future Area Name: Future Sub Area Name: Future Document Type: Future Due Date: Schedule Area Name: Schedule Sub Area Name: Schedule Document Type: Schedule Due Date: Schedule Revised Date:	Not reported Not reported Not reported Not reported Not reported Not reported Not reported Not reported
F	INDS:	
	Registry ID:	110002895760
Environmental Interest/Information System RCRAInfo is a national information system that supports the Resource Conservation and Recovery Act (RCRA) program through the tracking of events and activities related to facilities that generate, transport, and treat, store, or dispose of hazardous waste. RCRAInfo allows RCRA program staff to track the notification, permit, compliance, and corrective action activities required under RCRA.		
		i in in the second s

<u>Click this hyperlink</u> while viewing on your computer to access additional FINDS: detail in the EDR Site Report.

ECHO:

Envid: Registry ID: DFR URL: 1000820320 110002895760 http://echo.epa.gov/detailed-facility-report?fid=110002895760

HAZNET:

AZNET:	
envid:	1000820320
Year:	1995
GEPAID:	CAD983663543
Contact:	MIKE LOPEZ
Telephone:	3103926162
Mailing Name:	Not reported
Mailing Address:	201 LINCOLN BLVD
Mailing City, St, Zip:	VENICE, CA 902912809
Gen County:	Not reported
TSD EPA ID:	CAD981397417
TSD County:	Not reported
Waste Category:	Halogenated solvents (chloroforms, methyl chloride, perchloroethylene,
	etc)
Disposal Method:	Recycler
Tons:	.0917
Cat Decode:	Not reported
Method Decode:	Not reported
Facility County:	Los Angeles

Database(s)

EDR ID Number EPA ID Number

J42 ENE	CLOVER MIL AIRFIELD		ENVIROSTOR	S107736140 N/A
1/2-1 0.722 mi.	SANTA MONICA, CA			
3811 ft.	Site 1 of 2 in cluster J			
0.722 mi.		•		
	Schedule Area Name: Schedule Sub Area Name	Not reported		
	Schedule Document Type			
	Schedule Due Date:	Not reported		
	Schedule Revised Date:	Not reported		

Database(s)

EDR ID Number EPA ID Number

J43	SAN YSIDRO GFA P76B		ENVIROSTOR	S107737263
ENE 1/2-1	SAN YSIDRO, CA			N/A
0.722 mi. 3811 ft.	Site 2 of 2 in cluster J			
Relative: Higher Actual: 147 ft.	ENVIROSTOR: Facility ID: Status: Status Date:	80000465 Inactive - Needs Evaluation 07/01/2005		
	Site Code: Site Type: Site Type Detailed: Acres: NPL:	Not reported Military Evaluation FUDS Not reported NO		
	Regulatory Agencies: Lead Agency: Program Manager: Supervisor: Division Branch:	SMBRP SMBRP Not reported Douglas Bautista Cleanup Cypress		
	Assembly: Senate: Special Program:	50 26 Not reported		
	Restricted Use: Site Mgmt Req:	NO NONE SPECIFIED DERA		
	Funding: Latitude: Longitude:	34.01666 -118.4555		
	APN: Past Use: Potential COC:	NONE SPECIFIED NONE SPECIFIED NONE SPECIFIED		
	Confirmed COC: Potential Description: Alias Name:	NONE SPECIFIED NONE SPECIFIED CA99799F561400		
	Alias Type: Alias Name:	Federal Facility ID J09CA0612		
	Alias Type: Alias Name: Alias Type:	INPR 80000465 Envirostor ID Number		
	Completed Info: Completed Area Name:	Not reported		
	Completed Sub Area Nan Completed Document Ty Completed Date:	ne: Not reported		
	Comments:	Not reported		
	Future Area Name:	Not reported		
	Future Sub Area Name: Future Document Type: Future Due Date:	Not reported Not reported Not reported		
	Schedule Area Name: Schedule Sub Area Name Schedule Document Type	Not reported		
	Schedule Due Date: Schedule Revised Date:	Not reported Not reported		

Database(s)

EDR ID Number EPA ID Number

44 North 1/2-1 0.810 mi. 4276 ft.	EXTRA SPACE 1707 CLOVERFIELD BLVD. SANTA MONICA, CA 90404	ENVIROSTOR S108741820 SLIC N/A VCP DEED
4276 ft. Relative: Higher Actual: 153 ft.	ENVIROSTOR: Facility ID: Status: Status Date: Site Code: Site Type: Site Type Detailed: Acres: NPL: Regulatory Agencies: Lead Agency: Program Manager: Supervisor: Division Branch: Assembly: Senate: Special Program: Restricted Use: Site Mgmt Req: Funding: Latitude: Longitude: APN: Past Use: Potential COC:	60000517 Certified O&M - Land Use Restrictions Only 01/24/2013 301310 Voluntary Cleanup Voluntary Cleanup 1.8 NO SMBRP SMBRP Jess Villamayor Philip Chandler Cleanup Chatsworth 50 26 CLRRA Liability Immunity (AB 389) YES NONE SPECIFIED Responsible Party 34.02700 -118.4710 4268014013 AEROSPACE MANUFACTURING/MAINTENANCE, FUEL - VEHICLE STORAGE/ REFUELING, HAZARDOUS WASTE STORAGE - TANKS/CONTAINERS Asbestos Containing Materials (ACM Total Chromium (1:6 ratio Cr VI:Cr III Lead Tetrachloroethylene (PCE TPH-diesel TPH-gas TPH-MOTOR OIL Trichloroethylene (TCE Vinyl chloride n-Butylbenzene sec-Butylbenzene tert-Butylbenzene Carbon tetrachloride Chloroform 1,1-Dichloroethane 1,2-Dichloroethane (EDC Ethylbenzene Toluene
	Confirmed COC:	1,1,2-Trichloroethane Trichlorofluoromethane Xylenes 40001-NO Toluene 1,1,2-Trichloroethane Trichlorofluoromethane Tetrachloroethylene (PCE TPH-diesel TPH-gas Trichloroethylene (TCE Vinyl chloride n-Butylbenzene sec-Butylbenzene 30105-NO Carbon tetrachloride Chloroform 1,1-Dichloroethane 1,2-Dichloroethane (EDC 30272-NO Total Chromium (1:6 ratio Cr VI:Cr III Lead TPH-MOTOR OIL Xylenes
	Potential Description: Alias Name: Alias Type: Alias Name: Alias Type: Alias Name: Alias Type: Alias Name: Alias Type: Completed Info: Completed Info: Completed Area Name: Completed Sub Area Nam Completed Document Ty Completed Date: Completed Date:	IA, OTH, SOIL, SV 4268014013 APN 110033617209 EPA (FRS #) 301310 Project Code (Site Code) 60000517 Envirostor ID Number PROJECT WIDE ne: Not reported

PROJECT WIDE

Not reported

03/19/2007

Not reported

Not reported

03/19/2007

Not reported

03/19/2007

19, 2007.

Not reported

03/19/2007

19, 2007.

Not reported

19,2007

Phase 1

Database(s)

EDR ID Number **EPA ID Number**

S108741820

EXTRA SPACE (Continued) Completed Area Name:

Completed Date:

Completed Date:

Completed Date:

Completed Date:

Completed Date:

Comments:

Comments:

Comments:

Comments:

Comments:

Completed Sub Area Name:

Completed Document Type:

Completed Sub Area Name:

Completed Document Type:

Completed Area Name:

Completed Area Name:

Completed Area Name:

Completed Area Name:

Completed Sub Area Name:

Completed Sub Area Name:

Completed Document Type:

Completed Sub Area Name:

Completed Document Type:

Preliminary Endangerment Assessment Report PROJECT WIDE Site Characterization Report DTSC AAI comment letter and memo mailed out to Extra Space on March PROJECT WIDE DTSC mailed out AAI comment letter and memo to Extra Space on March PROJECT WIDE Tank Removal Report DTSC mailed out AAI comment letter and memo to Extra Space on March PROJECT WIDE Site Characterization Workplan

Completed Document Type: 08/10/2007 SVE Pilot Test is conditional approved pending incorporation of DTSC comments into the SVE Pilot Test.

PROJECT WIDE Completed Area Name: Completed Sub Area Name: Not reported Completed Document Type: Fieldwork Completed Date: 09/18/2007 Comments: SVE Pilot Test Installed.

Completed Area Name: Completed Sub Area Name: Not reported Completed Document Type: Completed Date: 04/08/2008 Comments:

PROJECT WIDE Pilot/Treatability Study Report DTSC commented on lacking information, these will be addressed in the Response Plan.

Completed Area Name:	PROJECT WIDE
Completed Sub Area Name:	Not reported
Completed Document Type:	AB 389 Response Plan
Completed Date:	07/10/2008
Comments:	Response Plan approved without changes.

Completed Area Name: PROJECT WIDE Completed Sub Area Name: Not reported Completed Document Type: Fieldwork Completed Date: 10/16/2008

Database(s)

EDR ID Number EPA ID Number

S108741820

EXTRA SPACE (Continued)

RA SPACE (Continued)		51
Comments:	Installation and extra sampling completed.	
Completed Area Name: Completed Sub Area Name: Completed Document Type: Completed Date: Comments:	PROJECT WIDE Not reported Soil Vapor Extraction Monitoring Report 10/14/2008 Not reported	
Completed Area Name: Completed Sub Area Name: Completed Document Type: Completed Date: Comments:	PROJECT WIDE Not reported Monitoring Report 11/03/2008 Not reported	
Completed Area Name: Completed Sub Area Name: Completed Document Type: Completed Date: Comments:	PROJECT WIDE Not reported Monitoring Report 02/17/2009 No comments	
Completed Area Name: Completed Sub Area Name: Completed Document Type: Completed Date: Comments:	PROJECT WIDE Not reported Monitoring Report 08/18/2009 Comments sent to RP to modify testing/reporting methods.	
Completed Area Name: Completed Sub Area Name: Completed Document Type: Completed Date: Comments:	PROJECT WIDE Not reported Monitoring Report 12/01/2009 No comments sent, comments will be made on the Dec 1, 2009 Soil Gas Survey Sampling Report that summarizes the SVE.	
Completed Area Name: Completed Sub Area Name: Completed Document Type: Completed Date: Comments:	PROJECT WIDE Not reported Monitoring Report 12/01/2009 Document was reviewed, comments will be made on the Dec 1, 2009 Soil Gas Survey Sampling Report that summarizes the SVE.	
Completed Area Name: Completed Sub Area Name: Completed Document Type: Completed Date: Comments:	PROJECT WIDE Not reported Monitoring Report 04/05/2010 Comments sent.	
Completed Area Name: Completed Sub Area Name: Completed Document Type: Completed Date: Comments:	PROJECT WIDE Not reported Monitoring Report 07/27/2010 Reviewed with no comments.	
Completed Area Name: Completed Sub Area Name: Completed Document Type: Completed Date: Comments:	PROJECT WIDE Not reported Monitoring Report 12/08/2010 Eng comments will be consolidated with the 3rd quarter report.	

Database(s)

EDR ID Number EPA ID Number

EXTRA SPACE (Continued)

TRA SPACE (Continued)	
Completed Area Name:	PROJECT WIDE
Completed Sub Area Name:	Not reported
Completed Document Type:	Operations and Maintenance Report
Completed Date:	06/08/2011
Comments:	Not reported
Completed Area Name: Completed Sub Area Name: Completed Document Type: Completed Date: Comments:	PROJECT WIDE Not reported Monitoring Report 04/27/2012 Groundwater sampling of all wells and soil confirmation samples are still needed.
Completed Area Name: Completed Sub Area Name: Completed Document Type: Completed Date: Comments:	PROJECT WIDE Not reported Other Report 04/27/2012 Emailed approval of a draft workplan. Asked them to submit a cleaned up version for the file.
Completed Area Name:	PROJECT WIDE
Completed Sub Area Name:	Not reported
Completed Document Type:	Removal Action Completion Report
Completed Date:	11/13/2012
Comments:	Consists of other documents.
Completed Area Name:	PROJECT WIDE
Completed Sub Area Name:	Not reported
Completed Document Type:	Land Use Restriction Monitoring Report
Completed Date:	06/29/2016
Comments:	Not reported
Completed Area Name:	PROJECT WIDE
Completed Sub Area Name:	Not reported
Completed Document Type:	CEQA - Notice of Exemption
Completed Date:	06/18/2008
Comments:	NOE signed and sent to CEQA group.
Completed Area Name: Completed Sub Area Name: Completed Document Type: Completed Date: Comments:	PROJECT WIDE Not reported Land Use Restriction 01/24/2013 LUC signed, use ok for commercial, industrial, multi-use, condo/apt on 2nd floor, park land
Completed Area Name:	PROJECT WIDE
Completed Sub Area Name:	Not reported
Completed Document Type:	Certification
Completed Date:	01/24/2013
Comments:	Not reported
Future Area Name: Future Sub Area Name: Future Document Type: Future Due Date: Schedule Area Name: Schedule Sub Area Name:	Not reported Not reported Not reported Not reported Not reported

Database(s)

EDR ID Number EPA ID Number

S108741820

EXTRA SPACE (Continued)

Schedule Document Type:	Not reported
Schedule Due Date:	Not reported
Schedule Revised Date:	Not reported

SLIC:

Region:	STATE
Facility Status:	Open - Inactive
Status Date:	02/02/2015
Global Id:	SL0603767271
Lead Agency:	DEPARTMENT OF TOXIC SUBSTANCES CONTROL
Lead Agency Case Number:	60000517
Latitude:	34.026951
Longitude:	-118.471221
Case Type:	Cleanup Program Site
Case Worker:	Not reported
Local Agency:	Not reported
RB Case Number:	1160
File Location:	Not reported
Potential Media Affected:	Aquifer used for drinking water supply
Potential Contaminants of Concern:	Trichloroethylene (TCE)
Site History:	Not reported

Click here to access the California GeoTracker records for this facility:

VCP:

CP:	
Facility ID:	60000517
Site Type:	Voluntary Cleanup
Site Type Detail:	Voluntary Cleanup
Site Mgmt. Req.:	NONE SPECIFIED
Acres:	1.8
National Priorities List:	NO
Cleanup Oversight Agencies:	SMBRP
Lead Agency:	SMBRP
Lead Agency Description:	DTSC - Site Cleanup Program
Project Manager:	Jess Villamayor
Supervisor:	Philip Chandler
Division Branch:	Cleanup Chatsworth
Site Code:	301310
Assembly:	50
Senate:	26
Special Programs Code:	CLRRA Liability Immunity (AB 389)
Status:	Certified O&M - Land Use Restrictions Only
Status Date:	01/24/2013
Restricted Use:	YES
Funding:	Responsible Party
Lat/Long:	34.02700 / -118.4710
APN:	4268014013
Past Use:	AEROSPACE MANUFACTURING/MAINTENANCE, FUEL - VEHICLE STORAGE/
	REFUELING, HAZARDOUS WASTE STORAGE - TANKS/CONTAINERS
Potential COC:	40001, 30005, 30013, 30022, 30024, 30025, 3002502, 30027, 30028,
	30103, 30104, 30105, 30116, 30136, 30192, 30193, 30272, 30550, 30564,
	30565, 30593
Confirmed COC:	40001-NO,30550,30564,30565,30022,30024,30025,30027,30028,30103,30104,
	30105-NO,30116,30136,30192,30193,30272-NO,30005,30013,3002502,30593
Potential Description:	IA, OTH, SOIL, SV
Alias Name:	4268014013

Database(s)

EDR ID Number EPA ID Number

EXTRA SPACE (Continued)

S108741820

XTRA SPACE (Continued)		S
Alias Type: Alias Name: Alias Type: Alias Name: Alias Type: Alias Name:	APN 110033617209 EPA (FRS #) 301310 Project Code (Site Code) 60000517	
Alias Type: Completed Info: Completed Area Name:	Envirostor ID Number PROJECT WIDE	
Completed Sub Area Name: Completed Document Type: Completed Date: Comments:	Not reported California Land Reuse and Revitalization Agreement 11/21/2006 Not reported	
Completed Area Name: Completed Sub Area Name: Completed Document Type: Completed Date: Comments:	PROJECT WIDE Not reported Preliminary Endangerment Assessment Report 03/19/2007 Not reported	
Completed Area Name: Completed Sub Area Name: Completed Document Type: Completed Date: Comments:	PROJECT WIDE Not reported Site Characterization Report 03/19/2007 DTSC AAI comment letter and memo mailed out to Extra Space on March 19, 2007	
Completed Area Name: Completed Sub Area Name: Completed Document Type: Completed Date: Comments:	PROJECT WIDE Not reported Phase 1 03/19/2007 DTSC mailed out AAI comment letter and memo to Extra Space on March 19, 2007.	
Completed Area Name: Completed Sub Area Name: Completed Document Type: Completed Date: Comments:	PROJECT WIDE Not reported Tank Removal Report 03/19/2007 DTSC mailed out AAI comment letter and memo to Extra Space on March 19, 2007.	
Completed Area Name: Completed Sub Area Name: Completed Document Type: Completed Date: Comments:	PROJECT WIDE Not reported Site Characterization Workplan 08/10/2007 SVE Pilot Test is conditional approved pending incorporation of DTSC comments into the SVE Pilot Test.	
Completed Area Name: Completed Sub Area Name: Completed Document Type: Completed Date: Comments:	PROJECT WIDE Not reported Fieldwork 09/18/2007 SVE Pilot Test Installed.	
Completed Area Name: Completed Sub Area Name: Completed Document Type:	PROJECT WIDE Not reported Pilot/Treatability Study Report	

Database(s)

EDR ID Number EPA ID Number

EXTRA SPACE (Continued)

RA SPACE (Continued)		S108741820
Completed Date: Comments:	04/08/2008 DTSC commented on lacking information, these will be addressed in the Response Plan.	
Completed Area Name: Completed Sub Area Name: Completed Document Type: Completed Date: Comments:	PROJECT WIDE Not reported AB 389 Response Plan 07/10/2008 Response Plan approved without changes.	
Completed Area Name: Completed Sub Area Name: Completed Document Type: Completed Date: Comments:	PROJECT WIDE Not reported Fieldwork 10/16/2008 Installation and extra sampling completed.	
Completed Area Name: Completed Sub Area Name: Completed Document Type: Completed Date: Comments:	PROJECT WIDE Not reported Soil Vapor Extraction Monitoring Report 10/14/2008 Not reported	
Completed Area Name: Completed Sub Area Name: Completed Document Type: Completed Date: Comments:	PROJECT WIDE Not reported Monitoring Report 11/03/2008 Not reported	
Completed Area Name: Completed Sub Area Name: Completed Document Type: Completed Date: Comments:	PROJECT WIDE Not reported Monitoring Report 02/17/2009 No comments	
Completed Area Name: Completed Sub Area Name: Completed Document Type: Completed Date: Comments:	PROJECT WIDE Not reported Monitoring Report 08/18/2009 Comments sent to RP to modify testing/reporting methods.	
Completed Area Name: Completed Sub Area Name: Completed Document Type: Completed Date: Comments:	PROJECT WIDE Not reported Monitoring Report 12/01/2009 No comments sent, comments will be made on the Dec 1, 2009 Soil Gas Survey Sampling Report that summarizes the SVE.	
Completed Area Name: Completed Sub Area Name: Completed Document Type: Completed Date: Comments:	PROJECT WIDE Not reported Monitoring Report 12/01/2009 Document was reviewed, comments will be made on the Dec 1, 2009 Soil Gas Survey Sampling Report that summarizes the SVE.	
Completed Area Name: Completed Sub Area Name: Completed Document Type:	PROJECT WIDE Not reported Monitoring Report	

Database(s)

EDR ID Number EPA ID Number

EXTRA SPACE (Continued)

RA SPACE (Continued)	
Completed Date:	04/05/2010
Comments:	Comments sent.
Completed Area Name:	PROJECT WIDE
Completed Sub Area Name:	Not reported
Completed Document Type:	Monitoring Report
Completed Date:	07/27/2010
Comments:	Reviewed with no comments.
Completed Area Name:	PROJECT WIDE
Completed Sub Area Name:	Not reported
Completed Document Type:	Monitoring Report
Completed Date:	12/08/2010
Comments:	Eng comments will be consolidated with the 3rd quarter report.
Completed Area Name:	PROJECT WIDE
Completed Sub Area Name:	Not reported
Completed Document Type:	Operations and Maintenance Report
Completed Date:	06/08/2011
Comments:	Not reported
Completed Area Name: Completed Sub Area Name: Completed Document Type: Completed Date: Comments:	PROJECT WIDE Not reported Monitoring Report 04/27/2012 Groundwater sampling of all wells and soil confirmation samples are still needed.
Completed Area Name: Completed Sub Area Name: Completed Document Type: Completed Date: Comments:	PROJECT WIDE Not reported Other Report 04/27/2012 Emailed approval of a draft workplan. Asked them to submit a cleaned up version for the file.
Completed Area Name:	PROJECT WIDE
Completed Sub Area Name:	Not reported
Completed Document Type:	Removal Action Completion Report
Completed Date:	11/13/2012
Comments:	Consists of other documents.
Completed Area Name:	PROJECT WIDE
Completed Sub Area Name:	Not reported
Completed Document Type:	Land Use Restriction Monitoring Report
Completed Date:	06/29/2016
Comments:	Not reported
Completed Area Name:	PROJECT WIDE
Completed Sub Area Name:	Not reported
Completed Document Type:	CEQA - Notice of Exemption
Completed Date:	06/18/2008
Comments:	NOE signed and sent to CEQA group.
Completed Area Name:	PROJECT WIDE
Completed Sub Area Name:	Not reported
Completed Document Type:	Land Use Restriction
Completed Date:	01/24/2013

EDR ID Number Database(s) EPA ID Number

EXTRA SPACE (Continued)

Comments:

S108741820

LUC signed, use ok for commercial, industrial, multi-use, condo/apt on 2nd floor, park land

Completed Area Name: Completed Sub Area Name: Completed Document Type: Completed Date:	PROJECT WIDE Not reported Certification 01/24/2013
Comments:	Not reported
Future Area Name:	Not reported

Future Area Name.	Not reported
Future Sub Area Name:	Not reported
Future Document Type:	Not reported
Future Due Date:	Not reported
Schedule Area Name:	Not reported
Schedule Sub Area Name:	Not reported
Schedule Document Type:	Not reported
Schedule Due Date:	Not reported
Schedule Revised Date:	Not reported

DEED:

Envirostor ID:	60000517	
Area:	PROJECT WIDE	
Sub Area:	Not reported	
Site Type:	VOLUNTARY CLEANUP	
Status:	CERTIFIED O&M - LAND USE RESTRICTIONS ONLY	
Agency:	Not reported	
Covenant Uploaded: Not reported		
Deed Date(s):	01/24/2013	

45 SANTA MONICA HOUSING PROJECT

SANTA MAONICA, CA

North

1/2-1 0.816 mi. 4309 ft.

Relative: Higher

Actual:

155 ft.

ENVIROSTOR: Facility ID: 80001138 Status: Inactive - Needs Evaluation Status Date: 07/01/2005 Site Code: Not reported Site Type: Military Evaluation Site Type Detailed: FUDS Acres: Not reported NPL: NO SMBRP **Regulatory Agencies:** SMBRP Lead Agency: Not reported Program Manager: Douglas Bautista Supervisor: Division Branch: Cleanup Cypress Assembly: 50 Senate: 26 Special Program: Not reported Restricted Use: NO Site Mgmt Req: NONE SPECIFIED Funding: DERA 34.02666 Latitude: -118.4666 Longitude:

ENVIROSTOR S107737279 N/A

Latitude:

MAP FINDINGS

Database(s)

EDR ID Number EPA ID Number

SANTA MONICA HOUSING PROJECT (Continued)

	•••••••••••••••••••••••••••••••••••••••		
	APN: Past Use: Potential COC: Confirmed COC: Potential Description: Alias Name: Alias Type: Alias Name: Alias Type: Alias Name: Alias Type: Alias Name: Alias Type: Alias Type:	NON NON NON	NE SPECIFIED NE SPECIFIED NE SPECIFIED NE SPECIFIED Santa Monica Housing Project Alternate Name CA99799FA46700 Federal Facility ID J09CA7440 INPR 80001138 Envirostor ID Number
	Completed Info: Completed Area Name: Completed Sub Area Na Completed Document Ty Completed Date: Comments:		Not reported Not reported Not reported Not reported Not reported
	Future Area Name: Future Sub Area Name: Future Document Type: Future Due Date:		Not reported Not reported Not reported Not reported
	Schedule Area Name: Schedule Sub Area Nam Schedule Document Typ Schedule Due Date: Schedule Revised Date:		Not reported Not reported Not reported Not reported Not reported
46 West 1/2-1 0.821 mi. 4337 ft.	SANTA MONICA HIGH SCHO 601 PICO BOULEVARD SANTA MONICA, CA 90405	OOL	
Relative: Lower	ENVIROSTOR: Facility ID:	6000	01203
Actual: 101 ft.	Status: Status Date: Site Code: Site Type: Site Type Detailed: Acres: NPL: Regulatory Agencies: Lead Agency: Program Manager: Supervisor: Division Branch:	05/1 3046 Scho 5.8 NO SME SME Ivy 0 Shal Sout	bol Investigation bol BRP
	Assembly: Senate: Special Program: Restricted Use: Site Mgmt Req: Funding: Latitude:	NO NON	reported NE SPECIFIED pol District

34.011

S107737279

ENVIROSTOR S100944418 SCH N/A NPDES

Database(s)

EDR ID Number EPA ID Number

S100944418

SANTA MONICA HIGH SCHOOL (Continued)

Cleanup Oversight Agencies: SMBRP

Longitude: -118.485 APN: 4290-003-901 SCHOOL - HIGH SCHOOL Past Use: Potential COC: Under Investigation Confirmed COC: NONE SPECIFIED Potential Description: UE 4290-003-901 Alias Name: Alias Type: APN Alias Name: 304628 Alias Type: Project Code (Site Code) 60001203 Alias Name: Envirostor ID Number Alias Type: Completed Info: PROJECT WIDE Completed Area Name: Completed Sub Area Name: Not reported Completed Document Type: Other Report Completed Date: 03/23/2011 Comments: DTSC placed the project on Inactive Status due to project delays PROJECT WIDE Completed Area Name: Completed Sub Area Name: Not reported Completed Document Type: Cost Recovery Closeout Memo Completed Date: 05/09/2011 Comments: Not reported Completed Area Name: PROJECT WIDE Completed Sub Area Name: Not reported Completed Document Type: Inactive Status Letter Completed Date: 02/22/2011 Comments: DTSC placed the project on Inactive Status due to project delays Completed Area Name: PROJECT WIDE Completed Sub Area Name: Not reported Completed Document Type: Voluntary Cleanup Agreement Completed Date: 09/30/2010 Comments: Signed VCA sent (FedEx) to District on 10/01/10. Future Area Name: Not reported Future Sub Area Name: Not reported Future Document Type: Not reported Not reported Future Due Date: Schedule Area Name: Not reported Schedule Sub Area Name: Not reported Schedule Document Type: Not reported Schedule Due Date: Not reported Schedule Revised Date: Not reported SCH: Facility ID: 60001203 Site Type: School Investigation Site Type Detail: School Site Mgmt. Req.: NONE SPECIFIED Acres: 5.8 National Priorities List: NO

Database(s)

EDR ID Number EPA ID Number

SANTA MONICA HIGH SCHOOL (Continued)

Schedule Sub Area Name:

Not reported

Lead Agency: SMBRP DTSC - Site Cleanup Program Lead Agency Description: Project Manager: Ivy Osornio Supervisor: Shahir Haddad **Division Branch:** Southern California Schools & Brownfields Outreach Site Code: 304628 Assembly: 50 Senate: 26 Not reported Special Program Status: Status: No Further Action 05/10/2011 Status Date: **Restricted Use:** NO Funding: School District Latitude: 34.011 Longitude: -118.485 APN: 4290-003-901 Past Use: SCHOOL - HIGH SCHOOL Potential COC: Under Investigation Confirmed COC: NONE SPECIFIED Potential Description: UE Alias Name: 4290-003-901 Alias Type: APN Alias Name: 304628 Alias Type: Project Code (Site Code) Alias Name: 60001203 Envirostor ID Number Alias Type: Completed Info: Completed Area Name: PROJECT WIDE Completed Sub Area Name: Not reported Completed Document Type: Other Report Completed Date: 03/23/2011 Comments: DTSC placed the project on Inactive Status due to project delays Completed Area Name: PROJECT WIDE Completed Sub Area Name: Not reported Completed Document Type: Cost Recovery Closeout Memo Completed Date: 05/09/2011 Comments: Not reported PROJECT WIDE Completed Area Name: Completed Sub Area Name: Not reported Completed Document Type: Inactive Status Letter Completed Date: 02/22/2011 Comments: DTSC placed the project on Inactive Status due to project delays PROJECT WIDE Completed Area Name: Completed Sub Area Name: Not reported Completed Document Type: Voluntary Cleanup Agreement Completed Date: 09/30/2010 Comments: Signed VCA sent (FedEx) to District on 10/01/10. Future Area Name: Not reported Not reported Future Sub Area Name: Not reported Future Document Type: Future Due Date: Not reported Schedule Area Name: Not reported

S100944418

Database(s)

EDR ID Number EPA ID Number

SANTA MONICA HIGH SCHOOL (Continued)

Schedule Document Type:	Not reported
Schedule Due Date:	Not reported
Schedule Revised Date:	Not reported

NPDES:

Npdes Number: Facility Status: Agency Id: Region: Regulatory Measure Id: Order No: Regulatory Measure Type: Place Id: WDID: Program Type: Adoption Date Of Regulatory Measure: Effective Date Of Regulatory Measure: Expiration Date Of Regulatory Measure: Termination Date Of Regulatory Measure: Discharge Name: Discharge Address: **Discharge City: Discharge State:** Discharge Zip: RECEIVED DATE: PROCESSED DATE: STATUS CODE NAME: STATUS DATE: PLACE SIZE: PLACE SIZE UNIT: FACILITY CONTACT NAME: FACILITY CONTACT TITLE: FACILITY CONTACT PHONE: FACILITY CONTACT PHONE EXT: FACILITY CONTACT EMAIL: OPERATOR NAME: **OPERATOR ADDRESS:** OPERATOR CITY: **OPERATOR STATE: OPERATOR ZIP: OPERATOR CONTACT NAME:** OPERATOR CONTACT TITLE: OPERATOR CONTACT PHONE: OPERATOR CONTACT PHONE EXT: **OPERATOR CONTACT EMAIL: OPERATOR TYPE:** DEVELOPER NAME: DEVELOPER ADDRESS: DEVELOPER CITY: **DEVELOPER STATE:** DEVELOPER ZIP: DEVELOPER CONTACT NAME: DEVELOPER CONTACT TITLE: CONSTYPE LINEAR UTILITY IND: EMERGENCY PHONE NO: EMERGENCY PHONE EXT: CONSTYPE ABOVE GROUND IND:

Not reported Not reported Not reported 4 443994 Not reported Construction Not reported 4 19C369262 Not reported 3/25/2014 3/26/2014 Active 3/26/2014 7.2 Acres stuart sam Not reported 310-450-8338 Not reported ssam@smmusd.org Santa Monica Malibu Unified School District 2828 4th Street Santa Monica California 90405 stuart sam Not reported 310-450-8338 Not reported ssam@smmusd.org Other Santa Monica Malibu Unified School district 1634 17th street santa Monica California 90404 Stuart Sam Not reported N Not reported Not reported Ν

S100944418

Ν

Ν

Ν

Database(s)

EDR ID Number EPA ID Number

S100944418

SANTA MONICA HIGH SCHOOL (Continued)

CONSTYPE BELOW GROUND IND: CONSTYPE CABLE LINE IND: CONSTYPE COMM LINE IND: CONSTYPE COMMERTIAL IND: CONSTYPE ELECTRICAL LINE IND: CONSTYPE GAS LINE IND: CONSTYPE INDUSTRIAL IND: CONSTYPE OTHER DESRIPTION: CONSTYPE OTHER IND: CONSTYPE RECONS IND: CONSTYPE RESIDENTIAL IND: CONSTYPE TRANSPORT IND: CONSTYPE UTILITY DESCRIPTION: CONSTYPE UTILITY IND: CONSTYPE WATER SEWER IND: DIR DISCHARGE USWATER IND: RECEIVING WATER NAME: CERTIFIER NAME: CERTIFIER TITLE: CERTIFICATION DATE: PRIMARY SIC: SECONDARY SIC: TERTIARY SIC: Npdes Number: Facility Status: Agency Id: Region: Regulatory Measure Id: Order No: Regulatory Measure Type: Place Id: WDID: Program Type: Adoption Date Of Regulatory Measure: Effective Date Of Regulatory Measure: Expiration Date Of Regulatory Measure: Termination Date Of Regulatory Measure: **Discharge Name: Discharge Address: Discharge City:** Discharge State: Discharge Zip: **RECEIVED DATE:** PROCESSED DATE: STATUS CODE NAME: STATUS DATE: PLACE SIZE: PLACE SIZE UNIT: FACILITY CONTACT NAME: FACILITY CONTACT TITLE: FACILITY CONTACT PHONE: FACILITY CONTACT PHONE EXT: FACILITY CONTACT EMAIL: OPERATOR NAME: **OPERATOR ADDRESS:** OPERATOR CITY:

Ν Ν Ν Ν School Υ Ν Ν Ν Not reported Ν Ν Ν Storm drain outlets to Santa Monica Bay Carey Upton Director 19-OCT-16 Not reported Not reported Not reported CAS000002 Active 0 4 443994 2009-0009-DWQ Enrollee Not reported 4 19C369262 Construction Not reported 03/26/2014 Not reported Not reported Santa Monica Malibu Unified School District 2828 4th Street Santa Monica California 90405 Not reported Not reported

Not reported

Database(s)

EDR ID Number EPA ID Number

S100944418

SANTA MONICA HIGH SCHOOL (Continued)

OPERATOR STATE: OPERATOR ZIP: **OPERATOR CONTACT NAME: OPERATOR CONTACT TITLE:** OPERATOR CONTACT PHONE: OPERATOR CONTACT PHONE EXT: OPERATOR CONTACT EMAIL: **OPERATOR TYPE: DEVELOPER NAME:** DEVELOPER ADDRESS: DEVELOPER CITY: DEVELOPER STATE: DEVELOPER ZIP: DEVELOPER CONTACT NAME: DEVELOPER CONTACT TITLE: CONSTYPE LINEAR UTILITY IND: EMERGENCY PHONE NO: EMERGENCY PHONE EXT: CONSTYPE ABOVE GROUND IND: CONSTYPE BELOW GROUND IND: CONSTYPE CABLE LINE IND: CONSTYPE COMM LINE IND: CONSTYPE COMMERTIAL IND: CONSTYPE ELECTRICAL LINE IND: CONSTYPE GAS LINE IND: CONSTYPE INDUSTRIAL IND: CONSTYPE OTHER DESRIPTION: CONSTYPE OTHER IND: CONSTYPE RECONS IND: CONSTYPE RESIDENTIAL IND: CONSTYPE TRANSPORT IND: CONSTYPE UTILITY DESCRIPTION: CONSTYPE UTILITY IND: CONSTYPE WATER SEWER IND: DIR DISCHARGE USWATER IND: RECEIVING WATER NAME: CERTIFIER NAME: CERTIFIER TITLE: CERTIFICATION DATE: PRIMARY SIC: SECONDARY SIC: TERTIARY SIC: Npdes Number: Facility Status: Agency Id: Region: Regulatory Measure Id: Order No: Regulatory Measure Type: Place Id: WDID: Program Type:

Adoption Date Of Regulatory Measure:

Effective Date Of Regulatory Measure:

Expiration Date Of Regulatory Measure:

Termination Date Of Regulatory Measure:

Not reported 4 407595 Not reported Construction Not reported 4 19C359642

Not reported

Not reported

Not reported

Not reported

Not reported

TC4974644.2s Page 90

Not reported

Database(s)

EDR ID Number EPA ID Number

SANTA MONICA HIGH SCHOOL (Continued)

Discharge Name: Discharge Address: Discharge City: Discharge State: Discharge Zip: RECEIVED DATE: PROCESSED DATE: STATUS CODE NAME: STATUS DATE: PLACE SIZE: PLACE SIZE UNIT: FACILITY CONTACT NAME: FACILITY CONTACT TITLE: FACILITY CONTACT PHONE: FACILITY CONTACT PHONE EXT: FACILITY CONTACT EMAIL: OPERATOR NAME: **OPERATOR ADDRESS: OPERATOR CITY: OPERATOR STATE: OPERATOR ZIP: OPERATOR CONTACT NAME:** OPERATOR CONTACT TITLE: OPERATOR CONTACT PHONE: OPERATOR CONTACT PHONE EXT: **OPERATOR CONTACT EMAIL:** OPERATOR TYPE: DEVELOPER NAME: DEVELOPER ADDRESS: **DEVELOPER CITY:** DEVELOPER STATE: **DEVELOPER ZIP:** DEVELOPER CONTACT NAME: DEVELOPER CONTACT TITLE: CONSTYPE LINEAR UTILITY IND: **EMERGENCY PHONE NO:** EMERGENCY PHONE EXT: CONSTYPE ABOVE GROUND IND: CONSTYPE BELOW GROUND IND: CONSTYPE CABLE LINE IND: CONSTYPE COMM LINE IND: CONSTYPE COMMERTIAL IND: CONSTYPE ELECTRICAL LINE IND: CONSTYPE GAS LINE IND: CONSTYPE INDUSTRIAL IND: CONSTYPE OTHER DESRIPTION: CONSTYPE OTHER IND: CONSTYPE RECONS IND: CONSTYPE RESIDENTIAL IND: CONSTYPE TRANSPORT IND: CONSTYPE UTILITY DESCRIPTION: CONSTYPE UTILITY IND: CONSTYPE WATER SEWER IND: DIR DISCHARGE USWATER IND: RECEIVING WATER NAME: CERTIFIER NAME: CERTIFIER TITLE:

Not reported Not reported Not reported Not reported 10/4/2010 10/5/2010 Active 10/5/2010 29.8 Acres Stuart Sam Director, Facility Improvement Projects 310-450-8338 70389 ssam@smmusd.org Parsons Commercial Technology Incorporated 12100 Wilshire Blvd Los Angeles California 90025 Stuart Sam Director, Facility Improvement Projects 310-450-8338 70389 ssam@smmusd.org Private Business Hellas Construction Inc 380 State Place Escondido California 92029 James Towsley VP Wester Region Ν Not reported Not reported Ν Ν Ν Ν Ν Ν Ν Ν Educational Υ Ν Ν Ν Not reported Ν Ν Ν Santa Monica Bay stuart sam Parsons Senior Project Manager

S100944418

14-JAN-14

Not reported

Not reported

Not reported

Database(s)

EDR ID Number EPA ID Number

SANTA MONICA HIGH SCHOOL (Continued)

CERTIFICATION DATE: PRIMARY SIC: SECONDARY SIC: TERTIARY SIC: Npdes Number: Facility Status: Agency Id: Region: Regulatory Measure Id: Order No: Regulatory Measure Type: Place Id: WDID: Program Type: Adoption Date Of Regulatory Measure: Effective Date Of Regulatory Measure: Expiration Date Of Regulatory Measure: Termination Date Of Regulatory Measure: Discharge Name: Discharge Address: **Discharge City: Discharge State:** Discharge Zip: RECEIVED DATE: PROCESSED DATE: STATUS CODE NAME: STATUS DATE: PLACE SIZE: PLACE SIZE UNIT: FACILITY CONTACT NAME: FACILITY CONTACT TITLE: FACILITY CONTACT PHONE: FACILITY CONTACT PHONE EXT: FACILITY CONTACT EMAIL: **OPERATOR NAME: OPERATOR ADDRESS: OPERATOR CITY: OPERATOR STATE:** OPERATOR ZIP: OPERATOR CONTACT NAME: **OPERATOR CONTACT TITLE:** OPERATOR CONTACT PHONE: OPERATOR CONTACT PHONE EXT: **OPERATOR CONTACT EMAIL: OPERATOR TYPE: DEVELOPER NAME:** DEVELOPER ADDRESS: **DEVELOPER CITY:** DEVELOPER STATE: **DEVELOPER ZIP:** DEVELOPER CONTACT NAME: DEVELOPER CONTACT TITLE: CONSTYPE LINEAR UTILITY IND: EMERGENCY PHONE NO: EMERGENCY PHONE EXT: CONSTYPE ABOVE GROUND IND:

Not reported Not reported CAS000002 Active 0 4 407595 2009-0009-DWQ Enrollee Not reported 4 19C359642 Construction Not reported 10/05/2010 Not reported Not reported Parsons Commercial Technology Incorporated 12100 Wilshire Blvd Los Angeles California 90025 Not reported Not reported

S100944418

Not reported

Database(s)

EDR ID Number EPA ID Number

SANTA MONICA HIGH SCHOOL (Continued)

CONSTYPE BELOW GROUND IND: CONSTYPE CABLE LINE IND: CONSTYPE COMM LINE IND: CONSTYPE COMMERTIAL IND: CONSTYPE ELECTRICAL LINE IND: CONSTYPE GAS LINE IND: CONSTYPE INDUSTRIAL IND: CONSTYPE OTHER DESRIPTION: CONSTYPE OTHER IND: CONSTYPE RECONS IND: CONSTYPE RESIDENTIAL IND: CONSTYPE TRANSPORT IND: CONSTYPE UTILITY DESCRIPTION: CONSTYPE UTILITY IND: CONSTYPE WATER SEWER IND: DIR DISCHARGE USWATER IND: RECEIVING WATER NAME: CERTIFIER NAME: CERTIFIER TITLE: CERTIFICATION DATE: PRIMARY SIC: SECONDARY SIC: TERTIARY SIC:

Not reported Not reported

47	GUARANTEED MUFFLER
SSE	609 LINCOLN BLVD.
1/2-1	VENICE, CA 90291
0.823 mi.	
4348 ft.	

 Relative:
 ENVIROS

 Lower
 Facility

 Status:
 Status:

 Actual:
 Status

 23 ft.
 Site Co

 Site Ty

ENVIROSTOR: Facility ID: 19000040 Refer: 1248 Local Agency 11/02/2002 Status Date: Site Code: Not reported Site Type: Evaluation Site Type Detailed: Evaluation Acres: Not reported NPL: NO NONE SPECIFIED **Regulatory Agencies:** Lead Agency: NONE SPECIFIED Program Manager: Not reported Supervisor: Referred - Not Assigned **Division Branch: Cleanup Cypress** Assembly: 62 Senate: 26 Special Program: Not reported **Restricted Use:** NO Site Mgmt Req: NONE SPECIFIED Funding: Not Applicable Latitude: 33.99986 Longitude: -118.4656 NONE SPECIFIED APN: Past Use: NONE SPECIFIED Potential COC: NONE SPECIFIED Confirmed COC: NONE SPECIFIED Potential Description: NONE SPECIFIED Alias Name: 19000040

S100944418

ENVIROSTOR S106843189 LA Co. Site Mitigation N/A

Database(s)

EDR ID Number **EPA ID Number**

	-
Alias Type:	Envirostor ID Number
Completed Info:	
Completed Area Name:	Not reported
Completed Sub Area Name:	Not reported
Completed Document Type:	Not reported
Completed Date:	Not reported
Comments:	Not reported
Future Area Name:	Not reported
Future Sub Area Name:	Not reported
Future Document Type:	Not reported
Future Due Date:	Not reported
Schedule Area Name:	Not reported
Schedule Sub Area Name:	Not reported
Schedule Document Type:	Not reported
Schedule Due Date:	Not reported
Schedule Revised Date:	Not reported
LA Co. Sito Mitigation:	

LA Co. Site Mitigation:

Facility ID:	FA0016219
Site ID:	SD0010049
Jurisdiction:	State
Case ID:	RO0010049
Abated:	Yes
Assigned To:	Don Thompson
Entered Date:	05/11/2004
Abated Date:	04/15/2003

48 SANTA MONICA USAR CNTR SANTA MONICA, CA

East 1/2-1 0.903 mi.

4768 ft.

Relative: Lower

Actual: 120 ft.

ENVIROSTOR: Facility ID: 80000549 Status: Inactive - Needs Evaluation Status Date: 07/01/2005 Site Code: Not reported Site Type: Military Evaluation Site Type Detailed: FUDS Not reported Acres: NPL: NO **Regulatory Agencies:** SMBRP SMBRP Lead Agency: Program Manager: Not reported Supervisor: Douglas Bautista Division Branch: Cleanup Cypress Assembly: 50 Senate: 26 Special Program: Not reported Restricted Use: NO Site Mgmt Req: NONE SPECIFIED Funding: DERA Latitude: 34.0125 Longitude: -118.4513 NONE SPECIFIED APN:

S106843189

ENVIROSTOR S107737281 N/A

Database(s)

EDR ID Number EPA ID Number

S107737281

SANTA MONICA USAR CNTR (Continued)

	`
Past Use: Potential COC: Confirmed COC: Potential Description: Alias Name: Alias Type: Alias Name: Alias Type: Alias Name: Alias Name: Alias Type:	NONE SPECIFIED NONE SPECIFIED NONE SPECIFIED CA99799F599200 Federal Facility ID J09CA1104 INPR 80000549 Envirostor ID Number
Completed Info: Completed Area Name: Completed Sub Area Nar Completed Document Ty Completed Date: Comments:	•
Future Area Name: Future Sub Area Name: Future Document Type: Future Due Date: Schedule Area Name: Schedule Sub Area Nam Schedule Document Type Schedule Due Date: Schedule Revised Date:	
ALGROVE ELEM COMMUN 630 WALGROVE AVENUE	IITY MAGNET SCH NO. 2

49 WA ESE 163 LOS ANGELES, CA 90066 1/2-1

0.960 mi. 5069 ft.

Relative:	ENVIROSTOR:	
Lower	Facility ID:	19820087
	Status:	No Action Required
Actual:	Status Date:	03/14/2001
33 ft.	Site Code:	304249
	Site Type:	School Investigation
	Site Type Detailed:	School
	Acres:	0.99
	NPL:	NO
	Regulatory Agencies:	SMBRP
	Lead Agency:	SMBRP
	Program Manager:	Not reported
	Supervisor:	Javier Hinojosa
	Division Branch:	Southern California Schools & Brownfields Outreach
	Assembly:	62
	Senate:	26
	Special Program:	Not reported
	Restricted Use:	NO
	Site Mgmt Req:	NONE SPECIFIED
	Funding:	School District
	Latitude:	34.00623
	Longitude:	-118.4514
	APN:	4244021900
	Past Use:	* EDUCATIONAL SERVICES

ENVIROSTOR S118756586 SCH N/A

Map ID Direction Distance Elevation Site MAP FINDINGS

Database(s)

EDR ID Number EPA ID Number

WALGROVE ELEM COMMUNITY MAGNET SCH NO. 2 (Continued)

S118756586

Potential COC: N	ONE SPECIFIED No Contaminants found
Confirmed COC: N	ONE SPECIFIED
Alias Name:	LAUSD-COMM. MAGNET ELEM SCH RELOC
Alias Type: Alias Name:	Alternate Name LAUSD-WALGROVE ELEM (CMUNITY MAGNET) 2
Alias Type:	Alternate Name
Alias Name:	LOS ANGELES UNIFIED SCHOOL DISTRICT
Alias Type:	Alternate Name
Alias Name:	WALGROVE ELEM COMMUNITY MAGNET SCH #2
Alias Type:	Alternate Name
Alias Name:	4244021900
Alias Type:	APN
Alias Name:	304027 Decide (Cite Code)
Alias Type: Alias Name:	Project Code (Site Code) 304249
Alias Type:	Project Code (Site Code)
Alias Name:	19820087
Alias Type:	Envirostor ID Number
Completed Info:	
Completed Area Name:	PROJECT WIDE
Completed Sub Area Name	
Completed Document Type	
Completed Date:	02/02/2001
Comments:	Not reported
Completed Area Name:	PROJECT WIDE
Completed Sub Area Name	
Completed Document Type	•
Completed Date:	02/06/2001
Comments:	Not reported
Completed Area News	
Completed Area Name: Completed Sub Area Name	PROJECT WIDE
Completed Sub Area Name Completed Document Type	•
Completed Date:	02/10/2000
Comments:	Not reported
Completed Area Name:	PROJECT WIDE
Completed Sub Area Name	•
Completed Document Type Completed Date:	Site Inspections/Visit (Non LUR) 02/04/2000
Completed Date.	Not reported
Comments.	Not reported
Completed Area Name:	PROJECT WIDE
Completed Sub Area Name	
Completed Document Type	
Completed Date:	03/14/2001
Comments:	Not reported
Future Area Name:	Not reported
Future Sub Area Name:	Not reported
Future Document Type:	Not reported
Future Due Date:	Not reported
Schedule Area Name:	Not reported
Schedule Sub Area Name:	Not reported
Schedule Document Type:	Not reported

EDR ID Number Database(s) EPA ID Number

Schedule Due Date:	Not reported

Schedule Revised Date: Not reported

SCH:

	Facility ID: Site Type: Site Type Detail: Site Mgmt. Req.: Acres: National Priorities List:	19820087 School Investigation School NONE SPECIFIED 0.99 NO
	Cleanup Oversight Agencies: Lead Agency:	SMBRP
	Lead Agency Description:	DTSC - Site Cleanup Program
	Project Manager:	Not reported
	Supervisor:	Javier Hinojosa
	Division Branch:	Southern California Schools & Brownfields Outreach
	Site Code:	304249
	Assembly:	62
	Senate:	26
	Special Program Status:	Not reported
	Status:	No Action Required
	Status Date:	03/14/2001
	Restricted Use:	NO
	Funding:	School District
	Latitude:	34.00623
	Longitude: APN:	-118.4514
	APN: Past Use:	4244021900 * EDUCATIONAL SERVICES
	Potential COC:	NONE SPECIFIED, No Contaminants found
	Confirmed COC:	NONE SPECIFIED
	Potential Description:	NMA
	Alias Name:	LAUSD-COMM. MAGNET ELEM SCH RELOC
	Alias Type:	Alternate Name
	Alias Name:	LAUSD-WALGROVE ELEM (CMUNITY MAGNET) 2
	Alias Type:	Alternate Name
	Alias Name:	LOS ANGELES UNIFIED SCHOOL DISTRICT
	Alias Type:	Alternate Name
	Alias Name:	WALGROVE ELEM COMMUNITY MAGNET SCH #2
	Alias Type:	Alternate Name
	Alias Name:	4244021900
	Alias Type:	APN
	Alias Name:	304027
	Alias Type:	Project Code (Site Code)
	Alias Name:	304249
	Alias Type: Alias Name:	Project Code (Site Code) 19820087
	Alias Type:	Envirostor ID Number
Сс	ompleted Info:	
	Completed Area Name:	PROJECT WIDE
	Completed Sub Area Name:	Not reported
	Completed Document Type:	Site Inspections/Visit (Non LUR)
	Completed Date: Comments:	02/02/2001 Not reported
	Comments.	Not reported
	Completed Area Name:	PROJECT WIDE
	e e piotou / i ou Humo.	

S118756586

Database(s)

EDR ID Number EPA ID Number

S118756586

WALGROVE ELEM COMMUNITY	MAGNET SCH NO. 2 (Continued)
Completed Sub Area Name:	Not reported
Completed Document Type:	Phase 1
Completed Date:	02/06/2001
Comments:	Not reported
Completed Area Name:	PROJECT WIDE
Completed Sub Area Name:	Not reported
Completed Document Type:	Environmental Oversight Agreement
Completed Date:	02/10/2000
Comments:	Not reported
Completed Area Name:	PROJECT WIDE
Completed Sub Area Name:	Not reported
Completed Document Type:	Site Inspections/Visit (Non LUR)
Completed Date:	02/04/2000
Comments:	Not reported
Completed Area Name:	PROJECT WIDE
Completed Sub Area Name:	Not reported
Completed Document Type:	Cost Recovery Closeout Memo
Completed Date:	03/14/2001
Comments:	Not reported
Future Area Name:	Not reported
Future Sub Area Name:	Not reported
Future Document Type:	Not reported
Future Due Date:	Not reported
Schedule Area Name:	Not reported
Schedule Sub Area Name:	Not reported
Schedule Document Type:	Not reported
Schedule Due Date:	Not reported
Schedule Revised Date:	Not reported

50 SANFORD PAPERMATE

1681 26TH STREET

SANTA MONICA, CA 90404

North 1/2-1 0.971 mi. 5126 ft.

Relative: ENVIROSTOR: Higher Facility ID: 19390024 Actual: Refer: Other Agency Status: 158 ft. 06/06/1995 Status Date: Site Code: Not reported Site Type: Historical Site Type Detailed: * Historical Not reported Acres: NO NPL: **Regulatory Agencies:** NONE SPECIFIED Lead Agency: NONE SPECIFIED Program Manager: Not reported Supervisor: * Mmonroy Division Branch: Cleanup Chatsworth Assembly: 50 26 Senate: Special Program: Not reported

Restricted Use:

NO

ENVIROSTOR 1000216144 SLIC N/A FINDS ECHO ENF HIST CORTESE

Database(s)

EDR ID Number EPA ID Number

SANFORD PAPERMATE (Continued)

1000216144

SANFORD PAPERMATE (CO	ntinued) 100021614	-4
Site Mgmt Req:	NONE SPECIFIED	
Funding:	Not reported	
Latitude:	34.02913	
Longitude:	-118.4681	
APN:	4268001040	
Past Use:	NONE SPECIFIED	
Potential COC:	* HALOGENATED SOLVENTS * OXYGENATED SOLVENTS * CONTAMINATED SOIL *	
	TANK BOTTOM WASTES * UNSPECIFIED ACID SOLUTION * UNSPECIFIED SOLVENT	
	MIXTURES * WASTE OIL & MIXED OIL Nickel	
Confirmed COC:	NONE SPECIFIED	
Potential Description:	NONE SPECIFIED	
Alias Name:	CITY OF SANTA MONICA SOLID WASTE LDFL	
Alias Type:	Alternate Name	
Alias Name:	GILETTE COMPANY - PAPERMATE DIVISION	
Alias Type:	Alternate Name	
Alias Name:	HIGGINS BRICK COMPANY	
Alias Type:	Alternate Name	
Alias Name:	PAPERMATE DIVISION OF GILETTE	
Alias Type:	Alternate Name	
Alias Name:	4268001040	
Alias Type:	APN	
Alias Name:	CAD054861539	
Alias Type:	EPA Identification Number	
Alias Name:	110000475049	
Alias Type:	EPA (FRS #)	
Alias Name:	CAD054861539	
Alias Type:	HWTS Identification Code	
Alias Name:	19390024	
Alias Type:	Envirostor ID Number	
Completed Info:		
Completed Area Name:	PROJECT WIDE	
Completed Sub Area Nan		
Completed Document Typ	•	
Completed Date: Comments:	10/01/1982 FACILITY IDENTIFIED LA CHAM COMM DIR 1963-64. MANUFACTURE PENS.	
Comments.	FACILITY IDENTIFIED LA CHAM COMM DIR 1963-64. MANUFACTURE PENS.	
Completed Area Name:	PROJECT WIDE	
Completed Sub Area Nan		
Completed Document Typ		
Completed Date:	07/28/1994	
Comments:	U.S. EPA completed a Site Inspection Prioritization and recommended a	
	HRS evaluation. Papermate currently working with the City of Santa	
	Monica to implement remediation of soil contamination. The site	
	consists of approximately 10 acres which includes four buildings.	
	Building I is used for metal fabrication, assembly, and jparts	
	molding processes. Building II is used for packaging, ink	
	formulation, and additional product assembly. Building II is used for	
	warehousing and packaging and Building IV is used for storage of	
	machine parts and furniture. The site is entirely covered by	
	buildings or pavement and completely fenced. In 1985 in response to	
	the City of Santa Monica's require- ments RP tested the pressure of	
	18 USTs and excavated and removed VOC contaminated soil from the	
	site. In Feb 1992 metal contaminated soil beneath the plating room	
	floor of Building I was excavated and removed. In June 1993, six USTs	
	were removed from the vicinity of Building I and soil contaminated	
	with TPH was excavated and removed from the site. In August 1993 RP	
	•	
	removed four USTs containing haz substances in the vicinity of	

EDR ID Number Database(s) EPA ID Number

SANFORD PAPERMATE (Continued) 1000216144 Building II. Post removal soil samples indicated the presence of 1,2-dichloroethane 57 ug/kg, 1,1-dichloroethane 180 ug/kg, 1,1,1-trichloro- ethane 450 ug/kg, tetrachloroethene 100 ug/kg, trichloro- ethene 30 ug/kg, and 1,1-dichloroethene 440 ug/kg. The City of Santa Monica is currently working with Papermate to implement a remediation technique for the VOC contamin- ated soil in the vicinity of Building II. PROJECT WIDE Completed Area Name: Completed Sub Area Name: Not reported Completed Document Type: Site Screening Completed Date: 03/12/1990 SITE SCREENING DONE EPA COMPLETED LISTING SITE INSPECTION & WILL LIST Comments: SITE; EPA LEAD. PROJECT WIDE Completed Area Name: Completed Sub Area Name: Not reported Completed Document Type: Site Screening Completed Date: 11/16/1988 SITE SCREENING DONE DHS WILL DO AN HRS PACKET TO DETERMINE THE Comments: RELATIVE THREAT TO HUMAN HEALTH AND THE ENVIRONMENT. Completed Area Name: PROJECT WIDE Completed Sub Area Name: Not reported Completed Document Type: Site Screening Completed Date: 11/20/1987 Comments: SITE SCREENING DONE UPDATE STATUS DUE TO CONTMN HISTORY Completed Area Name: PROJECT WIDE Completed Sub Area Name: Not reported Completed Document Type: *Site Inspection (SI) Report Completed Date: 12/04/1986 Comments: SITE INSP DONE E&E RECOMMENDS A LISTING SITE INSPECTION UNDER CERCLA Future Area Name: Not reported Not reported Future Sub Area Name: Not reported Future Document Type: Future Due Date: Not reported Schedule Area Name: Not reported Schedule Sub Area Name: Not reported Schedule Document Type: Not reported Schedule Due Date: Not reported Schedule Revised Date: Not reported SLIC: Region: STATE **Facility Status: Completed - Case Closed** 12/02/1998 Status Date: SL2041P1514 Global Id: LOS ANGELES RWQCB (REGION 4) Lead Agency: Lead Agency Case Number: Not reported Latitude: 34.029636 -118.469442 Longitude: Case Type: **Cleanup Program Site** Case Worker: Not reported Local Agency: Not reported **RB** Case Number: 0130E1

Database(s)

EDR ID Number EPA ID Number

1000216144

SANFORD PAPERMATE (Continued)

Not reported
Not reported
Not reported
Not reported

Click here to access the California GeoTracker records for this facility:

_ ·	07.175
Region:	STATE
Facility Status:	Open - Remediation
Status Date:	03/22/2010
Global Id:	SL2043C1560
Lead Agency:	LOS ANGELES RWQCB (REGION 4)
Lead Agency Case Number:	Not reported
Latitude:	34.0287621794645
Longitude:	-118.468601703644
Case Type:	Cleanup Program Site
Case Worker:	PR
Local Agency:	Not reported
RB Case Number:	0130E2
File Location:	Regional Board
Potential Media Affected:	Aquifer used for drinking water supply, Indoor Air, Soil, Soil Vapor, Well used for drinking water supply
Potential Contaminants of Concern:	
	Non-Petroleum Hydrocarbon, Tetrachloroethylene (PCE),
	Trichloroethylene (TCE), Perchlorate
Site History:	Since the third guarter of 2011, all groundwater monitoring reports
,	for the Gillette site and vicinity can be found at the City of Santa
	Monica Corporation Yard case on Geotracker (a closed Water Board
	Case) - The City of Santa Monica Corporation Yard Geotracker Global
	ID is T0603799303. Through a Settlement Agreement the City of Santa
	Monica has legal responsibility for control and remediation of all
	contamination, originating from the Gillette site, now present in the
	B zone and C zone aquifers. As of the third quarter 2011, all
	required B, C, and deeper-zone groundwater monitoring activities for
	Gillettes Paper Mate facilities and the City of Santa Monicas
	Corporation Yard are conducted and reported by the City of Santa
	Monica. The City is required to monitor selected monitoring wells on
	the Gillette property as part of this groundwater monitoring program.
	The City of Santa Monicas guarterly monitoring reports will serve to
	replace the monitoring reports previously submitted separately by
	Gillette and the City of Santa Monica. Gillette Corporation
	(Gillette) is currently conducting shallow zone groundwater
	remediation at the Gillette site under specific requirements of a
	modified CAO. The former Paper Mate facility (Site) is located on
	10.5 acres of land immediately north of Olympic Blvd. between Stewart
	Street on the east and 26th Street to the west, in Santa Monica. This
	area is designated as an Industrial Corridor by the City of Santa
	Monica. There are four main buildings (Building I through IV)
	covering approximately 295,000 square feet. The buildings are on two
	adjacent properties. The northern property is currently owned by the Higgins Trusts (Higgins) and the southern property is currently owned
	by Hines 26th Street LLC (Hines). Buildings I, III, and IV are on the
	Hines property and Building II is on the Higgins property. Prior to
	2007, the Hines property was owned by the Stahl Trust (Stahl).
	PaperMate began operations at the Site in 1957, when they leased
	Building I from Stahl. In 1968, Building II was leased from Higgins.
	This was followed, in 1972, with the leasing of Building III from

SANFORD PAPERMATE (Continued)

1000216144

Stahl and, in 1982, with the leasing of Building IV from Stahl. Operations ended in 2006. Prior to the mid-1950s, the area near the site was used for clay quarrying and brick firing. After the clay quarries were depleted they were used as landfills by the Cities of Santa Monica and Beverly Hills. No records describing the material deposited in the landfill have been provided to the Regional Board. Regional Board staff believe, because these were city landfills, that the predominant material deposited in the landfills is local household and industrial solid waste. VOCs have been detected in the subsurface soil, soil vapor, and groundwater underlying the Gillette Site. In addition, VOCs have been detected in groundwater beneath Olympic Blvd., immediately south of the site. In 1957, Paper Mate began manufacturing operations in Building I. Operations included machining, electroplating, metal processing, degreasing, injection molding, and ink manufacturing. Hazardous materials and hazardous waste were also stored in and adjacent to Building I. Wastewater was generated, treated and discharged to the sanitary sewer. Numerous underground and above ground tanks were used at Building I. Manufacturing operations began in Building II in 1968. Operations included extrusion of plastic pen parts, sintering and grinding, ink manufacturing, product assembly, nickel plating, and plant maintenance. Building III was first occupied by PaperMate in 1972. It was used for packaging, warehousing, and shipping products. In 1994. manufacturing began in Building III. Building III manufacturing included extrusion, molding, and assembly. Facility maintenance also occurred in the building. Chemicals used included hydraulic oil, lubricants, grease, fluid coolant, antifreeze, adhesives, primers, paints, cutting fluids. Hazardous materials were stored in designated areas within Building III. There were no ASTs or USTs near Building III. Industrial wastewater was not produced at Building III. Building IV was first occupied by Gillette in 1982. It was used for general storage and product storage. In 2002, operations ceased in Building II and equipment maintenance moved to Building IV. Maintenance involved rinsing processing equipment brought from other parts of the building. The equipment was rinsed with water, glycols, and n-propanol. The rinse liquid was handled as industrial wastewater. The hazardous materials noted above were stored in designated areas within Building IV. There were no ASTs or USTs near Building IV. Industrial wastewater was not produced at Building IV. Assessment activities have taken place intermittently since 1986. In Situ Thermal Treatment was used to remove VOCs from soil and shallow groundwater from December 2009 to December 2011. Focused soil excavation was conducted before and after the In Situ Thermal Treatment, to remove soil with more elevated VOC concentrations. Site contamination and the proximity of the Site to City of Santa Monica domestic water supply wells are the primary conditions requiring assessment and remediation. Site contamination includes PCE and TCE in shallow groundwater beneath the Site at concentrations as high as 21,000 a%g/L and 1,400 a%g/L, respectively. Deep groundwater beneath the Site is contaminated with TCE at concentrations as high as 979 a%g/L. There are significant sources of PCE and TCE in Site soil as indicated by detections of PCE and TCE in soil vapor at concentrations as high as 28,000 a%g/L and 4,904 a%g/L, respectively, and in soil at concentrations as high as 2,500,000 a%g/kg and 170 a%g/kg, respectively. There are three City of Santa Monica water supply wells near the site. Well SM-7 (not operating) is immediately south of the east end of the Site, well SM-4 is approximately 750

MAP FINDINGS

	feet east of the Site, and well SM-3 is approximately 1600 feet east of the Site. Volatile organic compounds including PCE and TCE have been detected in the City of Santa Monica water supply wells.	Э
Click here to acce	ss the California GeoTracker records for this facility:	
FINDS:		
Registry ID:	110000475049	
	erest/Information System US EPA TRIS (Toxics Release Inventory System) contains information from facilities on the amounts of over 300 listed toxic chemicals that these facilities release directly to air, water, land, or that are transported off-site.	
	RCRAInfo is a national information system that supports the Resource Conservation and Recovery Act (RCRA) program through the tracking of events and activities related to facilities that generate, transport, and treat, store, or dispose of hazardous waste. RCRAInfo allows RCRA program staff to track the notification, permit, compliance, and corrective action activities required under RCRA.	
	HAZARDOUS AIR POLLUTANT MAJOR	
	HAZARDOUS WASTE BIENNIAL REPORTER	
	SUPERFUND (NON-NPL)	
	<u>Click this hyperlink</u> while viewing on your computer to access additional FINDS: detail in the EDR Site Report.	
ECHO: Envid: Registry ID: DFR URL:	1000216144 110000475049 http://echo.epa.gov/detailed-facility-report?fid=110000475049	
ENF: Region: Facility Id: Agency Name: Place Type: Place Subtype: Facility Type: Agency Type: # Of Agencies: Place Latitude: Place Longitude: SIC Code 1: SIC Desc 1: SIC Desc 2: SIC Desc 3: SIC Desc 3: NAICS Code 1:	4 228825 Not reported Facility Not reported Industrial Not reported 34.02906 -118.469893 Not reported Not reported	

TC4974644.2s Page 103

Not reported

Database(s)

EDR ID Number EPA ID Number

SANFORD PAPERMATE (Continued)

NAICS Desc 1: NAICS Code 2: NAICS Desc 2: NAICS Code 3: NAICS Desc 3: # Of Places: Source Of Facility: Design Flow: Threat To Water Quality: Complexity: Pretreatment: Facility Waste Type: Facility Waste Type 2: Facility Waste Type 3: Facility Waste Type 4: Program: Program Category1: Program Category2: # Of Programs: WDID: Reg Measure Id: Reg Measure Type: Region: Order #: Npdes# CA#: Major-Minor: Npdes Type: **Reclamation:** Dredge Fill Fee: 301H: Application Fee Amt Received: Status: Status Date: Effective Date: Expiration/Review Date: Termination Date: WDR Review - Amend: WDR Review - Revise/Renew: WDR Review - Rescind: WDR Review - No Action Required: WDR Review - Pending: WDR Review - Planned: Status Enrollee: Individual/General: Fee Code: Direction/Voice: Enforcement Id(EID): Region: Order / Resolution Number: Enforcement Action Type: Effective Date: Adoption/Issuance Date: Achieve Date: Termination Date: ACL Issuance Date: **EPL** Issuance Date: Status:

Not reported Not reported Not reported Not reported Enf Action Not reported TANKS Not reported 362017 4 R4-2008-0034 Clean-up and Abatement Order 07/25/2008 07/25/2008 Not reported 07/25/2008 Not reported Not reported Historical

1000216144

K51

WNW

1/2-1

MAP FINDINGS

EDR ID Number EPA ID Number Database(s)

SANFORD PAPERMATE (Continued)

Title:		CAO R4-2008-0034 issued 7/25/08 to assess & clean up contamination at site.
Description:		CAO R4-2008-0034 issued 7/25/08 to assess & clean up contamination at site.
Program:		SLIC
Latest Milestone Completic	n Date:	Not reported
# Of Programs1:	n Bato.	1
Total Assessment Amount:		0
Initial Assessed Amount:		0
Liability \$ Amount:		0
Project \$ Amount:		0
Liability \$ Paid:		0
Project \$ Completed:		0
Total \$ Paid/Completed An	nount:	0
IST CORTESE:		
Region:	CORTESE	
Facility County Code:	19	
Reg By:	LTNKA	
Reg Id:	2966	
SON/SANTA MONICA MGP COLORADO AVE		ENVIROSTOR S102564458 VCP N/A

0.975 mi.	SANTA MONICA, CA 90401	
5148 ft.	Site 1 of 2 in cluster K	
Relative:	ENVIROSTOR:	
Lower	Facility ID:	19490228
	Status:	No Further Action
Actual:	Status Date:	08/24/1992
93 ft.	Site Code:	300272
	Site Type:	Voluntary Cleanup
	Site Type Detailed:	Voluntary Cleanup
	Acres:	0.1
	NPL:	NO
	Regulatory Agencies:	SMBRP
	Lead Agency:	SMBRP
	Program Manager:	Not reported
	Supervisor:	Hamid Saebfar
	Division Branch:	Cleanup Chatsworth
	Assembly:	50
	Senate:	26
	Special Program:	Voluntary Cleanup Program
	Restricted Use:	NO
	Site Mgmt Req:	NONE SPECIFIED
	Funding:	Responsible Party
	Latitude:	34.01699
	Longitude:	-118.4881
	APN:	NONE SPECIFIED
	Past Use:	MANUFACTURED GAS PLANT
	Potential COC:	* HALOGENATED ORGANIC COMPOUNDS * ORGANIC LIQUIDS WITH METALS *
		ORGANIC SOLIDS WITH HALOGENS * OTHER ORGANIC SOLIDS * CONTAMINATED
		SOIL * OFF-SPECIFICATION, AGED, OR SURPLUS ORGANICS * UNSPECIFIED OIL
		CONTAINING WASTE * UNSPECIFIED SOLVENT MIXTURES * WASTE OIL & MIXED
		OIL * ORGANIC LIQUIDS (NONSOLVENTS) WITH HALOGENS * UNSPECIFIED

ORGANIC LIQUID MIXTURE * SULFUR SLUDGE Arsenic Lead Cyanide (free

1000216144

Database(s)

EDR ID Number EPA ID Number

EDISON/SANTA MONICA MGP (Continued)

Schedule Due Date:

Schedule Revised Date:

Not reported

Not reported

Confirmed COC: NONE SPECIFIED Potential Description: OTH, SOIL, SV EDISON ELECTRIC COMPANY Alias Name: Alias Type: Alternate Name Alias Name: SANTA MONICA ELECTRIC & POWER CO. MGP Alias Type: Alternate Name Alias Name: SANTA MONICA GAS & POWER COMPANY Alias Type: Alternate Name Alias Name: SANTA MONICA MANUFACTURED GAS PLANT Alias Type: Alternate Name SOUTHERN CAL EDISON - SANTA MONICA MGP Alias Name: Alias Type: Alternate Name SOUTHERN CALIFORNIA EDISON Alias Name: Alias Type: Alternate Name UNITED ELETRIC GAS & POWER COMPANY MGP Alias Name: Alias Type: Alternate Name Alias Name: 110033614514 Alias Type: EPA (FRS #) Alias Name: 300272 Project Code (Site Code) Alias Type: Alias Name: 19490228 Alias Type: Envirostor ID Number Completed Info: PROJECT WIDE Completed Area Name: Completed Sub Area Name: Not reported Site Screening Completed Document Type: Completed Date: 03/15/1993 Comments: Not reported PROJECT WIDE Completed Area Name: Completed Sub Area Name: Not reported Completed Document Type: Preliminary Endangerment Assessment Report Completed Date: 08/24/1992 The Southern California Edison's former manufactured gas plant (MGP) Comments: was operated at the site from 1900 to 1903 and dismantled prior to 1909. MGPs such as the subject facility in Santa Monica were operated by various utility companies from the 1800s to the mid-1900s to produce gas from coal or oil. The gas manufacturing and purification processed yielded various byproducts or residues, consisting of lampblack, light oils, tars, sludges, and other petroleum products. During the investigation, polynuclear aromatic hydrocarbons (PAHs) and metals were detected. The Dept. received a PEA report on May 14, 1992. On August 24, 1992 the Department completed review of the PEA. The PEA recommended "No Further Action" was needed at the site. The PAH concentration at the site exceeded the PEA screening values. Therefore, the Department recommended that "Further Action" was necessary at the site. Future Area Name: Not reported Future Sub Area Name: Not reported Not reported Future Document Type: Future Due Date: Not reported Not reported Schedule Area Name: Not reported Schedule Sub Area Name: Schedule Document Type: Not reported

Database(s)

EDR ID Number EPA ID Number

EDISON/SANTA MONICA MGP (Continued)

S102564458

1/05	
	10,400228
Facility ID:	19490228 Makustana Glassiur
Site Type:	Voluntary Cleanup
Site Type Detail:	Voluntary Cleanup NONE SPECIFIED
Site Mgmt. Req.:	
Acres:	0.1
National Priorities List:	NO
Cleanup Oversight Agencies:	
Lead Agency:	SMBRP
Lead Agency Description:	DTSC - Site Cleanup Program
Project Manager:	Not reported
Supervisor:	Hamid Saebfar
Division Branch:	Cleanup Chatsworth
Site Code:	300272
Assembly:	50
Senate:	26
Special Programs Code:	Voluntary Cleanup Program
Status:	No Further Action
Status Date:	08/24/1992
Restricted Use:	NO
Funding:	Responsible Party
Lat/Long:	34.01699 / -118.4881
APN:	NONE SPECIFIED
Past Use:	MANUFACTURED GAS PLANT
Potential COC:	10002, 10061, 10063, 10064, 10097, 10100, 10196, 10198, 10199, 20010,
0 (1000	20017, 20027, 30001, 30013, 30160
Confirmed COC:	NONE SPECIFIED
Potential Description:	OTH, SOIL, SV
Alias Name:	EDISON ELECTRIC COMPANY
Alias Type:	
Alias Name:	SANTA MONICA ELECTRIC & POWER CO. MGP
Alias Type:	
Alias Name:	SANTA MONICA GAS & POWER COMPANY
Alias Type:	
Alias Name:	SANTA MONICA MANUFACTURED GAS PLANT
Alias Type:	
Alias Name:	SOUTHERN CAL EDISON - SANTA MONICA MGP
Alias Type: Alias Name:	Alternate Name SOUTHERN CALIFORNIA EDISON
	Alternate Name
Alias Type: Alias Name:	UNITED ELETRIC GAS & POWER COMPANY MGP
Alias Type:	Alternate Name
Alias Name:	110033614514
Alias Type:	EPA (FRS #)
Alias Name:	300272
Alias Type:	Project Code (Site Code)
Alias Name:	19490228
Alias Type:	Envirostor ID Number
Allas Type.	
Completed Info:	
Completed Area Name:	PROJECT WIDE
Completed Sub Area Name:	Not reported
Completed Document Type:	Site Screening
Completed Date:	03/15/1993
Comments:	Not reported
Completed Area Name:	PROJECT WIDE

Database(s)

EDR MGP

1008407777 N/A

EDR ID Number EPA ID Number

EDISON/SANTA MONICA MGP (Continued)

S102564458

Completed Sub Area Name: Completed Document Type: Completed Date: Comments:	Not reported Preliminary Endangerment Assessment Report 08/24/1992 The Southern California Edison's former manufactured gas plant (MGP) was operated at the site from 1900 to 1903 and dismantled prior to 1909. MGPs such as the subject facility in Santa Monica were operated by various utility companies from the 1800s to the mid-1900s to produce gas from coal or oil. The gas manufacturing and purification processed yielded various byproducts or residues, consisting of lampblack, light oils, tars, sludges, and other petroleum products. During the investigtion, polynuclear aromatic hydrocarbons (PAHs) and metals were detected. The Dept. received a PEA report on May 14, 1992. On August 24, 1992 the Department completed review of the PEA. The PEA recommended "No Further Action" was needed at the site. The PAH concentration at the site exceeded the PEA screening values. Therefore, the Department recommended that "Further Action" was necessary at the site.
Future Area Name:	Not reported
Future Sub Area Name:	Not reported
Future Document Type:	Not reported
Future Due Date:	Not reported
Schedule Area Name:	Not reported
Schedule Sub Area Name: Schedule Document Type:	Not reported
Schedule Due Date:	Not reported Not reported
Schedule Revised Date:	Not reported
Conclude Revised Date.	

K52	EDISON/SANTA MONICA MGP
WNW	819 COLORADO AVE
1/2-1 0.975 mi.	SANTA MONICA, CA 90401
5148 ft.	Site 2 of 2 in cluster K
Relative:	Manufactured Gas Plants:
Lower	No additio

No additional information available

Actual: 93 ft. Count: 4 records.

ORPHAN SUMMARY

City	EDR ID	Site Name	Site Address	Zip	Database(s)
SANTA MONICA SANTA MONICA VENICE VENICE	1003880048 1003878627	PICO-LINCOLN PARTNERSHIP, LLC DUMPSITE #1 DOW CHEMICAL CO VENICE ANIMO VENICE CHARTER HIGH SCHOOL	1907, 1911,1923 - 1929 LINCOLN INT DEWEY & WALGROVE AVE 43RD & PACIFIC AVE 841 CALIFORNIA AVNEUE	90405 90291	ENVIROSTOR, VCP SEMS-ARCHIVE SEMS-ARCHIVE ENVIROSTOR, SCH

To maintain currency of the following federal and state databases, EDR contacts the appropriate governmental agency on a monthly or quarterly basis, as required.

Number of Days to Update: Provides confirmation that EDR is reporting records that have been updated within 90 days from the date the government agency made the information available to the public.

STANDARD ENVIRONMENTAL RECORDS

Federal NPL site list

NPL: National Priority List

National Priorities List (Superfund). The NPL is a subset of CERCLIS and identifies over 1,200 sites for priority cleanup under the Superfund Program. NPL sites may encompass relatively large areas. As such, EDR provides polygon coverage for over 1,000 NPL site boundaries produced by EPA's Environmental Photographic Interpretation Center (EPIC) and regional EPA offices.

Date of Government Version: 04/05/2017 Date Data Arrived at EDR: 04/21/2017 Date Made Active in Reports: 05/12/2017 Number of Days to Update: 21 Source: EPA Telephone: N/A Last EDR Contact: 06/08/2017 Next Scheduled EDR Contact: 07/17/2017 Data Release Frequency: Quarterly

NPL Site Boundaries

Sources:

EPA's Environmental Photographic Interpretation Center (EPIC) Telephone: 202-564-7333

EPA Region 1 Telephone 617-918-1143

EPA Region 3 Telephone 215-814-5418

EPA Region 4 Telephone 404-562-8033

EPA Region 5 Telephone 312-886-6686

EPA Region 10 Telephone 206-553-8665

Proposed NPL: Proposed National Priority List Sites

A site that has been proposed for listing on the National Priorities List through the issuance of a proposed rule in the Federal Register. EPA then accepts public comments on the site, responds to the comments, and places on the NPL those sites that continue to meet the requirements for listing.

EPA Region 6

EPA Region 7

EPA Region 8

EPA Region 9

Telephone: 214-655-6659

Telephone: 913-551-7247

Telephone: 303-312-6774

Telephone: 415-947-4246

Date of Government Version: 04/05/2017 Date Data Arrived at EDR: 04/21/2017 Date Made Active in Reports: 05/12/2017 Number of Days to Update: 21 Source: EPA Telephone: N/A Last EDR Contact: 06/09/2017 Next Scheduled EDR Contact: 07/17/2017 Data Release Frequency: Quarterly

NPL LIENS: Federal Superfund Liens

Federal Superfund Liens. Under the authority granted the USEPA by CERCLA of 1980, the USEPA has the authority to file liens against real property in order to recover remedial action expenditures or when the property owner received notification of potential liability. USEPA compiles a listing of filed notices of Superfund Liens.

Date of Government Version: 10/15/1991 Date Data Arrived at EDR: 02/02/1994 Date Made Active in Reports: 03/30/1994 Number of Days to Update: 56 Source: EPA Telephone: 202-564-4267 Last EDR Contact: 08/15/2011 Next Scheduled EDR Contact: 11/28/2011 Data Release Frequency: No Update Planned

Federal Delisted NPL site list

Delisted NPL: National Priority List Deletions

The National Oil and Hazardous Substances Pollution Contingency Plan (NCP) establishes the criteria that the EPA uses to delete sites from the NPL. In accordance with 40 CFR 300.425.(e), sites may be deleted from the NPL where no further response is appropriate.

Date of Government Version: 04/05/2017 Date Data Arrived at EDR: 04/21/2017 Date Made Active in Reports: 05/12/2017 Number of Days to Update: 21 Source: EPA Telephone: N/A Last EDR Contact: 06/09/2017 Next Scheduled EDR Contact: 07/17/2017 Data Release Frequency: Quarterly

Federal CERCLIS list

FEDERAL FACILITY: Federal Facility Site Information listing

A listing of National Priority List (NPL) and Base Realignment and Closure (BRAC) sites found in the Comprehensive Environmental Response, Compensation and Liability Information System (CERCLIS) Database where EPA Federal Facilities Restoration and Reuse Office is involved in cleanup activities.

Date of Government Version: 11/07/2016	Source: Environmental Protection Agency
Date Data Arrived at EDR: 01/05/2017	Telephone: 703-603-8704
Date Made Active in Reports: 04/07/2017	Last EDR Contact: 04/07/2017
Number of Days to Update: 92	Next Scheduled EDR Contact: 07/17/2017
	Data Release Frequency: Varies

SEMS: Superfund Enterprise Management System

SEMS (Superfund Enterprise Management System) tracks hazardous waste sites, potentially hazardous waste sites, and remedial activities performed in support of EPA's Superfund Program across the United States. The list was formerly know as CERCLIS, renamed to SEMS by the EPA in 2015. The list contains data on potentially hazardous waste sites that have been reported to the USEPA by states, municipalities, private companies and private persons, pursuant to Section 103 of the Comprehensive Environmental Response, Compensation, and Liability Act (CERCLA). This dataset also contains sites which are either proposed to or on the National Priorities List (NPL) and the sites which are in the screening and assessment phase for possible inclusion on the NPL.

Date of Government Version: 02/07/2017 Date Data Arrived at EDR: 04/19/2017 Date Made Active in Reports: 05/05/2017 Number of Days to Update: 16 Source: EPA Telephone: 800-424-9346 Last EDR Contact: 06/08/2017 Next Scheduled EDR Contact: 07/31/2017 Data Release Frequency: Quarterly

Federal CERCLIS NFRAP site list

SEMS-ARCHIVE: Superfund Enterprise Management System Archive

SEMS-ARCHIVE (Superfund Enterprise Management System Archive) tracks sites that have no further interest under the Federal Superfund Program based on available information. The list was formerly known as the CERCLIS-NFRAP, renamed to SEMS ARCHIVE by the EPA in 2015. EPA may perform a minimal level of assessment work at a site while it is archived if site conditions change and/or new information becomes available. Archived sites have been removed and archived from the inventory of SEMS sites. Archived status indicates that, to the best of EPA's knowledge, assessment at a site has been completed and that EPA has determined no further steps will be taken to list the site on the National Priorities List (NPL), unless information indicates this decision was not appropriate or other considerations require a recommendation for listing at a later time. The decision does not necessarily mean that there is no hazard associated with a given site; it only means that. based upon available information, the location is not judged to be potential NPL site.

Date of Government Version: 02/07/2017 Date Data Arrived at EDR: 04/19/2017 Date Made Active in Reports: 05/05/2017 Number of Days to Update: 16

Source: EPA Telephone: 800-424-9346 Last EDR Contact: 06/08/2017 Next Scheduled EDR Contact: 07/31/2017 Data Release Frequency: Quarterly

Federal RCRA CORRACTS facilities list

CORRACTS: Corrective Action Report

CORRACTS identifies hazardous waste handlers with RCRA corrective action activity.

Date of Government Version: 12/12/2016	Source: EPA
Date Data Arrived at EDR: 12/28/2016	Telephone: 800-424-9346
Date Made Active in Reports: 02/10/2017	Last EDR Contact: 05/02/2017
Number of Days to Update: 44	Next Scheduled EDR Contact: 04/10/2017
	Data Release Frequency: Quarterly

Federal RCRA non-CORRACTS TSD facilities list

RCRA-TSDF: RCRA - Treatment, Storage and Disposal

RCRAInfo is EPA's comprehensive information system, providing access to data supporting the Resource Conservation and Recovery Act (RCRA) of 1976 and the Hazardous and Solid Waste Amendments (HSWA) of 1984. The database includes selective information on sites which generate, transport, store, treat and/or dispose of hazardous waste as defined by the Resource Conservation and Recovery Act (RCRA). Transporters are individuals or entities that move hazardous waste from the generator offsite to a facility that can recycle, treat, store, or dispose of the waste. TSDFs treat, store, or dispose of the waste.

Date of Government Version: 12/12/2016 Date Data Arrived at EDR: 12/28/2016 Date Made Active in Reports: 02/10/2017 Number of Days to Update: 44

Source: Environmental Protection Agency Telephone: (415) 495-8895 Last EDR Contact: 05/02/2017 Next Scheduled EDR Contact: 04/10/2017 Data Release Frequency: Quarterly

Federal RCRA generators list

RCRA-LQG: RCRA - Large Quantity Generators

RCRAInfo is EPA's comprehensive information system, providing access to data supporting the Resource Conservation and Recovery Act (RCRA) of 1976 and the Hazardous and Solid Waste Amendments (HSWA) of 1984. The database includes selective information on sites which generate, transport, store, treat and/or dispose of hazardous waste as defined by the Resource Conservation and Recovery Act (RCRA). Large quantity generators (LQGs) generate over 1,000 kilograms (kg) of hazardous waste, or over 1 kg of acutely hazardous waste per month.

Date of Government Version: 12/12/2016 Date Data Arrived at EDR: 12/28/2016 Date Made Active in Reports: 02/10/2017 Number of Days to Update: 44

Source: Environmental Protection Agency Telephone: (415) 495-8895 Last EDR Contact: 05/02/2017 Next Scheduled EDR Contact: 04/10/2017 Data Release Frequency: Quarterly

RCRA-SQG: RCRA - Small Quantity Generators

RCRAInfo is EPA's comprehensive information system, providing access to data supporting the Resource Conservation and Recovery Act (RCRA) of 1976 and the Hazardous and Solid Waste Amendments (HSWA) of 1984. The database includes selective information on sites which generate, transport, store, treat and/or dispose of hazardous waste as defined by the Resource Conservation and Recovery Act (RCRA). Small quantity generators (SQGs) generate between 100 kg and 1,000 kg of hazardous waste per month.

Date of Government Version: 12/12/2016 Date Data Arrived at EDR: 12/28/2016 Date Made Active in Reports: 02/10/2017 Number of Days to Update: 44 Source: Environmental Protection Agency Telephone: (415) 495-8895 Last EDR Contact: 05/02/2017 Next Scheduled EDR Contact: 04/10/2017 Data Release Frequency: Quarterly

RCRA-CESQG: RCRA - Conditionally Exempt Small Quantity Generators

RCRAInfo is EPA's comprehensive information system, providing access to data supporting the Resource Conservation and Recovery Act (RCRA) of 1976 and the Hazardous and Solid Waste Amendments (HSWA) of 1984. The database includes selective information on sites which generate, transport, store, treat and/or dispose of hazardous waste as defined by the Resource Conservation and Recovery Act (RCRA). Conditionally exempt small quantity generators (CESQGs) generate less than 100 kg of hazardous waste, or less than 1 kg of acutely hazardous waste per month.

Date of Government Version: 12/12/2016SDate Data Arrived at EDR: 12/28/2016DDate Made Active in Reports: 02/10/2017DNumber of Days to Update: 44D

Source: Environmental Protection Agency Telephone: (415) 495-8895 Last EDR Contact: 05/02/2017 Next Scheduled EDR Contact: 04/10/2017 Data Release Frequency: Varies

Federal institutional controls / engineering controls registries

LUCIS: Land Use Control Information System

LUCIS contains records of land use control information pertaining to the former Navy Base Realignment and Closure properties.

Date of Government Version: 12/28/2016	Source: Department of the Navy
Date Data Arrived at EDR: 01/04/2017	Telephone: 843-820-7326
Date Made Active in Reports: 04/07/2017	Last EDR Contact: 05/15/2017
Number of Days to Update: 93	Next Scheduled EDR Contact: 08/28/2017
	Data Release Frequency: Varies

US ENG CONTROLS: Engineering Controls Sites List

A listing of sites with engineering controls in place. Engineering controls include various forms of caps, building foundations, liners, and treatment methods to create pathway elimination for regulated substances to enter environmental media or effect human health.

Date of Government Version: 02/13/2017	Source: Environmental Protection Agency
Date Data Arrived at EDR: 02/28/2017	Telephone: 703-603-0695
Date Made Active in Reports: 06/09/2017	Last EDR Contact: 05/31/2017
Number of Days to Update: 101	Next Scheduled EDR Contact: 09/11/2017
	Data Release Frequency: Varies

US INST CONTROL: Sites with Institutional Controls

A listing of sites with institutional controls in place. Institutional controls include administrative measures, such as groundwater use restrictions, construction restrictions, property use restrictions, and post remediation care requirements intended to prevent exposure to contaminants remaining on site. Deed restrictions are generally required as part of the institutional controls.

Date of Government Version: 02/13/2017 Date Data Arrived at EDR: 02/28/2017 Date Made Active in Reports: 06/09/2017 Number of Days to Update: 101 Source: Environmental Protection Agency Telephone: 703-603-0695 Last EDR Contact: 05/31/2017 Next Scheduled EDR Contact: 09/11/2017 Data Release Frequency: Varies

Federal ERNS list

ERNS: Emergency Response Notification System

Emergency Response Notification System. ERNS records and stores information on reported releases of oil and hazardous substances.

Date of Government Version: 09/26/2016 Date Data Arrived at EDR: 09/29/2016 Date Made Active in Reports: 11/11/2016 Number of Days to Update: 43 Source: National Response Center, United States Coast Guard Telephone: 202-267-2180 Last EDR Contact: 03/29/2017 Next Scheduled EDR Contact: 07/10/2017 Data Release Frequency: Annually

State- and tribal - equivalent NPL

RESPONSE: State Response Sites

Identifies confirmed release sites where DTSC is involved in remediation, either in a lead or oversight capacity. These confirmed release sites are generally high-priority and high potential risk.

Date of Government Version: 01/30/2017	Source: Department of Toxic Substances Control
Date Data Arrived at EDR: 01/31/2017	Telephone: 916-323-3400
Date Made Active in Reports: 05/23/2017	Last EDR Contact: 05/02/2017
Number of Days to Update: 112	Next Scheduled EDR Contact: 08/14/2017
	Data Release Frequency: Quarterly

State- and tribal - equivalent CERCLIS

ENVIROSTOR: EnviroStor Database

The Department of Toxic Substances Control's (DTSC's) Site Mitigation and Brownfields Reuse Program's (SMBRP's) EnviroStor database identifes sites that have known contamination or sites for which there may be reasons to investigate further. The database includes the following site types: Federal Superfund sites (National Priorities List (NPL)); State Response, including Military Facilities and State Superfund; Voluntary Cleanup; and School sites. EnviroStor provides similar information to the information that was available in CalSites, and provides additional site information, including, but not limited to, identification of formerly-contaminated properties that have been released for reuse, properties where environmental deed restrictions have been recorded to prevent inappropriate land uses, and risk characterization information that is used to assess potential impacts to public health and the environment at contaminated sites.

Date of Government Version: 01/30/2017 Date Data Arrived at EDR: 01/31/2017 Date Made Active in Reports: 05/23/2017 Number of Days to Update: 112 Source: Department of Toxic Substances Control Telephone: 916-323-3400 Last EDR Contact: 05/02/2017 Next Scheduled EDR Contact: 08/14/2017 Data Release Frequency: Quarterly

State and tribal landfill and/or solid waste disposal site lists

SWF/LF (SWIS): Solid Waste Information System

Active, Closed and Inactive Landfills. SWF/LF records typically contain an inventory of solid waste disposal facilities or landfills. These may be active or i nactive facilities or open dumps that failed to meet RCRA Section 4004 criteria for solid waste landfills or disposal sites.

Date of Government Version: 02/13/2017 Date Data Arrived at EDR: 02/15/2017 Date Made Active in Reports: 05/02/2017 Number of Days to Update: 76 Source: Department of Resources Recycling and Recovery Telephone: 916-341-6320 Last EDR Contact: 05/17/2017 Next Scheduled EDR Contact: 08/28/2017 Data Release Frequency: Quarterly

State and tribal leaking storage tank lists

LUST	LUST: Leaking Underground Fuel Tank Report (GEOTRACKER) Leaking Underground Storage Tank (LUST) Sites included in GeoTracker. GeoTracker is the Water Boards data management system for sites that impact, or have the potential to impact, water quality in California, with emphasis on groundwater.		
	Date of Government Version: 03/13/2017 Date Data Arrived at EDR: 03/14/2017 Date Made Active in Reports: 05/02/2017 Number of Days to Update: 49	Source: State Water Resources Control Board Telephone: see region list Last EDR Contact: 06/14/2017 Next Scheduled EDR Contact: 09/25/2017 Data Release Frequency: Quarterly	
LUST REG 6V: Leaking Underground Storage Tank Case Listing Leaking Underground Storage Tank locations. Inyo, Kern, Los Angeles, Mono, San Bernardino counties.		•	
	Date of Government Version: 06/07/2005 Date Data Arrived at EDR: 06/07/2005 Date Made Active in Reports: 06/29/2005 Number of Days to Update: 22	Source: California Regional Water Quality Control Board Victorville Branch Office (6) Telephone: 760-241-7365 Last EDR Contact: 09/12/2011 Next Scheduled EDR Contact: 12/26/2011 Data Release Frequency: No Update Planned	
LUST	T REG 4: Underground Storage Tank Leak List Los Angeles, Ventura counties. For more curre Board's LUST database.	ent information, please refer to the State Water Resources Control	
	Date of Government Version: 09/07/2004 Date Data Arrived at EDR: 09/07/2004 Date Made Active in Reports: 10/12/2004 Number of Days to Update: 35	Source: California Regional Water Quality Control Board Los Angeles Region (4) Telephone: 213-576-6710 Last EDR Contact: 09/06/2011 Next Scheduled EDR Contact: 12/19/2011 Data Release Frequency: No Update Planned	
LUST	TREG 3: Leaking Underground Storage Tank I Leaking Underground Storage Tank locations.	Database Monterey, San Benito, San Luis Obispo, Santa Barbara, Santa Cruz counties.	
	Date of Government Version: 05/19/2003 Date Data Arrived at EDR: 05/19/2003 Date Made Active in Reports: 06/02/2003 Number of Days to Update: 14	Source: California Regional Water Quality Control Board Central Coast Region (3) Telephone: 805-542-4786 Last EDR Contact: 07/18/2011 Next Scheduled EDR Contact: 10/31/2011 Data Release Frequency: No Update Planned	
LUST	T REG 2: Fuel Leak List Leaking Underground Storage Tank locations. Clara, Solano, Sonoma counties.	Alameda, Contra Costa, Marin, Napa, San Francisco, San Mateo, Santa	
	Date of Government Version: 09/30/2004 Date Data Arrived at EDR: 10/20/2004 Date Made Active in Reports: 11/19/2004 Number of Days to Update: 30	Source: California Regional Water Quality Control Board San Francisco Bay Region (2) Telephone: 510-622-2433 Last EDR Contact: 09/19/2011 Next Scheduled EDR Contact: 01/02/2012 Data Release Frequency: Quarterly	
LUST	TREG 1: Active Toxic Site Investigation Del Norte, Humboldt, Lake, Mendocino, Modoc please refer to the State Water Resources Cor	c, Siskiyou, Sonoma, Trinity counties. For more current information, trol Board's LUST database.	
	Date of Government Version: 02/01/2001 Date Data Arrived at EDR: 02/28/2001 Date Made Active in Reports: 03/29/2001 Number of Days to Update: 29	Source: California Regional Water Quality Control Board North Coast (1) Telephone: 707-570-3769 Last EDR Contact: 08/01/2011 Next Scheduled EDR Contact: 11/14/2011 Data Release Frequency: No Update Planned	
LUST	T REG 6L: Leaking Underground Storage Tank	Case Listing	

LUST REG 6L: Leaking Underground Storage Tank Case Listing

For more current information, please refer to the State Water Resources Control Board's LUST database.

Date of Government Version: 09/09/2003		
Date Data Arrived at EDR: 09/10/2003		
Date Made Active in Reports: 10/07/2003		
Number of Days to Update: 27		

Source: California Regional Water Quality Control Board Lahontan Region (6) Telephone: 530-542-5572 Last EDR Contact: 09/12/2011 Next Scheduled EDR Contact: 12/26/2011 Data Release Frequency: No Update Planned

LUST REG 5: Leaking Underground Storage Tank Database

Leaking Underground Storage Tank locations. Alameda, Alpine, Amador, Butte, Colusa, Contra Costa, Calveras, El Dorado, Fresno, Glenn, Kern, Kings, Lake, Lassen, Madera, Mariposa, Merced, Modoc, Napa, Nevada, Placer, Plumas, Sacramento, San Joaquin, Shasta, Solano, Stanislaus, Sutter, Tehama, Tulare, Tuolumne, Yolo, Yuba counties.

Date of Government Version: 07/01/2008	Source: California Regional Water Quality Control Board Central Valley Region (5)
Date Data Arrived at EDR: 07/22/2008	Telephone: 916-464-4834
Date Made Active in Reports: 07/31/2008	Last EDR Contact: 07/01/2011
Number of Days to Update: 9	Next Scheduled EDR Contact: 10/17/2011
	Data Release Frequency: No Update Planned

LUST REG 7: Leaking Underground Storage Tank Case Listing

Leaking Underground Storage Tank locations. Imperial, Riverside, San Diego, Santa Barbara counties.

Date of Government Version: 02/26/2004	Source: California Regional Water Quality Control Board Colorado River Basin Region (7)
Date Data Arrived at EDR: 02/26/2004	Telephone: 760-776-8943
Date Made Active in Reports: 03/24/2004	Last EDR Contact: 08/01/2011
Number of Days to Update: 27	Next Scheduled EDR Contact: 11/14/2011
	Data Release Frequency: No Update Planned

LUST REG 8: Leaking Underground Storage Tanks

California Regional Water Quality Control Board Santa Ana Region (8). For more current information, please refer to the State Water Resources Control Board's LUST database.

Date of Government Version: 02/14/2005	Source: California Regional Water Quality Control Board Santa Ana Region (8)
Date Data Arrived at EDR: 02/15/2005	Telephone: 909-782-4496
Date Made Active in Reports: 03/28/2005	Last EDR Contact: 08/15/2011
Number of Days to Update: 41	Next Scheduled EDR Contact: 11/28/2011
	Data Release Frequency: Varies

LUST REG 9: Leaking Underground Storage Tank Report

Orange, Riverside, San Diego counties. For more current information, please refer to the State Water Resources Control Board's LUST database.

Date of Government Version: 03/01/2001 Date Data Arrived at EDR: 04/23/2001 Date Made Active in Reports: 05/21/2001 Number of Days to Update: 28 Source: California Regional Water Quality Control Board San Diego Region (9) Telephone: 858-637-5595 Last EDR Contact: 09/26/2011 Next Scheduled EDR Contact: 01/09/2012 Data Release Frequency: No Update Planned

INDIAN LUST R1: Leaking Underground Storage Tanks on Indian Land A listing of leaking underground storage tank locations on Indian Land.

Date of Government Version: 11/14/2016	Source: EPA Region 1
Date Data Arrived at EDR: 01/26/2017	Telephone: 617-918-1313
Date Made Active in Reports: 05/05/2017	Last EDR Contact: 04/28/2017
Number of Days to Update: 99	Next Scheduled EDR Contact: 08/07/2017
	Data Release Frequency: Varies

INDIAN LUST R4: Leaking Underground Storage Tanks on Indian Land LUSTs on Indian land in Florida, Mississippi and North Carolina.

Date of Government Version: 10/14/2016	Source: EPA Region 4
Date Data Arrived at EDR: 01/27/2017	Telephone: 404-562-8677
Date Made Active in Reports: 05/05/2017	Last EDR Contact: 04/28/2017
Number of Days to Update: 98	Next Scheduled EDR Contact: 08/07/2017
	Data Release Frequency: Semi-Annually

INDIAN LUST R10: Leaking Underground Storage Tanks on Indian Land LUSTs on Indian land in Alaska, Idaho, Oregon and Washington.			
Date Data Arrived at EDR: 01/26/2017TDate Made Active in Reports: 05/05/2017LNumber of Days to Update: 99N	Source: EPA Region 10 Telephone: 206-553-2857 Last EDR Contact: 04/28/2017 Next Scheduled EDR Contact: 08/07/2017 Data Release Frequency: Quarterly		
INDIAN LUST R9: Leaking Underground Storage Tanks on Indian Land LUSTs on Indian land in Arizona, California, New Mexico and Nevada			
Date Data Arrived at EDR: 01/26/2017TDate Made Active in Reports: 05/05/2017LNumber of Days to Update: 99N	Source: Environmental Protection Agency Telephone: 415-972-3372 Last EDR Contact: 04/28/2017 Next Scheduled EDR Contact: 08/07/2017 Data Release Frequency: Quarterly		
INDIAN LUST R6: Leaking Underground Storage Tan LUSTs on Indian land in New Mexico and Oklaho			
Date Data Arrived at EDR: 01/26/2017TDate Made Active in Reports: 05/05/2017LNumber of Days to Update: 99N	Source: EPA Region 6 Telephone: 214-665-6597 Last EDR Contact: 04/28/2017 Next Scheduled EDR Contact: 08/07/2017 Data Release Frequency: Varies		
INDIAN LUST R5: Leaking Underground Storage Tanks on Indian Land Leaking underground storage tanks located on Indian Land in Michigan, Minnesota and Wisconsin.			
Date Data Arrived at EDR: 01/26/2017TDate Made Active in Reports: 05/05/2017LNumber of Days to Update: 99N	Source: EPA, Region 5 Telephone: 312-886-7439 Last EDR Contact: 04/28/2017 Next Scheduled EDR Contact: 08/07/2017 Data Release Frequency: Varies		
INDIAN LUST R8: Leaking Underground Storage Tanks on Indian Land LUSTs on Indian land in Colorado, Montana, North Dakota, South Dakota, Utah and Wyoming.			
Date Data Arrived at EDR: 01/26/2017 Date Made Active in Reports: 05/05/2017 Number of Days to Update: 99	Source: EPA Region 8 Telephone: 303-312-6271 Last EDR Contact: 04/28/2017 Next Scheduled EDR Contact: 08/07/2017 Data Release Frequency: Quarterly		
INDIAN LUST R7: Leaking Underground Storage Tanks on Indian Land LUSTs on Indian land in Iowa, Kansas, and Nebraska			
Date Data Arrived at EDR: 01/26/2017 Date Made Active in Reports: 05/05/2017 Number of Days to Update: 99	Source: EPA Region 7 Telephone: 913-551-7003 Last EDR Contact: 04/28/2017 Next Scheduled EDR Contact: 08/07/2017 Data Release Frequency: Varies		
and Cleanups [SLIC] sites) included in GeoTrack	e Cleanups [SC] and formerly known as Spills, Leaks, Investigations, ker. GeoTracker is the Water Boards data management system for water quality in California, with emphasis on groundwater.		
Date Data Arrived at EDR: 03/14/2017Date Made Active in Reports: 05/02/2017Number of Days to Update: 49	Source: State Water Resources Control Board Telephone: 866-480-1028 Last EDR Contact: 06/14/2017 Next Scheduled EDR Contact: 09/25/2017 Data Release Frequency: Varies		

SLIC REG 1: Active Toxic Site Investigations The SLIC (Spills, Leaks, Investigations and Cleanup) program is designed to protect and restore water quality from spills, leaks, and similar discharges.		
Date of Government Version: 04/03/2003 Date Data Arrived at EDR: 04/07/2003 Date Made Active in Reports: 04/25/2003 Number of Days to Update: 18	Source: California Regional Water Quality Control Board, North Coast Region (1) Telephone: 707-576-2220 Last EDR Contact: 08/01/2011 Next Scheduled EDR Contact: 11/14/2011 Data Release Frequency: No Update Planned	
SLIC REG 2: Spills, Leaks, Investigation & Clean The SLIC (Spills, Leaks, Investigations and C from spills, leaks, and similar discharges.	up Cost Recovery Listing Cleanup) program is designed to protect and restore water quality	
Date of Government Version: 09/30/2004 Date Data Arrived at EDR: 10/20/2004 Date Made Active in Reports: 11/19/2004 Number of Days to Update: 30	Source: Regional Water Quality Control Board San Francisco Bay Region (2) Telephone: 510-286-0457 Last EDR Contact: 09/19/2011 Next Scheduled EDR Contact: 01/02/2012 Data Release Frequency: Quarterly	
SLIC REG 3: Spills, Leaks, Investigation & Clean The SLIC (Spills, Leaks, Investigations and C from spills, leaks, and similar discharges.	up Cost Recovery Listing Cleanup) program is designed to protect and restore water quality	
Date of Government Version: 05/18/2006 Date Data Arrived at EDR: 05/18/2006 Date Made Active in Reports: 06/15/2006 Number of Days to Update: 28	Source: California Regional Water Quality Control Board Central Coast Region (3) Telephone: 805-549-3147 Last EDR Contact: 07/18/2011 Next Scheduled EDR Contact: 10/31/2011 Data Release Frequency: Semi-Annually	
SLIC REG 4: Spills, Leaks, Investigation & Clean The SLIC (Spills, Leaks, Investigations and C from spills, leaks, and similar discharges.	up Cost Recovery Listing Cleanup) program is designed to protect and restore water quality	
Date of Government Version: 11/17/2004 Date Data Arrived at EDR: 11/18/2004 Date Made Active in Reports: 01/04/2005 Number of Days to Update: 47	Source: Region Water Quality Control Board Los Angeles Region (4) Telephone: 213-576-6600 Last EDR Contact: 07/01/2011 Next Scheduled EDR Contact: 10/17/2011 Data Release Frequency: Varies	
SLIC REG 5: Spills, Leaks, Investigation & Clean The SLIC (Spills, Leaks, Investigations and C from spills, leaks, and similar discharges.	up Cost Recovery Listing Cleanup) program is designed to protect and restore water quality	
Date of Government Version: 04/01/2005 Date Data Arrived at EDR: 04/05/2005 Date Made Active in Reports: 04/21/2005 Number of Days to Update: 16	Source: Regional Water Quality Control Board Central Valley Region (5) Telephone: 916-464-3291 Last EDR Contact: 09/12/2011 Next Scheduled EDR Contact: 12/26/2011 Data Release Frequency: Semi-Annually	
SLIC REG 6V: Spills, Leaks, Investigation & Clea The SLIC (Spills, Leaks, Investigations and C from spills, leaks, and similar discharges.	nup Cost Recovery Listing Cleanup) program is designed to protect and restore water quality	
Date of Government Version: 05/24/2005 Date Data Arrived at EDR: 05/25/2005 Date Made Active in Reports: 06/16/2005 Number of Days to Update: 22	Source: Regional Water Quality Control Board, Victorville Branch Telephone: 619-241-6583 Last EDR Contact: 08/15/2011 Next Scheduled EDR Contact: 11/28/2011 Data Release Frequency: Semi-Annually	

Data Release Frequency: Semi-Annually

SLIC REG 6L: SLIC Sites The SLIC (Spills, Leaks, Investigations and Cleanup) program is designed to protect and restore water quality from spills, leaks, and similar discharges.		
Date of Government Version: 09/07/2004 Date Data Arrived at EDR: 09/07/2004 Date Made Active in Reports: 10/12/2004 Number of Days to Update: 35	Source: California Regional Water Quality Control Board, Lahontan Region Telephone: 530-542-5574 Last EDR Contact: 08/15/2011 Next Scheduled EDR Contact: 11/28/2011 Data Release Frequency: No Update Planned	
SLIC REG 7: SLIC List The SLIC (Spills, Leaks, Investigations and Cle from spills, leaks, and similar discharges.	eanup) program is designed to protect and restore water quality	
Date of Government Version: 11/24/2004 Date Data Arrived at EDR: 11/29/2004 Date Made Active in Reports: 01/04/2005 Number of Days to Update: 36	Source: California Regional Quality Control Board, Colorado River Basin Region Telephone: 760-346-7491 Last EDR Contact: 08/01/2011 Next Scheduled EDR Contact: 11/14/2011 Data Release Frequency: No Update Planned	
SLIC REG 8: Spills, Leaks, Investigation & Cleanup The SLIC (Spills, Leaks, Investigations and Cle from spills, leaks, and similar discharges.	Cost Recovery Listing eanup) program is designed to protect and restore water quality	
Date of Government Version: 04/03/2008 Date Data Arrived at EDR: 04/03/2008 Date Made Active in Reports: 04/14/2008 Number of Days to Update: 11	Source: California Region Water Quality Control Board Santa Ana Region (8) Telephone: 951-782-3298 Last EDR Contact: 09/12/2011 Next Scheduled EDR Contact: 12/26/2011 Data Release Frequency: Semi-Annually	
SLIC REG 9: Spills, Leaks, Investigation & Cleanup Cost Recovery Listing The SLIC (Spills, Leaks, Investigations and Cleanup) program is designed to protect and restore water quality from spills, leaks, and similar discharges.		
Date of Government Version: 09/10/2007 Date Data Arrived at EDR: 09/11/2007 Date Made Active in Reports: 09/28/2007 Number of Days to Update: 17	Source: California Regional Water Quality Control Board San Diego Region (9) Telephone: 858-467-2980 Last EDR Contact: 08/08/2011 Next Scheduled EDR Contact: 11/21/2011 Data Release Frequency: Annually	
State and tribal registered storage tank lists		
FEMA UST: Underground Storage Tank Listing A listing of all FEMA owned underground stora	age tanks.	
Date of Government Version: 01/01/2010 Date Data Arrived at EDR: 02/16/2010 Date Made Active in Reports: 04/12/2010 Number of Days to Update: 55	Source: FEMA Telephone: 202-646-5797 Last EDR Contact: 04/11/2017 Next Scheduled EDR Contact: 07/24/2017 Data Release Frequency: Varies	

UST: Active UST Facilities

Active UST facilities gathered from the local regulatory agencies

Date of Government Version: 03/12/2017	Source: SWRCB
Date Data Arrived at EDR: 03/16/2017	Telephone: 916-341-5851
Date Made Active in Reports: 05/12/2017	Last EDR Contact: 06/14/2017
Number of Days to Update: 57	Next Scheduled EDR Contact: 09/25/2017
	Data Release Frequency: Semi-Annually

AST: Aboveground Petroleum Storage Tank Facil A listing of aboveground storage tank petrole	
Date of Government Version: 07/06/2016 Date Data Arrived at EDR: 07/12/2016 Date Made Active in Reports: 09/19/2016 Number of Days to Update: 69	Source: California Environmental Protection Agency Telephone: 916-327-5092 Last EDR Contact: 03/24/2017 Next Scheduled EDR Contact: 07/10/2017 Data Release Frequency: Quarterly
INDIAN UST R5: Underground Storage Tanks on The Indian Underground Storage Tank (UST land in EPA Region 5 (Michigan, Minnesota a) database provides information about underground storage tanks on Indian
Date of Government Version: 01/14/2017 Date Data Arrived at EDR: 01/26/2017 Date Made Active in Reports: 05/05/2017 Number of Days to Update: 99	Source: EPA Region 5 Telephone: 312-886-6136 Last EDR Contact: 04/28/2017 Next Scheduled EDR Contact: 08/07/2017 Data Release Frequency: Varies
	Indian Land) database provides information about underground storage tanks on Indian Oklahoma, New Mexico, Texas and 65 Tribes).
Date of Government Version: 10/01/2016 Date Data Arrived at EDR: 01/26/2017 Date Made Active in Reports: 05/05/2017 Number of Days to Update: 99	Source: EPA Region 6 Telephone: 214-665-7591 Last EDR Contact: 04/28/2017 Next Scheduled EDR Contact: 08/07/2017 Data Release Frequency: Semi-Annually
INDIAN UST R7: Underground Storage Tanks on The Indian Underground Storage Tank (UST land in EPA Region 7 (Iowa, Kansas, Missou) database provides information about underground storage tanks on Indian
Date of Government Version: 09/01/2016 Date Data Arrived at EDR: 01/26/2017 Date Made Active in Reports: 05/05/2017 Number of Days to Update: 99	Source: EPA Region 7 Telephone: 913-551-7003 Last EDR Contact: 04/28/2017 Next Scheduled EDR Contact: 08/07/2017 Data Release Frequency: Varies
	Indian Land) database provides information about underground storage tanks on Indian lorth Dakota, South Dakota, Utah, Wyoming and 27 Tribal Nations).
Date of Government Version: 10/17/2016 Date Data Arrived at EDR: 01/26/2017 Date Made Active in Reports: 05/05/2017 Number of Days to Update: 99	Source: EPA Region 8 Telephone: 303-312-6137 Last EDR Contact: 04/28/2017 Next Scheduled EDR Contact: 08/07/2017 Data Release Frequency: Quarterly
	Indian Land) database provides information about underground storage tanks on Indian awaii, Nevada, the Pacific Islands, and Tribal Nations).
Date of Government Version: 10/06/2016 Date Data Arrived at EDR: 01/26/2017 Date Made Active in Reports: 05/05/2017 Number of Days to Update: 99	Source: EPA Region 9 Telephone: 415-972-3368 Last EDR Contact: 04/28/2017 Next Scheduled EDR Contact: 08/07/2017 Data Release Frequency: Quarterly

Data Release Frequency: Quarterly

INDIAN UST R1: Underground Storage Tanks on Indian Land The Indian Underground Storage Tank (UST) database provides information about underground storage tanks on Indian Iand in EPA Region 1 (Connecticut, Maine, Massachusetts, New Hampshire, Rhode Island, Vermont and ten Tribal Nations).	
Date of Government Version: 11/14/2016 Date Data Arrived at EDR: 01/26/2017 Date Made Active in Reports: 05/05/2017 Number of Days to Update: 99	Source: EPA, Region 1 Telephone: 617-918-1313 Last EDR Contact: 04/28/2017 Next Scheduled EDR Contact: 08/07/2017 Data Release Frequency: Varies
INDIAN UST R4: Underground Storage Tanks on Indian Land The Indian Underground Storage Tank (UST) database provides information about underground storage tanks on Indian land in EPA Region 4 (Alabama, Florida, Georgia, Kentucky, Mississippi, North Carolina, South Carolina, Tennessee and Tribal Nations)	
Date of Government Version: 10/14/2016 Date Data Arrived at EDR: 01/27/2017 Date Made Active in Reports: 05/05/2017 Number of Days to Update: 98	Source: EPA Region 4 Telephone: 404-562-9424 Last EDR Contact: 04/28/2017 Next Scheduled EDR Contact: 08/07/2017 Data Release Frequency: Semi-Annually
INDIAN UST R10: Underground Storage Tanks on The Indian Underground Storage Tank (UST) Iand in EPA Region 10 (Alaska, Idaho, Oregor	database provides information about underground storage tanks on Indian
Date of Government Version: 10/07/2016 Date Data Arrived at EDR: 01/26/2017 Date Made Active in Reports: 05/05/2017 Number of Days to Update: 99	Source: EPA Region 10 Telephone: 206-553-2857 Last EDR Contact: 04/28/2017 Next Scheduled EDR Contact: 08/07/2017 Data Release Frequency: Quarterly
State and tribal voluntary cleanup sites	
INDIAN VCP R1: Voluntary Cleanup Priority Listing A listing of voluntary cleanup priority sites loca	
Date of Government Version: 07/27/2015 Date Data Arrived at EDR: 09/29/2015 Date Made Active in Reports: 02/18/2016 Number of Days to Update: 142	Source: EPA, Region 1 Telephone: 617-918-1102 Last EDR Contact: 03/27/2017 Next Scheduled EDR Contact: 07/10/2017 Data Release Frequency: Varies
INDIAN VCP R7: Voluntary Cleanup Priority Lisitng A listing of voluntary cleanup priority sites loca	
Date of Government Version: 03/20/2008 Date Data Arrived at EDR: 04/22/2008 Date Made Active in Reports: 05/19/2008 Number of Days to Update: 27	Source: EPA, Region 7 Telephone: 913-551-7365 Last EDR Contact: 04/20/2009 Next Scheduled EDR Contact: 07/20/2009 Data Release Frequency: Varies
	r confirmed or unconfirmed releases and the project proponents and/or cleanup activities and have agreed to provide coverage for
Date of Government Version: 01/30/2017 Date Data Arrived at EDR: 01/31/2017 Date Made Active in Reports: 05/23/2017 Number of Days to Update: 112	Source: Department of Toxic Substances Control Telephone: 916-323-3400 Last EDR Contact: 05/02/2017 Next Scheduled EDR Contact: 08/14/2017 Data Release Frequency: Quarterly

State and tribal Brownfields sites

BROWNFIELDS: Considered Brownfieds Sites Listing

A listing of sites the SWRCB considers to be Brownfields since these are sites have come to them through the MOA Process.

Date of Government Version: 01/03/2017 Date Data Arrived at EDR: 01/04/2017 Date Made Active in Reports: 03/02/2017 Number of Days to Update: 57 Source: State Water Resources Control Board Telephone: 916-323-7905 Last EDR Contact: 03/29/2017 Next Scheduled EDR Contact: 07/10/2017 Data Release Frequency: Varies

ADDITIONAL ENVIRONMENTAL RECORDS

Local Brownfield lists

US BROWNFIELDS: A Listing of Brownfields Sites

Brownfields are real property, the expansion, redevelopment, or reuse of which may be complicated by the presence or potential presence of a hazardous substance, pollutant, or contaminant. Cleaning up and reinvesting in these properties takes development pressures off of undeveloped, open land, and both improves and protects the environment. Assessment, Cleanup and Redevelopment Exchange System (ACRES) stores information reported by EPA Brownfields grant recipients on brownfields properties assessed or cleaned up with grant funding as well as information on Targeted Brownfields Assessments performed by EPA Regions. A listing of ACRES Brownfield sites is obtained from Cleanups in My Community. Cleanups in My Community provides information on Brownfields properties for which information is reported back to EPA, as well as areas served by Brownfields grant programs.

Date of Government Version: 03/02/2017 Date Data Arrived at EDR: 03/02/2017 Date Made Active in Reports: 04/07/2017 Number of Days to Update: 36 Source: Environmental Protection Agency Telephone: 202-566-2777 Last EDR Contact: 03/02/2017 Next Scheduled EDR Contact: 07/03/2017 Data Release Frequency: Semi-Annually

Local Lists of Landfill / Solid Waste Disposal Sites

WMUDS/SWAT: Waste Management Unit Database

Waste Management Unit Database System. WMUDS is used by the State Water Resources Control Board staff and the Regional Water Quality Control Boards for program tracking and inventory of waste management units. WMUDS is composed of the following databases: Facility Information, Scheduled Inspections Information, Waste Management Unit Information, SWAT Program Information, SWAT Report Summary Information, SWAT Report Summary Data, Chapter 15 (formerly Subchapter 15) Information, Chapter 15 Monitoring Parameters, TPCA Program Information, RCRA Program Information, Closure Information, and Interested Parties Information.

Date of Government Version: 04/01/2000 Date Data Arrived at EDR: 04/10/2000 Date Made Active in Reports: 05/10/2000 Number of Days to Update: 30 Source: State Water Resources Control Board Telephone: 916-227-4448 Last EDR Contact: 05/05/2017 Next Scheduled EDR Contact: 08/21/2017 Data Release Frequency: No Update Planned

SWRCY: Recycler Database

A listing of recycling facilities in California.

Date of Government Version: 03/13/2017 Date Data Arrived at EDR: 03/14/2017 Date Made Active in Reports: 05/03/2017 Number of Days to Update: 50 Source: Department of Conservation Telephone: 916-323-3836 Last EDR Contact: 06/14/2017 Next Scheduled EDR Contact: 09/25/2017 Data Release Frequency: Quarterly

HAULERS: Registered Waste Tire Haulers Listing A listing of registered waste tire haulers.

Date of Government Version: 01/13/2017 Date Data Arrived at EDR: 01/17/2017 Date Made Active in Reports: 05/31/2017 Number of Days to Update: 134	Source: Integrated Waste Management Board Telephone: 916-341-6422 Last EDR Contact: 05/15/2017 Next Scheduled EDR Contact: 08/28/2017 Data Release Frequency: Varies
INDIAN ODI: Report on the Status of Open Dumps Location of open dumps on Indian land.	s on Indian Lands
Date of Government Version: 12/31/1998 Date Data Arrived at EDR: 12/03/2007 Date Made Active in Reports: 01/24/2008 Number of Days to Update: 52	Source: Environmental Protection Agency Telephone: 703-308-8245 Last EDR Contact: 05/01/2017 Next Scheduled EDR Contact: 08/14/2017 Data Release Frequency: Varies
ODI: Open Dump Inventory An open dump is defined as a disposal facility Subtitle D Criteria.	r that does not comply with one or more of the Part 257 or Part 258
Date of Government Version: 06/30/1985 Date Data Arrived at EDR: 08/09/2004 Date Made Active in Reports: 09/17/2004 Number of Days to Update: 39	Source: Environmental Protection Agency Telephone: 800-424-9346 Last EDR Contact: 06/09/2004 Next Scheduled EDR Contact: N/A Data Release Frequency: No Update Planned
DEBRIS REGION 9: Torres Martinez Reservation A listing of illegal dump sites location on the T County and northern Imperial County, Califorr	orres Martinez Indian Reservation located in eastern Riverside
Date of Government Version: 01/12/2009 Date Data Arrived at EDR: 05/07/2009 Date Made Active in Reports: 09/21/2009 Number of Days to Update: 137	Source: EPA, Region 9 Telephone: 415-947-4219 Last EDR Contact: 04/24/2017 Next Scheduled EDR Contact: 08/07/2017 Data Release Frequency: No Update Planned
IHS OPEN DUMPS: Open Dumps on Indian Land A listing of all open dumps located on Indian I	Land in the United States.
Date of Government Version: 04/01/2014 Date Data Arrived at EDR: 08/06/2014 Date Made Active in Reports: 01/29/2015 Number of Days to Update: 176	Source: Department of Health & Human Serivces, Indian Health Service Telephone: 301-443-1452 Last EDR Contact: 05/05/2017 Next Scheduled EDR Contact: 08/14/2017 Data Release Frequency: Varies
Local Lists of Hazardous waste / Contaminated	Sites
US HIST CDL: National Clandestine Laboratory Re A listing of clandestine drug lab locations that Register.	egister have been removed from the DEAs National Clandestine Laboratory
Date of Government Version: 02/09/2017 Date Data Arrived at EDR: 03/08/2017 Date Made Active in Reports: 06/09/2017 Number of Days to Update: 93	Source: Drug Enforcement Administration Telephone: 202-307-1000 Last EDR Contact: 02/28/2017 Next Scheduled EDR Contact: 06/12/2017 Data Release Frequency: No Update Planned

HIST CAL-SITES: Calsites Database

The Calsites database contains potential or confirmed hazardous substance release properties. In 1996, California EPA reevaluated and significantly reduced the number of sites in the Calsites database. No longer updated by the state agency. It has been replaced by ENVIROSTOR.

Date of Government Version: 08/08/2005 Date Data Arrived at EDR: 08/03/2006 Date Made Active in Reports: 08/24/2006 Number of Days to Update: 21 Source: Department of Toxic Substance Control Telephone: 916-323-3400 Last EDR Contact: 02/23/2009 Next Scheduled EDR Contact: 05/25/2009 Data Release Frequency: No Update Planned

SCH: School Property Evaluation Program

This category contains proposed and existing school sites that are being evaluated by DTSC for possible hazardous materials contamination. In some cases, these properties may be listed in the CalSites category depending on the level of threat to public health and safety or the environment they pose.

Date of Government Version: 01/30/2017 Date Data Arrived at EDR: 01/31/2017 Date Made Active in Reports: 05/23/2017 Number of Days to Update: 112 Source: Department of Toxic Substances Control Telephone: 916-323-3400 Last EDR Contact: 05/02/2017 Next Scheduled EDR Contact: 08/14/2017 Data Release Frequency: Quarterly

CDL: Clandestine Drug Labs

A listing of drug lab locations. Listing of a location in this database does not indicate that any illegal drug lab materials were or were not present there, and does not constitute a determination that the location either requires or does not require additional cleanup work.

Date of Government Version: 12/31/2016	Source: Department of Toxic Substances Control
Date Data Arrived at EDR: 03/17/2017	Telephone: 916-255-6504
Date Made Active in Reports: 05/10/2017	Last EDR Contact: 04/10/2017
Number of Days to Update: 54	Next Scheduled EDR Contact: 07/24/2017
	Data Release Frequency: Varies

TOXIC PITS: Toxic Pits Cleanup Act Sites

Toxic PITS Cleanup Act Sites. TOXIC PITS identifies sites suspected of containing hazardous substances where cleanup has not yet been completed.

Date of Government Version: 07/01/1995	Source: State Water Resources Control Board
Date Data Arrived at EDR: 08/30/1995	Telephone: 916-227-4364
Date Made Active in Reports: 09/26/1995	Last EDR Contact: 01/26/2009
Number of Days to Update: 27	Next Scheduled EDR Contact: 04/27/2009
	Data Release Frequency: No Update Planned

US CDL: Clandestine Drug Labs

A listing of clandestine drug lab locations. The U.S. Department of Justice ("the Department") provides this web site as a public service. It contains addresses of some locations where law enforcement agencies reported they found chemicals or other items that indicated the presence of either clandestine drug laboratories or dumpsites. In most cases, the source of the entries is not the Department, and the Department has not verified the entry and does not guarantee its accuracy. Members of the public must verify the accuracy of all entries by, for example, contacting local law enforcement and local health departments.

Date of Government Version: 02/09/2017	Source: Drug Enforcement Administration
Date Data Arrived at EDR: 03/08/2017	Telephone: 202-307-1000
Date Made Active in Reports: 06/09/2017	Last EDR Contact: 05/31/2017
Number of Days to Update: 93	Next Scheduled EDR Contact: 09/11/2017
	Data Release Frequency: Quarterly

Local Lists of Registered Storage Tanks

SWEEPS UST: SWEEPS UST Listing

Statewide Environmental Evaluation and Planning System. This underground storage tank listing was updated and maintained by a company contacted by the SWRCB in the early 1990's. The listing is no longer updated or maintained. The local agency is the contact for more information on a site on the SWEEPS list.

Date of Government Version: 06/01/1994
Date Data Arrived at EDR: 07/07/2005
Date Made Active in Reports: 08/11/2005
Number of Days to Update: 35

Source: State Water Resources Control Board Telephone: N/A Last EDR Contact: 06/03/2005 Next Scheduled EDR Contact: N/A Data Release Frequency: No Update Planned

UST MENDOCINO: Mendocino County UST Database

A listing of underground storage tank locations in Mendocino County.

Date of Government Version: 03/09/2017	Source: Department of Public Health
Date Data Arrived at EDR: 03/17/2017	Telephone: 707-463-4466
Date Made Active in Reports: 05/23/2017	Last EDR Contact: 05/24/2017
Number of Days to Update: 67	Next Scheduled EDR Contact: 09/11/2017 Data Release Frequency: Annually

HIST UST: Hazardous Substance Storage Container Database The Hazardous Substance Storage Container Database is a historical listing of UST sites. Refer to local/county source for current data.

Date of Government Version: 10/15/1990 Date Data Arrived at EDR: 01/25/1991 Date Made Active in Reports: 02/12/1991 Number of Days to Update: 18 Source: State Water Resources Control Board Telephone: 916-341-5851 Last EDR Contact: 07/26/2001 Next Scheduled EDR Contact: N/A Data Release Frequency: No Update Planned

CA FID UST: Facility Inventory Database

The Facility Inventory Database (FID) contains a historical listing of active and inactive underground storage tank locations from the State Water Resource Control Board. Refer to local/county source for current data.

Date of Government Version: 10/31/1994 Date Data Arrived at EDR: 09/05/1995 Date Made Active in Reports: 09/29/1995 Number of Days to Update: 24 Source: California Environmental Protection Agency Telephone: 916-341-5851 Last EDR Contact: 12/28/1998 Next Scheduled EDR Contact: N/A Data Release Frequency: No Update Planned

Local Land Records

LIENS: Environmental Liens Listing

A listing of property locations with environmental liens for California where DTSC is a lien holder.

Date of Government Version: 03/06/2017 Date Data Arrived at EDR: 03/07/2017 Date Made Active in Reports: 04/21/2017 Number of Days to Update: 45 Source: Department of Toxic Substances Control Telephone: 916-323-3400 Last EDR Contact: 06/02/2017 Next Scheduled EDR Contact: 09/18/2017 Data Release Frequency: Varies

LIENS 2: CERCLA Lien Information

A Federal CERCLA ('Superfund') lien can exist by operation of law at any site or property at which EPA has spent Superfund monies. These monies are spent to investigate and address releases and threatened releases of contamination. CERCLIS provides information as to the identity of these sites and properties.

Date of Government Version: 02/18/2014 Date Data Arrived at EDR: 03/18/2014 Date Made Active in Reports: 04/24/2014 Number of Days to Update: 37 Source: Environmental Protection Agency Telephone: 202-564-6023 Last EDR Contact: 06/09/2017 Next Scheduled EDR Contact: 08/07/2017 Data Release Frequency: Varies

DEED: Deed Restriction Listing

Site Mitigation and Brownfields Reuse Program Facility Sites with Deed Restrictions & Hazardous Waste Management Program Facility Sites with Deed / Land Use Restriction. The DTSC Site Mitigation and Brownfields Reuse Program (SMBRP) list includes sites cleaned up under the program's oversight and generally does not include current or former hazardous waste facilities that required a hazardous waste facility permit. The list represents deed restrictions that are active. Some sites have multiple deed restrictions. The DTSC Hazardous Waste Management Program (HWMP) has developed a list of current or former hazardous waste facilities that have a recorded land use restriction at the local county recorder's office. The land use restrictions on this list were required by the DTSC HWMP as a result of the presence of hazardous substances that remain on site after the facility (or part of the facility) has been closed or cleaned up. The types of land use restriction include deed notice, deed restriction, or a land use restriction that binds current and future owners.

Date of Government Version: 03/06/2017 Date Data Arrived at EDR: 03/07/2017 Date Made Active in Reports: 05/23/2017 Number of Days to Update: 77

Source: DTSC and SWRCB Telephone: 916-323-3400 Last EDR Contact: 06/06/2017 Next Scheduled EDR Contact: 09/18/2017 Data Release Frequency: Semi-Annually

Records of Emergency Release Reports

HMIRS: Hazardous Materials Information Reporting System Hazardous Materials Incident Report System. HMIRS contains hazardous material spill incidents reported to DOT.

Date of Government Version: 12/28/2016	Source: U.S. Department of Transportation
Date Data Arrived at EDR: 12/28/2016	Telephone: 202-366-4555
Date Made Active in Reports: 02/03/2017	Last EDR Contact: 03/29/2017
Number of Days to Update: 37	Next Scheduled EDR Contact: 07/10/2017
	Data Release Frequency: Annually

CHMIRS: California Hazardous Material Incident Report System

California Hazardous Material Incident Reporting System. CHMIRS contains information on reported hazardous material incidents (accidental releases or spills).

Date of Government Version: 12/06/2016	Source: Office of Emergency Services
Date Data Arrived at EDR: 01/25/2017	Telephone: 916-845-8400
Date Made Active in Reports: 05/10/2017	Last EDR Contact: 04/28/2017
Number of Days to Update: 105	Next Scheduled EDR Contact: 08/07/2017
	Data Release Frequency: Varies

LDS: Land Disposal Sites Listing (GEOTRACKER)

Land Disposal sites (Landfills) included in GeoTracker. GeoTracker is the Water Boards data management system for sites that impact, or have the potential to impact, water quality in California, with emphasis on groundwater.

Date of Government Version: 03/13/2017	Source: State Water Qualilty Control Board
Date Data Arrived at EDR: 03/14/2017	Telephone: 866-480-1028
Date Made Active in Reports: 05/02/2017	Last EDR Contact: 06/14/2017
Number of Days to Update: 49	Next Scheduled EDR Contact: 09/25/2017
	Data Release Frequency: Quarterly

MCS: Military Cleanup Sites Listing (GEOTRACKER)

Military sites (consisting of: Military UST sites; Military Privatized sites; and Military Cleanup sites [formerly known as DoD non UST]) included in GeoTracker. GeoTracker is the Water Boards data management system for sites that impact, or have the potential to impact, water quality in California, with emphasis on groundwater.

Date of Government Version: 03/13/2017 Date Data Arrived at EDR: 03/14/2017 Date Made Active in Reports: 05/02/2017 Number of Days to Update: 49

Source: State Water Resources Control Board Telephone: 866-480-1028 Last EDR Contact: 06/14/2017 Next Scheduled EDR Contact: 09/25/2017 Data Release Frequency: Quarterly

SPILLS 90: SPILLS90 data from FirstSearch

Spills 90 includes those spill and release records available exclusively from FirstSearch databases. Typically, they may include chemical, oil and/or hazardous substance spills recorded after 1990. Duplicate records that are already included in EDR incident and release records are not included in Spills 90.

Date of Government Version: 06/06/2012Source: FirstSearchDate Data Arrived at EDR: 01/03/2013Telephone: N/ADate Made Active in Reports: 02/22/2013Last EDR Contact: 01/03/2013Number of Days to Update: 50Next Scheduled EDR Contact: N/AData Release Frequency: No Update Planned

Other Ascertainable Records

RCRA NonGen / NLR: RCRA - Non Generators / No Longer Regulated

RCRAInfo is EPA's comprehensive information system, providing access to data supporting the Resource Conservation and Recovery Act (RCRA) of 1976 and the Hazardous and Solid Waste Amendments (HSWA) of 1984. The database includes selective information on sites which generate, transport, store, treat and/or dispose of hazardous waste as defined by the Resource Conservation and Recovery Act (RCRA). Non-Generators do not presently generate hazardous waste.

Date of Government Version: 12/12/2016 Date Data Arrived at EDR: 12/28/2016 Date Made Active in Reports: 02/10/2017 Number of Days to Update: 44 Source: Environmental Protection Agency Telephone: (415) 495-8895 Last EDR Contact: 05/02/2017 Next Scheduled EDR Contact: 04/10/2017 Data Release Frequency: Varies

FUDS: Formerly Used Defense Sites

The listing includes locations of Formerly Used Defense Sites properties where the US Army Corps of Engineers is actively working or will take necessary cleanup actions.

Date of Government Version: 01/31/2015 Date Data Arrived at EDR: 07/08/2015 Date Made Active in Reports: 10/13/2015 Number of Days to Update: 97 Source: U.S. Army Corps of Engineers Telephone: 202-528-4285 Last EDR Contact: 02/24/2017 Next Scheduled EDR Contact: 06/05/2017 Data Release Frequency: Varies

DOD: Department of Defense Sites

This data set consists of federally owned or administered lands, administered by the Department of Defense, that have any area equal to or greater than 640 acres of the United States, Puerto Rico, and the U.S. Virgin Islands.

Date of Government Version: 12/31/2005
Date Data Arrived at EDR: 11/10/2006
Date Made Active in Reports: 01/11/2007
Number of Days to Update: 62

Source: USGS Telephone: 888-275-8747 Last EDR Contact: 04/14/2017 Next Scheduled EDR Contact: 07/24/2017 Data Release Frequency: Semi-Annually

FEDLAND: Federal and Indian Lands

Federally and Indian administrated lands of the United States. Lands included are administrated by: Army Corps of Engineers, Bureau of Reclamation, National Wild and Scenic River, National Wildlife Refuge, Public Domain Land, Wilderness, Wilderness Study Area, Wildlife Management Area, Bureau of Indian Affairs, Bureau of Land Management, Department of Justice, Forest Service, Fish and Wildlife Service, National Park Service.

Date of Government Version: 12/31/2005
Date Data Arrived at EDR: 02/06/2006
Date Made Active in Reports: 01/11/2007
Number of Days to Update: 339

Source: U.S. Geological Survey Telephone: 888-275-8747 Last EDR Contact: 04/14/2017 Next Scheduled EDR Contact: 07/24/2017 Data Release Frequency: N/A

SCRD DRYCLEANERS: State Coalition for Remediation of Drycleaners Listing

The State Coalition for Remediation of Drycleaners was established in 1998, with support from the U.S. EPA Office of Superfund Remediation and Technology Innovation. It is comprised of representatives of states with established drycleaner remediation programs. Currently the member states are Alabama, Connecticut, Florida, Illinois, Kansas, Minnesota, Missouri, North Carolina, Oregon, South Carolina, Tennessee, Texas, and Wisconsin.

Date of Government Version: 01/01/2017 Date Data Arrived at EDR: 02/03/2017 Date Made Active in Reports: 04/07/2017 Number of Days to Update: 63 Source: Environmental Protection Agency Telephone: 615-532-8599 Last EDR Contact: 05/19/2017 Next Scheduled EDR Contact: 08/28/2017 Data Release Frequency: Varies

US FIN ASSUR: Financial Assurance Information

All owners and operators of facilities that treat, store, or dispose of hazardous waste are required to provide proof that they will have sufficient funds to pay for the clean up, closure, and post-closure care of their facilities.

Date of Government Version: 02/13/2017 Date Data Arrived at EDR: 02/15/2017 Date Made Active in Reports: 05/12/2017 Number of Days to Update: 86 Source: Environmental Protection Agency Telephone: 202-566-1917 Last EDR Contact: 05/17/2017 Next Scheduled EDR Contact: 08/28/2017 Data Release Frequency: Quarterly

EPA WATCH LIST: EPA WATCH LIST

EPA maintains a "Watch List" to facilitate dialogue between EPA, state and local environmental agencies on enforcement matters relating to facilities with alleged violations identified as either significant or high priority. Being on the Watch List does not mean that the facility has actually violated the law only that an investigation by EPA or a state or local environmental agency has led those organizations to allege that an unproven violation has in fact occurred. Being on the Watch List does not represent a higher level of concern regarding the alleged violations that were detected, but instead indicates cases requiring additional dialogue between EPA, state and local agencies - primarily because of the length of time the alleged violation has gone unaddressed or unresolved.

Date of Government Version: 08/30/2013 Date Data Arrived at EDR: 03/21/2014 Date Made Active in Reports: 06/17/2014 Number of Days to Update: 88 Source: Environmental Protection Agency Telephone: 617-520-3000 Last EDR Contact: 05/08/2017 Next Scheduled EDR Contact: 08/21/2017 Data Release Frequency: Quarterly

2020 COR ACTION: 2020 Corrective Action Program List

The EPA has set ambitious goals for the RCRA Corrective Action program by creating the 2020 Corrective Action Universe. This RCRA cleanup baseline includes facilities expected to need corrective action. The 2020 universe contains a wide variety of sites. Some properties are heavily contaminated while others were contaminated but have since been cleaned up. Still others have not been fully investigated yet, and may require little or no remediation. Inclusion in the 2020 Universe does not necessarily imply failure on the part of a facility to meet its RCRA obligations.

Date of Government Version: 04/22/2013 Date Data Arrived at EDR: 03/03/2015 Date Made Active in Reports: 03/09/2015 Number of Days to Update: 6 Source: Environmental Protection Agency Telephone: 703-308-4044 Last EDR Contact: 05/05/2017 Next Scheduled EDR Contact: 08/21/2017 Data Release Frequency: Varies

TSCA: Toxic Substances Control Act

Toxic Substances Control Act. TSCA identifies manufacturers and importers of chemical substances included on the TSCA Chemical Substance Inventory list. It includes data on the production volume of these substances by plant site.

Date of Government Version: 12/31/2012 Date Data Arrived at EDR: 01/15/2015 Date Made Active in Reports: 01/29/2015 Number of Days to Update: 14 Source: EPA Telephone: 202-260-5521 Last EDR Contact: 03/24/2017 Next Scheduled EDR Contact: 07/03/2017 Data Release Frequency: Every 4 Years

TRIS: Toxic Chemical Release Inventory System

Toxic Release Inventory System. TRIS identifies facilities which release toxic chemicals to the air, water and land in reportable quantities under SARA Title III Section 313.

Date of Government Version: 12/31/2014 Date Data Arrived at EDR: 11/24/2015 Date Made Active in Reports: 04/05/2016 Number of Days to Update: 133 Source: EPA Telephone: 202-566-0250 Last EDR Contact: 05/26/2017 Next Scheduled EDR Contact: 09/04/2017 Data Release Frequency: Annually

SSTS: Section 7 Tracking Systems

Section 7 of the Federal Insecticide, Fungicide and Rodenticide Act, as amended (92 Stat. 829) requires all registered pesticide-producing establishments to submit a report to the Environmental Protection Agency by March 1st each year. Each establishment must report the types and amounts of pesticides, active ingredients and devices being produced, and those having been produced and sold or distributed in the past year.

Date of Government Version: 12/31/2009 Date Data Arrived at EDR: 12/10/2010 Date Made Active in Reports: 02/25/2011 Number of Days to Update: 77

Source: EPA Telephone: 202-564-4203 Last EDR Contact: 04/26/2017 Next Scheduled EDR Contact: 08/07/2017 Data Release Frequency: Annually

ROD: Records Of Decision

Record of Decision. ROD documents mandate a permanent remedy at an NPL (Superfund) site containing technical and health information to aid in the cleanup.

Date of Government Version: 11/25/2013	Source: EPA
Date Data Arrived at EDR: 12/12/2013	Telephone: 703-416-0223
Date Made Active in Reports: 02/24/2014	Last EDR Contact: 06/09/2017
Number of Days to Update: 74	Next Scheduled EDR Contact: 09/18/2017
	Data Release Frequency: Annually

RMP: Risk Management Plans

When Congress passed the Clean Air Act Amendments of 1990, it required EPA to publish regulations and guidance for chemical accident prevention at facilities using extremely hazardous substances. The Risk Management Program Rule (RMP Rule) was written to implement Section 112(r) of these amendments. The rule, which built upon existing industry codes and standards, requires companies of all sizes that use certain flammable and toxic substances to develop a Risk Management Program, which includes a(n): Hazard assessment that details the potential effects of an accidental release, an accident history of the last five years, and an evaluation of worst-case and alternative accidental releases; Prevention program that includes safety precautions and maintenance, monitoring, and employee training measures; and Emergency response program that spells out emergency health care, employee training measures and procedures for informing the public and response agencies (e.g the fire department) should an accident occur.

Date of Government Version: 02/01/2017 Date Data Arrived at EDR: 02/09/2017 Date Made Active in Reports: 04/07/2017 Number of Days to Update: 57 Source: Environmental Protection Agency Telephone: 202-564-8600 Last EDR Contact: 04/21/2017 Next Scheduled EDR Contact: 08/07/2017 Data Release Frequency: Varies

RAATS: RCRA Administrative Action Tracking System

RCRA Administration Action Tracking System. RAATS contains records based on enforcement actions issued under RCRA pertaining to major violators and includes administrative and civil actions brought by the EPA. For administration actions after September 30, 1995, data entry in the RAATS database was discontinued. EPA will retain a copy of the database for historical records. It was necessary to terminate RAATS because a decrease in agency resources made it impossible to continue to update the information contained in the database.

Date of Government Version: 04/17/1995 Date Data Arrived at EDR: 07/03/1995 Date Made Active in Reports: 08/07/1995 Number of Days to Update: 35 Source: EPA Telephone: 202-564-4104 Last EDR Contact: 06/02/2008 Next Scheduled EDR Contact: 09/01/2008 Data Release Frequency: No Update Planned

PRP: Potentially Responsible Parties A listing of verified Potentially Responsible Pa	rties
Date of Government Version: 10/25/2013 Date Data Arrived at EDR: 10/17/2014 Date Made Active in Reports: 10/20/2014 Number of Days to Update: 3	Source: EPA Telephone: 202-564-6023 Last EDR Contact: 06/06/2017 Next Scheduled EDR Contact: 08/21/2017 Data Release Frequency: Quarterly
PADS: PCB Activity Database System PCB Activity Database. PADS Identifies gener of PCB's who are required to notify the EPA of	rators, transporters, commercial storers and/or brokers and disposers f such activities.
Date of Government Version: 01/20/2016 Date Data Arrived at EDR: 04/28/2016 Date Made Active in Reports: 09/02/2016 Number of Days to Update: 127	Source: EPA Telephone: 202-566-0500 Last EDR Contact: 04/10/2017 Next Scheduled EDR Contact: 07/24/2017 Data Release Frequency: Annually
	m (ICIS) supports the information needs of the national enforcement e needs of the National Pollutant Discharge Elimination System (NPDES)
Date of Government Version: 11/18/2016 Date Data Arrived at EDR: 11/23/2016 Date Made Active in Reports: 02/10/2017 Number of Days to Update: 79	Source: Environmental Protection Agency Telephone: 202-564-2501 Last EDR Contact: 04/10/2017 Next Scheduled EDR Contact: 07/24/2017 Data Release Frequency: Quarterly
FTTS tracks administrative cases and pesticid	deral Insecticide, Fungicide, & Rodenticide Act)/TSCA (Toxic Substances Control Act) le enforcement actions and compliance activities related to FIFRA, Community Right-to-Know Act). To maintain currency, EDR contacts the
Date of Government Version: 04/09/2009 Date Data Arrived at EDR: 04/16/2009 Date Made Active in Reports: 05/11/2009 Number of Days to Update: 25	Source: EPA/Office of Prevention, Pesticides and Toxic Substances Telephone: 202-566-1667 Last EDR Contact: 05/19/2017 Next Scheduled EDR Contact: 09/04/2017 Data Release Frequency: Quarterly
FTTS INSP: FIFRA/ TSCA Tracking System - FIFR A listing of FIFRA/TSCA Tracking System (FT	A (Federal Insecticide, Fungicide, & Rodenticide Act)/TSCA (Toxic Substances Control Act) TS) inspections and enforcements.
Date of Government Version: 04/09/2009 Date Data Arrived at EDR: 04/16/2009 Date Made Active in Reports: 05/11/2009 Number of Days to Update: 25	Source: EPA Telephone: 202-566-1667 Last EDR Contact: 05/19/2017 Next Scheduled EDR Contact: 09/04/2017 Data Release Frequency: Quarterly
	y Commission and contains a list of approximately 8,100 sites which th are subject to NRC licensing requirements. To maintain currency, s.
Date of Government Version: 08/30/2016 Date Data Arrived at EDR: 09/08/2016 Date Made Active in Reports: 10/21/2016 Number of Days to Update: 43	Source: Nuclear Regulatory Commission Telephone: 301-415-7169 Last EDR Contact: 05/08/2017 Next Scheduled EDR Contact: 08/21/2017 Data Release Frequency: Quarterly

COAL ASH DOE: Steam-Electric Plant Operation Data A listing of power plants that store ash in surface ponds.

Date of Government Version: 12/31/2005	Source: Department of Energy
Date Data Arrived at EDR: 08/07/2009	Telephone: 202-586-8719
Date Made Active in Reports: 10/22/2009	Last EDR Contact: 06/05/2017
Number of Days to Update: 76	Next Scheduled EDR Contact: 09/18/2017 Data Release Frequency: Varies

COAL ASH EPA: Coal Combustion Residues Surface Impoundments List A listing of coal combustion residues surface impoundments with high hazard potential ratings.

Date of Government Version: 07/01/2014 Date Data Arrived at EDR: 09/10/2014 Date Made Active in Reports: 10/20/2014 Number of Days to Update: 40	Source: Environmental Protection Agency Telephone: N/A Last EDR Contact: 06/05/2017 Next Scheduled EDR Contact: 09/18/2017 Data Release Frequency: Varies
---	---

PCB TRANSFORMER: PCB Transformer Registration Database

The database of PCB transformer registrations that includes all PCB registration submittals.

Date of Government Version: 02/01/2011	Source: Environmental Protection Agency
Date Data Arrived at EDR: 10/19/2011	Telephone: 202-566-0517
Date Made Active in Reports: 01/10/2012	Last EDR Contact: 04/28/2017
Number of Days to Update: 83	Next Scheduled EDR Contact: 08/07/2017
	Data Release Frequency: Varies

RADINFO: Radiation Information Database

The Radiation Information Database (RADINFO) contains information about facilities that are regulated by U.S. Environmental Protection Agency (EPA) regulations for radiation and radioactivity.

Date of Government Version: 01/04/2017 Date Data Arrived at EDR: 01/06/2017 Date Made Active in Reports: 02/10/2017 Number of Days to Update: 35

Source: Environmental Protection Agency Telephone: 202-343-9775 Last EDR Contact: 04/06/2017 Next Scheduled EDR Contact: 07/17/2017 Data Release Frequency: Quarterly

HIST FTTS: FIFRA/TSCA Tracking System Administrative Case Listing

A complete administrative case listing from the FIFRA/TSCA Tracking System (FTTS) for all ten EPA regions. The information was obtained from the National Compliance Database (NCDB). NCDB supports the implementation of FIFRA (Federal Insecticide, Fungicide, and Rodenticide Act) and TSCA (Toxic Substances Control Act). Some EPA regions are now closing out records. Because of that, and the fact that some EPA regions are not providing EPA Headquarters with updated records, it was decided to create a HIST FTTS database. It included records that may not be included in the newer FTTS database updates. This database is no longer updated.

Date of Government Version: 10/19/2006	Source: Environmental Protection Agency
Date Data Arrived at EDR: 03/01/2007	Telephone: 202-564-2501
Date Made Active in Reports: 04/10/2007	Last EDR Contact: 12/17/2007
Number of Days to Update: 40	Next Scheduled EDR Contact: 03/17/2008
	Data Release Frequency: No Update Planned

HIST FTTS INSP: FIFRA/TSCA Tracking System Inspection & Enforcement Case Listing

A complete inspection and enforcement case listing from the FIFRA/TSCA Tracking System (FTTS) for all ten EPA regions. The information was obtained from the National Compliance Database (NCDB). NCDB supports the implementation of FIFRA (Federal Insecticide, Fungicide, and Rodenticide Act) and TSCA (Toxic Substances Control Act). Some EPA regions are now closing out records. Because of that, and the fact that some EPA regions are not providing EPA Headquarters with updated records, it was decided to create a HIST FTTS database. It included records that may not be included in the newer FTTS database updates. This database is no longer updated.

	Date of Government Version: 10/19/2006 Date Data Arrived at EDR: 03/01/2007 Date Made Active in Reports: 04/10/2007 Number of Days to Update: 40	Source: Environmental Protection Agency Telephone: 202-564-2501 Last EDR Contact: 12/17/2008 Next Scheduled EDR Contact: 03/17/2008 Data Release Frequency: No Update Planned
DO	COPS: Incident and Accident Data Department of Transporation, Office of Pipelin	e Safety Incident and Accident data.
	Date of Government Version: 07/31/2012 Date Data Arrived at EDR: 08/07/2012 Date Made Active in Reports: 09/18/2012 Number of Days to Update: 42	Source: Department of Transporation, Office of Pipeline Safety Telephone: 202-366-4595 Last EDR Contact: 05/02/2017 Next Scheduled EDR Contact: 08/14/2017 Data Release Frequency: Varies
COI	NSENT: Superfund (CERCLA) Consent Decree Major legal settlements that establish response periodically by United States District Courts af	ibility and standards for cleanup at NPL (Superfund) sites. Released
	Date of Government Version: 09/30/2016 Date Data Arrived at EDR: 11/18/2016 Date Made Active in Reports: 02/03/2017 Number of Days to Update: 77	Source: Department of Justice, Consent Decree Library Telephone: Varies Last EDR Contact: 03/27/2017 Next Scheduled EDR Contact: 07/10/2017 Data Release Frequency: Varies
BRS: Biennial Reporting System The Biennial Reporting System is a national system administered by the EPA that collects data on the generation and management of hazardous waste. BRS captures detailed data from two groups: Large Quantity Generators (LQG) and Treatment, Storage, and Disposal Facilities.		
	Date of Government Version: 12/31/2013 Date Data Arrived at EDR: 02/24/2015 Date Made Active in Reports: 09/30/2015 Number of Days to Update: 218	Source: EPA/NTIS Telephone: 800-424-9346 Last EDR Contact: 05/26/2017 Next Scheduled EDR Contact: 09/04/2017 Data Release Frequency: Biennially
IND	IAN RESERV: Indian Reservations This map layer portrays Indian administered la than 640 acres.	ands of the United States that have any area equal to or greater
	Date of Government Version: 12/31/2014 Date Data Arrived at EDR: 07/14/2015 Date Made Active in Reports: 01/10/2017 Number of Days to Update: 546	Source: USGS Telephone: 202-208-3710 Last EDR Contact: 04/14/2017 Next Scheduled EDR Contact: 07/24/2017 Data Release Frequency: Semi-Annually
FUS		Program emedial Action Program (FUSRAP) in 1974 to remediate sites where hattan Project and early U.S. Atomic Energy Commission (AEC) operations.
	Date of Government Version: 12/23/2016 Date Data Arrived at EDR: 12/27/2016 Date Made Active in Reports: 02/17/2017 Number of Days to Update: 52	Source: Department of Energy Telephone: 202-586-3559 Last EDR Contact: 05/05/2017 Next Scheduled EDR Contact: 08/21/2017 Data Release Frequency: Varies
UM	TRA: Uranium Mill Tailings Sites	for federal government use in national defense programs. When the mills

Uranium ore was mined by private companies for federal government use in national defense programs. When the mills shut down, large piles of the sand-like material (mill tailings) remain after uranium has been extracted from the ore. Levels of human exposure to radioactive materials from the piles are low; however, in some cases tailings were used as construction materials before the potential health hazards of the tailings were recognized.

Date of Government Version: 09/14/2010 Date Data Arrived at EDR: 10/07/2011 Date Made Active in Reports: 03/01/2012 Number of Days to Update: 146	Source: Department of Energy Telephone: 505-845-0011 Last EDR Contact: 05/22/2017 Next Scheduled EDR Contact: 09/04/2017 Data Release Frequency: Varies
LEAD SMELTER 1: Lead Smelter Sites A listing of former lead smelter site locations.	
Date of Government Version: 12/05/2016 Date Data Arrived at EDR: 01/05/2017 Date Made Active in Reports: 02/10/2017 Number of Days to Update: 36	Source: Environmental Protection Agency Telephone: 703-603-8787 Last EDR Contact: 06/09/2017 Next Scheduled EDR Contact: 07/17/2017 Data Release Frequency: Varies
	re secondary lead smelting was done from 1931and 1964. These sites estion or inhalation of contaminated soil or dust
Date of Government Version: 04/05/2001 Date Data Arrived at EDR: 10/27/2010 Date Made Active in Reports: 12/02/2010 Number of Days to Update: 36	Source: American Journal of Public Health Telephone: 703-305-6451 Last EDR Contact: 12/02/2009 Next Scheduled EDR Contact: N/A Data Release Frequency: No Update Planned
on air pollution point sources regulated by the information comes from source reports by var steel mills, factories, and universities, and pro	System Facility Subsystem (AFS) nformation Retrieval System (AIRS). AFS contains compliance data U.S. EPA and/or state and local air regulatory agencies. This ious stationary sources of air pollution, such as electric power plants, vides information about the air pollutants they produce. Action, al level plant data. It is used to track emissions and compliance
Date of Government Version: 10/12/2016 Date Data Arrived at EDR: 10/26/2016 Date Made Active in Reports: 02/03/2017 Number of Days to Update: 100	Source: EPA Telephone: 202-564-2496 Last EDR Contact: 03/07/2017 Next Scheduled EDR Contact: 07/10/2017 Data Release Frequency: Annually
US AIRS MINOR: Air Facility System Data A listing of minor source facilities.	
Date of Government Version: 10/12/2016 Date Data Arrived at EDR: 10/26/2016 Date Made Active in Reports: 02/03/2017 Number of Days to Update: 100	Source: EPA Telephone: 202-564-2496 Last EDR Contact: 03/07/2017 Next Scheduled EDR Contact: 04/10/2017 Data Release Frequency: Annually
US MINES: Mines Master Index File Contains all mine identification numbers issue violation information.	d for mines active or opened since 1971. The data also includes
Date of Government Version: 02/08/2017 Date Data Arrived at EDR: 02/28/2017 Date Made Active in Reports: 04/07/2017 Number of Days to Update: 38	Source: Department of Labor, Mine Safety and Health Administration Telephone: 303-231-5959 Last EDR Contact: 05/31/2017 Next Scheduled EDR Contact: 09/11/2017 Data Release Frequency: Semi-Annually
	Database Listing I mines are facilities that extract ferrous metals, such as iron ous metal mines are facilities that extract ponferrous metals, such

ore or molybdenum) and nonferrous (Nonferrous metal mines are facilities that extract nonferrous metals, such as gold, silver, copper, zinc, and lead) metal mines in the United States.

Date of Government Version: 12/05/2005 Date Data Arrived at EDR: 02/29/2008 Date Made Active in Reports: 04/18/2008 Number of Days to Update: 49 Source: USGS Telephone: 703-648-7709 Last EDR Contact: 05/31/2017 Next Scheduled EDR Contact: 09/11/2017 Data Release Frequency: Varies

US MINES 3: Active Mines & Mineral Plants Database Listing

Active Mines and Mineral Processing Plant operations for commodities monitored by the Minerals Information Team of the USGS.

Date of Government Version: 04/14/2011 Date Data Arrived at EDR: 06/08/2011 Date Made Active in Reports: 09/13/2011 Number of Days to Update: 97 Source: USGS Telephone: 703-648-7709 Last EDR Contact: 06/02/2017 Next Scheduled EDR Contact: 09/11/2017 Data Release Frequency: Varies

ABANDONED MINES: Abandoned Mines

An inventory of land and water impacted by past mining (primarily coal mining) is maintained by OSMRE to provide information needed to implement the Surface Mining Control and Reclamation Act of 1977 (SMCRA). The inventory contains information on the location, type, and extent of AML impacts, as well as, information on the cost associated with the reclamation of those problems. The inventory is based upon field surveys by State, Tribal, and OSMRE program officials. It is dynamic to the extent that it is modified as new problems are identified and existing problems are reclaimed.

Date of Government Version: 03/14/2017 Date Data Arrived at EDR: 03/17/2017 Date Made Active in Reports: 04/07/2017 Number of Days to Update: 21 Source: Department of Interior Telephone: 202-208-2609 Last EDR Contact: 06/09/2017 Next Scheduled EDR Contact: 09/25/2017 Data Release Frequency: Quarterly

FINDS: Facility Index System/Facility Registry System

Facility Index System. FINDS contains both facility information and 'pointers' to other sources that contain more detail. EDR includes the following FINDS databases in this report: PCS (Permit Compliance System), AIRS (Aerometric Information Retrieval System), DOCKET (Enforcement Docket used to manage and track information on civil judicial enforcement cases for all environmental statutes), FURS (Federal Underground Injection Control), C-DOCKET (Criminal Docket System used to track criminal enforcement actions for all environmental statutes), FFIS (Federal Facilities Information System), STATE (State Environmental Laws and Statutes), and PADS (PCB Activity Data System).

Date of Government Version: 04/04/2017 Date Data Arrived at EDR: 04/07/2017 Date Made Active in Reports: 05/12/2017 Number of Days to Update: 35 Source: EPA Telephone: (415) 947-8000 Last EDR Contact: 06/07/2017 Next Scheduled EDR Contact: 09/18/2017 Data Release Frequency: Quarterly

ECHO: Enforcement & Compliance History Information

ECHO provides integrated compliance and enforcement information for about 800,000 regulated facilities nationwide.

Date of Government Version: 03/19/2017	Source: Environmental Protection Agency
Date Data Arrived at EDR: 03/21/2017	Telephone: 202-564-2280
Date Made Active in Reports: 05/12/2017	Last EDR Contact: 06/07/2017
Number of Days to Update: 52	Next Scheduled EDR Contact: 09/18/2017
	Data Release Frequency: Quarterly

UXO: Unexploded Ordnance Sites

A listing of unexploded ordnance site locations

Date of Government Version: 10/25/2015	Source: Department of Defense
Date Data Arrived at EDR: 01/29/2016	Telephone: 571-373-0407
Date Made Active in Reports: 04/05/2016	Last EDR Contact: 05/22/2017
Number of Days to Update: 67	Next Scheduled EDR Contact: 07/31/2017
	Data Release Frequency: Varies

DOCKET HWC: Hazardous Waste Compliance D A complete list of the Federal Agency Hazard	
Date of Government Version: 06/02/2016 Date Data Arrived at EDR: 06/03/2016 Date Made Active in Reports: 09/02/2016 Number of Days to Update: 91	Source: Environmental Protection Agency Telephone: 202-564-0527 Last EDR Contact: 05/24/2017 Next Scheduled EDR Contact: 09/11/2017 Data Release Frequency: Varies
FUELS PROGRAM: EPA Fuels Program Register This listing includes facilities that are register Programs. All companies now are required to	ed under the Part 80 (Code of Federal Regulations) EPA Fuels
Date of Government Version: 02/22/2017 Date Data Arrived at EDR: 02/22/2017 Date Made Active in Reports: 05/12/2017 Number of Days to Update: 79	Source: EPA Telephone: 800-385-6164 Last EDR Contact: 05/24/2017 Next Scheduled EDR Contact: 09/04/2017 Data Release Frequency: Quarterly
CA BOND EXP. PLAN: Bond Expenditure Plan Department of Health Services developed as Hazardous Substance Cleanup Bond Act fun	site-specific expenditure plan as the basis for an appropriation of rds. It is not updated.
Date of Government Version: 01/01/1989 Date Data Arrived at EDR: 07/27/1994 Date Made Active in Reports: 08/02/1994 Number of Days to Update: 6	Source: Department of Health Services Telephone: 916-255-2118 Last EDR Contact: 05/31/1994 Next Scheduled EDR Contact: N/A Data Release Frequency: No Update Planned
CORTESE: "Cortese" Hazardous Waste & Substa The sites for the list are designated by the St Board (SWF/LS), and the Department of Tox	tate Water Resource Control Board (LUST), the Integrated Waste
Date of Government Version: 12/28/2016 Date Data Arrived at EDR: 12/28/2016 Date Made Active in Reports: 03/02/2017 Number of Days to Update: 64	Source: CAL EPA/Office of Emergency Information Telephone: 916-323-3400 Last EDR Contact: 03/29/2017 Next Scheduled EDR Contact: 07/10/2017 Data Release Frequency: Quarterly
power laundries, family and commercial; garr	EPA ID numbers. These are facilities with certain SIC codes: ment pressing and cleaner's agents; linen supply; coin-operated laundries s; carpet and upholster cleaning; industrial launderers; laundry and
Date of Government Version: 03/09/2017 Date Data Arrived at EDR: 04/11/2017 Date Made Active in Reports: 05/23/2017 Number of Days to Update: 42	Source: Department of Toxic Substance Control Telephone: 916-327-4498 Last EDR Contact: 06/02/2017 Next Scheduled EDR Contact: 09/18/2017 Data Release Frequency: Annually
EMI: Emissions Inventory Data Toxics and criteria pollutant emissions data c	collected by the ARB and local air pollution agencies.
Date of Government Version: 12/31/2014 Date Data Arrived at EDR: 09/23/2016 Date Made Active in Reports: 10/24/2016 Number of Days to Update: 31	Source: California Air Resources Board Telephone: 916-322-2990 Last EDR Contact: 03/21/2017 Next Scheduled EDR Contact: 07/03/2017

Data Release Frequency: Varies

ENF: Enforcement Action Listing

A listing of Water Board Enforcement Actions. Formal is everything except Oral/Verbal Communication, Notice of Violation, Expedited Payment Letter, and Staff Enforcement Letter.

Date of Government Version: 01/23/2017	Source: State Water Resoruces Control Board
Date Data Arrived at EDR: 01/27/2017	Telephone: 916-445-9379
Date Made Active in Reports: 05/25/2017	Last EDR Contact: 04/24/2017
Number of Days to Update: 118	Next Scheduled EDR Contact: 08/07/2017
	Data Release Frequency: Varies

Financial Assurance 1: Financial Assurance Information Listing

Financial Assurance information

Date of Government Version: 04/25/2016	Source: Department of Toxic Substances Control
Date Data Arrived at EDR: 04/29/2016	Telephone: 916-255-3628
Date Made Active in Reports: 06/21/2016	Last EDR Contact: 06/02/2017
Number of Days to Update: 53	Next Scheduled EDR Contact: 08/07/2017
	Data Release Frequency: Varies

Financial Assurance 2: Financial Assurance Information Listing

A listing of financial assurance information for solid waste facilities. Financial assurance is intended to ensure that resources are available to pay for the cost of closure, post-closure care, and corrective measures if the owner or operator of a regulated facility is unable or unwilling to pay.

Date of Government Version: 02/14/2017	Source: California Integrated Waste Management Board
Date Data Arrived at EDR: 02/17/2017	Telephone: 916-341-6066
Date Made Active in Reports: 05/25/2017	Last EDR Contact: 05/15/2017
Number of Days to Update: 97	Next Scheduled EDR Contact: 08/28/2017
	Data Release Frequency: Varies

HAZNET: Facility and Manifest Data

Facility and Manifest Data. The data is extracted from the copies of hazardous waste manifests received each year by the DTSC. The annual volume of manifests is typically 700,000 - 1,000,000 annually, representing approximately 350,000 - 500,000 shipments. Data are from the manifests submitted without correction, and therefore many contain some invalid values for data elements such as generator ID, TSD ID, waste category, and disposal method. This database begins with calendar year 1993.

Source: California Environmental Protection Agency
Telephone: 916-255-1136
Last EDR Contact: 04/14/2017
Next Scheduled EDR Contact: 07/24/2017
Data Release Frequency: Annually

ICE: ICE

Contains data pertaining to the Permitted Facilities with Inspections / Enforcements sites tracked in Envirostor.

Date of Government Version: 11/21/2016	Source: Department of Toxic Subsances Control
Date Data Arrived at EDR: 11/22/2016	Telephone: 877-786-9427
Date Made Active in Reports: 01/23/2017	Last EDR Contact: 05/24/2017
Number of Days to Update: 62	Next Scheduled EDR Contact: 09/04/2017
	Data Release Frequency: Quarterly

HIST CORTESE: Hazardous Waste & Substance Site List

The sites for the list are designated by the State Water Resource Control Board [LUST], the Integrated Waste Board [SWF/LS], and the Department of Toxic Substances Control [CALSITES]. This listing is no longer updated by the state agency.

Date of Government Version: 04/01/2001 Date Data Arrived at EDR: 01/22/2009 Date Made Active in Reports: 04/08/2009 Number of Days to Update: 76 Source: Department of Toxic Substances Control Telephone: 916-323-3400 Last EDR Contact: 01/22/2009 Next Scheduled EDR Contact: N/A Data Release Frequency: No Update Planned

HWP: EnviroStor Permitted Facilities Listing

Detailed information on permitted hazardous waste facilities and corrective action ("cleanups") tracked in EnviroStor.

Date of Government Version: 11/21/2016	Source: Department of Toxic Substances Control
Date Data Arrived at EDR: 11/22/2016	Telephone: 916-323-3400
Date Made Active in Reports: 01/23/2017	Last EDR Contact: 05/24/2017
Number of Days to Update: 62	Next Scheduled EDR Contact: 09/04/2017
	Data Release Frequency: Quarterly

HWT: Registered Hazardous Waste Transporter Database

A listing of hazardous waste transporters. In California, unless specifically exempted, it is unlawful for any person to transport hazardous wastes unless the person holds a valid registration issued by DTSC. A hazardous waste transporter registration is valid for one year and is assigned a unique registration number.

Date of Government Version: 04/11/2017	Source: Department of Toxic Substances Control
Date Data Arrived at EDR: 04/13/2017	Telephone: 916-440-7145
Date Made Active in Reports: 04/26/2017	Last EDR Contact: 04/13/2017
Number of Days to Update: 13	Next Scheduled EDR Contact: 07/24/2017
	Data Release Frequency: Quarterly

MINES: Mines Site Location Listing

A listing of mine site locations from the Office of Mine Reclamation.

Date of Government Version: 09/12/2016	Source: Department of Conservation
Date Data Arrived at EDR: 09/14/2016	Telephone: 916-322-1080
Date Made Active in Reports: 10/14/2016	Last EDR Contact: 06/14/2017
Number of Days to Update: 30	Next Scheduled EDR Contact: 09/25/2017
	Data Release Frequency: Varies

MWMP: Medical Waste Management Program Listing

The Medical Waste Management Program (MWMP) ensures the proper handling and disposal of medical waste by permitting and inspecting medical waste Offsite Treatment Facilities (PDF) and Transfer Stations (PDF) throughout the state. MWMP also oversees all Medical Waste Transporters.

Date of Government Version: 12/02/2016	Source: Department of Public Health
Date Data Arrived at EDR: 12/06/2016	Telephone: 916-558-1784
Date Made Active in Reports: 03/02/2017	Last EDR Contact: 06/06/2017
Number of Days to Update: 86	Next Scheduled EDR Contact: 09/18/2017
	Data Release Frequency: Varies

NPDES: NPDES Permits Listing

A listing of NPDES permits, including stormwater.

Date of Government Version: 11/14/2016	Source: State Water Resources Control Board
Date Data Arrived at EDR: 11/15/2016	Telephone: 916-445-9379
Date Made Active in Reports: 03/02/2017	Last EDR Contact: 05/17/2017
Number of Days to Update: 107	Next Scheduled EDR Contact: 08/28/2017
	Data Release Frequency: Quarterly

PEST LIC: Pesticide Regulation Licenses Listing

A listing of licenses and certificates issued by the Department of Pesticide Regulation. The DPR issues licenses and/or certificates to: Persons and businesses that apply or sell pesticides; Pest control dealers and brokers; Persons who advise on agricultural pesticide applications.

Date of Government Version: 12/06/2016
Date Data Arrived at EDR: 12/06/2016
Date Made Active in Reports: 03/03/2017
Number of Days to Update: 87

Source: Department of Pesticide Regulation Telephone: 916-445-4038 Last EDR Contact: 06/07/2017 Next Scheduled EDR Contact: 09/18/2017 Data Release Frequency: Quarterly

PROC: Certified Processors Database A listing of certified processors.

Date of Government Version: 03/13/2017 Date Data Arrived at EDR: 03/14/2017 Date Made Active in Reports: 05/03/2017 Number of Days to Update: 50

Source: Department of Conservation Telephone: 916-323-3836 Last EDR Contact: 06/14/2017 Next Scheduled EDR Contact: 09/25/2017 Data Release Frequency: Quarterly

NOTIFY 65: Proposition 65 Records

Listings of all Proposition 65 incidents reported to counties by the State Water Resources Control Board and the Regional Water Quality Control Board. This database is no longer updated by the reporting agency.

Date of Government Version: 12/16/2016 Date Data Arrived at EDR: 12/22/2016 Date Made Active in Reports: 03/02/2017 Number of Days to Update: 70

Source: State Water Resources Control Board Telephone: 916-445-3846 Last EDR Contact: 04/03/2017 Next Scheduled EDR Contact: 07/03/2017 Data Release Frequency: No Update Planned

UIC: UIC Listing

A listing of wells identified as underground injection wells, in the California Oil and Gas Wells database.

Date of Government Version: 01/20/2017	Source: Deaprtment of Conservation
Date Data Arrived at EDR: 03/14/2017	Telephone: 916-445-2408
Date Made Active in Reports: 05/03/2017	Last EDR Contact: 06/14/2017
Number of Days to Update: 50	Next Scheduled EDR Contact: 09/25/2017
	Data Release Frequency: Varies

WASTEWATER PITS: Oil Wastewater Pits Listing

Water officials discovered that oil producers have been dumping chemical-laden wastewater into hundreds of unlined pits that are operating without proper permits. Inspections completed by the Central Valley Regional Water Quality Control Board revealed the existence of previously unidentified waste sites. The water board?s review found that more than one-third of the region?s active disposal pits are operating without permission.

Date of Government Version: 04/15/2015 Date Data Arrived at EDR: 04/17/2015 Date Made Active in Reports: 06/23/2015 Number of Days to Update: 67

Source: RWQCB, Central Valley Region Telephone: 559-445-5577 Last EDR Contact: 04/14/2017 Next Scheduled EDR Contact: 07/24/2017 Data Release Frequency: Varies

WDS: Waste Discharge System

Sites which have been issued waste discharge requirements.

Date of Government Version: 06/19/2007	Source: State Water Resources Control Board
Date Data Arrived at EDR: 06/20/2007	Telephone: 916-341-5227
Date Made Active in Reports: 06/29/2007	Last EDR Contact: 05/22/2017
Number of Days to Update: 9	Next Scheduled EDR Contact: 09/04/2017
	Data Release Frequency: Quarterly

WIP: Well Investigation Program Case List

Well Investigation Program case in the San Gabriel and San Fernando Valley area.

Date of Government Version: 07/03/2009	Source: Los Angeles Water Quality Control Board
Date Data Arrived at EDR: 07/21/2009	Telephone: 213-576-6726
Date Made Active in Reports: 08/03/2009	Last EDR Contact: 03/24/2017
Number of Days to Update: 13	Next Scheduled EDR Contact: 07/10/2017
	Data Release Frequency: Varies

EDR HIGH RISK HISTORICAL RECORDS

EDR Exclusive Records

EDR MGP: EDR Proprietary Manufactured Gas Plants

The EDR Proprietary Manufactured Gas Plant Database includes records of coal gas plants (manufactured gas plants) compiled by EDR's researchers. Manufactured gas sites were used in the United States from the 1800's to 1950's to produce a gas that could be distributed and used as fuel. These plants used whale oil, rosin, coal, or a mixture of coal, oil, and water that also produced a significant amount of waste. Many of the byproducts of the gas production, such as coal tar (oily waste containing volatile and non-volatile chemicals), sludges, oils and other compounds are potentially hazardous to human health and the environment. The byproduct from this process was frequently disposed of directly at the plant site and can remain or spread slowly, serving as a continuous source of soil and groundwater contamination.

Date of Government Version: N/A Date Data Arrived at EDR: N/A Date Made Active in Reports: N/A Number of Days to Update: N/A Source: EDR, Inc. Telephone: N/A Last EDR Contact: N/A Next Scheduled EDR Contact: N/A Data Release Frequency: No Update Planned

EDR Hist Auto: EDR Exclusive Historic Gas Stations

EDR has searched selected national collections of business directories and has collected listings of potential gas station/filling station/service station sites that were available to EDR researchers. EDR's review was limited to those categories of sources that might, in EDR's opinion, include gas station/filling station/service station establishments. The categories reviewed included, but were not limited to gas, gas station, gasoline station, filling station, auto, automobile repair, auto service station, service station, etc. This database falls within a category of information EDR classifies as "High Risk Historical Records", or HRHR. EDR's HRHR effort presents unique and sometimes proprietary data about past sites and operations that typically create environmental concerns, but may not show up in current government records searches.

Date of Government Version: N/A Date Data Arrived at EDR: N/A Date Made Active in Reports: N/A Number of Days to Update: N/A Source: EDR, Inc. Telephone: N/A Last EDR Contact: N/A Next Scheduled EDR Contact: N/A Data Release Frequency: Varies

EDR Hist Cleaner: EDR Exclusive Historic Dry Cleaners

EDR has searched selected national collections of business directories and has collected listings of potential dry cleaner sites that were available to EDR researchers. EDR's review was limited to those categories of sources that might, in EDR's opinion, include dry cleaning establishments. The categories reviewed included, but were not limited to dry cleaners, cleaners, laundry, laundromat, cleaning/laundry, wash & dry etc. This database falls within a category of information EDR classifies as "High Risk Historical Records", or HRHR. EDR's HRHR effort presents unique and sometimes proprietary data about past sites and operations that typically create environmental concerns, but may not show up in current government records searches.

Date of Government Version: N/A Date Data Arrived at EDR: N/A Date Made Active in Reports: N/A Number of Days to Update: N/A Source: EDR, Inc. Telephone: N/A Last EDR Contact: N/A Next Scheduled EDR Contact: N/A Data Release Frequency: Varies

EDR RECOVERED GOVERNMENT ARCHIVES

Exclusive Recovered Govt. Archives

RGA LF: Recovered Government Archive Solid Waste Facilities List

The EDR Recovered Government Archive Landfill database provides a list of landfills derived from historical databases and includes many records that no longer appear in current government lists. Compiled from Records formerly available from the Department of Resources Recycling and Recovery in California.

Date of Government Version: N/A Date Data Arrived at EDR: 07/01/2013 Date Made Active in Reports: 01/13/2014 Number of Days to Update: 196 Source: Department of Resources Recycling and Recovery Telephone: N/A Last EDR Contact: 06/01/2012 Next Scheduled EDR Contact: N/A Data Release Frequency: Varies

RGA LUST: Recovered Government Archive Leaking Underground Storage Tank

The EDR Recovered Government Archive Leaking Underground Storage Tank database provides a list of LUST incidents derived from historical databases and includes many records that no longer appear in current government lists. Compiled from Records formerly available from the State Water Resources Control Board in California.

Date of Government Version: N/A Date Data Arrived at EDR: 07/01/2013 Date Made Active in Reports: 12/30/2013 Number of Days to Update: 182 Source: State Water Resources Control Board Telephone: N/A Last EDR Contact: 06/01/2012 Next Scheduled EDR Contact: N/A Data Release Frequency: Varies

COUNTY RECORDS

ALAMEDA COUNTY:

Contaminated Sites

A listing of contaminated sites overseen by the Toxic Release Program (oil and groundwater contamination from chemical releases and spills) and the Leaking Underground Storage Tank Program (soil and ground water contamination from leaking petroleum USTs).

Date of Government Version: 04/10/2017 Date Data Arrived at EDR: 04/11/2017 Date Made Active in Reports: 05/12/2017 Number of Days to Update: 31 Source: Alameda County Environmental Health Services Telephone: 510-567-6700 Last EDR Contact: 04/10/2017 Next Scheduled EDR Contact: 07/24/2017 Data Release Frequency: Semi-Annually

Underground Tanks

Underground storage tank sites located in Alameda county.

Date of Government Version: 04/10/2017	Source: Alameda County Environmental Health Services
Date Data Arrived at EDR: 04/11/2017	Telephone: 510-567-6700
Date Made Active in Reports: 05/02/2017	Last EDR Contact: 04/10/2017
Number of Days to Update: 21	Next Scheduled EDR Contact: 04/24/2047
	Data Release Frequency: Semi-Annually

AMADOR COUNTY:

CUPA Facility List Cupa Facility List

> Date of Government Version: 03/06/2017 Date Data Arrived at EDR: 03/08/2017 Date Made Active in Reports: 04/14/2017 Number of Days to Update: 37

Source: Amador County Environmental Health Telephone: 209-223-6439 Last EDR Contact: 06/02/2017 Next Scheduled EDR Contact: 09/18/2017 Data Release Frequency: Varies

BUTTE COUNTY:

CUPA Facility Listing Cupa facility list.

Date of Government Version: 01/31/2017 Date Data Arrived at EDR: 02/07/2017 Date Made Active in Reports: 05/12/2017 Number of Days to Update: 94 Source: Public Health Department Telephone: 530-538-7149 Last EDR Contact: 04/10/2017 Next Scheduled EDR Contact: 07/24/2017 Data Release Frequency: No Update Planned

CALVERAS COUNTY:

CUPA Facility Listing Cupa Facility Listing

> Date of Government Version: 01/09/2017 Date Data Arrived at EDR: 01/11/2017 Date Made Active in Reports: 03/02/2017 Number of Days to Update: 50

Source: Calveras County Environmental Health Telephone: 209-754-6399 Last EDR Contact: 03/27/2017 Next Scheduled EDR Contact: 07/10/2017 Data Release Frequency: Quarterly

COLUSA COUNTY:

CUPA Facility List Cupa facility list.

Date of Government Version: 02/23/2017 Date Data Arrived at EDR: 02/24/2017 Date Made Active in Reports: 05/12/2017 Number of Days to Update: 77

Source: Health & Human Services Telephone: 530-458-0396 Last EDR Contact: 06/02/2017 Next Scheduled EDR Contact: 08/21/2017 Data Release Frequency: Varies

CONTRA COSTA COUNTY:

Site List

List includes sites from the underground tank, hazardous waste generator and business plan/2185 programs.

Date of Government Version: 11/17/2016 Date Data Arrived at EDR: 11/22/2016 Date Made Active in Reports: 01/26/2017 Number of Days to Update: 65 Source: Contra Costa Health Services Department Telephone: 925-646-2286 Last EDR Contact: 05/01/2017 Next Scheduled EDR Contact: 08/14/2017 Data Release Frequency: Semi-Annually

DEL NORTE COUNTY:

CUPA Facility List

Cupa Facility list

Date of Government Version: 01/31/2017 Date Data Arrived at EDR: 02/03/2017 Date Made Active in Reports: 04/14/2017 Number of Days to Update: 70 Source: Del Norte County Environmental Health Division Telephone: 707-465-0426 Last EDR Contact: 05/01/2017 Next Scheduled EDR Contact: 08/14/2017 Data Release Frequency: Varies

EL DORADO COUNTY:

CUPA Facility List CUPA facility list.

Date of Government Version: 02/24/2017 Date Data Arrived at EDR: 02/28/2017 Date Made Active in Reports: 05/12/2017 Number of Days to Update: 73 Source: El Dorado County Environmental Management Department Telephone: 530-621-6623 Last EDR Contact: 05/01/2017 Next Scheduled EDR Contact: 08/14/2017 Data Release Frequency: Varies

FRESNO COUNTY:

CUPA Resources List

Certified Unified Program Agency. CUPA's are responsible for implementing a unified hazardous materials and hazardous waste management regulatory program. The agency provides oversight of businesses that deal with hazardous materials, operate underground storage tanks or aboveground storage tanks.

Date of Government Version: 04/06/2017 Date Data Arrived at EDR: 04/07/2017 Date Made Active in Reports: 05/17/2017 Number of Days to Update: 40 Source: Dept. of Community Health Telephone: 559-445-3271 Last EDR Contact: 03/31/2017 Next Scheduled EDR Contact: 07/17/2017 Data Release Frequency: Semi-Annually

GLENN COUNTY:

CUPA Facility List Cupa facility list

> Date of Government Version: 12/02/2016 Date Data Arrived at EDR: 02/03/2017 Date Made Active in Reports: 05/25/2017 Number of Days to Update: 111

Source: Glenn County Air Pollution Control District Telephone: 830-934-6500 Last EDR Contact: 04/24/2017 Next Scheduled EDR Contact: 08/07/2017 Data Release Frequency: Varies

HUMBOLDT COUNTY:

CUPA Facility List CUPA facility list.

> Date of Government Version: 03/20/2017 Date Data Arrived at EDR: 03/21/2017 Date Made Active in Reports: 05/17/2017 Number of Days to Update: 57

Source: Humboldt County Environmental Health Telephone: N/A Last EDR Contact: 05/22/2017 Next Scheduled EDR Contact: 09/04/2017 Data Release Frequency: Varies

IMPERIAL COUNTY:

CUPA Facility List

Cupa facility list.

Date of Government Version: 01/23/2017 Date Data Arrived at EDR: 01/25/2017 Date Made Active in Reports: 03/02/2017 Number of Days to Update: 36 Source: San Diego Border Field Office Telephone: 760-339-2777 Last EDR Contact: 04/24/2017 Next Scheduled EDR Contact: 08/07/2017 Data Release Frequency: Varies

INYO COUNTY:

CUPA Facility List

Cupa facility list.

Date of Government Version: 03/09/2017 Date Data Arrived at EDR: 03/09/2017 Date Made Active in Reports: 05/25/2017 Number of Days to Update: 77 Source: Inyo County Environmental Health Services Telephone: 760-878-0238 Last EDR Contact: 06/02/2017 Next Scheduled EDR Contact: 09/04/2017 Data Release Frequency: Varies

KERN COUNTY:

Underground Storage Tank Sites & Tank Listing Kern County Sites and Tanks Listing.

> Date of Government Version: 02/07/2017 Date Data Arrived at EDR: 02/10/2017 Date Made Active in Reports: 05/02/2017 Number of Days to Update: 81

Source: Kern County Environment Health Services Department Telephone: 661-862-8700 Last EDR Contact: 05/05/2017 Next Scheduled EDR Contact: 08/21/2017 Data Release Frequency: Quarterly

KINGS COUNTY:

CUPA Facility List

A listing of sites included in the county's Certified Unified Program Agency database. California's Secretary for Environmental Protection established the unified hazardous materials and hazardous waste regulatory program as required by chapter 6.11 of the California Health and Safety Code. The Unified Program consolidates the administration, permits, inspections, and enforcement activities.

Date of Government Version: 03/06/2017 Date Data Arrived at EDR: 03/07/2017 Date Made Active in Reports: 05/17/2017 Number of Days to Update: 71 Source: Kings County Department of Public Health Telephone: 559-584-1411 Last EDR Contact: 05/22/2017 Next Scheduled EDR Contact: 09/04/2017 Data Release Frequency: Varies

LAKE COUNTY:

CUPA Facility List Cupa facility list

Date of Government Version: 01/18/2017 Date Data Arrived at EDR: 01/20/2017 Date Made Active in Reports: 03/02/2017 Number of Days to Update: 41

Source: Lake County Environmental Health Telephone: 707-263-1164 Last EDR Contact: 04/17/2017 Next Scheduled EDR Contact: 07/31/2017 Data Release Frequency: Varies

LASSEN COUNTY:

CUPA Facility List

Cupa facility list

Date of Government Version: 11/30/2016 Date Data Arrived at EDR: 02/03/2017 Date Made Active in Reports: 05/25/2017 Number of Days to Update: 111 Source: Lassen County Environmental Health Telephone: 530-251-8528 Last EDR Contact: 11/30/2017 Next Scheduled EDR Contact: 08/07/2017 Data Release Frequency: Varies

LOS ANGELES COUNTY:

San Gabriel Valley Areas of Concern San Gabriel Valley areas where VOC contamination is at or above the MCL as designated by region 9 EPA office. Source: EPA Region 9 Date of Government Version: 03/30/2009 Date Data Arrived at EDR: 03/31/2009 Telephone: 415-972-3178 Date Made Active in Reports: 10/23/2009 Last EDR Contact: 03/20/2017 Next Scheduled EDR Contact: 07/03/2017 Number of Days to Update: 206 Data Release Frequency: No Update Planned HMS: Street Number List Industrial Waste and Underground Storage Tank Sites. Date of Government Version: 11/14/2016 Source: Department of Public Works Date Data Arrived at EDR: 11/18/2016 Telephone: 626-458-3517 Last EDR Contact: 04/10/2017 Date Made Active in Reports: 01/23/2017 Number of Days to Update: 66 Next Scheduled EDR Contact: 07/24/2017 Data Release Frequency: Semi-Annually List of Solid Waste Facilities Solid Waste Facilities in Los Angeles County. Date of Government Version: 04/17/2017 Source: La County Department of Public Works Date Data Arrived at EDR: 04/18/2017 Telephone: 818-458-5185 Date Made Active in Reports: 05/02/2017 Last EDR Contact: 04/18/2017 Number of Days to Update: 14 Next Scheduled EDR Contact: 07/31/2017 Data Release Frequency: Varies City of Los Angeles Landfills Landfills owned and maintained by the City of Los Angeles. Date of Government Version: 01/01/2016 Source: Engineering & Construction Division Date Data Arrived at EDR: 01/26/2016 Telephone: 213-473-7869 Date Made Active in Reports: 03/22/2016 Last EDR Contact: 04/17/2017 Number of Days to Update: 56 Next Scheduled EDR Contact: 07/31/2017 Data Release Frequency: Varies Site Mitigation List Industrial sites that have had some sort of spill or complaint. Date of Government Version: 03/29/2016 Source: Community Health Services Date Data Arrived at EDR: 04/06/2016 Telephone: 323-890-7806 Last EDR Contact: 04/17/2017 Date Made Active in Reports: 06/13/2016 Next Scheduled EDR Contact: 07/31/2017 Number of Days to Update: 68 Data Release Frequency: Annually City of El Segundo Underground Storage Tank Underground storage tank sites located in El Segundo city. Date of Government Version: 01/17/2017 Source: City of El Segundo Fire Department Telephone: 310-524-2236 Date Data Arrived at EDR: 01/18/2017 Date Made Active in Reports: 05/10/2017 Last EDR Contact: 04/17/2017 Next Scheduled EDR Contact: 07/31/2017 Number of Days to Update: 112 Data Release Frequency: Semi-Annually City of Long Beach Underground Storage Tank

Underground storage tank sites located in the city of Long Beach.

Date of Government Version: 03/09/2017	Source: City of Long Beach Fire Department
Date Data Arrived at EDR: 03/10/2017	Telephone: 562-570-2563
Date Made Active in Reports: 05/03/2017	Last EDR Contact: 04/24/2017
Number of Days to Update: 54	Next Scheduled EDR Contact: 08/07/2017
	Data Release Frequency: Annually

City of Torrance Underground Storage Tank

Underground storage tank sites located in the city of Torrance.

Date of Government Version: 01/10/2017 Date Data Arrived at EDR: 01/13/2017 Date Made Active in Reports: 05/03/2017 Number of Days to Update: 110 Source: City of Torrance Fire Department Telephone: 310-618-2973 Last EDR Contact: 04/10/2017 Next Scheduled EDR Contact: 07/24/2017 Data Release Frequency: Semi-Annually

MADERA COUNTY:

CUPA Facility List

A listing of sites included in the county's Certified Unified Program Agency database. California's Secretary for Environmental Protection established the unified hazardous materials and hazardous waste regulatory program as required by chapter 6.11 of the California Health and Safety Code. The Unified Program consolidates the administration, permits, inspections, and enforcement activities.

Date of Government Version: 03/03/2017 Date Data Arrived at EDR: 03/07/2017 Date Made Active in Reports: 05/17/2017 Number of Days to Update: 71 Source: Madera County Environmental Health Telephone: 559-675-7823 Last EDR Contact: 05/22/2017 Next Scheduled EDR Contact: 09/04/2017 Data Release Frequency: Varies

MARIN COUNTY:

Underground Storage Tank Sites Currently permitted USTs in Marin County.

> Date of Government Version: 03/31/2017 Date Data Arrived at EDR: 04/06/2017 Date Made Active in Reports: 05/03/2017 Number of Days to Update: 27

Source: Public Works Department Waste Management Telephone: 415-473-6647 Last EDR Contact: 03/31/2017 Next Scheduled EDR Contact: 07/17/2017 Data Release Frequency: Semi-Annually

MERCED COUNTY:

CUPA Facility List CUPA facility list.

Date of Government Version: 02/22/2017 Date Data Arrived at EDR: 02/23/2017 Date Made Active in Reports: 05/17/2017 Number of Days to Update: 83 Source: Merced County Environmental Health Telephone: 209-381-1094 Last EDR Contact: 06/02/2017 Next Scheduled EDR Contact: 09/04/2017 Data Release Frequency: Varies

MONO COUNTY:

CUPA Facility List CUPA Facility List

Date of Government Version: 02/21/2017 Date Data Arrived at EDR: 03/02/2017 Date Made Active in Reports: 05/17/2017 Number of Days to Update: 76 Source: Mono County Health Department Telephone: 760-932-5580 Last EDR Contact: 05/24/2017 Next Scheduled EDR Contact: 09/11/2017 Data Release Frequency: Varies

MONTEREY COUNTY:

CUPA Facility Listing

CUPA Program listing from the Environmental Health Division.

Date of Government Version: 06/24/2016	:
Date Data Arrived at EDR: 06/27/2016	-
Date Made Active in Reports: 08/09/2016	I
Number of Days to Update: 43	I

Source: Monterey County Health Department Telephone: 831-796-1297 Last EDR Contact: 05/22/2017 Next Scheduled EDR Contact: 09/04/2017 Data Release Frequency: Varies

NAPA COUNTY:

Sites With Reported Contamination

A listing of leaking underground storage tank sites located in Napa county.

Date of Government Version: 01/09/2017 Date Data Arrived at EDR: 01/11/2017 Date Made Active in Reports: 03/02/2017 Number of Days to Update: 50 Source: Napa County Department of Environmental Management Telephone: 707-253-4269 Last EDR Contact: 05/24/2017 Next Scheduled EDR Contact: 09/11/2017 Data Release Frequency: No Update Planned

Closed and Operating Underground Storage Tank Sites Underground storage tank sites located in Napa county.

Date of Government Version: 03/15/2017Source: Napa County Department of Environmental ManagementDate Data Arrived at EDR: 03/16/2017Telephone: 707-253-4269Date Made Active in Reports: 05/09/2017Last EDR Contact: 05/24/2017Number of Days to Update: 54Next Scheduled EDR Contact: 09/11/2017Data Release Frequency: No Update Planned

NEVADA COUNTY:

CUPA Facility List

CUPA facility list.

Date of Government Version: 02/09/2017 Date Data Arrived at EDR: 02/10/2017 Date Made Active in Reports: 05/17/2017 Number of Days to Update: 96 Source: Community Development Agency Telephone: 530-265-1467 Last EDR Contact: 05/01/2017 Next Scheduled EDR Contact: 08/14/2017 Data Release Frequency: Varies

ORANGE COUNTY:

List of Industrial Site Cleanups Petroleum and non-petroleum spills.

> Date of Government Version: 02/06/2017 Date Data Arrived at EDR: 02/10/2017 Date Made Active in Reports: 04/21/2017 Number of Days to Update: 70

Source: Health Care Agency Telephone: 714-834-3446 Last EDR Contact: 05/08/2017 Next Scheduled EDR Contact: 08/21/2017 Data Release Frequency: Annually

List of Underground Storage Tank Cleanups

Orange County Underground Storage Tank Cleanups (LUST).

Date of Government Version: 11/04/2016 Date Data Arrived at EDR: 11/11/2016 Date Made Active in Reports: 01/23/2017 Number of Days to Update: 73 Source: Health Care Agency Telephone: 714-834-3446 Last EDR Contact: 05/08/2017 Next Scheduled EDR Contact: 08/21/2017 Data Release Frequency: Quarterly

List of Underground Storage Tank Facilities

Orange County Underground Storage Tank Facilities (UST).

Date of Government Version: 02/06/2017 Date Data Arrived at EDR: 02/07/2017 Date Made Active in Reports: 05/03/2017 Number of Days to Update: 85 Source: Health Care Agency Telephone: 714-834-3446 Last EDR Contact: 05/09/2017 Next Scheduled EDR Contact: 08/21/2017 Data Release Frequency: Quarterly

PLACER COUNTY:

Master List of Facilities

List includes aboveground tanks, underground tanks and cleanup sites.

Date of Government Version: 09/02/2016 Date Data Arrived at EDR: 09/06/2016 Date Made Active in Reports: 10/14/2016 Number of Days to Update: 38 Source: Placer County Health and Human Services Telephone: 530-745-2363 Last EDR Contact: 06/02/2017 Next Scheduled EDR Contact: 09/18/2017 Data Release Frequency: Semi-Annually

PLUMAS COUNTY:

CUPA Facility List

Plumas County CUPA Program facilities.

Date of Government Version: 01/31/2017 Date Data Arrived at EDR: 02/03/2017 Date Made Active in Reports: 05/25/2017 Number of Days to Update: 111 Source: Plumas County Environmental Health Telephone: 530-283-6355 Last EDR Contact: 06/02/2017 Next Scheduled EDR Contact: 08/07/2017 Data Release Frequency: Varies

RIVERSIDE COUNTY:

Listing of Underground Tank Cleanup Sites

Riverside County Underground Storage Tank Cleanup Sites (LUST).

Date of Government Version: 04/18/2017 Date Data Arrived at EDR: 04/20/2017 Date Made Active in Reports: 04/21/2017 Number of Days to Update: 1 Source: Department of Environmental Health Telephone: 951-358-5055 Last EDR Contact: 03/20/2017 Next Scheduled EDR Contact: 07/03/2017 Data Release Frequency: Quarterly

Underground Storage Tank Tank List

Underground storage tank sites located in Riverside county.

Date of Government Version: 01/19/2017 Date Data Arrived at EDR: 01/25/2017 Date Made Active in Reports: 05/03/2017 Number of Days to Update: 98 Source: Department of Environmental Health Telephone: 951-358-5055 Last EDR Contact: 03/20/2017 Next Scheduled EDR Contact: 07/03/2017 Data Release Frequency: Quarterly

SACRAMENTO COUNTY:

Toxic Site Clean-Up List

List of sites where unauthorized releases of potentially hazardous materials have occurred.

Source: Sacramento County Environmental Management
Telephone: 916-875-8406
Last EDR Contact: 04/04/2017
Next Scheduled EDR Contact: 07/17/2017
Data Release Frequency: Quarterly
n site - hazardous material storage sites, underground storage

Any business that has hazardous materials on site - hazardous material storage sites, underground storage tanks, waste generators.

Date of Government Version: 11/08/2016 Date Data Arrived at EDR: 01/05/2017 Date Made Active in Reports: 03/02/2017 Number of Days to Update: 56 Source: Sacramento County Environmental Management Telephone: 916-875-8406 Last EDR Contact: 04/04/2017 Next Scheduled EDR Contact: 07/17/2017 Data Release Frequency: Quarterly

SAN BENITO COUNTY:

CUPA Facility List

Cupa facility list

Date of Government Version: 11/30/2016 Date Data Arrived at EDR: 02/09/2017 Date Made Active in Reports: 05/25/2017 Number of Days to Update: 105 Source: San Benito County Environmental Health Telephone: N/A Last EDR Contact: 05/05/2017 Next Scheduled EDR Contact: 08/21/2017 Data Release Frequency: Varies

SAN BERNARDINO COUNTY:

Hazardous Material Permits

This listing includes underground storage tanks, medical waste handlers/generators, hazardous materials handlers, hazardous waste generators, and waste oil generators/handlers.

Date of Government Version: 12/09/2016Source: San Bernardino County Fire Department Hazardous Materials DivisionDate Data Arrived at EDR: 12/13/2016Telephone: 909-387-3041Date Made Active in Reports: 03/03/2017Last EDR Contact: 05/08/2017Number of Days to Update: 80Next Scheduled EDR Contact: 08/21/2017Data Release Frequency: Quarterly

SAN DIEGO COUNTY:

Hazardous Materials Management Division Database

The database includes: HE58 - This report contains the business name, site address, business phone number, establishment 'H' permit number, type of permit, and the business status. HE17 - In addition to providing the same information provided in the HE58 listing, HE17 provides inspection dates, violations received by the establishment, hazardous waste generated, the quantity, method of storage, treatment/disposal of waste and the hauler, and information on underground storage tanks. Unauthorized Release List - Includes a summary of environmental contamination cases in San Diego County (underground tank cases, non-tank cases, groundwater contamination, and soil contamination are included.)

Date of Government Version: 10/05/2016 Date Data Arrived at EDR: 12/06/2016 Date Made Active in Reports: 03/02/2017 Number of Days to Update: 86 Source: Hazardous Materials Management Division Telephone: 619-338-2268 Last EDR Contact: 06/07/2017 Next Scheduled EDR Contact: 09/18/2017 Data Release Frequency: Quarterly

Solid Waste Facilities

San Diego County Solid Waste Facilities.

Date of Government Version: 10/31/2015 Date Data Arrived at EDR: 11/07/2015 Date Made Active in Reports: 01/04/2016 Number of Days to Update: 58

Source: Department of Health Services Telephone: 619-338-2209 Last EDR Contact: 04/24/2017 Next Scheduled EDR Contact: 08/07/2017 Data Release Frequency: Varies

Environmental Case Listing

The listing contains all underground tank release cases and projects pertaining to properties contaminated with hazardous substances that are actively under review by the Site Assessment and Mitigation Program.

Date of Government Version: 03/23/2010 Date Data Arrived at EDR: 06/15/2010 Date Made Active in Reports: 07/09/2010 Number of Days to Update: 24 Source: San Diego County Department of Environmental Health Telephone: 619-338-2371 Last EDR Contact: 06/05/2017 Next Scheduled EDR Contact: 09/18/2017 Data Release Frequency: No Update Planned

SAN FRANCISCO COUNTY:

Local Oversite Facilities

A listing of leaking underground storage tank sites located in San Francisco county.

Date of Government Version: 09/19/2008	Source: Department Of Public Health San Francisco County
Date Data Arrived at EDR: 09/19/2008	Telephone: 415-252-3920
Date Made Active in Reports: 09/29/2008	Last EDR Contact: 05/05/2017
Number of Days to Update: 10	Next Scheduled EDR Contact: 08/21/2017
	Data Release Frequency: Quarterly

Underground Storage Tank Information

Underground storage tank sites located in San Francisco county.

Date of Government Version: 02/28/2017	Source: Department of Public Health
Date Data Arrived at EDR: 03/02/2017	Telephone: 415-252-3920
Date Made Active in Reports: 05/03/2017	Last EDR Contact: 05/05/2017
Number of Days to Update: 62	Next Scheduled EDR Contact: 08/21/2017
	Data Release Frequency: Quarterly

SAN JOAQUIN COUNTY:

San Joaquin Co. UST

A listing of underground storage tank locations in San Joaquin county.

Date of Government Version: 03/21/2017 Date Data Arrived at EDR: 03/23/2017 Date Made Active in Reports: 05/09/2017 Number of Days to Update: 47 Source: Environmental Health Department Telephone: N/A Last EDR Contact: 03/20/2017 Next Scheduled EDR Contact: 07/03/2017 Data Release Frequency: Semi-Annually

SAN LUIS OBISPO COUNTY:

CUPA Facility List

Cupa Facility List.

Date of Government Version: 02/21/2017 Date Data Arrived at EDR: 02/21/2017 Date Made Active in Reports: 05/23/2017 Number of Days to Update: 91 Source: San Luis Obispo County Public Health Department Telephone: 805-781-5596 Last EDR Contact: 06/02/2017 Next Scheduled EDR Contact: 09/04/2017 Data Release Frequency: Varies

SAN MATEO COUNTY:

Business Inventory

List includes Hazardous Materials Business Plan, hazardous waste generators, and underground storage tanks.

Date of Government Version: 03/15/2017 Date Data Arrived at EDR: 04/07/2017 Date Made Active in Reports: 05/10/2017 Number of Days to Update: 33 Source: San Mateo County Environmental Health Services Division Telephone: 650-363-1921 Last EDR Contact: 06/09/2017 Next Scheduled EDR Contact: 09/25/2017 Data Release Frequency: Annually

Fuel Leak List

A listing of leaking underground storage tank sites located in San Mateo county.

Date of Government Version: 03/15/2017Source: San Mateo County Environmental Health Services DivisionDate Data Arrived at EDR: 04/07/2017Telephone: 650-363-1921Date Made Active in Reports: 04/21/2017Last EDR Contact: 06/09/2017Number of Days to Update: 14Next Scheduled EDR Contact: 09/25/2017Data Release Frequency: Semi-Annually

SANTA BARBARA COUNTY:

CUPA Facility Listing

CUPA Program Listing from the Environmental Health Services division.

Date of Government Version: 09/08/2011	Source: Santa Barbara County Public Health Department
Date Data Arrived at EDR: 09/09/2011	Telephone: 805-686-8167
Date Made Active in Reports: 10/07/2011	Last EDR Contact: 05/22/2017
Number of Days to Update: 28	Next Scheduled EDR Contact: 09/04/2017
	Data Release Frequency: Varies

SANTA CLARA COUNTY:

Cupa Facility List

Cupa facility list

Date of Government Version: 02/22/2017 Date Data Arrived at EDR: 02/23/2017 Date Made Active in Reports: 05/23/2017 Number of Days to Update: 89

Source: Department of Environmental Health Telephone: 408-918-1973 Last EDR Contact: 05/22/2017 Next Scheduled EDR Contact: 09/04/2017 Data Release Frequency: Varies

HIST LUST - Fuel Leak Site Activity Report

A listing of open and closed leaking underground storage tanks. This listing is no longer updated by the county. Leaking underground storage tanks are now handled by the Department of Environmental Health.

Date of Government Version: 03/29/2005 Date Data Arrived at EDR: 03/30/2005 Date Made Active in Reports: 04/21/2005 Number of Days to Update: 22 Source: Santa Clara Valley Water District Telephone: 408-265-2600 Last EDR Contact: 03/23/2009 Next Scheduled EDR Contact: 06/22/2009 Data Release Frequency: No Update Planned

LOP Listing

A listing of leaking underground storage tanks located in Santa Clara county.

Date of Government Version: 03/03/2014 Date Data Arrived at EDR: 03/05/2014 Date Made Active in Reports: 03/18/2014 Number of Days to Update: 13 Source: Department of Environmental Health Telephone: 408-918-3417 Last EDR Contact: 05/24/2017 Next Scheduled EDR Contact: 09/11/2017 Data Release Frequency: Annually

Hazardous Material Facilities

Hazardous material facilities, including underground storage tank sites.

Date of Government Version: 11/07/2016 Date Data Arrived at EDR: 11/10/2016 Date Made Active in Reports: 01/24/2017 Number of Days to Update: 75 Source: City of San Jose Fire Department Telephone: 408-535-7694 Last EDR Contact: 05/05/2017 Next Scheduled EDR Contact: 08/21/2017 Data Release Frequency: Annually

SANTA CRUZ COUNTY:

CUPA Facility List

CUPA facility listing.

Date of Government Version: 01/21/2017 Date Data Arrived at EDR: 02/22/2017 Date Made Active in Reports: 05/23/2017 Number of Days to Update: 90 Source: Santa Cruz County Environmental Health Telephone: 831-464-2761 Last EDR Contact: 05/22/2017 Next Scheduled EDR Contact: 09/04/2017 Data Release Frequency: Varies

SHASTA COUNTY:

CUPA Facility List

Cupa Facility List.

Date of Government Version: 03/14/2017 Date Data Arrived at EDR: 03/17/2017 Date Made Active in Reports: 05/23/2017 Number of Days to Update: 67 Source: Shasta County Department of Resource Management Telephone: 530-225-5789 Last EDR Contact: 05/22/2017 Next Scheduled EDR Contact: 09/04/2017 Data Release Frequency: Varies

SOLANO COUNTY:

Leaking Underground Storage Tanks

A listing of leaking underground storage tank sites located in Solano county.

Date of Government Version: 11/29/2016 Date Data Arrived at EDR: 12/21/2016 Date Made Active in Reports: 12/22/2016 Number of Days to Update: 1 Source: Solano County Department of Environmental Management Telephone: 707-784-6770 Last EDR Contact: 06/09/2017 Next Scheduled EDR Contact: 09/25/2017 Data Release Frequency: Quarterly

Underground Storage Tanks

Underground storage tank sites located in Solano county.

Date of Government Version: 03/15/2017 Date Data Arrived at EDR: 03/17/2017 Date Made Active in Reports: 05/03/2017 Number of Days to Update: 47 Source: Solano County Department of Environmental Management Telephone: 707-784-6770 Last EDR Contact: 06/09/2017 Next Scheduled EDR Contact: 09/25/2017 Data Release Frequency: Quarterly

SONOMA COUNTY:

Cupa Facility List Cupa Facility list

Date of Government Version: 03/01/2017 Date Data Arrived at EDR: 03/30/2017 Date Made Active in Reports: 05/23/2017 Number of Days to Update: 54	Source: County of Sonoma Fire & Emergency Services Department Telephone: 707-565-1174 Last EDR Contact: 03/27/2017 Next Scheduled EDR Contact: 07/10/2017 Data Release Frequency: Varies
Leaking Underground Storage Tank Sites A listing of leaking underground storage tank s	ites located in Sonoma county.
Date of Government Version: 01/04/2017 Date Data Arrived at EDR: 01/06/2017 Date Made Active in Reports: 03/02/2017 Number of Days to Update: 55	Source: Department of Health Services Telephone: 707-565-6565 Last EDR Contact: 03/27/2017 Next Scheduled EDR Contact: 07/10/2017 Data Release Frequency: Quarterly
STANISLAUS COUNTY:	
CUPA Facility List Cupa facility list	
Date of Government Version: 01/20/2017 Date Data Arrived at EDR: 01/24/2017 Date Made Active in Reports: 05/18/2017 Number of Days to Update: 114	Source: Stanislaus County Department of Ennvironmental Protection Telephone: 209-525-6751 Last EDR Contact: 11/30/2017 Next Scheduled EDR Contact: 07/31/2017 Data Release Frequency: Varies
SUTTER COUNTY:	
Underground Storage Tanks Underground storage tank sites located in Sutt	er county.
Date of Government Version: 12/02/2016 Date Data Arrived at EDR: 12/06/2016 Date Made Active in Reports: 01/10/2017 Number of Days to Update: 35	Source: Sutter County Department of Agriculture Telephone: 530-822-7500 Last EDR Contact: 06/02/2017 Next Scheduled EDR Contact: 09/18/2017 Data Release Frequency: Semi-Annually
TEHAMA COUNTY:	
CUPA Facility List Cupa facilities	
Date of Government Version: 01/05/2017 Date Data Arrived at EDR: 02/10/2017 Date Made Active in Reports: 05/25/2017 Number of Days to Update: 104	Source: Tehama County Department of Environmental Health Telephone: 530-527-8020 Last EDR Contact: 05/05/2017 Next Scheduled EDR Contact: 08/21/2017 Data Release Frequency: Varies
TRINITY COUNTY:	
CUPA Facility List Cupa facility list	
Date of Government Version: 01/23/2017 Date Data Arrived at EDR: 01/25/2017 Date Made Active in Reports: 05/18/2017 Number of Days to Update: 113	Source: Department of Toxic Substances Control Telephone: 760-352-0381 Last EDR Contact: 04/24/2017 Next Scheduled EDR Contact: 08/07/2017 Data Release Frequency: Varies
TULARE COUNTY:	

CUPA Facility List

Cupa program facilities

Date of Government Version: 01/05/2017 Date Data Arrived at EDR: 02/10/2017 Date Made Active in Reports: 05/25/2017 Number of Days to Update: 104 Source: Tulare County Environmental Health Services Division Telephone: 559-624-7400 Last EDR Contact: 06/02/2017 Next Scheduled EDR Contact: 08/21/2017 Data Release Frequency: Varies

TUOLUMNE COUNTY:

CUPA Facility List Cupa facility list

Date of Government Version: 01/25/2017 Date Data Arrived at EDR: 01/27/2017 Date Made Active in Reports: 03/02/2017 Number of Days to Update: 34

Source: Divison of Environmental Health Telephone: 209-533-5633 Last EDR Contact: 04/24/2017 Next Scheduled EDR Contact: 08/07/2017 Data Release Frequency: Varies

VENTURA COUNTY:

Business Plan, Hazardous Waste Producers, and Operating Underground Tanks The BWT list indicates by site address whether the Environmental Health Division has Business Plan (B), Waste Producer (W), and/or Underground Tank (T) information.

Date of Government Version: 12/27/2016	Source: Ventura County Environmental Health Division
Date Data Arrived at EDR: 01/27/2017	Telephone: 805-654-2813
Date Made Active in Reports: 05/10/2017	Last EDR Contact: 04/24/2017
Number of Days to Update: 103	Next Scheduled EDR Contact: 08/07/2017
	Data Release Frequency: Quarterly

Inventory of Illegal Abandoned and Inactive Sites

Ventura County Inventory of Closed, Illegal Abandoned, and Inactive Sites.

Date of Government Version: 12/01/2011	Source: Environmental Health Division
Date Data Arrived at EDR: 12/01/2011	Telephone: 805-654-2813
Date Made Active in Reports: 01/19/2012	Last EDR Contact: 03/31/2017
Number of Days to Update: 49	Next Scheduled EDR Contact: 07/17/2017
	Data Release Frequency: Annually

Listing of Underground Tank Cleanup Sites

Ventura County Underground Storage Tank Cleanup Sites (LUST).

Date of Government Version: 05/29/2008	Source: Environmental Health Division
Date Data Arrived at EDR: 06/24/2008	Telephone: 805-654-2813
Date Made Active in Reports: 07/31/2008	Last EDR Contact: 05/15/2017
Number of Days to Update: 37	Next Scheduled EDR Contact: 08/28/2017
	Data Release Frequency: Quarterly

Medical Waste Program List

To protect public health and safety and the environment from potential exposure to disease causing agents, the Environmental Health Division Medical Waste Program regulates the generation, handling, storage, treatment and disposal of medical waste throughout the County.

Date of Government Version: 09/26/2016	Source: Ventura County Resource Management Agency
Date Data Arrived at EDR: 10/27/2016	Telephone: 805-654-2813
Date Made Active in Reports: 01/24/2017	Last EDR Contact: 04/24/2017
Number of Days to Update: 89	Next Scheduled EDR Contact: 08/07/2017
	Data Release Frequency: Quarterly

Underground Tank Closed Sites List

Ventura County Operating Underground Storage Tank Sites (UST)/Underground Tank Closed Sites List.

Date of Government Version: 02/27/2017 Date Data Arrived at EDR: 03/15/2017 Date Made Active in Reports: 05/03/2017 Number of Days to Update: 49 Source: Environmental Health Division Telephone: 805-654-2813 Last EDR Contact: 06/14/2017 Next Scheduled EDR Contact: 09/25/2017 Data Release Frequency: Quarterly

YOLO COUNTY:

Underground Storage Tank Comprehensive Facility Report Underground storage tank sites located in Yolo county.

Date of Government Version: 03/31/2017 Date Data Arrived at EDR: 04/06/2017 Date Made Active in Reports: 05/03/2017 Number of Days to Update: 27

Source: Yolo County Department of Health Telephone: 530-666-8646 Last EDR Contact: 03/31/2017 Next Scheduled EDR Contact: 07/17/2017 Data Release Frequency: Annually

YUBA COUNTY:

CUPA Facility List

CUPA facility listing for Yuba County.

Date of Government Version: 01/30/2017 Date Data Arrived at EDR: 01/31/2017 Date Made Active in Reports: 05/23/2017 Number of Days to Update: 112 Source: Yuba County Environmental Health Department Telephone: 530-749-7523 Last EDR Contact: 05/01/2017 Next Scheduled EDR Contact: 08/14/2017 Data Release Frequency: Varies

OTHER DATABASE(S)

Depending on the geographic area covered by this report, the data provided in these specialty databases may or may not be complete. For example, the existence of wetlands information data in a specific report does not mean that all wetlands in the area covered by the report are included. Moreover, the absence of any reported wetlands information does not necessarily mean that wetlands do not exist in the area covered by the report.

CT MANIFEST: Hazardous Waste Manifest Data

Facility and manifest data. Manifest is a document that lists and tracks hazardous waste from the generator through transporters to a tsd facility.

Date of Government Version: 07/30/2013	Source: Department of Energy & Environmental Protection
Date Data Arrived at EDR: 08/19/2013	Telephone: 860-424-3375
Date Made Active in Reports: 10/03/2013	Last EDR Contact: 05/15/2017
Number of Days to Update: 45	Next Scheduled EDR Contact: 08/28/2017
	Data Release Frequency: No Update Planned
NJ MANIFEST: Manifest Information Hazardous waste manifest information.	

Date of Government Version: 12/31/2015 Date Data Arrived at EDR: 09/29/2016 Date Made Active in Reports: 01/03/2017 Number of Days to Update: 96

Source: Department of Environmental Protection Telephone: N/A Last EDR Contact: 04/11/2017 Next Scheduled EDR Contact: 07/24/2017 Data Release Frequency: Annually

NY MANIFEST: Facility and Manifest Data

Manifest is a document that lists and tracks hazardous waste from the generator through transporters to a TSD facility.

Date of Government Version: 01/30/2017 Date Data Arrived at EDR: 02/01/2017 Date Made Active in Reports: 02/13/2017 Number of Days to Update: 12

PA MANIFEST: Manifest Information Hazardous waste manifest information.

> Date of Government Version: 12/31/2015 Date Data Arrived at EDR: 07/22/2016 Date Made Active in Reports: 11/22/2016 Number of Days to Update: 123

RI MANIFEST: Manifest information Hazardous waste manifest information

> Date of Government Version: 12/31/2013 Date Data Arrived at EDR: 06/19/2015 Date Made Active in Reports: 07/15/2015 Number of Days to Update: 26

WI MANIFEST: Manifest Information

Hazardous waste manifest information. Date of Government Version: 12/31/2015

Date Data Arrived at EDR: 04/14/2016 Date Made Active in Reports: 06/03/2016 Number of Days to Update: 50 Source: Department of Environmental Conservation Telephone: 518-402-8651 Last EDR Contact: 05/03/2017 Next Scheduled EDR Contact: 08/14/2017 Data Release Frequency: Annually

Source: Department of Environmental Protection Telephone: 717-783-8990 Last EDR Contact: 04/18/2017 Next Scheduled EDR Contact: 07/31/2017 Data Release Frequency: Annually

Source: Department of Environmental Management Telephone: 401-222-2797 Last EDR Contact: 05/22/2017 Next Scheduled EDR Contact: 09/04/2017 Data Release Frequency: Annually

Source: Department of Natural Resources Telephone: N/A Last EDR Contact: 06/12/2017 Next Scheduled EDR Contact: 09/25/2017 Data Release Frequency: Annually

Oil/Gas Pipelines

Source: PennWell Corporation

Petroleum Bundle (Crude Oil, Refined Products, Petrochemicals, Gas Liquids (LPG/NGL), and Specialty Gases (Miscellaneous)) N = Natural Gas Bundle (Natural Gas, Gas Liquids (LPG/NGL), and Specialty Gases (Miscellaneous)). This map includes information copyrighted by PennWell Corporation. This information is provided on a best effort basis and PennWell Corporation does not guarantee its accuracy nor warrant its fitness for any particular purpose. Such information has been reprinted with the permission of PennWell.

Electric Power Transmission Line Data

Source: PennWell Corporation

This map includes information copyrighted by PennWell Corporation. This information is provided on a best effort basis and PennWell Corporation does not guarantee its accuracy nor warrant its fitness for any particular purpose. Such information has been reprinted with the permission of PennWell.

Sensitive Receptors: There are individuals deemed sensitive receptors due to their fragile immune systems and special sensitivity to environmental discharges. These sensitive receptors typically include the elderly, the sick, and children. While the location of all sensitive receptors cannot be determined, EDR indicates those buildings and facilities - schools, daycares, hospitals, medical centers, and nursing homes - where individuals who are sensitive receptors are likely to be located.

AHA Hospitals:

Source: American Hospital Association, Inc.

Telephone: 312-280-5991

The database includes a listing of hospitals based on the American Hospital Association's annual survey of hospitals.

Medical Centers: Provider of Services Listing

Source: Centers for Medicare & Medicaid Services

Telephone: 410-786-3000

A listing of hospitals with Medicare provider number, produced by Centers of Medicare & Medicaid Services,

a federal agency within the U.S. Department of Health and Human Services.

Nursing Homes Source: National Institutes of Health Telephone: 301-594-6248 Information on Medicare and Medicaid certified nursing homes in the United States. **Public Schools** Source: National Center for Education Statistics Telephone: 202-502-7300 The National Center for Education Statistics' primary database on elementary and secondary public education in the United States. It is a comprehensive, annual, national statistical database of all public elementary and secondary schools and school districts, which contains data that are comparable across all states. **Private Schools** Source: National Center for Education Statistics Telephone: 202-502-7300 The National Center for Education Statistics' primary database on private school locations in the United States. **Daycare Centers: Licensed Facilities** Source: Department of Social Services Telephone: 916-657-4041

Flood Zone Data: This data was obtained from the Federal Emergency Management Agency (FEMA). It depicts 100-year and 500-year flood zones as defined by FEMA. It includes the National Flood Hazard Layer (NFHL) which incorporates Flood Insurance Rate Map (FIRM) data and Q3 data from FEMA in areas not covered by NFHL.

Source: FEMA Telephone: 877-336-2627 Date of Government Version: 2003, 2015

NWI: National Wetlands Inventory. This data, available in select counties across the country, was obtained by EDR in 2002, 2005 and 2010 from the U.S. Fish and Wildlife Service.

State Wetlands Data: Wetland Inventory Source: Department of Fish & Game Telephone: 916-445-0411

Current USGS 7.5 Minute Topographic Map Source: U.S. Geological Survey

STREET AND ADDRESS INFORMATION

© 2015 TomTom North America, Inc. All rights reserved. This material is proprietary and the subject of copyright protection and other intellectual property rights owned by or licensed to Tele Atlas North America, Inc. The use of this material is subject to the terms of a license agreement. You will be held liable for any unauthorized copying or disclosure of this material.

GEOCHECK ®- PHYSICAL SETTING SOURCE ADDENDUM

TARGET PROPERTY ADDRESS

JAMS 2425 16TH STREET SANTA MONICA, CA 90405

TARGET PROPERTY COORDINATES

Latitude (North):	34.013346 - 34° 0' 48.05"
Longitude (West):	118.469152 - 118° 28' 8.95"
Universal Tranverse Mercator:	Zone 11
UTM X (Meters):	364339.6
UTM Y (Meters):	3764414.2
Elevation:	143 ft. above sea level

USGS TOPOGRAPHIC MAP

Target Property Map:	5630733 BEVERLY HILLS, CA
Version Date:	2012
South Map:	5640438 VENICE, CA
Version Date:	2012

EDR's GeoCheck Physical Setting Source Addendum is provided to assist the environmental professional in forming an opinion about the impact of potential contaminant migration.

Assessment of the impact of contaminant migration generally has two principal investigative components:

- Groundwater flow direction, and
 Groundwater flow velocity.

Groundwater flow direction may be impacted by surface topography, hydrology, hydrogeology, characteristics of the soil, and nearby wells. Groundwater flow velocity is generally impacted by the nature of the geologic strata.

GROUNDWATER FLOW DIRECTION INFORMATION

Groundwater flow direction for a particular site is best determined by a qualified environmental professional using site-specific well data. If such data is not reasonably ascertainable, it may be necessary to rely on other sources of information, such as surface topographic information, hydrologic information, hydrogeologic data collected on nearby properties, and regional groundwater flow information (from deep aquifers).

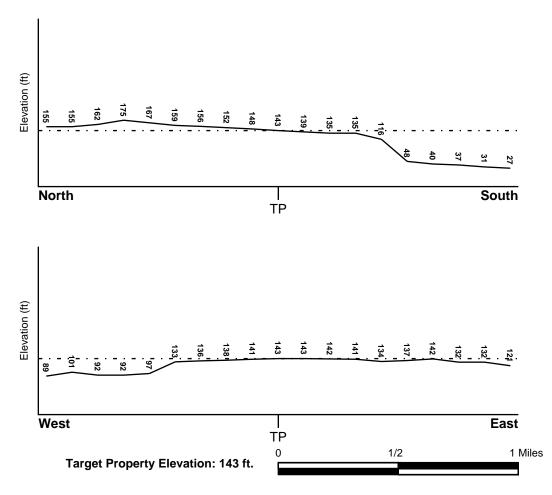
TOPOGRAPHIC INFORMATION

Surface topography may be indicative of the direction of surficial groundwater flow. This information can be used to assist the environmental professional in forming an opinion about the impact of nearby contaminated properties or, should contamination exist on the target property, what downgradient sites might be impacted.

TARGET PROPERTY TOPOGRAPHY

General Topographic Gradient: General SSW

SURROUNDING TOPOGRAPHY: ELEVATION PROFILES



Source: Topography has been determined from the USGS 7.5' Digital Elevation Model and should be evaluated on a relative (not an absolute) basis. Relative elevation information between sites of close proximity should be field verified.

HYDROLOGIC INFORMATION

Surface water can act as a hydrologic barrier to groundwater flow. Such hydrologic information can be used to assist the environmental professional in forming an opinion about the impact of nearby contaminated properties or, should contamination exist on the target property, what downgradient sites might be impacted.

Refer to the Physical Setting Source Map following this summary for hydrologic information (major waterways and bodies of water).

FEMA FLOOD ZONE

Flood Plain Panel at Target Property	FEMA Source Type
06037C1590F	FEMA FIRM Flood data
Additional Panels in search area:	FEMA Source Type
06037C1751F 06037C1752F	FEMA FIRM Flood data FEMA FIRM Flood data
NATIONAL WETLAND INVENTORY	
NWI Quad at Target Property BEVERLY HILLS	NWI Electronic <u>Data Coverage</u> YES - refer to the Overview Map and Detail Map

HYDROGEOLOGIC INFORMATION

Hydrogeologic information obtained by installation of wells on a specific site can often be an indicator of groundwater flow direction in the immediate area. Such hydrogeologic information can be used to assist the environmental professional in forming an opinion about the impact of nearby contaminated properties or, should contamination exist on the target property, what downgradient sites might be impacted.

Site-Specific Hydrogeological Data*:

Search Radius:	1.25 miles
Location Relative to TP:	1/2 - 1 Mile NNW
Site Name:	Chemold Co Colorado
Site EPA ID Number:	CA0000476739
Groundwater Flow Direction:	Southeast
Measured Depth to Water:	approximately 125 feet in the Ballona aquifer.
Hydraulic Connection:	The near surface deposits to a depth of 90 feet vary from gravel, to fine sand, to clay of the recent alluvium. The recent alluvium is underlain by the Silverado aquifer, which is located within sand and gravel deposits with small amounts of clay.
Sole Source Aquifer: Data Quality:	No information about a sole source aquifer is available Information based on site-specific subsurface investigations is documented in the CERCLIS investigation report(s)

AQUIFLOW®

Search Radius: 1.000 Mile.

EDR has developed the AQUIFLOW Information System to provide data on the general direction of groundwater flow at specific points. EDR has reviewed reports submitted by environmental professionals to regulatory authorities at select sites and has extracted the date of the report, groundwater flow direction as determined hydrogeologically, and the depth to water table.

	LOCATION	GENERAL DIRECTION
MAP ID	FROM TP	GROUNDWATER FLOW

	LOCATION	GENERAL DIRECTION
MAP ID	FROM TP	GROUNDWATER FLOW
1	1/2 - 1 Mile SSW	SSW
2	1/2 - 1 Mile West	S
3	1/2 - 1 Mile South	SW

For additional site information, refer to Physical Setting Source Map Findings.

GROUNDWATER FLOW VELOCITY INFORMATION

Groundwater flow velocity information for a particular site is best determined by a qualified environmental professional using site specific geologic and soil strata data. If such data are not reasonably ascertainable, it may be necessary to rely on other sources of information, including geologic age identification, rock stratigraphic unit and soil characteristics data collected on nearby properties and regional soil information. In general, contaminant plumes move more quickly through sandy-gravelly types of soils than silty-clayey types of soils.

GEOLOGIC INFORMATION IN GENERAL AREA OF TARGET PROPERTY

Geologic information can be used by the environmental professional in forming an opinion about the relative speed at which contaminant migration may be occurring.

ROCK STRATIGRAPHIC UNIT

GEOLOGIC AGE IDENTIFICATION

Sequence

Era:	Cenozoic	Category:	Stratifed St
System:	Quaternary	eateger).	e ttatilea
Series:	Quaternary		
Code:	Q (decoded above as Era, Systen	n & Series)	

Geologic Age and Rock Stratigraphic Unit Source: P.G. Schruben, R.E. Arndt and W.J. Bawiec, Geology of the Conterminous U.S. at 1:2,500,000 Scale - a digital representation of the 1974 P.B. King and H.M. Beikman Map, USGS Digital Data Series DDS - 11 (1994).

DOMINANT SOIL COMPOSITION IN GENERAL AREA OF TARGET PROPERTY

The U.S. Department of Agriculture's (USDA) Soil Conservation Service (SCS) leads the National Cooperative Soil Survey (NCSS) and is responsible for collecting, storing, maintaining and distributing soil survey information for privately owned lands in the United States. A soil map in a soil survey is a representation of soil patterns in a landscape. Soil maps for STATSGO are compiled by generalizing more detailed (SSURGO) soil survey maps. The following information is based on Soil Conservation Service STATSGO data.

a hydric soil.

Soil Component Name:	URBAN LAND
Soil Surface Texture:	variable
Hydrologic Group:	Not reported
Soil Drainage Class:	Not reported
Hydric Status: Soil does not meet the	requirements for
Corrosion Potential - Uncoated Steel:	Not Reported
Depth to Bedrock Min:	> 10 inches

Depth to Bedrock Max: > 10 inches

Soil Layer Information							
	Bou	ndary		Classif	ication		
Layer	Upper	Lower	Soil Texture Class	AASHTO Group		Permeability Rate (in/hr)	Soil Reaction (pH)
1	0 inches	6 inches	variable	Not reported	Not reported	Max: 0.00 Min: 0.00	Max: 0.00 Min: 0.00

OTHER SOIL TYPES IN AREA

Based on Soil Conservation Service STATSGO data, the following additional subordinant soil types may appear within the general area of target property.

Soil Surface Textures:	loam clay silt loam loamy sand sandy loam fine sand clay loam gravelly - sandy loam coarse sand gravelly - sand sand
Surficial Soil Types:	loam clay silt loam loamy sand sandy loam fine sand clay loam gravelly - sandy loam coarse sand gravelly - sand sand
Shallow Soil Types:	fine sandy loam gravelly - loam sand silty clay
Deeper Soil Types:	stratified clay loam silty clay loam gravelly - sandy loam coarse sand sand weathered bedrock very fine sandy loam

LOCAL / REGIONAL WATER AGENCY RECORDS

EDR Local/Regional Water Agency records provide water well information to assist the environmental professional in assessing sources that may impact ground water flow direction, and in forming an opinion about the impact of contaminant migration on nearby drinking water wells.

WELL SEARCH DISTANCE INFORMATION

DATABASE	SEARCH DISTANCE (miles)
Federal USGS	1.000
Federal FRDS PWS	Nearest PWS within 0.001 miles
State Database	1.000

FEDERAL USGS WELL INFORMATION

		LOCATION
MAP ID	WELL ID	FROM TP
No Wells Found		

FEDERAL FRDS PUBLIC WATER SUPPLY SYSTEM INFORMATION

		LOCATION
MAP ID	WELL ID	FROM TP

No PWS System Found

Note: PWS System location is not always the same as well location.

STATE DATABASE WELL INFORMATION

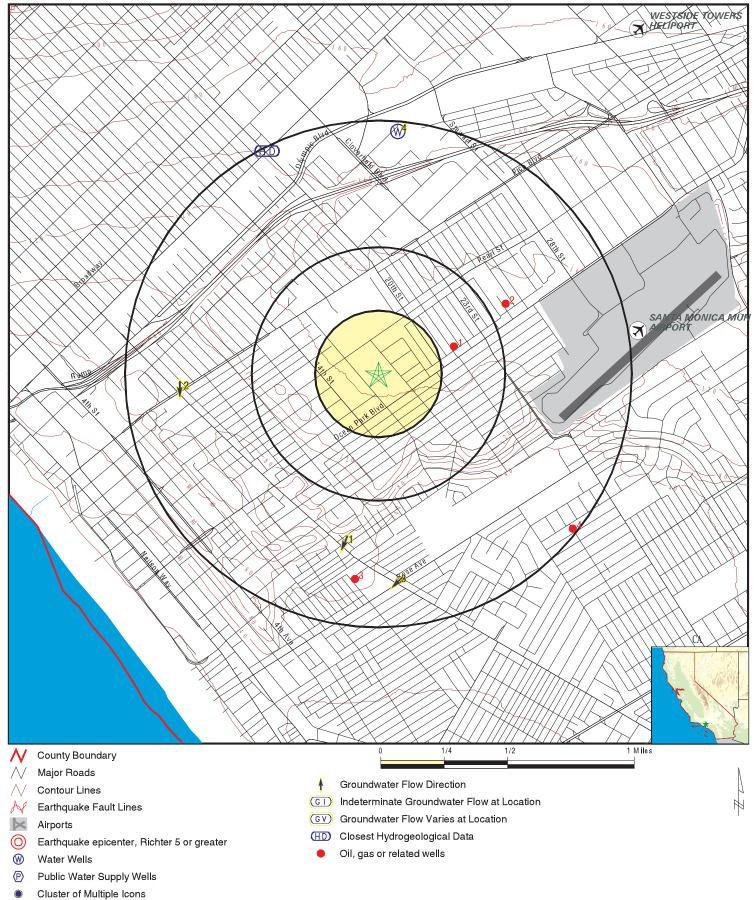
		LOCATION
MAP ID	WELL ID	FROM TP
4	2995	1/2 - 1 Mile North

OTHER STATE DATABASE INFORMATION

STATE OIL/GAS WELL INFORMATION

MAP ID	WELL ID	LOCATION FROM TP
1	CAOG11000204702	1/4 - 1/2 Mile ENE
2	CAOG11000205015	1/2 - 1 Mile ENE
3	CAOG11000204900	1/2 - 1 Mile South
4	CAOG11000205092	1/2 - 1 Mile SE

PHYSICAL SETTING SOURCE MAP - 4974644.2s



ADDRESS: 2425 16th Street Santa Monica CA 90405	CLIENT: Converse Consult Inland Empire CONTACT: Sue Krobthong INQUIRY #: 4974644.2s DATE: June 22, 2017 3:49 pm
	Copyright © 2017 EDR, Inc. © 2015 TomTom Rel. 2015.

GEOCHECK®- PHYSICAL SETTING SOURCE MAP FINDINGS

Map ID Direction Distance Elevation					Database	EDR ID Number
1 SSW 1/2 - 1 Mile Lower	Shallow Deep Wa	vater Flow: Water Depth: ater Depth: Water Depth:	904050052 SSW Not Reported Not Reported 40 06/22/1993		AQUIFLOW	70477
2 West 1/2 - 1 Mile Lower	Shallow Deep Wa	vater Flow: Water Depth: ater Depth: Water Depth:	904010025 S Not Reported Not Reported 68.7 09/1994		AQUIFLOW	70437
3 South 1/2 - 1 Mile Lower	Shallow Deep Wa	vater Flow: Water Depth: ater Depth: Water Depth:	902910052 SW Not Reported Not Reported 28 07/18/1991		AQUIFLOW	55279
4 North 1/2 - 1 Mile Higher					CA WELLS	2995
Water System Prime Stati FRDS Num District Nur Water Type Source Lat Source Nar System Nu System Na Organizatic	on Code: iber: nber: :: : /Long: me: mber: me:	02S/15W-05H01 1910146014 07 Well/Groundwate 340138.0 11828 SANTA MONICA 1910146	er 01.0 \ WELL 02A - INAC \-CITY, WATER DI		4TH Los Angeles WELL/AMBNT Inactive Raw 1,000 Feet (10 Seconds)	
Pop Serveo Area Serve		SANTA MONICA 86905 SANTA MONICA		Connections:	15905	

GEOCHECK®- PHYSICAL SETTING SOURCE MAP FINDINGS

Map ID
Direction
Distance

EDR ID Number Database

1 ENE 1/4 - 1/2 Mile			OIL_GAS	CAOG11000204702
District nun:	1	Api number:	03705478	
Blm well:	Ν	Redrill can:	Not Reported	
Dryhole:	Υ	Well status:	P	
Operator name:	Hines Petro. Corp., Ltd.			
County name:	Los Angeles	Fieldname:	Any Field	
Area name:	Any Area	Section:	9	
Township:	02S	Range:	15W	
Base meridian:	SB	Elevation:	Not Reported	
Locationde:	Not Reported			
Gissourcec:	hud			
Comments:	Not Reported			
Leasename:	Happy Days	Wellnumber:	1	
Epawell:	Ν	Hydraulica:	Ν	
Confidenti:	N	Spuddate:	Not Reported	
Welldeptha:	0			
Redrillfoo:	0			
Abandonedd:	Not Reported	Completion:	Not Reported	
Directiona:	Unknown	Gissymbol:	PDH	
Site id:	CAOG11000204702			

2 ENE 1/2 - 1 Mile			OIL_GAS	CAOG11000205015
District nun:	1	Api number:	03705934	
Blm well:	Ν	Redrill can:	Not Reported	
Dryhole:	Y	Well status:	P	
Operator name:	Southland Petro. Co.			
County name:	Los Angeles	Fieldname:	Any Field	
Area name:	Any Area	Section:	9	
Township:	02S	Range:	15W	
Base meridian:	SB	Elevation:	Not Reported	
Locationde:	Not Reported		•	
Gissourcec:	hud			
Comments:	Not Reported			
Leasename:	Not Reported	Wellnumber:	1	
Epawell:	N	Hydraulica:	Ν	
Confidenti:	Ν	Spuddate:	Not Reported	
Welldeptha:	0	·	•	
Redrillfoo:	0			
Abandonedd:	Not Reported	Completion:	Not Reported	
Directiona:	Unknown	Gissymbol:	PDH	
Site id:	CAOG11000205015	-		

3 South 1/2 - 1 Mile

OIL_GAS CAOG11000204900

GEOCHECK®- PHYSICAL SETTING SOURCE MAP FINDINGS

District nun:
Blm well:
Dryhole:
Operator name:
County name:
Area name:
Township:
Base meridian:
Locationde:
Gissourcec:
Comments:
Leasename:
Epawell:
Confidenti:
Welldeptha:
Redrillfoo:
Abandonedd:
Directiona:
Site id:

1 Ν Υ Pauly Petroleum Inc. Los Angeles Any Area 02S SB Not Reported hud Not Reported Pauley Brooks Community Ν Ν 0 0 Not Reported Directionally drilled CAOG11000204900

Api number: Redrill can: Well status:

Fieldname: Section: Range: Elevation:

Wellnumber: Hydraulica: Spuddate:

Completion: Gissymbol: 03705755 Not Reported P

Any Field 17 15W Not Reported

1 N Not Reported

Not Reported PDH

4 SE 1/2 - 1 Mile

> District nun: Blm well: Dryhole: Operator name: County name: Area name: Township: Base meridian: Locationde: Gissourcec: Comments: Leasename: Epawell: Confidenti: Welldeptha: Redrillfoo: Abandonedd: Directiona: Site id:

1 Ν Υ Chevron U.S.A. Inc. Los Angeles Any Area 02S SB Not Reported hud Not Reported Anderson Spring Ν Ν 0 0 Not Reported Unknown CAOG11000205092 Api number: Redrill can: Well status: Fieldname:

Section: Range: Elevation:

Wellnumber: Hydraulica: Spuddate:

Completion: Gissymbol: OIL_GAS

CAOG11000205092

03706065 Not Reported P

Any Field 9 15W Not Reported

1 N Not Reported

Not Reported PDH

GEOCHECK®- PHYSICAL SETTING SOURCE MAP FINDINGS RADON

AREA RADON INFORMATION

State Database: CA Radon

Radon Test Results

Zipcode	Num Tests	> 4 pCi/L
90405	65	3

Federal EPA Radon Zone for LOS ANGELES County: 2

Note: Zone 1 indoor average level > 4 pCi/L. : Zone 2 indoor average level >= 2 pCi/L and <= 4 pCi/L. : Zone 3 indoor average level < 2 pCi/L.

Federal Area Radon Information for LOS ANGELES COUNTY, CA

Number of sites tested: 63

Area	Average Activity	% <4 pCi/L	% 4-20 pCi/L	% >20 pCi/L
Living Area - 1st Floor	0.711 pCi/L	98%	2%	0%
Living Area - 2nd Floor	Not Reported	Not Reported	Not Reported	Not Reported
Basement	0.933 pCi/L	100%	0%	0%

TOPOGRAPHIC INFORMATION

USGS 7.5' Digital Elevation Model (DEM)

Source: United States Geologic Survey

EDR acquired the USGS 7.5' Digital Elevation Model in 2002 and updated it in 2006. The 7.5 minute DEM corresponds to the USGS 1:24,000- and 1:25,000-scale topographic quadrangle maps. The DEM provides elevation data with consistent elevation units and projection.

Current USGS 7.5 Minute Topographic Map Source: U.S. Geological Survey

HYDROLOGIC INFORMATION

Flood Zone Data: This data was obtained from the Federal Emergency Management Agency (FEMA). It depicts 100-year and 500-year flood zones as defined by FEMA. It includes the National Flood Hazard Layer (NFHL) which incorporates Flood Insurance Rate Map (FIRM) data and Q3 data from FEMA in areas not covered by NFHL.

Source: FEMA Telephone: 877-336-2627 Date of Government Version: 2003, 2015

NWI: National Wetlands Inventory. This data, available in select counties across the country, was obtained by EDR in 2002, 2005 and 2010 from the U.S. Fish and Wildlife Service.

State Wetlands Data: Wetland Inventory Source: Department of Fish & Game Telephone: 916-445-0411

HYDROGEOLOGIC INFORMATION

AQUIFLOW^R Information System

Source: EDR proprietary database of groundwater flow information

EDR has developed the AQUIFLOW Information System (AIS) to provide data on the general direction of groundwater flow at specific points. EDR has reviewed reports submitted to regulatory authorities at select sites and has extracted the date of the report, hydrogeologically determined groundwater flow direction and depth to water table information.

GEOLOGIC INFORMATION

Geologic Age and Rock Stratigraphic Unit

Source: P.G. Schruben, R.E. Arndt and W.J. Bawiec, Geology of the Conterminous U.S. at 1:2,500,000 Scale - A digital representation of the 1974 P.B. King and H.M. Beikman Map, USGS Digital Data Series DDS - 11 (1994).

STATSGO: State Soil Geographic Database

Source: Department of Agriculture, Natural Resources Conservation Service (NRCS) The U.S. Department of Agriculture's (USDA) Natural Resources Conservation Service (NRCS) leads the national Conservation Soil Survey (NCSS) and is responsible for collecting, storing, maintaining and distributing soil survey information for privately owned lands in the United States. A soil map in a soil survey is a representation of soil patterns in a landscape. Soil maps for STATSGO are compiled by generalizing more detailed (SSURGO) soil survey maps.

SSURGO: Soil Survey Geographic Database

Source: Department of Agriculture, Natural Resources Conservation Service (NRCS) Telephone: 800-672-5559

SSURGO is the most detailed level of mapping done by the Natural Resources Conservation Service, mapping scales generally range from 1:12,000 to 1:63,360. Field mapping methods using national standards are used to construct the soil maps in the Soil Survey Geographic (SSURGO) database. SSURGO digitizing duplicates the original soil survey maps. This level of mapping is designed for use by landowners, townships and county natural resource planning and management.

PHYSICAL SETTING SOURCE RECORDS SEARCHED

LOCAL / REGIONAL WATER AGENCY RECORDS

FEDERAL WATER WELLS

PWS: Public Water Systems

Source: EPA/Office of Drinking Water

Telephone: 202-564-3750

Public Water System data from the Federal Reporting Data System. A PWS is any water system which provides water to at least 25 people for at least 60 days annually. PWSs provide water from wells, rivers and other sources.

PWS ENF: Public Water Systems Violation and Enforcement Data

Source: EPA/Office of Drinking Water

Telephone: 202-564-3750

Violation and Enforcement data for Public Water Systems from the Safe Drinking Water Information System (SDWIS) after August 1995. Prior to August 1995, the data came from the Federal Reporting Data System (FRDS).

USGS Water Wells: USGS National Water Inventory System (NWIS) This database contains descriptive information on sites where the USGS collects or has collected data on surface water and/or groundwater. The groundwater data includes information on wells, springs, and other sources of groundwater.

STATE RECORDS

Water Well Database Source: Department of Water Resources Telephone: 916-651-9648

California Drinking Water Quality Database Source: Department of Public Health

Telephone: 916-324-2319

The database includes all drinking water compliance and special studies monitoring for the state of California since 1984. It consists of over 3,200,000 individual analyses along with well and water system information.

OTHER STATE DATABASE INFORMATION

California Oil and Gas Well Locations Source: Department of Conservation Telephone: 916-323-1779 Oil and Gas well locations in the state.

RADON

State Database: CA Radon Source: Department of Health Services Telephone: 916-324-2208 Radon Database for California

Area Radon Information

Source: USGS Telephone: 703-356-4020 The National Radon Database has been developed by the U.S. Environmental Protection Agency (USEPA) and is a compilation of the EPA/State Residential Radon Survey and the National Residential Radon Survey. The study covers the years 1986 - 1992. Where necessary data has been supplemented by information collected at private sources such as universities and research institutions.

EPA Radon Zones Source: EPA Telephone: 703-356-4020 Sections 307 & 309 of IRAA directed EPA to list and identify areas of U.S. with the potential for elevated indoor radon levels.

PHYSICAL SETTING SOURCE RECORDS SEARCHED

OTHER

Airport Landing Facilities: Private and public use landing facilities Source: Federal Aviation Administration, 800-457-6656

Epicenters: World earthquake epicenters, Richter 5 or greater Source: Department of Commerce, National Oceanic and Atmospheric Administration

California Earthquake Fault Lines: The fault lines displayed on EDR's Topographic map are digitized quaternary fault lines, prepared in 1975 by the United State Geological Survey. Additional information (also from 1975) regarding activity at specific fault lines comes from California's Preliminary Fault Activity Map prepared by the California Division of Mines and Geology.

STREET AND ADDRESS INFORMATION

© 2015 TomTom North America, Inc. All rights reserved. This material is proprietary and the subject of copyright protection and other intellectual property rights owned by or licensed to Tele Atlas North America, Inc. The use of this material is subject to the terms of a license agreement. You will be held liable for any unauthorized copying or disclosure of this material.

Appendix G - CDE Checklist

Preliminary Environmental Screening of Proposed Project at Existing School Site

Project: SMUSD - JAMS 2425 16th Street Santa Monica, CA

Selection Criteria	Yes	No	Comments
High Voltage Power Transmission Lines [CCR, Title 5, 14010(c)]			
Will the project create or exacerbate any health risks to students from 50-133 kV power lines within 100 feet of the site?		X	
Will the project create or exacerbate any health risks to students from 220-230 kV power lines within 150 feet of the site?		X	
Will the project create or exacerbate any health risks to students from 500-550 kV power lines within 350 feet of the site?		X	
<u>Railroads</u> [CCR, Title 5, 14010(d)]			
Will the project create or exacerbate any safety risks to students from railroads within 1,500 feet of the site?		X	
<u>Traffic Noise</u> [CCR, Title 5, 14010(e)]			
Will the project create or exacerbate any noise impacts to students from adjacent roads or freeways that will adversely affect the educational program?		X	
<u>Faults</u> [CCR, Title 5, 14010(f)]			
Will the project create or exacerbate and safety risks to students from active fault traces which may be onsite?			Not a part of Phase I Report
Flood or Inundation Area [CCR, Title 5, 14010(g)]			
Will the project create or exacerbate safety risks to students from flooding or dam inundation?		X	
<u>Pipelines and Above Ground Tanks</u> [CCR, Title 5, 14010(h)]			
Will the project create or exacerbate safety risks to students from nearby above ground water or fuel storage tanks?		X	
Will the project create or exacerbate safety risks to students from high-pressure hazardous material pipelines located within 1,500 feet of the site?		X	
Liquefaction and Landslides [CCR, Title 5, 14010(i)]			
Will the project create or exacerbate safety risks to students from liquefaction or landslides?			Not a part of Phase I Report

Preliminary Environmental Screening of Proposed Project at Existing School Site

Project: SMUSD - JAMS 2425 16th Street Santa Monica, CA

Selection Criteria	Yes	No	Comments
<u>Traffic and Pedestrian Safety</u> [CCR, Title 5, 14010(1)]			
Will the project create or exacerbate traffic/pedestrian safety risks to students from an adjacent major arterial street?		X	
Compatible Zoning [CCR, Title 5, 14010(m)]			
Will the project create or exacerbate health or safety risks to students from the zoning surrounding the site?		X	
Light, Wind, Air Pollution [CCR, Title 5, 14010(q)]			
Will the project create or exacerbate impacts to students from light, wind, or air pollution?			SCAQMD Grid Search is pending.
Easements [CCR, Title 5, 14010(r)]			
Will the project create or exacerbate impacts to students from easements on or adjacent to the site which may restrict access or building placement?		X	
Border Zone Property [CCR, Title 5, 14010(t)]			
Will the project create or exacerbate health and safety risks to students from a significant disposal of hazardous waste within 2,000 ft. of the site?		X	
<u>Cellular Phone Towers</u>			
Will the project create or exacerbate health risks to students from a cellular phone tower on or adjacent to the site?		X	
<u>Methane Zone</u>			
Will the project create or exacerbate health and safety risks to students from a known methane zone or oil field?		X	
<u>Oil Wells</u>			
Will the project create or exacerbate health and safety risks to students from an onsite oil well?		X	
Air Pollution			
Is the Property located within 500 feet of the closest traffic lane of a freeway or other busy traffic corridor (freeway, major rail line)?		X	

Preliminary Environmental Screening of Proposed Project at Existing School Site

Project: SMUSD - JAMS 2425 16th Street Santa Monica, CA

Selection Criteria	Yes	No	Comments
Will the project create or exacerbate health risks to students from a major stationary source of emissions within 500 feet?			SCAQMD Grid Search is pending.
Is the school on the Priority List of Schools Most at Risk from Air Pollution?			SCAQMD Grid Search is pending.
Will the project create or exacerbate health risks to students from a high-risk facility previously identified by the DTSC?		X	
<u>Airports</u> [CCR, Title 5, 14010(t)]			
Will the project create or exacerbate health and safety risks to students from an airport within two nautical miles of the site?		X	

APPENDIX D2

Environmental Hazards Survey



TRANSMITTAL

То:	Santa Monica – Malibu Unified School District FIP 2828 Fourth Street Santa Monica, California 90405-4308		Date: August 7, 2017 Project No. 11428.006		
Attention	: Ms. Sheere Bishop, Director of Procureme	ent and C	Contract Management		
Transmitted:		The Following:		For:	
(Golden State Overnight		Draft Report	X	Your Use
(Courier	X	Final Report		As Requested
F	Pick Up		Extra Report		
<u> X </u> E	Email		Proposal		
			Other		

Subject: Revised Environmental Hazards Survey for Proposed Site Improvements at John Adams Middle School (JAMS) Auditorium Replacement Project, 2425 16th Street, Santa Monica, California

LEIGHTON CONSULTING, INC.

By: Kevin Bryan, PG & Julie Harriman, PE

Distribution: (1) Addressee c/o Mr. Stan M. Barankiewicz II

REVISED ENVIRONMENTAL HAZARDS SURVEY FOR PROPOSED SITE IMPROVEMENTS AT JOHN ADAMS MIDDLE SCHOOL (JAMS) 2425 16TH STREET SANTA MONICA, CALIFORNIA

Prepared for:

SANTA MONICA – MALIBU UNIFIED SCHOOL DISTRICT FIP

2828 Fourth Street Santa Monica, California 90405-4308

Project No. 11428.006

August 7, 2017





August 7, 2017

Project No. 11428.006

Santa Monica – Malibu Unified School District FIP 2828 Fourth Street Santa Monica, California 90405-4308

- Attention: Ms. Sheere Bishop, Director of Procurement and Contract Management
- Subject: Revised (July 26, 2017) Environmental Hazards Survey Proposed Site Improvements at John Adams Middle School (JAMS) Auditorium Replacement Project 2425 16th Street, Santa Monica, California

Leighton Consulting, Inc. has conducted an environmental hazards survey for the proposed site improvements at John Adams Middle School (JAMS) Auditorium Replacement Project located at 2425 16th Street in the City of Santa Monica, Los Angeles County, California. The purpose of our survey has been to identify potentially hazardous pipelines, high voltage powerlines, and additional environmental hazards in accordance with California Education Code Sections (ECS) §§17213.1 and 17210, and California Department of Education (CDE) requirements per Title 5, California Code of Regulations (CCR) §§14010 and 14011, as related to the proposed improvements.

We appreciate the opportunity to work with you on this project. If you have any questions, or if we can be of further service, please call us at your convenience.


Respectfully submitted,

LEIGHTON CONSULTING, INC.

Julie Harriman, PE Associate Engineer

JCH/RLO/KB





Distribution: (1) Addressee c/o Mr. Stan M. Barankiewicz II

Section

Page

TABLE OF CONTENTS

1.0	INTR	RODUCTION	1
	1.1 1.2	Site Location, Description and Proposed Improvements	
2.0	ENV	IRONMENTAL HAZARDS SURVEY	4
	2.1	Pipeline Survey	4
		 2.1.1 High Pressure Natural Gas Pipelines	
	2.2 2.3	High Voltage Electrical Power Lines and Facilities	
		2.3.1 Airports2.3.2 Railroads2.3.3 Major Roads	10
	2.4 2.5 2.6 2.7	Hazardous Air Emissions Aboveground Storage Tank and Propane Tank Survey Hazardous Waste Disposal Site 2008 Phase I Environmental Site Assessment (ESA) and 2009 Addendum	12 12
30	CON	ICI USIONS AND RECOMMENDATIONS	17

Attachments

- Figure 1 Site Location Map
- Figure 2 Airport Radius Map
- Figure 3 Site Plan
- Appendix A References
- Appendix B County Assessor's Parcel Maps
- Appendix C Records of Communication
- Appendix D Radius Report
- Appendix E Client-Supplied 2010 Mitigation Monitoring and Reporting Program, and 2009 Stage 2 Pipeline Risk Analysis
- Appendix F Client-Supplied Preliminary Title Report



1.0 INTRODUCTION

1.1 <u>Site Location, Description and Proposed Improvements</u>

The John Adams Middle School (JAMS) campus, located at 2425 16th Street in the City of Santa Monica (subject site, Figure 1), is an 11.1 acre site situated within a highly urbanized area within the Sunset Park neighborhood. The campus is rectangular in shape and is bordered to the northwest by Pearl Street, to the southwest by 16th Street, to the northeast by 17th Street, and to the southeast by Ocean Park Boulevard. The subject site is currently developed as a middle school campus, including sports field, gymnasium complex and auditorium facilities, cafeteria, library, classrooms, offices, a boys and girls club, and a parking lot.

The campus is further identified as Assessor Parcel Number (APN) 4273-024-900. References are provided in Appendix A. A parcel map is provided in Appendix B.

The JAMS campus and the site location for the planned improvements (latitude 34.01478°, longitude -118.47003°) and immediate vicinity are shown on Figure 1, Site Location Map. The existing auditorium, Building K (12,612 square feet) and Building J (5,616 square feet), are understood to make up the area for the planned improvement project, and are located in the northern portion of the campus immediately to the south of the intersection between Pearl Street and 17th Street.

Based on review of historic aerial photographs (NETR, 2017), the original school classrooms were built in 1936 in accordance with the single-story Modern design style (PBS&J, 2010) as a direct response to the Long Beach Earthquake and passage of the Field Act (1933). Additional classrooms were added in 1938, a shop and building auditorium were added in the 1940's and additional classrooms and remodeling of the front entryway (circa 1950's) have occurred over the decades.

It is our understanding that the proposed development will consist of a new Performing Arts Complex, approximately 30,000 to 35,000 building gross square feet (BGSF) in size and include a 750-seat auditorium, outdoor terrace, and dedicated classrooms, practice rooms, offices and libraries. The new facilities will occupy the entire site of the existing auditorium (Building K) and Building J, and may also include a portion of the existing landscaped area to the west of the



existing auditorium. The new auditorium and rehearsal space will be accessible to the public from the street as well as from within the JAMS campus, and will also include a loading dock and truck parking area that is accessible from the public street. No plans showing the proposed conceptual site layout were available for review at the time of this report.

1.2 <u>Purpose and Scope</u>

The purpose of our study was to perform an Environmental Hazards Survey to provide screening level review of potential environmental hazards in accordance with the Education Code Sections (ECS) §§17213.1 and 17210, and California Department of Education (CDE) requirements per Title 5, California Code of Regulations (CCR) §§14010 and 14011. Specifically the following:

- 1. Perform a pipeline survey for hazardous liquid and gas pipelines including high-pressure or high-volume water or sewer lines as follows:
 - Review preliminary title reports provided by the Client for utility easements, if available.
 - Contact Underground Service Alert (USA) to identify facilities of utility members within 0.25-miles of the site.
 - Contact the California State Fire Marshal's office to evaluate the location of regulated pipelines within 1,500 feet of the school site.
 - Contact Southern California Gas Company (Sempra Energy, The Gas Company) to evaluate the location and pressure of natural gas pipelines within 1,500 feet of the school site.
 - Contact the California Department of Conservation, Division of Oil, Gas and Geothermal Resources (DOGGR) to evaluate if oil pipelines are present within 1,500 feet of the school site.
 - Contact local water and sewer utilities and municipalities for information on existing high-pressure or high volume water or sewer pipelines located within 1,500 feet of the school site.
- 2. Conduct a powerline survey for high-voltage (>50 kilovolts) powerlines and or related facilities that may be located within 350-feet of the school site boundary that may pose an unacceptable risk related to exposure to



electromagnetic field (EMF) emissions. The survey was conducted by completing a visual assessment and contacting local electric utilities for powerline and facility information with a 350-foot search distance.

- 3. Identify the presence of railroad tracks located within 1,500-feet of the school site.
- 4. Identify the presence of freeways or other busy traffic corridors within 500-feet of the school site.
- 5. Identify the presence of airport facilities or airport master plan facilities within 2-nautical miles of the school site.
- 6. Perform a visual evaluation and record review of above ground storage tanks, including propane tanks within 1,500-feet of the school site.
- 7. Perform a 0.25-mile radius review of air quality management district databases and the local Certified Unified Program Agency (CUPA) to identify the presence of permitted facilities and other non-permitted facilities (such as freeways, large agricultural operations, and railroad yards) with the potential to emit hazardous emissions or handle hazardous materials or acutely hazardous materials, substances, or wastes. This review does not include air modeling or file reviews beyond facility identification and may not be of the detail necessary for California Environmental Quality Act (CEQA) certification.
- 8. Perform a general reconnaissance of the subject site and surrounding area for recognizable indications of the above described features.



2.0 ENVIRONMENTAL HAZARDS SURVEY

2.1 <u>Pipeline Survey</u>

The ECS §17213.1 prohibits the acquisition of a school site by a school district if the site "contains one or more pipelines, situated underground or aboveground, which carries hazardous substances, acutely hazardous materials, or hazardous wastes, unless the pipeline is a natural gas line which is used only to supply natural gas to that school or neighborhood." If an easement containing a pipeline with a maximum allowable operating pressure at or above 80 pounds per square inch (psi) is within 1,500 feet of the proposed school site, a pipeline risk analysis must be prepared by a competent professional according to CCR Title 5 §14010(h) and CDE protocols in order to be considered for project approval.

Leighton Consulting, Inc. (Leighton) conducted a pipeline hazard survey to identify high-pressure (≥80 psi) pipelines located within a 1,500 feet radius of the proposed improvements at the school site. Leighton reviewed utility members of the Underground Service Alert (USA) for a radius of 0.25-mile from the Site. Based on this list, Leighton contacted those utilities that would be expected to maintain and operate liquid or gas pipelines. Records of communications are provided in Appendix C. A search of environmental records was conducted by Environmental Data Resources, Inc. (EDR) for operations within approximately 1,500 feet of the site, and the resulting EDR Radius Report is provided in Appendix D. Client supplied reports included the following documents:

- Mitigated Negative Declaration (MND) for the JAMS Replacement of Classroom Buildings E, F & G, New Administration, Modernization, and Site Improvements Project, dated March 2010 and prepared by PBS&J,
- Mitigation Monitoring and Reporting Program (MMRP) dated April 2010 and prepared by PBS&J (a copy of the MMRP is provided in Appendix E),
- Stage 2 Pipeline Risk Analysis of Eight High-Volume Water Pipelines located within 1,500 feet of JAMS (prepared by LFR, Inc. in 2009 and provided in Appendix E),
- Phase I Environmental Site Assessment (ESA) and Addendum (prepared by LFR, Inc. in 2008/2009),
- Pipelines, Water Tanks, Aboveground Fuel Storage Tanks, and Power Lines Report (prepared by LFR, Inc. in 2009),



- Hazardous Materials Survey Report (prepared by ATC Associates, Inc. in 2009), and
- Removal Action Work Plan (prepared by LFR in 2009) (see section 2.7, below).

A Preliminary Title Report was provided to Leighton for review of utility easements. A copy of the Preliminary Title Report, including easement map, is included in Appendix F. One easement from 1910 is present along the length of the northwest side of the school campus at Pearl Street and extending 15 feet into the campus for the City of Santa Monica street, and no specific utilities are identified. Two easements from 1934 are present along the southeast side of Lots 6 and 13 extending a combined 60 feet into these lots from the southeast lot boundaries (roughly located in the field area in-line and parallel to offsite Maple Street) for City of Santa Monica street easements, and no specific utilities are identified. One easement from 1968 is present at the south corner of Lot 6 near 16th Street for Southern California Edison public utilities. One easement from 1991 is present at the south corner of Lot 6 and west corner of Lot 7 near 16th Street for Southern California Edison public utilities.

2.1.1 High Pressure Natural Gas Pipelines

On June 6, 2017, a written request was faxed to the Southern California Gas Company (SoCalGas), inquiring if high pressure natural gas pipelines are located within 1,500 feet of the school site. On June 22, 2017, Leighton received an email from Mr. Luis Ramirez of SoCalGas and Sempra Utilities (Sempra) which stated that SoCalGas does not have high pressure natural gas lines or facilities within the vicinity of the site. Mr. Luis Ramirez advised to contact the Northwest Distribution system to verify whether they operated facilities in the vicinity of the site. Leighton has not received a response from the Northwest Distribution system as of the date of this report. On June 22, 2017, Leighton reviewed SoCalGas' online Gas Transmission and High Pressure Distribution Pipeline Interactive Map showing a map of the gas pipeline systems near Santa Monica, which verified that there were no high pressure pipelines within 1,500 feet of the subject site (Appendix C).



2.1.2 Hazardous Liquid and Liquid Petroleum Pipelines

On June 6, 2017, a written request was faxed to the Office of the State Fire Marshal, Pipeline Safety Division, inquiring if hazardous liquid and liquid petroleum pipelines are located within 1,500 feet of the site. On June 7, 2017, Leighton received an e-mail response from the Office of the State Fire Marshal. In the e-mail, Ms. Kathy Battles attached a letter that stated there are no pipelines jurisdictional to the State Fire Marshal located within 1,500 feet of the site. A copy of the response letter from the State Fire Marshal is included in Appendix C. Fuel pipeline utility members were not identified in the Underground Service Alert (USA) Member Design Stage Lookup within 1,500-feet of the site (Appendix C). In addition, no hazardous liquid or liquid petroleum pipelines were identified within the 0.25-mile radius search (Appendix D).

2.1.3 Oil and Gas Pipelines

On June 6, 2017, a review of the DOGGR Well Finder website indicated that there were no oil wells located within 0.5-miles of the property and oil pipelines are not anticipated within 1,500-feet of the school site. Fuel pipeline utility members were not identified in the Underground Service Alert (USA) Member Design Stage Lookup within 1,500-feet of the site (Appendix C). In addition, no hazardous liquid or liquid petroleum pipelines were identified within the 0.25-mile radius search (Appendix D). Based on the results of this review, it is not anticipated that unidentified fuel pipelines are located within 1,500 feet of the Site.

2.1.4 High-Volume Water Pipelines

CDE recommendations for evaluation of risk from water pipelines is detailed in Volume 1, Section 4.7.6, Pipeline Risk Estimate Calculations of the 2007 Guidance for Protocol for School Site Risk Analysis (CDE, 2007). High-volume water lines are defined in this protocol as lines at or above 12 inches in diameter, and include open aqueducts of comparable and greater volume handling capacity. The risk from water lines is associated with the potential for flooding and for subterranean erosion leading to subsidence or a sinkhole. For water lines, an evaluation of potential physical impacts for these effects is sufficient.



On June 6, 2017, a written request was emailed to the City of Santa Monica, inquiring if high-volume water lines are located within 1,500 feet of the subject site. On June 7, 2017, Leighton received an email, from Mr. Greg de Vinck with the City of Santa Monica Civil Engineering Division that directed Leighton to a link with downloadable GIS maps of the City Sewer, Storm Drain and Water Distribution systems, as well as a map depicting water pressures in pipelines near the school site. Eight high volume water lines were identified in a previous survey for the school site conducted by LFR, Inc. in 2009 (Appendix E). Based on available information from the GIS maps, Leighton identified the following high volume water lines (water mains) that likely lie within 1,500 feet of the site (Appendix C):

- No high volume water lines were identified on the school site.
- High-Volume Water 14-inch Pearl Street ~25 feet north of the site.
- High-Volume Water 12-inch 16th Street ~40 feet west of the site.
- High-Volume Water 16-inch 20th Street ~970 feet away.
- High-Volume Water 12-inch Pico Boulevard ~1,200 feet away.
- High-Volume Water 12-inch Euclid Street ~1,200 feet away.
- High-Volume Water 12-inch Ocean Park Boulevard (east of 18th Street) ~1,300 feet away.
- High-Volume Water 12-inch Ocean Park Boulevard (west of Euclid) ~1,500 feet away.
- High-Volume Water 12-inch 21st Street (southeast of Ocean Park Boulevard) ~1,500 feet away.

A 2009 Stage 2 Pipeline Risk Analysis was completed by LFR, Inc. in 2009 for eight high-volume water lines, including the two closest water pipelines on Pearl Street and 16th Street. The Stage 2 Pipeline Risk Analysis found that these two water pipelines may pose a risk to the Proposed Project site's population as they are both within the calculated impact distance to the Proposed Project site; LFR recommended mitigation measure MM HAZ-5 (Appendix E), as follows:



MM HAZ-5: One of the following measures shall be undertaken to reduce the risk of the potential rupture of the 14-inch diameter pipeline in Pearl Street or the 12-inch diameter pipeline in 16th Street:

- Install speed bumps at entrances to the campus to route water along city streets rather than allowing it to pool on site; or
- Amend the school's Hazard Management Safe School Plan to include training for teachers regarding keeping students away from ruptured pipelines which may undermine roadways and sidewalks.
- The other identified water pipelines are located farther than the calculated impact distance from the site and are located at a lower elevation than the site. A Stage 3 pipeline risk analysis is not required. As such, the Proposed Project would result in a less-than-significant impact with implementation of mitigation measure MM HAZ-5.

For the water lines beneath Pearl Street and 16th Street, both lines are located on the opposite side of the streets from the school property. Elevation data presented in the EDR Radius Report in Appendix D, direction of gravity flow in City GIS maps of the storm drain system, and observations during field reconnaissance on May 25, 2017, indicate that the local gradient along both Pearl Street and 16th Street directs water to curb lines then into storm drains and away from the school site. Therefore, the local drainage on Pearl Street and 16th Street is generally away from the school site. The spread of a pool from a ruptured water pipe under a roadway can be limited by roadway curbs and storm drains (CDE, 2007, Volume 2, Section 3.4.4).

The local gradient directing water away from the school site on Pearl Street and 16th Street helps to reduce the site inundation hazards and mitigate concerns for this project according to CCR Title 5 §14010(h) and CDE protocols. Ensuring that the Hazard Management Safe School Plan also addresses keeping students away from offsite hazards or implementation of one of the other measures recommended in MM HAZ-5 will further mitigate concerns regarding the two closest water lines beneath Pearl Street and 16th Street. Proposed site improvements are not expected to create a new or exacerbate an existing significant safety hazard to students from high volume water lines.



Leighton also recommends that future development plans continue to be above the grade of the local roadways near school property lines to preserve surface drainage along curb lines toward existing storm drains and away from the subject site, if feasible.

2.1.5 Liquid Waste Pipelines

On June 6, 2017, a written request was emailed to the City of Santa Monica, inquiring if high-pressure sewer pipelines are located within 1,500 feet of the site. On June 6, 2017, Leighton received an email from Mr. Danny Gomez with the Water Resources Division stating that there are no sewer pipes under pressure located in the area (Appendix C).

2.2 High Voltage Electrical Power Lines and Facilities

The CDE requirements per CCR Title 5 §14010(c) require that the property line of the site including joint use agreements as described in subsection §14010(o) shall be at least the following distance from the edge of respective power line easements: (1) 100 feet for 50-133 kilovolts (kV) line, (2) 150 feet for 220-230 kV line, and (3) 350 feet for 500-550 kV line.

On June 6, 2017, Leighton sent an email to the facilities mapping division of Southern California Edison (SCE), requesting information on high voltage powerlines and facilities within 350 feet of the site. A copy of the e-mail is included in Appendix C. Leighton received a letter from the facilities mapping division of SCE, dated June 14, 2017, with enclosed existing SCE overhead and underground facilities inventory maps for the project area and vicinity (Appendix C). According to the maps, there are no SCE high-voltage power transmission lines in the project area at the distances and voltages mentioned above within 350 feet of the project area (Appendix C). Additionally, the two SCE easements described in the Title Report (Appendix F) of the JAMS campus are located more than 350 feet southeast from the project area.

2.3 Airports, Railroads, and Major Roads

2.3.1 <u>Airports</u>

According to CCR Title 5 §14011(k), the district must follow recommendations of the State Superintendent of Public Instruction report based upon the Department of Transportation (DOT), Division of



Aeronautics, findings, if the proposed site is within two nautical miles of the center line of an airport runway or proposed runway as required by ECS §17215. If the site is within two nautical miles of an airport runway, the CDE will notify the Aeronautics Program, Office of Airports. The Division of Aeronautics shall investigate the proposed site and, within 30 working days after receipt of the notice, shall submit to the local governing board a written report and its recommendations concerning acquisition of the site.

As a part of the school site screening process, the proximity of the school site to airport runways should be evaluated within the designated 2.0-nautical mile search radius. Leighton reviewed 7.5-minute series USGS topographic maps and the Los Angeles County Thomas Brothers Map Guide, recent aerial photographs, and performed a site reconnaissance of the Site and surrounding area. The Santa Monica Airport located at 3223 Donald Douglas Loop South in Santa Monica, California 90405 was identified as being located within 2.0 nautical miles of the Site (Figure 2). JAMS was built in the mid-1930s. Because the school site was acquired before January 1, 1966, requirements for the California Department of Education to provide notice to the Department of Transportation (DOT) Aeronautics Program, Office of Airports do not apply to this project for improvements at the existing school site as referenced in the link below:

(http://www.cde.ca.gov/ls/fa/sf/schoolsiteguide.asp).

2.3.2 Railroads

The CCR Title 5 §14010(d) established the following regulations pertaining to proximity to railroads states: "*If the proposed site is within* 1,500 feet of a railroad track easement, a safety study shall be done by a competent professional trained in assessing cargo manifests, frequency, speed, and schedule of railroad traffic, grade, curves, type and condition of track need for sound or safety barriers, need for pedestrian and vehicle safeguards at railroad crossings, presence of high pressure gas lines near the tracks that could rupture in the event of a derailment, preparation of an evacuation plan".

Leighton reviewed 7.5-minute series USGS topographic maps, the Thomas Brothers Map Guide, recent aerial photographs, and performed a



site reconnaissance of the Site and surrounding area. Railroads were not identified within 1,500 feet of the subject site.

According to the March 2010 MND, the nearest railroad track easement is the Exposition Right of Way located approximately 4,035 feet southeast of the site.

2.3.3 Major Roads

The CCR Title 5 §14010(e), states: "The site shall not be adjacent to a road or freeway that any site-related traffic and sound level studies have determined will have safety problems or sound levels which adversely affect the educational program." The proximity of the site to major roads should be assessed within the designated 500-foot search radius. Leighton reviewed 7.5-minute series USGS topographic maps, the Thomas Brothers Map Guide, recent aerial photographs, and performed a site reconnaissance of the Site and surrounding area. Major roads were not identified within 500 feet of the Site.

2.4 <u>Hazardous Air Emissions</u>

The ECS §17213(b) requires the local education agency (LEA) to consult with the administering agency and the local air pollution control district or air quality management district to identify facilities within a quarter mile of the proposed site that might reasonably be anticipated to emit hazardous air emissions or handle hazardous materials, substances, or wastes and shall provide written notification of those findings.

On June 6, 2017, Leighton submitted a written request to the South Coast Air Quality Management District (SCAQMD) via email requesting information about known facilities with the potential to emit hazardous or acutely hazardous air emissions located within 0.25-mile of the site (Appendix C). Leighton reviewed the SCAQMD Facility Information Details (FINDS) database results in the Radius Report (Appendix D) and no significant SCAQMD permitted facilities likely to impact the proposed development were found within a 0.25-mile radius of the subject site. Permits for diesel internal combustion engine emergency generators and gas station dispensers were noted. Due to air emissions being limited to carbon monoxide (CO), nitrogen oxides (NO_x) and particulate matter 10 microns (PM_{10}), the potential risk to the site from hazardous air emissions from surrounding facilities appears to be low.



Overall, it is Leighton's opinion that the proposed site improvements to the existing campus are not expected to create a new or exacerbate an existing safety hazard to students from hazardous air emitters.

2.5 Aboveground Storage Tank and Propane Tank Survey

The CCR Title 5 §14010 (h) requires that the site shall not be located near an above-ground water or fuel storage tank or within 1,500 feet of the easement of an above-ground or underground pipeline that can pose a safety hazard as determined by a risk analysis study, conducted by a competent professional, which may include certification from a local public utility commission.

As part of the field reconnaissance on May 25, 2017, Leighton performed a visual assessment for above ground storage tanks (ASTs) and propane tanks in a 1,500-foot radius of the subject site. No ASTs were identified within 1,500 feet of the Site. One aboveground propane tank was identified just outside the search radius at the 76 Gas Station at the south corner of the intersection of Pico Boulevard and 20th Street. Due to this propane tank being outside the search radius, it is not considered significant.

2.6 <u>Hazardous Waste Disposal Site</u>

According to ECS §17213 (a) (1), the governing board of a school district may not approve a project involving the acquisition of a school site by a school district, unless the property purchased or to be built upon is not the site of a current or former hazardous waste disposal site or solid waste disposal site, unless if the site was a former solid waste disposal site, the governing board of the school district concludes that the wastes have been removed.

Based on the following findings, the JAMS campus does not appear to have current or former use as a hazardous waste disposal site or solid waste disposal site.

- The site is currently developed as a school campus.
- A search of available regulatory databases, did not identify records that would indicate that the JAMS campus property has been formerly used as a hazardous waste disposal site or solid waste disposal site. Specifically, no records showing the JAMS campus as a waste disposal site were found in the RCRA-TSDF, CA SWF/LF, CA WMUDS/SWAT, CA SWRCY, CA Haulers,



Indian ODL, Debris Region 9, ODI, CA LDS, or other databases. The EDR Radius Report showing the search results is provided in Appendix D.

2.7 2008 Phase I Environmental Site Assessment (ESA) and 2009 Addendum

As detailed in ECS §17213.1, as a condition of receiving state funding, prior to the construction of a project or acquisition of a school site, a school district shall have a Phase I ESA prepared for the school site, or proceed directly to a preliminary environmental assessment (PEA). The Phase I ESA shall recommend that either (A) a further investigation of the site is not required, or (B) a PEA is needed. A Phase I ESA and/or PEA is a standalone document that is not part of the general scope of an Environmental Hazard Assessment, but discussion of the Phase I ESA has been included in this report for convenience.

A Phase I ESA report was not provided to Leighton for review; however, PBS&J's March 2010 MND indicates that a December 2008 Phase I ESA report and September 2009 Addendum were prepared by LFR, Inc. in 2008/2009. According to PBS&J, LFR, Inc. identified recognized environmental conditions (RECs), such as the presence of lead-based paint (LBP), asbestos containing materials (ACMs), and lead and termiticides affected soils. According to PBS&J, the subsequent addendum was prepared in September 2009 to further investigate the RECs identified in the Phase I ESA, and evaluate whether the RECs pose a significant threat to human health or the environment. The report addressed RECs, as follows:

"According to the Phase I ESA, the California Environmental Protection Agency's Hazardous Waste Information System for Annual Manifest (HAZNET) database lists the Proposed Project site for the following: (1) disposal of polychlorinated biphenyls (PCBs) and materials containing PCBs; (2) disposal of inorganic solid waste, waste oil and mixed oil, off specification, aged, or surplus organics, laboratory waste chemicals and household waste; and (3) disposal of asbestos-containing waste. However, there are no violations listed for the disposal of these materials. Although there is no evidence of specific on-site releases identified on the Project site, based on the age of on-site structures, lead and pesticide affected soil is likely present on the Project site, and would likely require additional investigation per Department of Toxic Substance Control (DTSC) requirements.

As part of the Phase I Addendum, soil samples were collected to address the potential RECs on the Project site, and identify the presence and extent of



lead- and pesticide-affected soil on the Project site. The Phase I Addendum confirmed the presence of lead and pesticide affected soils with maximum concentrations of carcinogenic compounds exceeding the 10E-6 cancer risk target threshold. In order to reduce this risk to human health to de minimus conditions, a Removal Action Work Plan (RAW) has been developed to identify and evaluate viable remedial alternatives for the remediation of soil affect with lead and pesticides as well as the elimination of potential exposure pathways. The approach to remediation of the soil at the Proposed Project site contained in the RAW is based on the Comprehensive Environmental Response, Compensation and Liability Act (CERCLA) removal process and focuses on the physical removal and appropriate disposal of affected soil, and on obtaining a No Further Action designation for the Proposed Project site based on an analysis of risk to human health. The RAW utilizes safety and accidental exposure avoidance standards consistent with EPA and DTSC technical standards.

Additionally, a Hazardous Materials Survey Report was prepared in April 2009 to determine the presence of hazardous materials in the structures identified for modernization or demolition activities, to facilitate the development of abatement specifications and the eventual removal of all impacted hazardous material prior to the modernization and demolition activities. Asbestos containing materials (ACMs) and lead-containing materials were identified in structures planned for demolition or modernization activities.

Recommendations of the Hazardous Survey Report, the Phase I Addendum and the RAW have been incorporated into this document as mitigation measures MM HAZ-1 and MM HAZ-2.

<u>MM HAZ-1</u>: Prior to the scheduled demolition of Buildings D, E, F, and G all items identified and listed in Section 4 (Other Hazardous Materials), in addition to materials listed in Table II (ACM), and Table V (Lead) of the Hazardous Materials Survey Report must be removed in accordance with applicable federal, state, and local regulations. Perform a follow-up inspection of Buildings D, E, F, and G prior to demolition to confirm the hazardous items have been removed to an acceptable level per DTSC requirements before commencing with demolition activities. Prior to the scheduled modernization of all Buildings P, Q, and T and the Fire Safety Upgrade activities, all items identified and listed in Section 4 (Other Hazardous Materials), in addition to



materials listed in Table II (ACM) and Table V (Lead) of the Hazardous Materials Survey Report must be removed in accordance with applicable federal, state, and local regulations. Perform a follow-up inspection of the site prior to the modernization to confirm the hazardous items have been removed to an acceptable level per DTSC requirements before commencing with demolition activities.

MM HAZ-2: Following the completion of demolition and modernization activities, the Removal Action Work Plan prepared for the Proposed Project will be implemented. Lead and pesticide affected soils identified in the Phase I Environmental Site Assessment Addendum prepared for the Proposed Project would be excavated and disposed of off-campus, and the Proposed Project site would be cleaned to an acceptable level as per DTSC requirements. After confirming that the affected soils has been removed, through the collection of soil samples in the excavation areas, the excavation would be backfilled and compacted with imported clean soil, and a Completion Report would be prepared documenting the removal and present analytical result for the confirmation samples. Soils removed from the Project site will transported in accordance with the Removal Action Work Plan Transportation Plan and will comply with the May 1994 Interim Final Guidance for Preparation of Transportation Plans at Hazardous Substance Release Sites prepared by the California Environmental Protection Agency, DTSC. Upon completion of remediation activities, a human health screen evaluation will be conducted on the final confirmation sampling data set to ensure that the detected analytes is at or below the target of 1 x10-6 and that the cumulative Health Index (HI) from any detected analytes is at or below the carcinogenic Health Index of 1.0.

<u>MM HAZ-3</u>: In the event that previously unknown or unidentified soil and/or groundwater contamination that could present a threat to human health or the environment is encountered during construction in the Proposed Project area, construction activities in the immediate vicinity of the contamination shall cease immediately. If contamination is encountered, a Risk Management Plan shall be prepared and implemented that (1) identifies the contaminants of concern and the potential risk each contaminant would pose to human health and the environment during construction and post-development and (2) describes measures to be taken to protect workers, and the public from exposure to potential site hazards. Such measures could include a range of options, including but not limited to, physical site controls during construction,



remediation, long-term monitoring, post-development maintenance or access limitations, or some combination thereof. Depending on the nature of contamination, if any, appropriate agencies shall be notified (e.g., City of Santa Monica Fire Department). If needed, a Site Health and Safety Plan that meets Occupational Safety and Health Administration requirements shall be prepared and in place prior to commencement of work in any contaminated area.

Implementation of mitigation measures MM HAZ-1, MM HAZ-2, and MM HAZ-3, and adherence to all local, state, and federal regulations would reduce potentially significant impacts due to reasonably foreseeable upset or accident conditions involving the release of hazardous materials into the environment during construction activities. The impact would be less than significant with mitigation incorporated."

The District has indicated to Leighton that mitigation measures for the current proposed site improvement project for RECs, such as potential LBP, ACMs, and lead and termiticide affected soils, will be properly addressed by others.



3.0 CONCLUSIONS AND RECOMMENDATIONS

Leighton reviewed readily available information regarding pipelines within 1,500 feet, electrical transmission lines within 350 feet, airport runways within two (2) nautical miles, railroads within 1,500 feet, major roadways within 500 feet, hazardous air emissions within 0.25-miles, and ASTs and propane tanks within 1,500 feet of the proposed improvements at the school site. The responses received from the utilities and agencies contacted, reconnaissance of the subject site and surrounding area, and Leighton's review of readily available information indicate the following:

- Hazardous liquid pipelines, including petroleum, were not identified within 1,500 feet of the Site.
- High-volume water pipelines were identified within 1,500 feet of the site. No high-volume pipelines were identified on the subject site. A rupture of the identified water lines located offsite within the local roadways would be expected to drain to existing storm drains and curb lines located along the roadways and generally flow away from the subject site. With implementation of one of the measures from MM HAZ-5, concerns regarding high volume water pipelines will be further reduced. Leighton also recommends that future development plans continue to be above the grade of the local roadways near school property lines to preserve current surface drainage along roadways toward existing curb lines and away from the subject site, if feasible.
- High-pressure sewer pipelines were not identified within 1,500 feet of the Site.
- High-pressure natural gas transmission pipelines were not identified within 1,500 feet of the Site.
- High voltage electrical transmission lines were not identified within 350 feet of the Site. The CDE requirements per CCR Title 5 §14010(c) require that the property line of the site even if it is a joint use agreement as described in subsection §14010(o) shall be at least the following distance from the edge of respective power line easements concerning high voltage electrical transmission lines: (1) 100 feet for 50-133 kilovolts (kV) line, (2) 150 feet for 220-230 kV line, and (3) 350 feet for 500-550 kV line.
- The Santa Monica Airport was identified within 2.0 nautical miles of the Site (Figure 2). JAMS was founded in the 1930's. Because the school site was acquired before January 1, 1966, requirements for the California Department of Education to provide



notice to the Department of Transportation (DOT) Aeronautics Program, Office of Airports do not apply to this project for improvements at the existing school site.

- Railroad tracks were not identified within 1,500 feet of the Site.
- No major roads were identified within 500 feet of the JAMS campus.
- Facilities requiring air quality permits were identified located within 0.25-miles of the site (Appendix D). The permits identified in Appendix D are generally limited to carbon monoxide (CO), nitrogen oxides (NOx) and particulate matter 10 microns (PM₁₀) emissions. As such, the potential risk to the site from hazardous air emissions from surrounding facilities appears to be low.
- The District has indicated to Leighton that mitigation measures for the current proposed site improvement project for RECs, such as potential LBP, ACMs, and lead and termiticide affected soils, will be properly addressed by others.

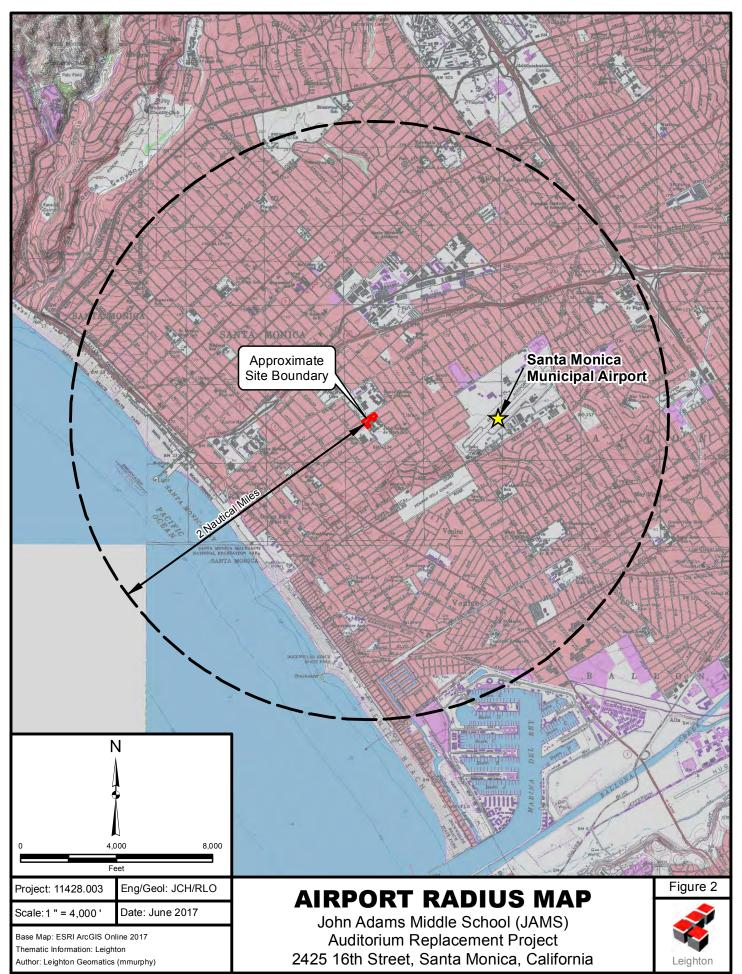
A pipeline certification form has not been included in this report due to the Stage 2 Pipeline Risk Analysis that was completed for the site and resulting mitigation measure (MM HAZ-5) discussed above.

No environmental hazards were identified within the specified search radius that would adversely affect the proposed improvements at JAMS with the mitigation measures noted above incorporated.





Map Saved as P:\Drafting\11428\006\Maps\11428-006_F01_SLM_2017-06-19.mxd on 6/19/2017 5:16:31 PM



Map Saved as P:\Drafting\11428\006\Maps\11428-006_F02_ARM_2017-06-28.mxd on 6/28/2017 3:57:38 PM



ap Saved as P:\Drafting\11428\006\Maps\11428-006_F03_BLM_2017-06-28.mxd on 6/28/2017 3:30:20 PM

APPENDIX A

References



APPENDIX A

References

- ATC Associates, Inc. 2009 Hazardous Materials Survey Report of John Adams Middle School Santa Monica Malibu Unified School District, 2425 16th Street, Santa Monica, California 90405. April 17.
- California Department of Education, 2000, *School Site Selection and Approval Guide*, School Facilities Planning Division.
- California Department of Education, 2007, 2007 Guidance for Protocol for School Site Risk Analysis Volume 1, Section 4.7.6, Pipeline Risk Estimate Calculations, p. 4-60, <u>http://www.cde.ca.gov/ls/fa/sf/protocol07.asp</u>.
- California Code of Regulations, Title 5, Division 1, Chapter 13, Subchapter 1, §§14010 and 14213.1.

California Education Code §§17213 and 17210.

EDR Radius Map Report, May 22, 2017.

- LFR, Inc. 2008. Phase I Environmental Site Assessment, John Adams Middle School, Measure BB Project, 2425 16th Street Santa Monica, California. December 11.
 - —, 2009, Phase I Environmental Site Assessment Addendum, John Adams Middle School, Replacement of Classroom Buildings E, F, and G, New Administration, Modernization and Site Improvements Project, 2425 16th Street Santa Monica, California. September 23.
 - ——, 2009, Pipelines, Water Tanks, Aboveground Fuel Storage Tanks, and Power Lines, California Department of Education (CDE) Checklist Item, John Adams Middle School, Science and Technology Building and Site Improvements Project, 2425 Sixteenth Street, Santa Monica, California. April 19.
- ——, 2009, Removal Action Work Plan, John Adams Middle School, Replacement of Classroom Buildings E, F, and G, Administration, Modernization and Site Improvement Project, 2425 Sixteenth Street, Santa Monica, California. September 30.



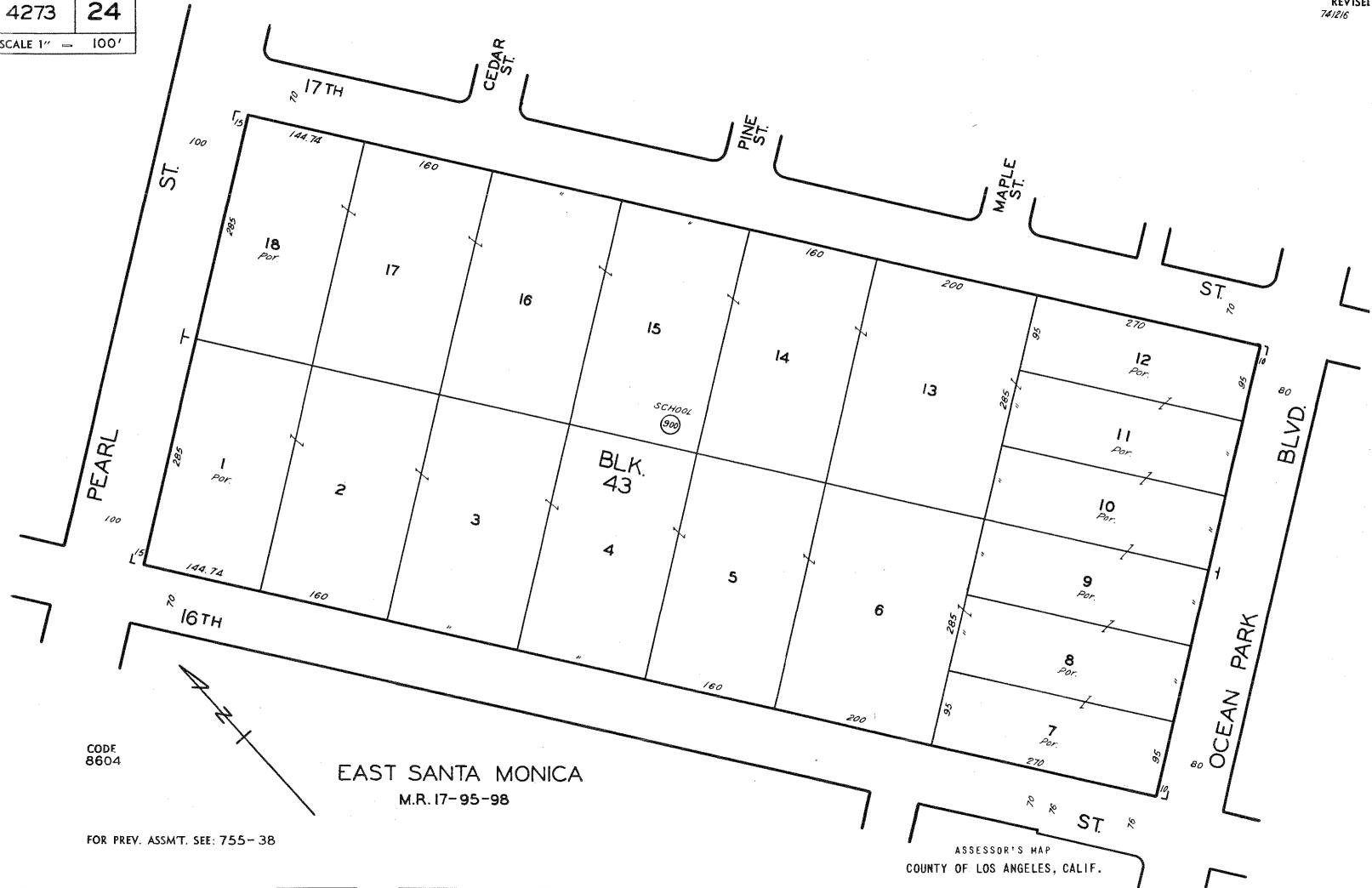
- —, 2009, Stage 2 Pipeline Risk Analysis of Eight High-Volume Water Pipelines Located Within 1,500 Feet of John Adams Middle School, 2425 16th Street, Santa Monica, California. September 3.
- ——, 2009. Transportation Plan for Removal Action Work Plan, John Adams Middle School, Replacement of Classroom Buildings E, F, and G, Administration, Modernization, and Site Improvement Project, 2425 Sixteenth Street, Santa Monica, California. September 25.
- NETR Online, 2017, Historic Aerials, <u>http://www.historicaerials.com/</u>, accessed June 6, 2017.
- PBS&J, 2010, Mitigated Negative Declaration (MND), John Adams Middle School Replacement of Classroom Buildings E, F, & G, New Administration Modernization and Site Improvements Project, 2425 16th Street, Santa Monica, California 90405, dated March 2010, with Mitigation Monitoring and Reporting Program dated April 2010 (Appendix E).
- Rand McNally, 2015, *The Thomas Guide 54th Edition*, Orange and Los Angeles Counties.
- United States Geological Survey (USGS), Topographic Map, *Beverly Hills, California Quadrangle* USGS 2012.



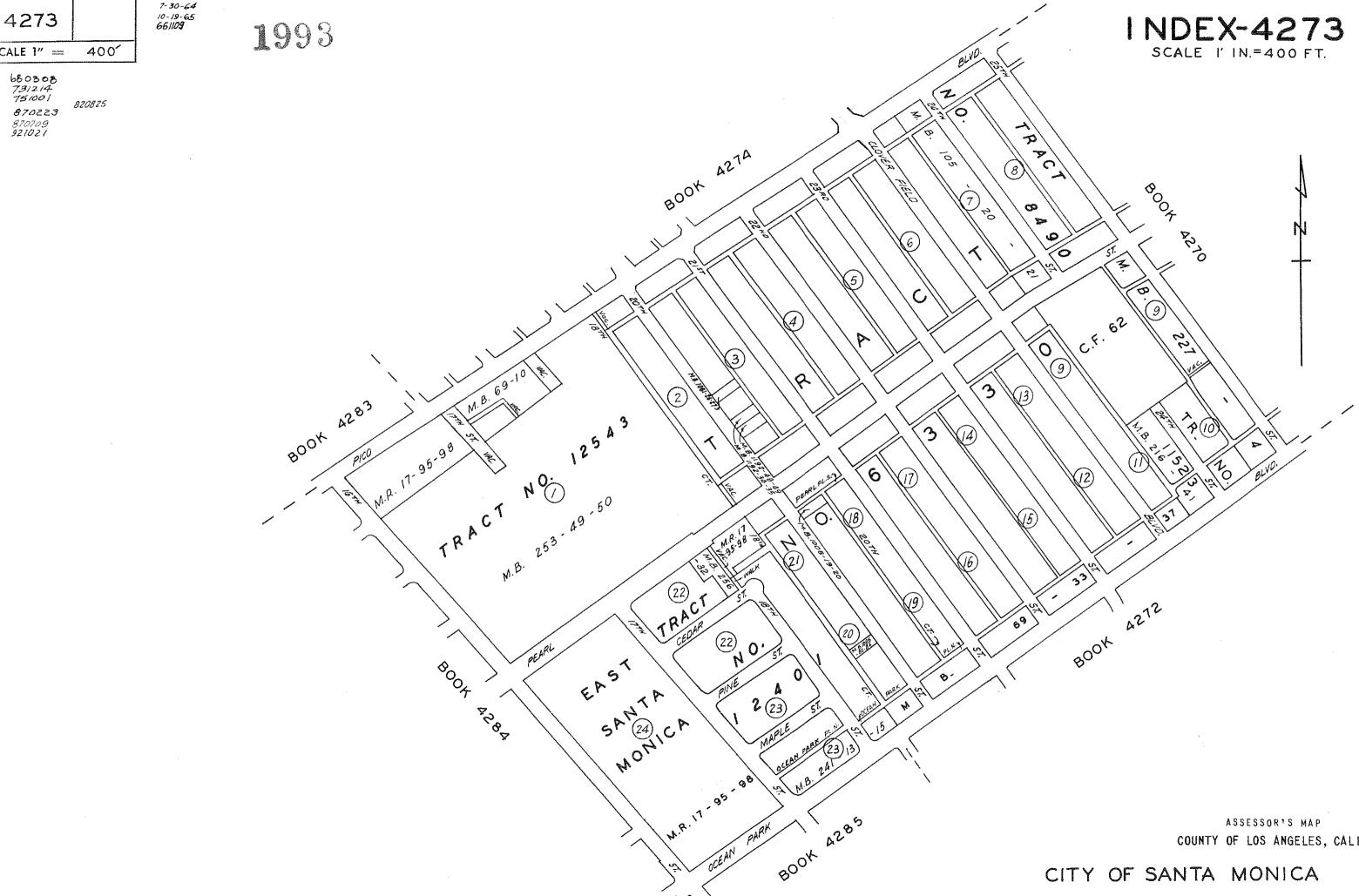
APPENDIX B

County Assessor's Parcel Maps









COUNTY OF LOS ANGELES, CALIF.

APPENDIX C

Records of Communication





June 6, 2017

Project No. 11428.006

Southern California Gas Company Attention: **Distribution (Santa Monica)** Fax: 909-305-8261

Leighton Consulting, Inc. (Leighton Consulting) is serving as environmental consultant to the Santa Monica -Malibu Unified School District Facility Improvement Projects (FIP) Department and is preparing an Environmental Hazard Report for proposed improvements at the John Adams Middle School (JAMS) site located at 2425 16th Street in the City of Santa Monica, Los Angeles County, California. The Los Angeles County Assessor's Office identifies the property as Assessor Parcel Number (APN) 4273-024-900. Enclosed is a copy of the Thomas Bros Guide page showing Map 671, with the site location.

We have reviewed the online Gas Transmission and High Pressure Distribution Pipeline Interactive Map – LA. The information we would like to confirm is:

- 1. Are there any high pressure pipelines within 1,500 feet of this school site?
- 2. What diameter are those pipelines?
- 3. What are their normal operating pressures?
- 4. What types of gas do the pipelines convey?

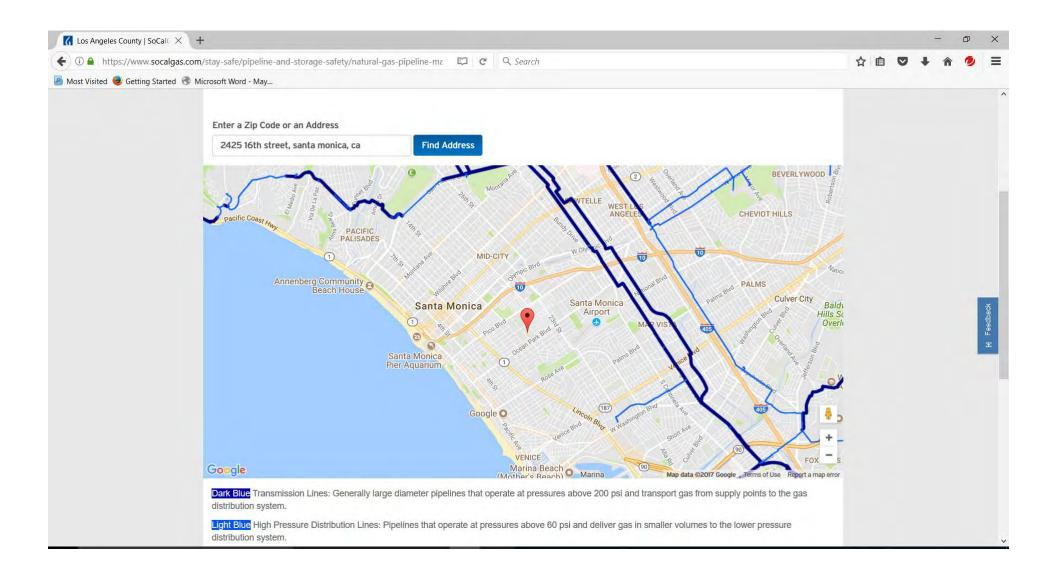
Pursuant to Public Resources Code Section 21151.8 and Education Code Section 17213, Leighton Consulting would like to request pipeline information for the subject property. Leighton Consulting is requesting any information concerning above or below ground pipelines at or within 1,500 feet of the school site or other environmental concerns your company may have on file associated with this site.

Thank you very much for your time and assistance. Please contact me at (949) 302-8495 or via email at bsteever@leightongroup.com if you have any questions or need additional information.

Respectfully submitted, LEIGHTON CONSULTING, INC.

Becky Steever Staff Geologist (949) 302-8495 (949) 250-1114 (fax) BSteever@leightongroup.com

Attachment: Thomas Bros Guide Page



From:	SoCalGasTransmissionUtilityRequest <socalgastransmissionutilityrequest@semprautilities.com></socalgastransmissionutilityrequest@semprautilities.com>
Sent:	Thursday, June 22, 2017 7:02 AM
То:	Becky Steever
Subject:	0769-17NC563
Attachments:	0769-17NC563.pdf; 0769-17NC563_A.pdf

To Becky Steever,

Attached is a letter from the Transmission Department of SoCalGas notifying you that we do not have any transmission gas lines or facilities in the vicinity of the above mentioned project.

Please see attached letter for additional information.

The reference number for this project is: DCF: 0769-17NC563. Please reference this number when contacting us.

Thank you,

Luis Ramirez Pipeline Planning Assistant SOCALGASTRANSMISSIONUTILITYREQUEST@SEMPRAUTILITIES.COM



TO HELP THE ENVIRONMENT AND TO EXPEDITE RESPONSES, PLEASE SEND FUTURE PROJECTS AND CORRESPONDING ATTACHMENTS VIA EMAIL: <u>SoCalGasTransmissionUtilityRequest@semprautilities.com</u>



Luis Ramirez Pipeline Planning Assistant

> 9400 Oakdale Blvd Chatsworth, CA 91311

LRamirez5@semprautilities.com

June 22, 2017

Leighton Consulting, Inc. 17781 Cowan Suite 140 Irvine, CA 92614

Email: Becky Steever - Bsteever@leightongroup.com

- Subject: Project No. 11428.006 Leighton Consulting, Inc is serving as environmental consultant to the Santa Monica-Malibu Unified School District Facility Improvement Project (FIP) Department and is preparing an Environmental Hazard Report for proposed improvements at the John Adams Middle School (JAMS) site located at 2425 16th Street in the Clty of Santa Monica, Los Angeles
- DCF: 0769-17NC563

The Transmission Department of SoCalGas does not operate any facilities within your proposed improvement. However, SoCalGas **Northwest** Distribution Region may maintain and operate facilities within your project scope.

To assure no conflict with the **Northwest** Distribution's pipeline system, please e-mail them at **NorthwestDistributionUtilityRequest@semprautilities.com**.

Sincerely,

Luis Ramirez Pipeline Planning Assistant LRamirez5@semprautilities.com



Leighton Consulting, Inc.

A LEIGHTON GROUP COMPANY

June 6, 2017

Project No. 11428,006

Southern California Gas Company Attention: Distribution (Santa Monica) Fax: 909-305-8261

Leighton Consulting, Inc. (Leighton Consulting) is serving as environmental consultant to the Santa Monica -Malibu Unified School District Facility Improvement Projects (FIP) Department and is preparing an Environmental Hazard Report for proposed improvements at the John Adams Middle School (JAMS) site located at 2425 16th Street in the City of Santa Monica, Los Angeles County, California. The Los Angeles County Assessor's Office identifies the property as Assessor Parcel Number (APN) 4273-024-900. Enclosed is a copy of the Thomas Bros Guide page showing Map 671, with the site location.

We have reviewed the online Gas Transmission and High Pressure Distribution Pipeline Interactive Map - LA. The information we would like to confirm is:

- 1. Are there any high pressure pipelines within 1,500 feet of this school site?
- What diameter are those pipelines?
 What are their normal operating pressures?
- 4. What types of gas do the pipelines convey?


Pursuant to Public Resources Code Section 21151.8 and Education Code Section 17213, Leighton Consulting would like to request pipeline information for the subject property, Leighton Consulting is requesting any information concerning above or below ground pipelines at or within 1,500 feet of the school site or other environmental concerns your company may have on file associated with this site.

Thank you very much for your time and assistance. Please contact me at (949) 302-8495 or via email at bsteever@leightongroup.com if you have any questions or need additional information.

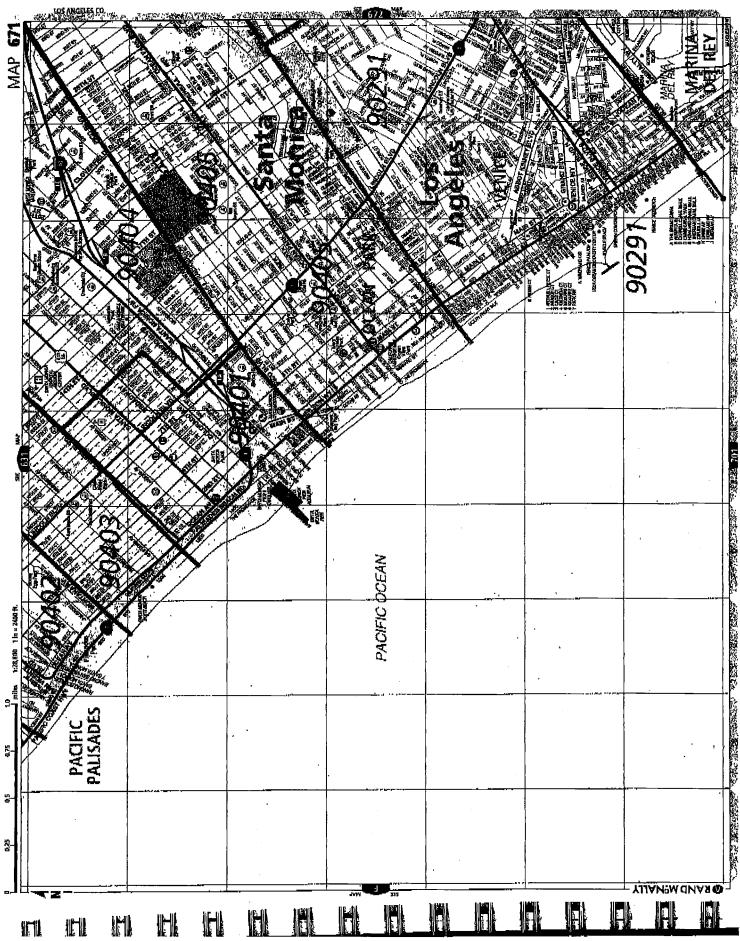
Respectfully submitted, LEIGHTON CONSULTING, INC.

Becky Steever Staff Geologist (949) 302-8495 (949) 250-1114 (fax) BSteever@leightongroup.com

Attachment: Thomas Bros Guide Page



17781 Cowan, Suite 140, Irvine, CA 92814, Phone: (949) 250-1421; FAX (949) 250-1114 www.leightongao.com



From:	Vazquez, Gamaliel <gvazquez@semprautilities.com></gvazquez@semprautilities.com>
Sent:	Friday, June 30, 2017 9:53 AM
То:	Julie Harriman
Subject:	RE: 43-2017-06-00079 2425 16TH STREET LEIGHTON CONSULTING, INC.

Hi Julie,

According to our database we have no high pressure pipeline 1500 feet from address provided. Everything is medium pressure. Thank you

Gamaliel "Gama" Vazquez

Planning Associate SOCalGas – Northwest Region Compton Headquarters 701 N. Bullis Rd, Compton, CA 90224 310-605-2194 gvazquez@semprautilities.com

From: Julie Harriman [mailto:jharriman@leightongroup.com]
Sent: Friday, June 30, 2017 9:37 AM
To: Vazquez, Gamaliel
Subject: [EXTERNAL] RE: 43-2017-06-00079 2425 16TH STREET LEIGHTON CONSULTING, INC.

Dear Gama,

We received the attached correspondence from Sempra's Pipeline Planning which has directed us to contact the Northwest region. Would you please verify whether there are any high pressure pipelines with the Northwest Distribution's pipeline system within 1500 feet of the John Adams Middle School property located at 2425 16th Street in Santa Monica, CA? Or please forward this query to the appropriate person. We already have the maps, so we do not need the maps again.

Thank you, Julie Harriman, PE Leighton Consulting, Inc. 949-572-8129

From: Vazquez, Gamaliel [mailto:GVazquez@semprautilities.com] Sent: Friday, June 30, 2017 8:07 AM To: Julie Harriman Subject: 43-2017-06-00079 2425 16TH STREET LEIGHTON CONSULTING, INC.

Hello Julie,

Please refer to Job ID# 43-2017-06-00079 when referring to this project.

Thanks,

Gamaliel "Gama" Vazquez

Planning Associate SOCalGas – Northwest Region Compton Headquarters 701 N. Bullis Rd, Compton, CA 90224 310-605-2194 gvazquez@semprautilities.com

This email originated outside of Sempra Energy. Be cautious of attachments, web links, or requests for information.



July 17, 2017

To whom it may concern,

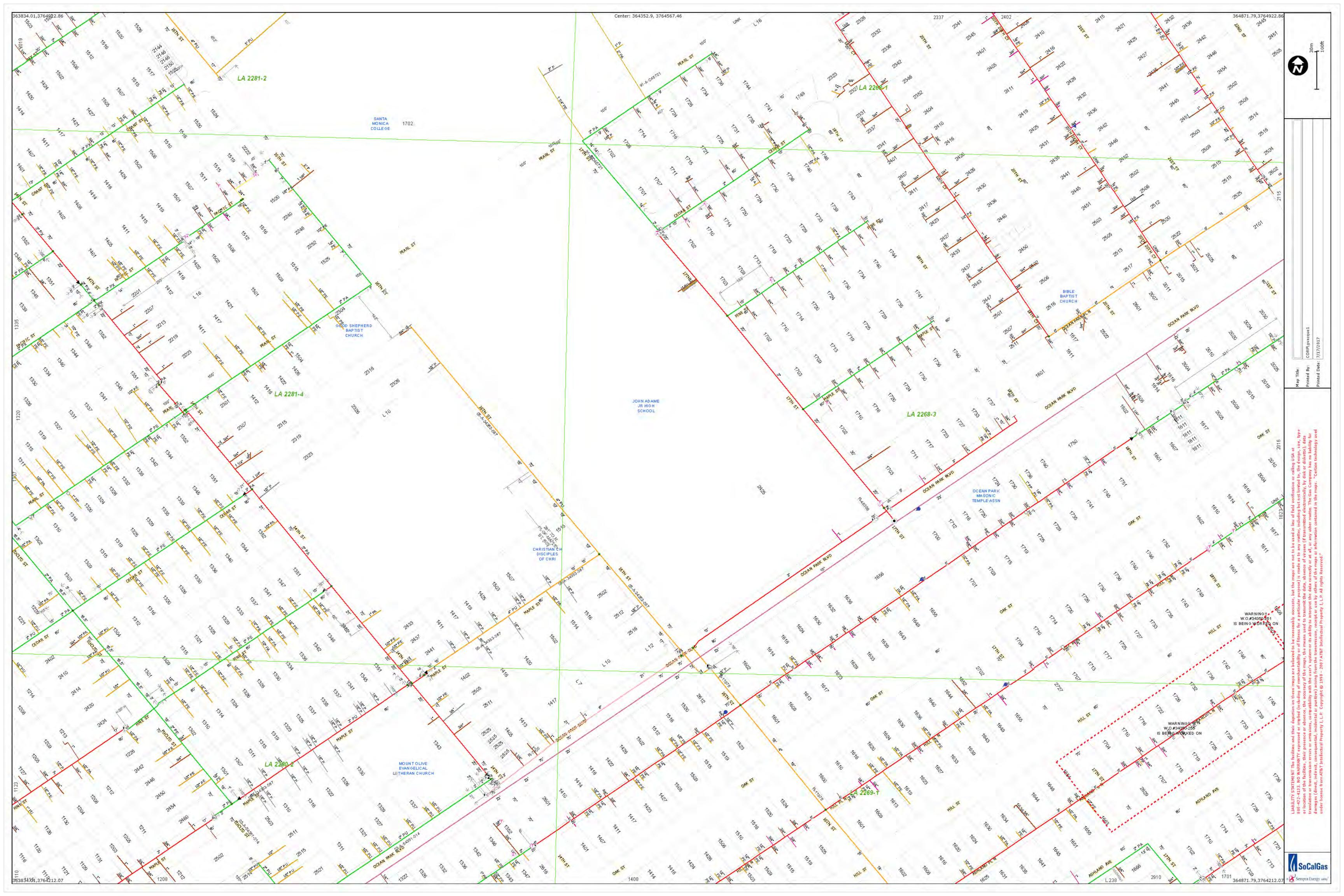
Enclosed is a copy of our Atlas Sheets with the approximate locations of our gas mains for you to post to your proposed project plans. There also may be service laterals coming from mains that are not identified on the plans. The dimensions and locations of the mains are believed to be reasonably correct but are not guaranteed.

The depths of our facilities vary and can only be confirmed by pot holing, or some other acceptable method of taking elevations.

It is extremely important that you furnish us with "signed" final plans, before construction, including profiles and subsequent plan revisions as soon as they are available. A minimum of twelve (12) weeks is needed to analyze the plans and design alterations for any conflicting facilities. Depending on the magnitude of the work involved, additional time may be required to clear the conflict.

Underground Service Alert (USA), (800) 442-4133 or (800) 227-2600, must be notified 48 hours prior to commencing work. Please keep us informed of construction schedules, pre-construction meetings, etc., so that we can schedule our work accordingly. If no action is taken on this project within 24 months, plans will be discarded.

Gamaliel Vazquez Planning Associate





June 6, 2017

Project No. 11428.006

Office of the State Fire Marshal Pipeline Safety Division VIA FACSIMILE: (916)-263-3399

Leighton Consulting, Inc. (Leighton Consulting) is serving as environmental consultant to the Santa Monica -Malibu Unified School District Facility Improvement Projects (FIP) Department and is preparing an Environmental Hazard Report for proposed improvements at John Adams Middle School (JAMS) site located at 2425 16th Street in the City of Santa Monica, Los Angeles County, California. The Los Angeles County Assessor's Office identifies the property as Assessor Parcel Number (APN) 4273-024-900. Enclosed is a copy of the Thomas Bros Guide page showing Map 671, with the site location.

Pursuant to Public Resources Code Section 21151.8 and Education Code Section 17213, Leighton Consulting would like to request pipeline information for the subject property. Leighton Consulting is requesting any information concerning above or below ground pipelines at or within 1,500 feet of the school site or other environmental concerns the State Fire Marshall may have on file associated with this site.

Thank you very much for your time and assistance. Please contact me at (949) 302-8495 or via email at bsteever@leightongroup.com if you have any questions or need additional information.

Respectfully submitted, LEIGHTON CONSULTING, INC.

Becky Steever Staff Geologist (949) 302-8495 (949) 250-1114 (fax) BSteever@leightongroup.com

Attachment: Thomas Bros Guide Page

7 007 Z 0 11 10. Z 0 1 AX 040 Z 30 1114		
**	********	
**	* TX REPORT ***	
**	*****	
TRANSMISSION OK		
TX/RX NO	0356	
RECIPIENT ADDRESS	919162633399	
DESTINATION ID		
ST TIME	06/06 10:24	
TIME USE	01'38	
PAGES SENT	2	
RESULT	0 K	



Leighton Consulting, Inc.

A LEIGHTON GROUP COMPANY

June 6, 2017

Project No. 11428,006

001

Office of the State Fire Marshal Pipeline Safety Division VIA FACSIMILE: (916)-263-3399

Leighton Consulting, Inc. (Leighton Consulting) is serving as environmental consultant to the Santa Monica -Malibu Unified School District Facility Improvement Projects (FIP) Department and is preparing an Environmental Hazard Report for proposed improvements at John Adams Middle School (JAMS) site located at 2425 16th Street in the City of Santa Monica, Los Angeles County, California. The Los Angeles County Assessor's Office identifies the property as Assessor Parcel Number (APN) 4273-024-900. Enclosed is a copy of the Thomas Bros Guide page showing Map 671, with the site location.

Pursuant to Public Resources Code Section 21151.8 and Education Code Section 17213, Leighton Consulting would like to request pipeline information for the subject property. Leighton Consulting is requesting any information concerning above or below ground pipelines at or within 1,500 feet of the school site or other environmental concerns the State Fire Marshall may have on file associated with this site.

Thank you very much for your time and assistance. Please contact me at (949) 302-8495 or via email at bsteever@leightongroup.com if you have any questions or need additional information.



Office of the State Fire Marshal

Pipeline Safety Division P.O. Box 944246 Sacramento, CA 94244-2460

Request ID: 06062017SFM001

TO: LEIGHTON CONSULTING, INC BECKY STEEVER 17781 COWAN, STE. 140 IRVINE, CA 92814

> Phone: 9492501421 Fax: 949501114

PIPELINE LOCATION REQUEST FOR:

16TH STREET SANTA MONICA, CA 90405

LOS ANGELES Thomas Brothers Book Page 671, Grid F2

THERE ARE NO PIPELINES JURISDICTIONAL TO THE STATE FIRE MARSHAL IN THE AREA FOR WHICH YOU HAVE INQUIRED.

- FOR NATURAL GAS PIPELINES PLEASE CONTACT YOUR LOCAL GAS COMPANY

- FOR OTHER TYPES OF PIPELINE PLEASE CONTACT THE DIVISION OF OIL AND GAS AT (714) 816-6847

- FOR PUBLIC UTILITIES PLEASE CONTACT THE PUBLIC UTILITIES COMMISSION AT (415) 703-2782

Disclaimer: The pipeline information and data represented in this correspondence varies in accuracy, scale, origin and completeness and may be changed at any time without notice. While the Office of the State Fire Marshal, Pipeline Safety Division (OSFM/PSD) makes every effort to provide accurate information, OSFM/PSD makes no warranties as to the suitability of this product for any particular purpose. Any use of this information is at the user's own risk.

For further information or suggestions regarding the data on this site, please contact the Office of the State Fire Marshal, Pipeline Safety Division at P.O. Box 944246, Sacramento, CA 94244 or call (916) 445-8477.

FROM:	Lisa Dowdy	
Phone:	(916) 445-8477	
Fax:	(916) 445-8526	



June 6, 2017

Project No. 11428.006

Underground Service Alert of Southern California P.O. Box 77070 Corona, California 92877-0102 Phone #: 811

Leighton Consulting, Inc. (Leighton Consulting) is serving as environmental consultant to the Santa Monica - Malibu Unified School District Facility Improvement Projects (FIP) Department and is preparing an Environmental Hazard Report for proposed improvements at John Adams Middle School (JAMS) site located at 2425 16th Street in the City of Santa Monica, Los Angeles County, California. The Los Angeles County Assessor's Office identifies the property as Assessor Parcel Number (APN) 4273-024-900. Enclosed is a copy of the Thomas Bros Guide page showing Map 671, with the site location.

Pursuant to Public Resources Code Section 21151.8 and Education Code Section 17213, Leighton Consulting would like to request a design stage look-up in the form of an Underground Service Alert for Utility members within a 1,500 foot radius from the proposed school site project. Enclosed is a copy of the Thomas Bros Guide page showing Map 671, with the site location.

Thank you very much for your time and assistance. Please contact me at (949) 302-8495 or via email at bsteever@leightongroup.com if you have any questions or need additional information.

Respectfully submitted, LEIGHTON CONSULTING, INC.

Becky Steever Staff Geologist (949) 302-8495 (949) 250-1114 (fax) BSteever@leightongroup.com

Attachment: Thomas Bros Guide Page



Underground Service Alert

Of Southern California

June 7, 2017

Becky Steever Leighton 17781 Cowan Irvine, CA 92614

Enclosed are the current members who have asked for notification in the area of your proposed project. Our members supply this information and while Underground Service Alert of Southern California strives to keep the data updated, this is the most recent information that has been provided.

Remember to go online at <u>www.digalert.org</u> or call <u>811</u> at least 2 working days (not including date of notification) before your project begins to get the lines marked out.

If you have any questions, please contact me at 951-808-8112 or sue@digalert.org.

Sincerely,

Sue Erbe

Sue Erbe Assistant Manager

Design Lookup on 06/06/17 10:44 AM County: LOS ANGELES Place: MALIBU Grids: 0671H06

CITYLA

CITY OF LOS ANGELES RECORDS SECTION 1149 S BROADWAY #200 LOS ANGELES, CA 90015 (213)847-1498

NEXTGLAVEN

CROWN CASTLE- LA & VEN BRYANT LOWE 2000 CORPORATE DR CANONSBURG, PA 15317 (724)416-2193 FIBERDIGTEAM@CROWNCASTLE.COM

UVZIRWN UTILIQUEST 4 FRONTIER -IRWINDALE JERRY RUIZ

, CA (909)469-6343 LAWP3 LADWP-JOINT LOCATING UNDERGROUND STRUCTURE DESIGN 111 N HOPE ST RM 813 LOS ANGELES, CA 90012 (213)367-2659

SCG3Z6 SC GAS - SANTA MONICA ZAKEE SINGLETON 701 N BULLIS RD COMPTON, CA 90221 (310)605-7931 ZSINGLETON@SEMPRAUTILITIES.COM

WILCON WILSHIRE CONNECTION LLC NOC 624 S GRAND AVE #1200 LOS ANGELES, CA 90017 (213)542-0100 NOC@WILCON.COM

From: Sent: To: Subject:	noreply@digalert.org Thursday, June 8, 2017 9:03 AM Becky Steever DigAlert Confirmation for Ticket A71590233-00A
EMLCFM 00303A USAS 06/08/	17 09:02:45 A71590233-00A NORM NEW GRID
California. This is an a your DigAlert. For your	erground Service Alert of Southern utomatically generated confirmation of safety, please respect and protect the ully around the marked utility lines.
This email comes from an DO NOT REPLY BACK TO THIS	automated program that is NOT MONITORED. EMAIL.
	06/08/17 Time: 08:39 Oper: PEG Chan: 200 06/08/17 Time: 09:02 Oper: PEG Revision: 00A
Company: LEIGHTON CONSULT Co Addr: 17781 COWAN City&St: IRVINE, CA Phone: 949-302-8495 Ext: Formn: JULIE HARRIMAN Email: BSTEEVER@LEIGHTONG	Zip: 92614 Call back: 7AM-5PM
Delineated: Y Delineated Method: WHITEP Address: 2425 Stre X/ST 1 : PEARL ST MPM 1: MPM 2: Locat: BOUNDED AREA: AP : PEARL ST CONT S/W : 130FT AT THIS POIN : 130FT TO STARTING	et:16TH ST
Excav Enters Into St/Side	walk: N
-	0312 8.471908 34.016083/-118.470068 8.468235 34.012491/-118.466395
Boring: N Explosives: N Re-Mark: N	Vacuum: N
Work : EVIRONMENTAL HAZAR Wkend: N Night: N Work date: 06/12/17 Time: Instruct : MARK BY Wrk order: 11428.006 Done for : SANTA MONICA M	17:01 Priority: 2 Permit: NOT REQUIRED
Tkt Exp: 07/06/17	

Mbrs :		
ATTDSOUTH AT&T DISTRIBUTION - PHONE	ATT DAMAGE PREVENTION HO	510-645-2929
MCISOCAL MCI (VERIZON BUSINESS) FIBE	FIBER SECURITY DEPT	800-624-9675
SCE1012 SCE TRANSMISSION	KRIS WALSH	949-533-6137
SCG3Z6 SC GAS - SANTA MONICA	LEAD DISPATCHER	800-427-8894
SMO15DIST C/OF SANTA MONICA-SWDTL	NANCY, LAURA	310-458-8531
USCE42 UTILIQUEST 4 SCE- SANTA MONIC	SC EDISON PERSONNEL	800-611-1911
USCE83SFS UTILIQUEST 4 SCE TELECOM-F	TELECOM CONTROL CENTER	800-655-8844
UTWCNC39 UTILIQUEST/CHARTER SE CNTL	ROBERT REIHS	818-778-5030
UVZIRWN UTILIQUEST/ FRONTIER -IRWNDA	REPAIR CALL CENTER	800-921-8101



June 6, 2017

Project No. 11428.006

Mr. Martin Wells California Division of Oil, Gas, and Geothermal Resources (DOGGR) Cypress, California 90630-4731 Fax#: (714) 816-6853

Leighton Consulting, Inc. (Leighton Consulting) is serving as environmental consultant to the Santa Monica -Malibu Unified School District Facility Improvement Projects (FIP) Department and is preparing an Environmental Hazard Report for proposed improvements at the **John Adams Middle School (JAMS)** site located at **2425 16th Street** in the City of Santa Monica, Los Angeles County, California. The Los Angeles County Assessor's Office identifies the property as Assessor Parcel Number (APN) 4273-024-900. Enclosed is a copy of the Thomas Bros Guide page showing Map 671, with the site location.

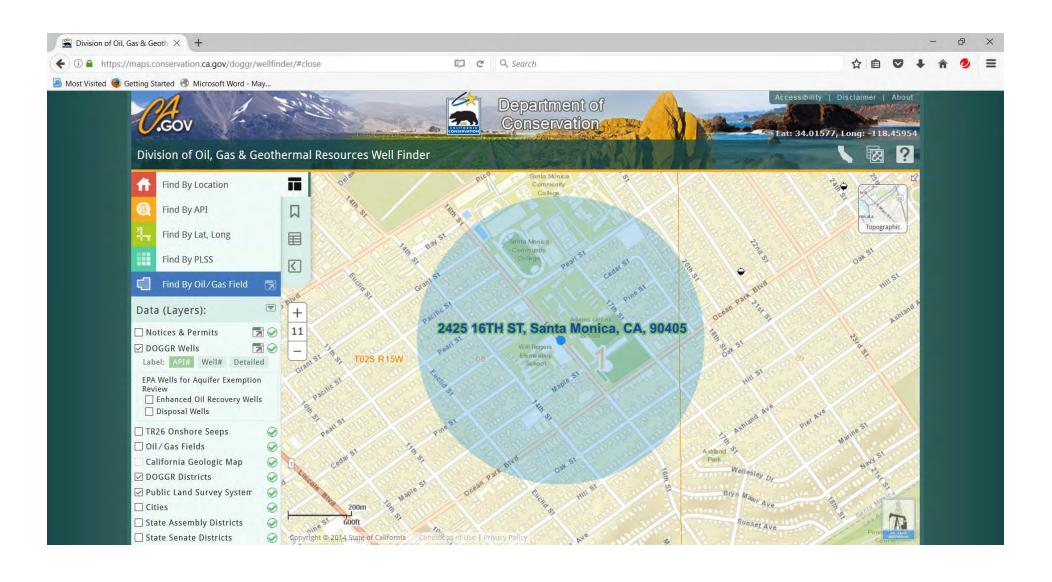
Pursuant to Public Resources Code Section 21151.8 and Education Code Section 17213, Leighton Consulting would like to request pipeline information for the subject property. Leighton Consulting is requesting any information concerning above or below ground pipelines at or within 1,500 feet of the school site or other environmental concerns your company may have on file associated with this site.

Thank you very much for your time and assistance. Please contact me at (949) 302-8495 or via email at bsteever@leightongroup.com if you have any questions or need additional information.

Respectfully submitted, LEIGHTON CONSULTING, INC.

Becky Steever Staff Geologist (949) 302-8495 (949) 250-1114 (fax) BSteever@leightongroup.com

Attachment: Thomas Bros Guide Page



***	:************
***	: TX REPORT ***
***	***********
TRANSMISSION OK	
TX/RX NO	0352
RECIPIENT ADDRESS	917148166853
DESTINATION ID	
ST TIME	06/06 09:55
TIME USE	00'37
PAGES SENT	2
RESULT	OK



Leighton Consulting, Inc.

A LEIGHTON GROUP COMPANY

June 6, 2017

Project No. 11428.006

Mr. Martin Wells California Division of Oil, Gas, and Geothermal Resources (DOGGR) Cypress, California 90630-4731 Fax#: (714) 816-6853

Leighton Consulting, Inc. (Leighton Consulting) is serving as environmental consultant to the Santa Monica -Malibu Unified School District Facility Improvement Projects (FIP) Department and is preparing an Environmental Hazard Report for proposed improvements at the **John Adams Middle School (JAMS)** site located at **2425 16th Street** in the City of Santa Monica, Los Angeles County, California. The Los Angeles County Assessor's Office identifies the property as Assessor Parcel Number (APN) 4273-024-900. Enclosed is a copy of the Thomas Bros Guide page showing Map 671, with the site location.

Pursuant to Public Resources Code Section 21151.8 and Education Code Section 17213, Leighton Consulting would like to request pipeline information for the subject property. Leighton Consulting is requesting any information concerning above or below ground pipelines at or within 1,500 feet of the school site or other environmental concerns your company may have on file associated with this site.

Thank you very much for your time and assistance. Please contact me at (949) 302-8495 or via email at bsteever@leightongroup.com if you have any questions or need additional information.

Respectfully submitted,

From:	Greg deVinck <greg.devinck@smgov.net></greg.devinck@smgov.net>
Sent:	Wednesday, June 7, 2017 10:27 AM
То:	Becky Steever
Cc:	Carlos Rosales; Jaime Gomez; Julie Harriman
Subject:	RE: Request for Information Related to Proposed Improvements at John Adams Middle School

Hello Becky. Please use this <u>LINK</u> to get the information you are seeking.

Here is the address of the link, <u>https://www.smgov.net/Departments/PublicWorks/ContentCivEng.aspx?id=8907</u>

Greg de Vinck, P.E., LEED AP Principal Civil Engineer

City of Santa Monica | Civil Engineering 1437 4th Street, Suite 300 | Santa Monica CA 90401 310.458.8733 O | 310.393.4425 F

From: Carlos Rosales
Sent: Wednesday, June 07, 2017 7:02 AM
To: Greg deVinck <Greg.deVinck@SMGOV.NET>
Cc: Jaime Gomez <Jaime.Gomez@SMGOV.NET>
Subject: FW: Request for Information Related to Proposed Improvements at John Adams Middle School

Hello Greg,

Can you please have one of guys there respond/provide the information below?

Thanks, Carlos

From: Becky Steever [mailto:BSteever@leightongroup.com]
Sent: Tuesday, June 6, 2017 10:33 AM
To: Carlos Rosales <<u>Carlos.Rosales@SMGOV.NET</u>>; Jaime Gomez <<u>Jaime.Gomez@SMGOV.NET</u>>
Cc: Julie Harriman <<u>iharriman@leightongroup.com</u>>
Subject: Request for Information Related to Proposed Improvements at John Adams Middle School

Good Morning,

Leighton Consulting, Inc. (Leighton Consulting) is serving as environmental consultant to the Santa Monica - Malibu Unified School District Facility Improvement Projects (FIP) Department and is preparing an Environmental Hazard Report for proposed improvements at the **John Adams Middle School (JAMS)** site located at **2425 16th Street** in the City of Santa Monica, Los Angeles County, California. The Los Angeles County Assessor's Office identifies the property as Assessor Parcel Number (APN) 4273-024-900. Enclosed is a copy of the Thomas Bros Guide page showing Map 671, with the site location.

We would appreciate it if you could:

- Indicate the pipe size for water mains within 1,500 feet of the school project site. Leighton is trying to identify pipes that are 12" diameter and larger.
- If you can provide GIS maps showing water mains around the school between 11th and 23rd and between Delaware and Ashland.
- If available, Leighton would also like a copy of the relevant Pressure Map.

Pursuant to Public Resources Code Section 21151.8 and Education Code Section 17213, Leighton Consulting would like to request pipeline information for the subject property. Leighton Consulting is requesting any information concerning above or below ground pipelines at or within 1,500 feet of the school site or other environmental concerns the City of Santa Monica may have on file associated with this site. A copy of this letter has also been faxed to 909-305-8261.

This project is on an accelerated schedule for the school, so the sooner the better.

Thank you very much for your time and assistance. Please contact me at (949) 302-8495 or via email at <u>bsteever@leightongroup.com</u> if you have any questions or need additional information.

Becky Steever

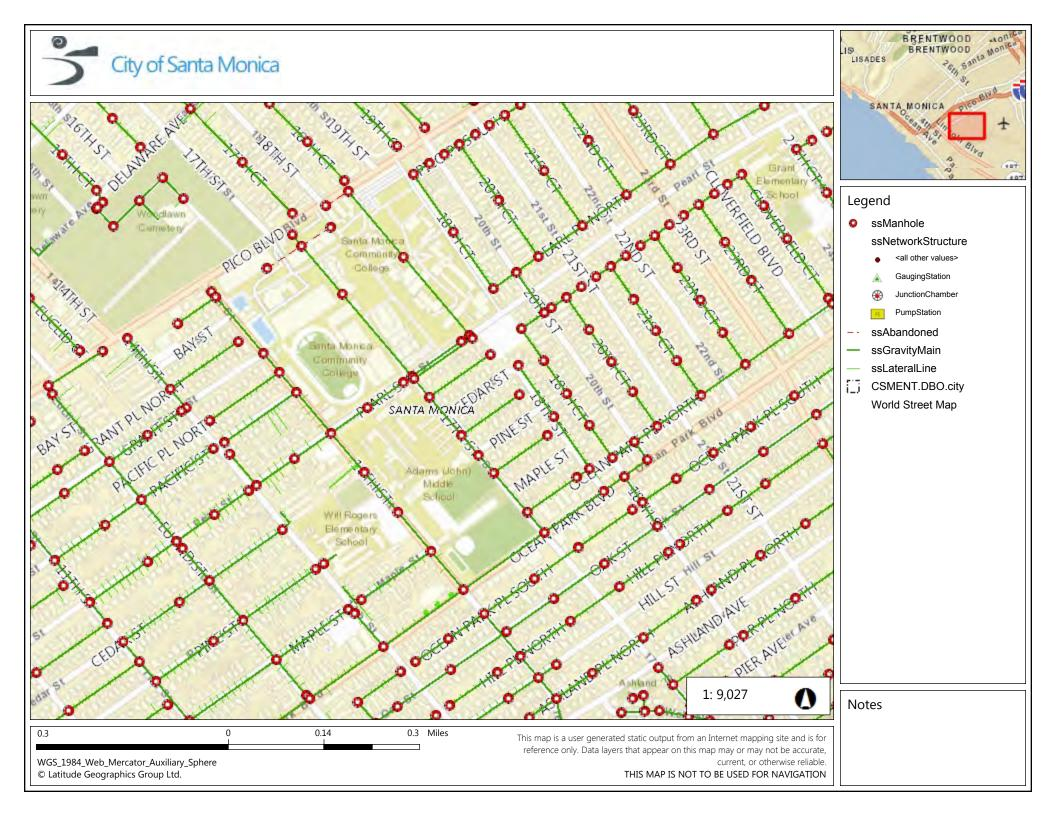
Staff Geologist 17781 Cowan Irvine, Ca 92614 Cell – 949.302.8495 Office – 949.681.4251 Fax – 949.250.1114

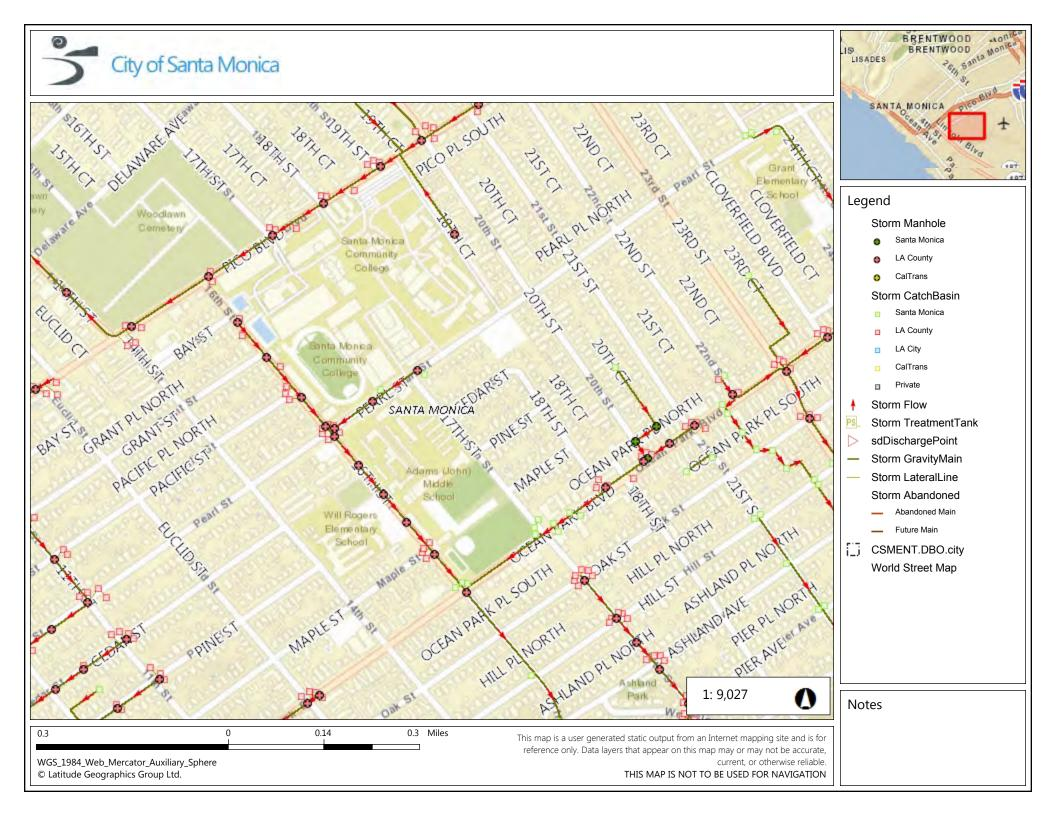
Leighton Solutions You Can Build On

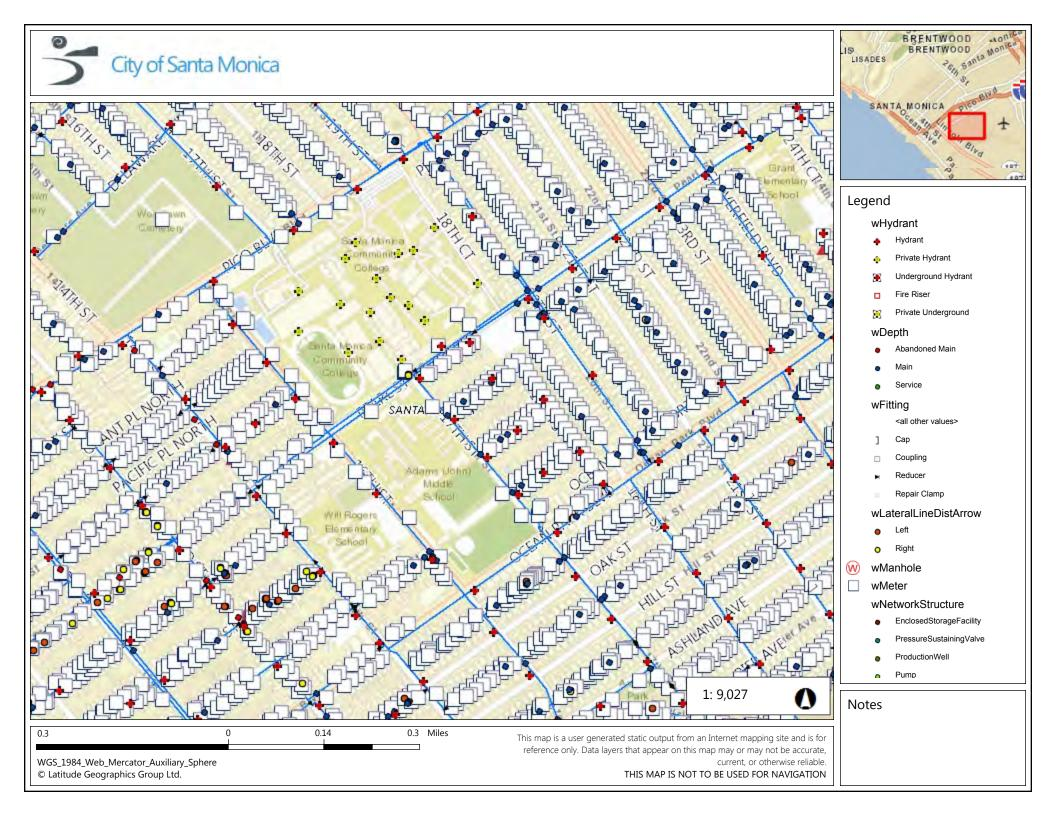
The information accompanying this email transmission may contain confidential or legally privileged information that is intended only for the use of the individual or entity named in this message. If you are not the intended recipient, you are hereby notified that any disclosure, copying, distribution or reliance upon the contents of this email is strictly prohibited. If you receive this email in error, please immediately notify the sender by reply e-mail and destroy all copies of the communication and any attachments

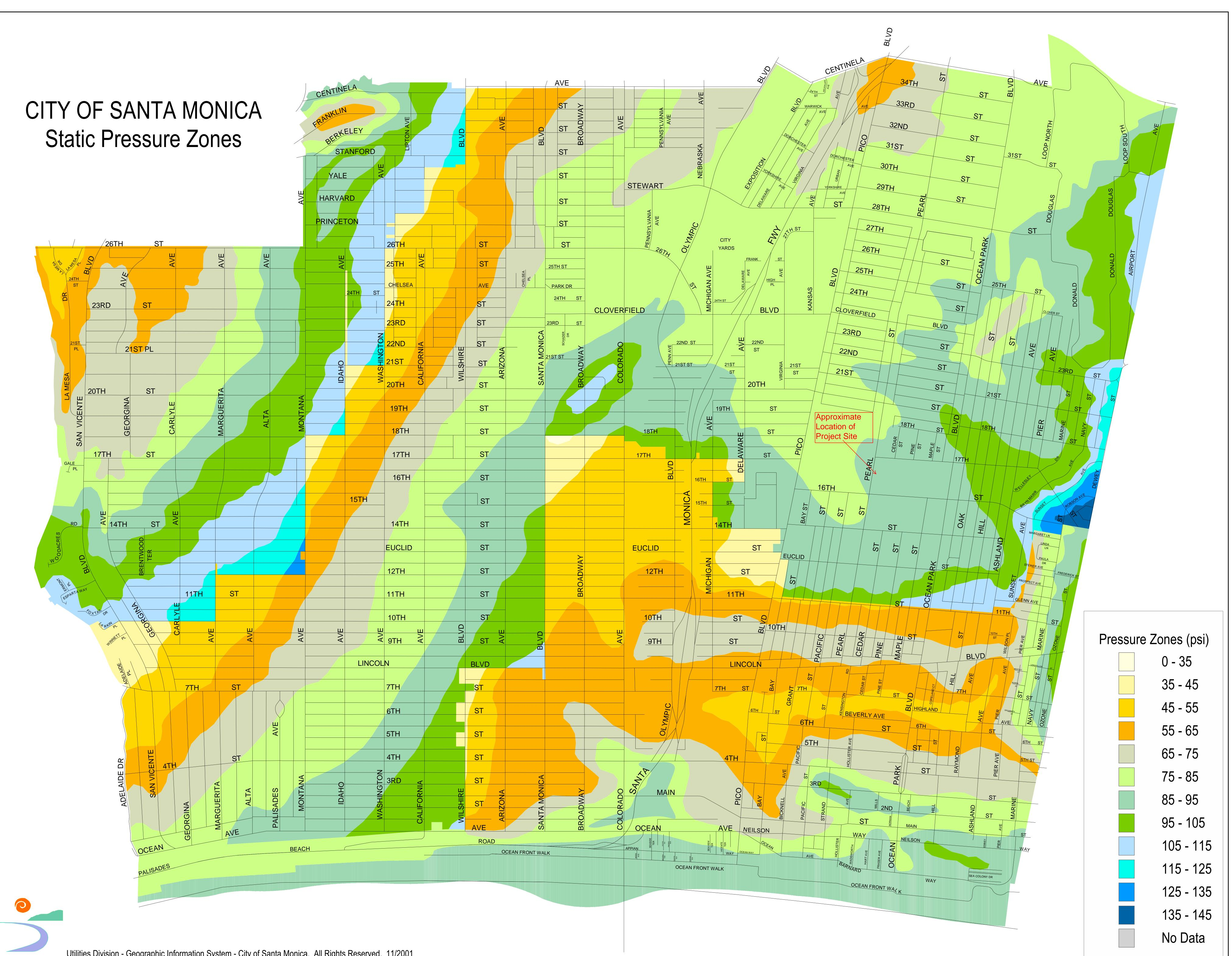


Please don't print this e-mail unless you really need to.









Good Morning,

I am requesting information on existing above and below ground power line easements for the completion of an Environmental Hazard Report for proposed improvements at the John Adams Middle School (JAMS) site located at 2425 16th Street in the City of Santa Monica, Los Angeles County, California. The Los Angeles County Assessor's Office identifies the property as Assessor Parcel Number (APN) 4273-024-900.

Attached is a copy of the Thomas Bros Guide page showing Map 671, with the site location. I am interested in the locations of power lines that are within 350 feet of the proposed school site as indicated on the attached map. Please provide the following information:

- The power line alignment and depth of cover if buried; and
- Operating voltages in the power line easements within 350 feet of the school site.

Please send a map and any information you may have to my attention at the following address or reply via email.

Please call me if you have any questions.

Becky Steever

Staff Geologist 17781 Cowan Irvine, Ca 92614 Cell – 949.302.8495 Office – 949.681.4251 Fax – 949.250.1114

Leighton

Solutions You Can Build On

The information accompanying this email transmission may contain confidential or legally privileged information that is intended only for the use of the individual or entity named in this message. If you are not the intended recipient, you are hereby notified that any disclosure, copying, distribution or reliance upon the contents of this email is strictly prohibited. If you receive this email in error, please immediately notify the sender by reply e-mail and destroy all copies of the communication and any attachments



Please don't print this e-mail unless you really need to.

Hi Becky,

We have no sewer pipelines under pressure in the vicinity of the question areas. Also note that we have sewer pipelines that range from 8" to 18" in that vicinity.

Danny Gomez / Wastewater Operations Supervisor / Water Resources Division City of Santa Monica / 2500 Michigan Ave / Santa Monica, Ca 90404 Office: 310-458-8533 / danny.gomez@smgov.net

From: Becky Steever [mailto:BSteever@leightongroup.com]

Sent: Tuesday, June 06, 2017 10:34 AM

To: Danny Gomez <Danny.Gomez@SMGOV.NET>

Cc: Julie Harriman <jharriman@leightongroup.com>

Subject: Request for Information Related to Proposed Improvements at John Adams Middle School

Good Morning,

Leighton Consulting, Inc. (Leighton Consulting) is serving as environmental consultant to the Santa Monica - Malibu Unified School District Facility Improvement Projects (FIP) Department and is preparing an Environmental Hazard Report for proposed improvements at the **John Adams Middle School (JAMS)** site located at **2425 16th Street** in the City of Santa Monica, Los Angeles County, California. The Los Angeles County Assessor's Office identifies the property as Assessor Parcel Number (APN) 4273-024-900. Enclosed is a copy of the Thomas Bros Guide page showing Map 671, with the site location.

We would appreciate it if you could:

- Tell us if there are any sewer pipelines under pressure within 1.500 feet of the project site at JAMS. The area in question is roughly between 11th and 23rd and between Delaware and Ashland.
- If there are any sewer pipelines under pressure Leighton would like to know the diameter of the pipelines

Pursuant to Public Resources Code Section 21151.8 and Education Code Section 17213, Leighton Consulting would like to request pipeline information for the subject

property. Leighton Consulting is requesting any information concerning above or below ground pipelines at or within 1,500 feet of the school site or other environmental concerns the City of Santa Monica may have on file associated with this site. A copy of this letter has also been faxed to 909-305-8261.

This project is on an accelerated schedule for the school, so the sooner the better.

Thank you very much for your time and assistance. Please contact me at (949) 302-8495 or via email at <u>bsteever@leightongroup.com</u> if you have any questions or need additional information.

Becky Steever

Staff Geologist 17781 Cowan Irvine, Ca 92614 Cell – 949.302.8495 Office – 949.681.4251 Fax – 949.250.1114

Leighton

Solutions You Can Build On

The information accompanying this email transmission may contain confidential or legally privileged information that is intended only for the use of the individual or entity named in this message. If you are not the intended recipient, you are hereby notified that any disclosure, copying, distribution or reliance upon the contents of this email is strictly prohibited. If you receive this email in error, please immediately notify the sender by reply e-mail and destroy all copies of the communication and any attachments



Please don't print this e-mail unless you really need to.

/06/2017 09:58 FAX 949 250 11	14 LEIGHTON GROUP	2001

	*** TX REPORT ***	

TRANSMISSION	ΟK	
TX/RX NO	0353	
RECIPIENT ADD	DRESS 919093058261	
DESTINATION 1	ID	
ST TIME	06/06 09:56	
TIME USE	02'11	
PAGES SENT	2	
RESULT	OK	



Leighton Consulting, Inc.

A LEIGHTON GROUP COMPANY

June 6, 2017

Project No. 11428.006

Southern California Gas Company Attention: **Distribution (Santa Monica)** Fax: 909-305-8261

Leighton Consulting, Inc. (Leighton Consulting) is serving as environmental consultant to the Santa Monica -Malibu Unified School District Facility Improvement Projects (FIP) Department and is preparing an Environmental Hazard Report for proposed improvements at the John Adams Middle School (JAMS) site located at 2425 16th Street in the City of Santa Monica, Los Angeles County, California. The Los Angeles County Assessor's Office identifies the property as Assessor Parcel Number (APN) 4273-024-900. Enclosed is a copy of the Thomas Bros Guide page showing Map 671, with the site location.

We have reviewed the online Gas Transmission and High Pressure Distribution Pipeline Interactive Map – LA. The information we would like to confirm is:

1. Are there any high pressure pipelines within 1,500 feet of this school site?

- 2. What diameter are those pipelines?
- 3. What are their normal operating pressures?
- 4. What types of gas do the pipelines convey?

Pursuant to Public Resources Code Section 21151.8 and Education Code Section 17213, Leighton Consulting would like to request pipeline information for the subject property. Leighton Consulting is requesting any information concerning above or below ground pipelines at or within 1,500 feet of the school site or other environmental concerns your company may have on file associated with this site.

Thank you very much for your time and assistance. Please contact me at (949) 302-8495 or via email at bsteever@leightongroup.com if you have any questions or need additional information.

From:	Jesus Enriquez <jesus.enriquez@sce.com></jesus.enriquez@sce.com>
Sent:	Tuesday, June 6, 2017 12:02 PM
То:	Becky Steever
Cc:	Ryan Whitmarsh
Subject:	RE: (External):Map Request for Proposed Improvements at
Attachments:	Developer & Customer FIM Request 2.10.14.pdf

Becky, on this email you will find the attached request form for our inventory maps. As far as your easement concern, I would suggest a title search otherwise I can get you involved with our real Estate department and you can work with them on the in s and outs on having them search for you. Please let me know.

Jesus Enriquez Southern California Edison Grid and Design Performance Manager 1924 Cashdan Street Compton, CA 90224 PAX: 35152 Phone: 310.608.5152 Fax: 310-608-5159 Mobile: 626.664.9728 email: jesus.enriquez@sce.com

From: Kris Walsh
Sent: Tuesday, June 06, 2017 9:26 AM
To: Becky Steever <BSteever@leightongroup.com>
Cc: Jesus Enriquez <Jesus.Enriquez@sce.com>; Ryan Whitmarsh <Ryan.Whitmarsh@sce.com>
Subject: RE: (External):Map Request for Proposed Improvements at

Good Morning Becky, For any map request please contact Jesus or Ryan.

Thank youKris

From: Becky Steever [mailto:BSteever@leightongroup.com]
Sent: Tuesday, June 06, 2017 9:18 AM
To: Map Requests; Kris Walsh
Cc: Julie Harriman
Subject: (External):Map Request for Proposed Improvements at

Good Morning,

I am requesting information on existing above and below ground power line easements for the completion of an Environmental Hazard Report for proposed improvements at the John Adams Middle School (JAMS) site located at 2425 16th Street in the City of Santa Monica, Los Angeles County, California. The Los Angeles County Assessor's Office identifies the property as Assessor Parcel Number (APN) 4273-024-900.

Attached is a copy of the Thomas Bros Guide page showing Map 671, with the site location. I am interested in the locations of power lines that are within 350 feet of the proposed school site as indicated on the attached map. Please provide the following information:

- The power line alignment and depth of cover if buried; and
- Operating voltages in the power line easements within 350 feet of the school site.

Please send a map and any information you may have to my attention at the following address or reply via email.

Please call me if you have any questions.

Becky Steever Staff Geologist 17781 Cowan Irvine, Ca 92614 Cell – 949.302.8495 Office – 949.681.4251 Fax – 949.250.1114

Leighton Solutions You Can Build On

The information accompanying this email transmission may contain confidential or legally privileged information that is intended only for the use of the individual or entity named in this message. If you are not the intended recipient, you are hereby notified that any disclosure, copying, distribution or reliance upon the contents of this email is strictly prohibited. If you receive this email in error, please immediately notify the sender by reply e-mail and destroy all copies of the communication and any attachments



Please don't print this e-mail unless you really need to.



June 14, 2017

Attn: Becky Steever Leighton Consulting Inc 17781 Cowan Irvine, CA 92614

Re: JOHN ADAMS MIDDLE SCHOOLS (JAMS)

Enclosed are copies of the existing Southern California Edison overhead and/or underground facilities inventory maps covering the area of your proposed project.

Southern California Edison Company believes this information is correct for purposes intended by the Company and assumes no liability for its accuracy.

Should you need to contact an SCE service planner please contact:

SCE PLANNING SUPERVISOR 1000 E Potrero Grande Dr Monterey Park, CA 91755 (323) 720-5263

When contacting the SCE service planner, please include copies of the facilities inventory maps that are being provided to you. **SENDING YOUR PLANS TO ANY ADDRESS OTHER THAN THE ONE LISTED WILL CAUSE A DELAYED RESPONSE.**

Thank you, and if you have any further questions, please call me at (714) 796-9932.

Kim Gurule Facilities Mapping Power Distribution

Enclosures

Bldg D P.O. Box 11982 Santa Ana, Ca 92711-1982





April 20, 2017

SUBJECT: Requests for Southern California Edison Facilities Inventory Map Information

As a reminder, the process for obtaining copies of SCE Facilities Inventory Maps (FIMs) is included. **Please** read carefully and save for future reference.

Important: Please Note ALL requesting parties will be charged for our services. NO EXCEPTIONS

1. Written requests may be submitted by "either": US mail or Email (no phone requests please):

(OR)

ONLY SEND "ONE" REQUEST TO AVOID DUPLICATION

*Southern California Edison *Attn: Map Requests Bldg D *1444 E. McFadden Ave *Santa Ana, CA 92705 Email Address: MapRequests@SCE.com

2. To keep charges to a minimum, specify whether "overhead and/or underground" facility maps are desired?

It is recommended that requests be *precise* about the location to be researched (listing all streets from point A to B, etc, on cover letter and map). Requests should define the exact project route or site using Thomas Brothers page, Google or Assessors map.
 (A "clearly marked/highlighted" map should accompany all requests). NO Large Tract maps please!

4. Please allow up to ten (10) business days from the receipt of the request by Facilities Mapping for standard processing. For non-standard or rush requests, handling fees of \$65.50 and up, will be added to the cost of maps.

<u>Hard copies of FIMs will be provided at a cost of \$13.55 per map</u>. Upon completion of the facilities research, copies of the existing facilities maps will be sent to the requester via U.S. Mail, United Parcel Service or FedEx (if requester provides an account number for courier service), or can be picked up at SCE's Santa Ana office with prior arrangements. For non-standard or rush requests, handling fees of \$65.50 and up, will be added to the cost of maps. An invoice for the cost of providing all maps and services will be sent to the requester within ten (10) business days.

Please be sure to include invoice stub AND write invoice number on your check and send to the address shown on the invoice to insure proper credit to your account and avoid delaying future map requests.

Delinquent payments will result in future map requests being delayed or "denied".

If you have any questions, please contact the undersigned at (714) 796-9932 OR maprequests@sce.com

Sincerely, Kim Gurule Program Analyst Facilities Mapping, Power Delivery Department



From:	Julie Harriman
Sent:	Wednesday, July 12, 2017 12:49 PM
То:	'Jesus Enriquez'
Subject:	RE: (External):RE: (External):Re: (External):Map Request for Proposed Improvements at

Jesus,

Thank you. 14th street is more than 350 feet from the school.

Thank you, Julie

From: Jesus Enriquez [mailto:Jesus.Enriquez@sce.com]
Sent: Wednesday, July 12, 2017 12:33 PM
To: Julie Harriman
Subject: RE: (External):RE: (External):Re: (External):Map Request for Proposed Improvements at

The nearest circuits we have on 14th street are 69kv lines

Jesus Enriquez Southern California Edison Grid and Design Performance Manager 1924 Cashdan Street Compton, CA 90224 PAX: 35152 Phone: 310.608.5152 Fax: 310-608-5159 Mobile: 626.664.9728 email: jesus.enriquez@sce.com

From: Julie Harriman [mailto:jharriman@leightongroup.com]
Sent: Tuesday, July 11, 2017 11:40 AM
To: Jesus Enriquez <<u>Jesus.Enriquez@sce.com</u>>
Subject: (External):RE: (External):Re: (External):Map Request for Proposed Improvements at

Jesus:

The John Adams Middle School (JAMS) site is located at 2425 16th Street in the City of Santa Monica, Los Angeles County, California. The Los Angeles County Assessor's Office identifies the property as Assessor Parcel Number (APN) 4273-024-900.

Thank you, Julie

From: Jesus Enriquez [mailto:Jesus.Enriquez@sce.com]
Sent: Tuesday, July 11, 2017 11:38 AM
To: Julie Harriman
Subject: RE: (External):Re: (External):Map Request for Proposed Improvements at

Please provide an address

Jesus Enriquez Southern California Edison Grid and Design Performance Manager 1924 Cashdan Street Compton, CA 90224 PAX: 35152 Phone: 310.608.5152 Fax: 310-608-5159 Mobile: 626.664.9728 email: jesus.enriquez@sce.com

From: Julie Harriman [mailto:jharriman@leightongroup.com]
Sent: Wednesday, June 28, 2017 11:59 PM
To: Jesus Enriquez <<u>Jesus.Enriquez@sce.com</u>>
Subject: (External):Re: (External):Map Request for Proposed Improvements at

Jesus,

We have reviewed the maps, and would like to verify that there are no high voltage transmission lines within 350 feet of John Adams Middle School in Santa Monica. Do you know who I can reach out to in order to verify this? Thank you, Julie Harriman, PE Leighton Consulting 949-572-8129

Sent from my Verizon, Samsung Galaxy smartphone

------ Original message ------From: Becky Steever <<u>BSteever@leightongroup.com</u>> Date: 6/8/17 9:25 AM (GMT-08:00) To: Julie Harriman <<u>jharriman@leightongroup.com</u>> Subject: FW: (External):Map Request for Proposed Improvements at

I didn't realize that this email wasn't sent to you originally.

Let me know if you would like me to follow up on the easement issue.

Becky

From: Jesus Enriquez [mailto:Jesus.Enriquez@sce.com]
Sent: Tuesday, June 06, 2017 12:02 PM
To: Becky Steever
Cc: Ryan Whitmarsh
Subject: RE: (External):Map Request for Proposed Improvements at

Becky, on this email you will find the attached request form for our inventory maps. As far as your easement concern, I would suggest a title search otherwise I can get you involved with our real Estate department and you can work with them on the in s and outs on having them search for you. Please let me know.

Jesus Enriquez

Southern California Edison

Grid and Design Performance Manager 1924 Cashdan Street Compton, CA 90224 PAX: 35152 Phone: 310.608.5152 Fax: 310-608-5159

Mobile: 626.664.9728

email: jesus.enriquez@sce.com

From: Kris Walsh
Sent: Tuesday, June 06, 2017 9:26 AM
To: Becky Steever <<u>BSteever@leightongroup.com</u>>
Cc: Jesus Enriquez <<u>Jesus.Enriquez@sce.com</u>>; Ryan Whitmarsh <<u>Ryan.Whitmarsh@sce.com</u>>
Subject: RE: (External):Map Request for Proposed Improvements at

Good Morning Becky,

For any map request please contact Jesus or Ryan.

Thank youKris

From: Becky Steever [mailto:BSteever@leightongroup.com]
Sent: Tuesday, June 06, 2017 9:18 AM
To: Map Requests; Kris Walsh
Cc: Julie Harriman
Subject: (External):Map Request for Proposed Improvements at

Good Morning,

I am requesting information on existing above and below ground power line easements for the completion of an Environmental Hazard Report for proposed improvements at the John Adams Middle School (JAMS) site located at 2425 16th Street in the City of Santa Monica, Los Angeles County, California. The Los Angeles County Assessor's Office identifies the property as Assessor Parcel Number (APN) 4273-024-900.

Attached is a copy of the Thomas Bros Guide page showing Map 671, with the site location. I am interested in the locations of power lines that are within 350 feet of the proposed school site as indicated on the attached map. Please provide the following information:

- The power line alignment and depth of cover if buried; and
- Operating voltages in the power line easements within 350 feet of the school site.

Please send a map and any information you may have to my attention at the following address or reply via email.

Please call me if you have any questions.

Becky Steever

Staff Geologist

17781 Cowan

Irvine, Ca 92614

Cell – 949.302.8495

Office – 949.681.4251

Fax – 949.250.1114

Leighton

Solutions You Can Build On

The information accompanying this email transmission may contain confidential or legally privileged information that is intended only for the use of the individual or entity named in this message. If you are not the intended recipient, you are hereby notified that any disclosure, copying, distribution or reliance upon the contents of this email is strictly prohibited. If you receive this email in error, please immediately notify the sender by reply e-mail and destroy all copies of the communication and any attachments





June 6, 2017

Project No. 11428.006

South Coast Air Quality Management District (SCAQMD) Email: PublicRecordsRequests@aqmd.gov

Leighton Consulting, Inc. (Leighton Consulting) is serving as environmental consultant to the Santa Monica - Malibu Unified School District Facility Improvement Projects (FIP) Department and is preparing an Environmental Hazard Report for proposed improvements at John Adams Middle School (JAMS) site located at 2425 16th Street in the City of Santa Monica, Los Angeles County, California. The Los Angeles County Assessor's Office identifies the property as Assessor Parcel Number (APN) 4273-024-900. Enclosed is a copy of the Thomas Bros Guide page showing Map 671, with the site location.

Pursuant to Public Resources Code Section 21151.8 and Education Code Sections 17210 - 17224, Leighton Consulting is requesting information regarding SCAQMD permitted facilities with potential to emit hazardous air pollutants located within 0.25 miles of the school project site. Enclosed is a copy of the Thomas Bros Guide page showing Map 671, with the site location.

Thank you very much for your time and assistance. Please contact me at (949) 302-8495 or via email at bsteever@leightongroup.com if you have any questions or need additional information.

Respectfully submitted, LEIGHTON CONSULTING, INC.

Becky Steever Staff Geologist (949) 302-8495 (949) 250-1114 (fax) BSteever@leightongroup.com

Attachment: Thomas Bros Guide Page



July 14, 2017

Becky Steever (bsteever@leightongroup.com) Leighton Consulting, Inc. 17781 Cowan Irvine, CA 92614

Reference: AB3205 – Request to Identify Facilities within a One-Quarter (1/4) Radius of a Proposed School

Dear Ms. Steever:

Thank you for your request to the South Coast Air Quality Management District (SCAQMD) to identify facilities with the potential to emit hazardous or acutely hazardous air pollutants located within one-quarter (1/4) mile radius of John Adams Middle School located at 2425 16th Street, Santa Monica, CA 90405.

In response to your request, SCAQMD staff performed a database search and conducted a field inspection survey of the area surrounding the proposed school site. In accordance with the provisions of Public Resource Code 21151.8(a)(2), enclosed is a map showing all facilities with SCAQMD permits or pending applications that are located within a ¼- mile radius of the proposed school site along with a spreadsheet listing such facilities. **Based upon our database search and field evaluation, there is one facility with active or pending permits within the ¼-mile radius of the proposed school site.** Frontier California Inc. Sunset Co. (Facility ID 182374) operates one diesel-fired emergency internal combustion engine (equipped with a diesel particulate filter) that is used to generate electrical power during a power failure. This equipment is located at 1515 Ocean Park Boulevard, Santa Monica, CA 90405. This equipment, which has Permit No. G40999, was most recently inspected on 1/4/17 and was determined to be operating in compliance.

Please be advised that this information is specific only to those facilities that have either Permits to Operate and/or pending applications with the SCAQMD and those that were readily recognizable during the course of our field survey activities. There may be other operating facilities located within the ¼-mile radius of the proposed school site that emit hazardous or acutely hazardous air pollutants that were not identified through this process.

If you have any questions regarding the enclosed information, please call David Hauck at 909-396-2512.

Sincerely

Senior Engineer, Title V/Permit Streamlining Engineering and Permitting Division

Encl: Site Map

Cleaning the air that we broatlie...

AB 3205: John Adams Middle School



2425 16th Street, Santa Monica, CA 90405

0	375	750	1,5	500 Feet
		1 1		1

APPENDIX D

Radius Report



John Adams Middle School JAMS

2425 16th Street Santa Monica, CA 90405

Inquiry Number: 4945038.2s May 22, 2017

The EDR Radius Map[™] Report



6 Armstrong Road, 4th floor Shelton, CT 06484 Toll Free: 800.352.0050 www.edrnet.com

TABLE OF CONTENTS

SECTION

PAGE

Executive Summary	ES1
Overview Map	2
Detail Map	3
Map Findings Summary	4
Map Findings	8
Orphan Summary	198
Government Records Searched/Data Currency Tracking	GR-1

GEOCHECK ADDENDUM

GeoCheck - Not Requested

Thank you for your business. Please contact EDR at 1-800-352-0050 with any questions or comments.

Disclaimer - Copyright and Trademark Notice

This Report contains certain information obtained from a variety of public and other sources reasonably available to Environmental Data Resources, Inc. It cannot be concluded from this Report that coverage information for the target and surrounding properties does not exist from other sources. NO WARRANTY EXPRESSED OR IMPLIED, IS MADE WHATSOEVER IN CONNECTION WITH THIS REPORT. ENVIRONMENTAL DATA RESOURCES, INC. SPECIFICALLY DISCLAIMS THE MAKING OF ANY SUCH WARRANTIES, INCLUDING WITHOUT LIMITATION, MERCHANTABILITY OR FITNESS FOR A PARTICULAR USE OR PURPOSE. ALL RISK IS ASSUMED BY THE USER. IN NO EVENT SHALL ENVIRONMENTAL DATA RESOURCES, INC. BE LIABLE TO ANYONE, WHETHER ARISING OUT OF ERRORS OR OMISSIONS, NEGLIGENCE, ACCIDENT OR ANY OTHER CAUSE, FOR ANY LOSS OF DAMAGE, INCLUDING, WITHOUT LIMITATION, SPECIAL, INCIDENTAL, CONSEQUENTIAL, OR EXEMPLARY DAMAGES. ANY LIABILITY ON THE PART OF ENVIRONMENTAL DATA RESOURCES, INC. IS STRICTLY LIMITED TO A REFUND OF THE AMOUNT PAID FOR THIS REPORT. Purchaser accepts this Report "AS IS". Any analyses, estimates, ratings, environmental risk levels or risk codes provided in this Report are provided for illustrative purposes only, and are not intended to provide, nor should they be interpreted as providing any facts regarding, or prediction or forecast of, any environmental risk for any property. Only a Phase I Environmental St Assessment performed by an environmental professional can provide information regarding the environmental risk for any property. Additionally, the information provided in this Report is not to be construed as legal advice.

Copyright 2017 by Environmental Data Resources, Inc. All rights reserved. Reproduction in any media or format, in whole or in part, of any report or map of Environmental Data Resources, Inc., or its affiliates, is prohibited without prior written permission.

EDR and its logos (including Sanborn and Sanborn Map) are trademarks of Environmental Data Resources, Inc. or its affiliates. All other trademarks used herein are the property of their respective owners.

A search of available environmental records was conducted by Environmental Data Resources, Inc (EDR). The report was designed to assist parties seeking to meet the search requirements of EPA's Standards and Practices for All Appropriate Inquiries (40 CFR Part 312), the ASTM Standard Practice for Environmental Site Assessments (E 1527-13) or custom requirements developed for the evaluation of environmental risk associated with a parcel of real estate.

TARGET PROPERTY INFORMATION

ADDRESS

2425 16TH STREET SANTA MONICA, CA 90405

COORDINATES

Latitude (North):	34.0133460 - 34° 0' 48.04''
Longitude (West):	118.4691520 - 118° 28' 8.94"
Universal Tranverse Mercator:	Zone 11
UTM X (Meters):	364339.6
UTM Y (Meters):	3764414.2
Elevation:	143 ft. above sea level

USGS TOPOGRAPHIC MAP ASSOCIATED WITH TARGET PROPERTY

Target Property Map:	5630733 BEVERLY HILLS, CA
Version Date:	2012
South Map:	5640438 VENICE, CA
Version Date:	2012

AERIAL PHOTOGRAPHY IN THIS REPORT

Portions of Photo from:	20140513
Source:	USDA

Click on Map ID to see full detail.

MAP	Μ	A	
-----	---	---	--

MAP ID	SITE NAME	ADDRESS	DATABASE ACRONYMS	RELATIVE ELEVATION	DIST (ft. & mi.) DIRECTION
A1	CITY OF SANTA MONICA	2425 16TH ST	CA HAZNET		TP
A2	SANTA MONICA-MALIBU	2425 SIXTEENTH ST	CA HAZNET		TP
A3	SANTA MONICA-MALIBU	2425 16TH STREET	CA HAZNET		TP
A4	JOHN ADAMS MIDDLE SC	2425 16TH STREET	CA NPDES		TP
A5	JOHN ADAMS ELEMENTAR	2425 - 16TH ST	CA HAZNET		TP
A6	JOHN ADAMS MIDDLE SC	2425 16TH ST	CA HAZNET		TP
A7	JOHN ADAMS MIDDLE SC	2425 16TH STREET	CA HAZNET		TP
B 8	PLATT SIMON	2586 W 16TH ST	EDR Hist Cleaner	Lower	42, 0.008, SSE
B 9	BELL G C	2575 W 16TH ST	EDR Hist Auto	Lower	42, 0.008, South
C 10	VERIZON WIRELESS: SA	1650 OCEAN PARK BOUL	FINDS	Lower	57, 0.011, SE
B11	YOUR LAUNDRY	1616 OCEAN PARK BL	EDR Hist Cleaner	Lower	86, 0.016, SSE
C12	MEE KONG LAUNDRY	1632 OCEAN PARK BL	EDR Hist Cleaner	Lower	102, 0.019, SE
B13	MODEL CLEANERS	1618 OCEAN PARK BLVD	RCRA-SQG, FINDS, ECHO, CA EMI	Lower	103, 0.020, SSE
B14	MODEL CLEANERS	1618 OCEAN PARK BL	EDR Hist Cleaner	Lower	103, 0.020, SSE
15	DOMINIQUE DROZDZ	1702 CEDAR ST	CA HAZNET	Higher	103, 0.020, NNE
B16	SCHIFFER, ED	2502 16TH ST.	CA HAZNET	Lower	103, 0.020, South
C17	MC NINCH DALLAS W	1703 OCEAN PARK BL	EDR Hist Auto	Lower	121, 0.023, ESE
B18	SPICER R A SERVICE S	1523 OCEAN PARK BL	EDR Hist Auto	Lower	146, 0.028, South
D19	PAC RIM LLC	1711 OCEAN PARK BLVD	CA HAZNET	Lower	202, 0.038, East
B20	GTE CALIFORNIA	1515 OCEAN PARK	CA EMI	Lower	205, 0.039, South
B21	FRONTIER CALIFORNIA	1515 OCEAN PARK BLVD	CAUST	Lower	205, 0.039, South
B22	VERIZON CALIFORNIA,	1515 OCEAN PARK BLVD	FINDS	Lower	205, 0.039, South
B23	VERIZON CALIFORNIA I	1515 OCEAN PK	CA HAZNET	Lower	205, 0.039, South
B24	VERIZON CALIFORNIA I	1515 OCEAN PARK BLVD	CA SWEEPS UST, CA FID UST, CA HAZNET	Lower	205, 0.039, South
B25	VERIZON CALIFORNIA I	1515 OCEAN PARK	CA HAZNET	Lower	205, 0.039, South
B26	VERIZON CALIFORNIA I	1515 OCEAN PARK	CA HAZNET	Lower	205, 0.039, South
B27	VERIZON CALIFORNIA I	1515 OCEAN PARK BLVD	CA HAZNET	Lower	205, 0.039, South
B28	GTE INC	1515 OCEAN PARK BLVD	CA HAZNET	Lower	205, 0.039, South
B29	VERIZON CALIFORNIA I	1515 OCEAN PARK BLVD	CA HAZNET	Lower	205, 0.039, South
C30	I AND I INVESTMENTS	1706 OCEAN PARK BLVD	RCRA NonGen / NLR, FINDS, ECHO	Lower	206, 0.039, ESE
C31	PARIS BELL CLEANERS	1706 OCEAN PARK BLVD	CA HAZNET	Lower	206, 0.039, ESE
C32	PARIS BELL CLEANERS	1706 OCEAN PARK BLVD	CA DRYCLEANERS, CA EMI, CA Notify 65	Lower	206, 0.039, ESE
C33	PARIS BELL CSTM QLTY	1706 OCEAN PARK BLVD	EDR Hist Cleaner	Lower	206, 0.039, ESE
C34	PARIS BELL CLEANERS	1706 OCEANPARK BLVD	CA HAZNET	Lower	206, 0.039, ESE
C35	TIM BULLOCK DC	1712 OCEAN PARK BLVD	CA HAZNET	Lower	229, 0.043, ESE
B36	CHEM DRY OF SANTA MO	1501 OCEAN PARK BLVD	EDR Hist Cleaner	Lower	235, 0.045, South
37	THOMAS JAMES CAPITAL	1724 PINE ST	CA HAZNET	Higher	302, 0.057, ENE
C38	JEFFREY TENN - RESID	1643 OAK ST	CA HAZNET	Lower	342, 0.065, SE
D39	KRAMER SPORTING GOOD	1727 OCEAN PARK BLVD	CA HAZNET	Lower	349, 0.066, East

Click on Map ID to see full detail.

MAP ID	SITE NAME	ADDRESS	DATABASE ACRONYMS	RELATIVE ELEVATION	DIST (ft. & mi.) DIRECTION
D40	KRAMER SPORTING GOOD	1727 OCEAN PARK BLVD	CA HAZNET	Lower	349, 0.066, East
41		1420 MAPLE ST.	CA CHMIRS	Lower	383, 0.073, SSW
D42	LLOYD B M	1734 OCEAN PARK BL	EDR Hist Cleaner	Lower	410, 0.078, East
D43	MARTY'S LIQUOR	1736 OCEAN PARK BLVD	CA HAZNET	Lower	419, 0.079, East
E44	CITY OF SANTA MONICA	2225 16TH ST	CA HAZNET	Lower	424, 0.080, NW
E45	CITY OF SANTA MONICA	2225 16TH ST	RCRA-SQG	Lower	424, 0.080, NW
E46	CITY OF SANTA MONICA	2225 16TH ST	CA HAZNET	Lower	424, 0.080, NW
E47	CITY OF SANTA MONICA	2225 16TH ST	FINDS, ECHO	Lower	424, 0.080, NW
E48	SANTA MONICA SWIM CE	2225 16TH ST	FINDS	Lower	424, 0.080, NW
D49	SUNSET PARK LAUNDRET	1737 OCEAN PARK BL	EDR Hist Cleaner	Lower	448, 0.085, East
50	MR. KOBRITZ	1417 PEARL ST	CA HAZNET	Lower	471, 0.089, West
51	JAMES DOTY	1640 OAK ST	CA HAZNET	Lower	473, 0.090, SE
F52	SHELDON FIGOTEN DDS	1746 OCEAN PARK BLVD	CA HAZNET	Lower	479, 0.091, East
F53	OCEAN PARK PRINTING	1740 OCEAN PARK BLVD	CA HAZNET	Lower	490, 0.093, East
E54	LUZ JIMENEZ	2222 16TH ST	CA HAZNET	Lower	521, 0.099, WNW
55	ANNA ORVARSSON	1428 OAK ST	CA HAZNET	Lower	557, 0.105, South
F56	KRAVETT ALEX ASSOCIA	1750 OCEAN PARK BL	EDR Hist Auto	Lower	586, 0.111, East
G57	CHRISTEN KENNEL	2319 14TH ST APT 11	CA HAZNET	Lower	586, 0.111, WSW
G58	EISLER INVESTMENT CO	2319 14TH ST	CA HAZNET	Lower	586, 0.111, WSW
G59	EISLER INVESTMENT GR	2315 14TH ST APT 1	CA HAZNET	Lower	587, 0.111, West
F60	SILVERNALE JOHN D	1801 OCEAN PARK BL	EDR Hist Auto	Higher	605, 0.115, East
F61		1801 OCEAN PARK BLVD	CA CHMIRS	Higher	605, 0.115, East
F62		1801 OCEAN PARK BLVD	ERNS	Higher	605, 0.115, East
H63	SANTA MONICA MALIBU	2401 14TH ST	CA HAZNET	Lower	631, 0.120, SW
H64	SANTA MONICA-MALIBU	2401 FOURTEENTH ST	CA HAZNET	Lower	631, 0.120, SW
E65	SANTA MONICA COL	2121 16TH & PEARL ST	CA EMI	Lower	667, 0.126, NW
F66	GWENDOLYN SIMMONS	1811 OCEAN PARK BLVD	CA HAZNET	Higher	701, 0.133, East
I67	JOSHUA ADANDE	1411 PACIFIC ST	CA HAZNET	Lower	705, 0.134, WNW
68	ANA AND WILLIAM GREE	1344 PEARL ST	CA HAZNET	Lower	774, 0.147, West
J69	CASEY WHITE	2450 20TH ST	EDR Hist Cleaner	Higher	818, 0.155, ENE
170		1524 GRANT STREET	CA CHMIRS	Lower	819, 0.155, WNW
71	GUNDLACH, NANCY	1644 HILL ST	CA HAZNET	Lower	831, 0.157, SE
K72	MARTIN EICHHOLZ	1344 PACIFIC ST	CA HAZNET	Lower	894, 0.169, West
L73	WALL TO WALL PROPERT	1722 HILL ST	CA HAZNET	Lower	907, 0.172, ESE
J74	ALVIN WOLK	2451 20TH ST APT 4	CA HAZNET	Higher	949, 0.180, ENE
75	SANTA MONICA COLLEGE	2121 16TH ST	CA HIST UST, CA CHMIRS	Lower	950, 0.180, NW
M76	SUPERIOR CARPET ENTE	1814 OAK ST	EDR Hist Cleaner	Lower	954, 0.181, East
L77	DANA WEISER	1742 HILL ST	CA HAZNET	Lower	1008, 0.191, ESE
78	JOHN WASSON	1609 ASHLAND AVE.	CA HAZNET	Lower	1059, 0.201, SSE

Click on Map ID to see full detail.

MAP ID	SITE NAME	ADDRESS	DATABASE ACRONYMS	RELATIVE ELEVATION	DIST (ft. & mi.) DIRECTION
N79	ARLENE J VAILLANCOUR	1315 PEARL ST	CA HAZNET	Lower	1071, 0.203, West
O80	SANTA MONICA COMMUNI	1900 PICO BLVD	CA HAZNET	Higher	1103, 0.209, NNW
O81	SANTA MONICA COMMUNI	1900 PICO BLVD.	RCRA-LQG, FINDS	Higher	1103, 0.209, NNW
O82	SANTA MONICA COLLEGE	1900 PICO BLVD	CA RGA LUST	Higher	1103, 0.209, NNW
O 83	SANTA MONICA COLLEGE	1900 PICO BLVD	CA ENVIROSTOR, CA LUST, CA CHMIRS, CA EMI, CA	. Higher	1103, 0.209, NNW
O84	SANTA MONICA COMMUNI	1900 PICO BLVD	CA HAZNET	Higher	1103, 0.209, NNW
N85	ROBERT HOLDEN	1310 PEARL ST.	CA HAZNET	Lower	1131, 0.214, WSW
86		2231 20TH ST.	CA CHMIRS	Higher	1149, 0.218, NNE
P87		2615 EUCLID STREET	CA CHMIRS	Lower	1156, 0.219, SSW
P88		2621 EUCLID AVENUE	CA CHMIRS	Lower	1156, 0.219, SSW
K89	BUCKWHEAT CARPET CLE	1319 PACIFIC ST	EDR Hist Cleaner	Lower	1173, 0.222, West
M90		2020 OAK STREET	CA CHMIRS	Lower	1177, 0.223, East
Q91	GUIDO LAMELL	2402 21ST ST	CA HAZNET	Higher	1218, 0.231, NE
O92		1700 PICO BLVD POOL	CA CHMIRS	Higher	1255, 0.238, NNW
O93	CITY OF SANTA MONICA	1700 PICO BLVD	CA HAZNET	Higher	1255, 0.238, NNW
R94	BURNS WM	2102 OCEAN PARK BL	EDR Hist Cleaner	Higher	1276, 0.242, ENE
S 95	THOMPSON S QUALITY C	1654 PICO BLVD	EDR Hist Cleaner	Higher	1295, 0.245, NW
R96	J & B CLEANERS	2100 OCEAN PARK BL	EDR Hist Cleaner	Lower	1297, 0.246, East
S 97	SALMON R B	1602 PICO BLVD	EDR Hist Auto	Lower	1308, 0.248, NW
S 98	HILAIEL A E	1602 PICO BLVD	EDR Hist Auto	Lower	1317, 0.249, NW
O 99	STEANS BERNARD J	1713 PICO BLVD	EDR Hist Cleaner	Higher	1324, 0.251, NNW
S100	OMEGA CLEANER	1703 PICO BLVD	EDR Hist Cleaner	Higher	1326, 0.251, NW
S101	OMEGA CLEANERS	1703 PICCO	CA HAZNET	Higher	1326, 0.251, NW
S102	OMEGA CLEANERS	1703 PICO BLVD	RCRA-SQG, FINDS, ECHO	Higher	1326, 0.251, NW
Q103	ANDRES WILLE	2421 21ST ST	CA HAZNET	Higher	1328, 0.252, NE
T104		1510 PICO BLVD.	CA CHMIRS	Lower	1332, 0.252, WNW
Q105	JUSTIN MASTRANGELO	2415 21ST ST	CA HAZNET	Higher	1333, 0.252, NE
U106		1348 ASHLAND AVE	CA CHMIRS	Lower	1352, 0.256, South
R107	COLORS ON PARADE	2107 OAK ST	CA HAZNET	Lower	1381, 0.262, East
T108	GEORGE'S TEXACO	1410 PICO BLVD	CA LUST, CA SWEEPS UST	Lower	1388, 0.263, WNW
T109	TEXACO STATION #0341	1410 PICO BLVD	CA SWEEPS UST, CA FID UST	Lower	1388, 0.263, WNW
T110	TEXACO	1410 PICO BLVD	CA RGA LUST	Lower	1388, 0.263, WNW
T111	SYNANON FOUNDATION I	1410 PICO BLVD	EDR Hist Auto	Lower	1388, 0.263, WNW
T112	MARC GUIRGUIS TEXACO	1410 PICO BLVD	CA RGA LUST	Lower	1388, 0.263, WNW
T113	MARC GUIRGUIS TEXACO	1410 PICO BLVD	FINDS	Lower	1388, 0.263, WNW
T114	TEXACO REFINING AND	1410 PICO	CA HAZNET	Lower	1388, 0.263, WNW
T115	MARC GUIRGUIS TEXACO	1410 PICO BLVD	CA LUST, CA HIST UST, CA HIST CORTESE	Lower	1388, 0.263, WNW
T116	TEXACO	1410 PICO BLVD	RCRA-SQG, FINDS, ECHO, CA HAZNET	Lower	1388, 0.263, WNW
T117	TEXACO #	1410 PICO BLVD	CA RGA LUST	Lower	1388, 0.263, WNW

Click on Map ID to see full detail.

MAP ID	SITE NAME	ADDRESS	DATABASE ACRONYMS	RELATIVE ELEVATION	DIST (ft. & mi.) DIRECTION
T118	TEXACO STATION #	1410 PICO BLVD	CA RGA LUST	Lower	1388, 0.263, WNW
T119	TEXACO	1410 PICO BLVD	CALUST	Lower	1388, 0.263, WNW
V120		1900 PICO BLVD	ERNS	Higher	1402, 0.266, North
V121	SANTA MONICA COLLEGE	1900 PICO BLVD	FINDS	Higher	1402, 0.266, North
V122	STUDENT SERVICES AND	1900 PICO BLVD	CA NPDES	Higher	1402, 0.266, North
R123		2115 OCEAN PARK PLAC	CA CHMIRS	Higher	1402, 0.266, ENE
R124		2121 OCEAN PARK BLVD	CA CHMIRS	Higher	1448, 0.274, ENE
R125		2121 OCEAN PARK BLVD	CA CHMIRS	Higher	1457, 0.276, ENE
126	MAPLESDEN DK CSTM CR	1313 ASHLAND AVE	EDR Hist Cleaner	Lower	1461, 0.277, South
T127	UNKNOWN	1-90 AT TRUCK SCALE	WA SPILLS	Lower	1482, 0.281, WNW
W128	STEVEN LUFF	1211 PEARL ST	CA HAZNET	Lower	1487, 0.282, WSW
T129	MEL S MOBIL SERVICE	1402 PICO BLVD	EDR Hist Auto	Lower	1489, 0.282, WNW
V130	TOSCO S.S. #1974	1944 PICO BLVD	CA RGA LUST	Higher	1497, 0.284, North
V131	TOSCO CORPORATION ST	1944 PICO BLVD	CA HAZNET	Higher	1497, 0.284, North
V132	UNOCAL SERVICE STATI	1944 PICO BLVD	CA HAZNET	Higher	1497, 0.284, North
V133	TOSCO - 76 STATION #	1944 PICO BLVD	FINDS	Higher	1497, 0.284, North
V134	POULDAR OIL	1944 PICO BLVD	FINDS	Higher	1497, 0.284, North
V135	TOSCO - 76 STATION #	1944 PICO BLVD	CA RGA LUST	Higher	1497, 0.284, North
V136	PERALES GILBERT P	1919 PICO BLVD	EDR Hist Auto	Higher	1503, 0.285, North
R137		2122 OCEAN PARK BLVD	CA CHMIRS	Higher	1505, 0.285, ENE
U138	KIM LUNDSFORD	1345 SUNSET AVE	CA HAZNET	Lower	1514, 0.287, SSE
X139		1400 PICO BLVD.	CA CHMIRS	Lower	1517, 0.287, WNW
W140	JOHN ROBINSON	1207 PEARL ST	CA HAZNET	Lower	1537, 0.291, WSW
V141		1905 PICO BLVD X 19T	CA CHMIRS	Higher	1545, 0.293, North
X142	MACDOWELL TRUST PROP	1348 PICO BLVD W	CA RGA LUST	Lower	1552, 0.294, WNW
X143	HANS MOBIL	1348 PICO BLVD	CA SWEEPS UST, CA FID UST	Lower	1552, 0.294, WNW
X144	SUPERCHARGED INC	1348 PICO BLVD	FINDS	Lower	1552, 0.294, WNW
X145	HAN'S SHELL SERVICE	1348 PICO BLVD., W.	CA RGA LUST	Lower	1552, 0.294, WNW
X146	HANS SHELL STATION	1348 W PICO BLVD	CA HIST UST	Lower	1552, 0.294, WNW
X147	MACDOWELL TRUST PROP	1348 PICO BLVD W	FINDS	Lower	1552, 0.294, WNW
X148	HAN'S SHELL SERVICE	1348 PICO BLVD W	CA RGA LUST	Lower	1552, 0.294, WNW
X149	THE MACDOWELL TRUST	1348 PICO BLVD	CA HAZNET	Lower	1552, 0.294, WNW
X150	WEST PICO MOBIL	1348 PICO BLVD	CAUST	Lower	1552, 0.294, WNW
X151	WEST PICO MOBILE	1348 PICO BLVD	CA HAZNET	Lower	1552, 0.294, WNW
X152	JAQUES MASSACHI	1348 PICO BLVD	CA HAZNET	Lower	1552, 0.294, WNW
X153	MACDOWELL TRUST PROP	1348 PICO	CA HIST CORTESE	Lower	1552, 0.294, WNW
X154	HAN'S SHELL STATION	1348 PICO BLVD	CA HIST UST	Lower	1552, 0.294, WNW
X155	SUPERCHARGED INC	1348 PICO BLVD	CA HAZNET	Lower	1552, 0.294, WNW
X156	SHELL	1348 PICO BLVD W	CA RGA LUST	Lower	1552, 0.294, WNW

Click on Map ID to see full detail.

MAP ID SITE NAME	ADDRESS	DATABASE ACRONYMS	RELATIVE ELEVATION	DIST (ft. & mi.) DIRECTION
X157 MACDOWELL TRUST PROP	1348 PICO BLVD W	CALUST	Lower	1552, 0.294, WNW
X158 WOODLEY B R	1348 PICO BLVD	EDR Hist Auto	Lower	1552, 0.294, WNW
Y159 HOCHHALTER VICTOR L	1944 PICO BLVD	EDR Hist Auto	Higher	1564, 0.296, North
Y160 TOSCO S.S. #1974	1944 PICO	CA LUST, CA HIST CORTESE	Higher	1564, 0.296, North
Y161 UNOCAL #1974	1944 PICO BLVD	CA SWEEPS UST, CA FID UST	Higher	1564, 0.296, North
Y162 SERVICE STATION 1974	1944 PICO BLVD	CA HIST UST	Higher	1564, 0.296, North
Y163 TOSCO S.S. #1974	1944 PICO BLVD	CALUST	Higher	1564, 0.296, North
Y164 UNION OIL SERVICE ST	1944 PICO BLVD	CA HIST UST	Higher	1564, 0.296, North
Y165	1944 PICO BLVD.	CA CHMIRS	Higher	1564, 0.296, North
Y166 TOSCO CORPORATION #3	1944 PICO BLVD	CAUST	Higher	1564, 0.296, North
Y167 1944 PICO BLVD	1944 PICO BLVD	HMIRS	Higher	1564, 0.296, North
168 MAXWELLS CARPET SERV	2006 18TH ST	EDR Hist Cleaner	Higher	1569, 0.297, NNW
V169 TRIPP E L	1935 PICO BLVD	EDR Hist Auto	Higher	1587, 0.301, North
170	1130 PINE ST.	CA CHMIRS	Lower	1608, 0.305, SW
171	1207 HILL ST	CA CHMIRS	Lower	1613, 0.305, SSW
Z172 BYRON WOODLEY TIRE C	1330 PICO BLVD	CA HAULERS	Lower	1637, 0.310, WNW
Z173 BYRON WOODLEY TIRE C	1330 PICO BLVD	CA HAZNET	Lower	1637, 0.310, WNW
174 MARCUS PERKINS	1602 SUNSET AVE	CA HAZNET	Lower	1645, 0.312, SSE
AA175 WEIGANG YANG	2141 21ST STREET	CA PEST LIC	Higher	1650, 0.312, NNE
X176 VOLVO SWEDISH AUTO	1350 PICO BLVD	EDR Hist Auto	Lower	1658, 0.314, WNW
AB177	1128 OCEAN PARK BLVD	CA CHMIRS	Lower	1662, 0.315, SW
AC178	PEARL PLACE NORTH AN	CA CHMIRS	Higher	1675, 0.317, NE
Y179 PATIO LAUNDER IT	2020 PICO BLVD	EDR Hist Cleaner	Higher	1678, 0.318, North
180	2036 EUCLID STEET	CA CHMIRS	Lower	1705, 0.323, West
X181 FITZPATRICK'S SERVIC	1325 PICO BLVD.	FINDS	Lower	1707, 0.323, WNW
X182 FITZPATRICK DONALD J	1325 PICO BLVD	EDR Hist Auto	Lower	1707, 0.323, WNW
X183 FITZPATRICK'S SERVIC	1325 PICO BLVD.	CA RGA LUST	Lower	1707, 0.323, WNW
X184 MORE JOY AUTOMOTIVE	1325 PICO BLVD	CA HAZNET	Lower	1707, 0.323, WNW
X185 FITZPATRICK'S SERVIC	1325 PICO BLVD.	CA LUST, CA HIST UST	Lower	1707, 0.323, WNW
X186 MORE JOY AUTOMOTIVE	1325 PICO BLVD	FINDS	Lower	1707, 0.323, WNW
X187 FITZPATRICKS SERVICE	1325 PICO BLVD	CA HAZNET	Lower	1707, 0.323, WNW
AC188	2211 PEAL ST	CA CHMIRS	Higher	1720, 0.326, NE
Y189 PORTER VAUGHT	2001 PICO BLVD	EDR Hist Auto	Higher	1721, 0.326, North
190 TUNICK, EILEEN	1639 SUNSET AVE	CA HAZNET	Lower	1729, 0.327, SE
X191 JOHNSON CLARENCE	1962 14TH ST	EDR Hist Auto	Lower	1740, 0.330, WNW
AD192PAUL BLOUNT	3021 LINDA LN	CA HAZNET	Lower	1746, 0.331, SSE
AD193MARTIN ROSMARIN	3015 LINDA LN	CA HAZNET	Lower	1755, 0.332, SSE
Z194 SAMO WHEEL & BRAKE S	1310 PICO BLVD	FINDS	Lower	1757, 0.333, WNW
Z195 OKUMURA MASANGE	1310 PICO	EDR Hist Auto	Lower	1757, 0.333, WNW

Click on Map ID to see full detail.

MAP ID SITE NAME	ADDRESS	DATABASE ACRONYMS	RELATIVE ELEVATION	DIST (ft. & mi.) DIRECTION
Z196 SAMO WHEEL/BRAKE SER	1310 PICO BLVD	CA HAZNET	Lower	1757, 0.333, WNW
Y197 EDGAR E PULCINI DBA	2009 PICO BOULEVARD	CA HAULERS	Higher	1769, 0.335, North
198 NOAM DOUTAGLOU	2205 HILL ST	CA HAZNET	Lower	1782, 0.338, East
AB199	1112 OCEAN PARK BLVD	CA CHMIRS	Lower	1789, 0.339, SW
200 OLYMPIC CARPET & UPH	1116 OAK ST	EDR Hist Cleaner	Lower	1791, 0.339, SSW
AA201 JOHNNYS AUTO REPAIR	2102 PICO BLVD	CA HIST UST	Higher	1797, 0.340, North
AA202	2102 PICO BLVD.	CA CHMIRS	Higher	1797, 0.340, North
AA203 BEASLEY W C	2102 PICO BLVD	EDR Hist Auto	Higher	1797, 0.340, North
AA204 JOHNNY'S AUTO REPAIR	2102 PICO BLVD	FINDS	Higher	1797, 0.340, North
Z205 ANDYS CLEANERS	1302 PICO BLVD	EDR Hist Cleaner	Lower	1811, 0.343, WNW
Z206 SIMON S SERVICE	1302 PICO BLVD	EDR Hist Auto	Lower	1811, 0.343, WNW
AE207 FRED RAPOPORT	1726 WELLESLEY DR	CA HAZNET	Lower	1811, 0.343, SE
AF208 GRACE AKAZAWA	1129 ASHLAND AVE	CA HAZNET	Lower	1833, 0.347, South
AG209	2019 PICO BLVD	CA CHMIRS	Higher	1836, 0.348, North
AE210FRASER, HARRIET	1749 WELLESLEY DR	CA HAZNET	Lower	1853, 0.351, SE
AG211AUTO MIO LLC	2110 PICO BLVD	EDR Hist Auto	Higher	1860, 0.352, North
AD212RONALD GOMEZ	3031 LINDA LN	CA HAZNET	Lower	1873, 0.355, SSE
AF213 RALPH RENNIE	1204 ASHLAND AVE.	CA HAZNET	Lower	1886, 0.357, South
AH214ALAN RISCH	1102 MAPLE ST	CA HAZNET	Lower	1886, 0.357, SW
AG215MARKLE L H	2126 PICO BLVD	EDR Hist Cleaner	Higher	1896, 0.359, North
AA216 RICARDO AUTO REPAIR	2116 PICO BLVD	EDR Hist Auto	Higher	1903, 0.360, North
AI217 DANFORTH & CO INC	2301 OCEAN PARK BL	EDR Hist Auto	Higher	1907, 0.361, ENE
218 COMMUNITY CORP OF SA	2122 PICO BLVD	CA HAZNET	Higher	1937, 0.367, North
AH219	11TH AT MAPLE	CA CHMIRS	Lower	1945, 0.368, SW
AH220	MAPLE AND 11TH ST	CA CHMIRS	Lower	1945, 0.368, SW
AH221	11TH & MAPLE	CA CHMIRS	Lower	1945, 0.368, SW
AI222 FARNDELL C E	2301 OCEAN PARK BL	EDR Hist Auto	Higher	1959, 0.371, ENE

TARGET PROPERTY SEARCH RESULTS

The target property was identified in the following records. For more information on this property see page 8 of the attached EDR Radius Map report:

Site	Database(s)	EPA ID
CITY OF SANTA MONICA 2425 16TH ST SANTA MONICA, CA 90405	CA HAZNET GEPAID: CAH777000800	N/A
SANTA MONICA-MALIBU 2425 SIXTEENTH ST SANTA MONICA, CA 90405	CA HAZNET GEPAID: CAC000869824	N/A
SANTA MONICA-MALIBU 2425 16TH STREET SANTA MONICA, CA 90405	CA HAZNET GEPAID: CAC002325513	N/A
JOHN ADAMS MIDDLE SC 2425 16TH STREET SANTA MONICA, CA 90405	CA NPDES Facility Status: Terminated	N/A
JOHN ADAMS ELEMENTAR 2425 - 16TH ST SANTA MONICA, CA 90405	CA HAZNET GEPAID: CAC000954272	N/A
JOHN ADAMS MIDDLE SC 2425 16TH ST SANTA MONICA, CA 90405	CA HAZNET GEPAID: CAL000258029	N/A
JOHN ADAMS MIDDLE SC 2425 16TH STREET SANTA MONICA, CA 90405	CA HAZNET GEPAID: CAC000722600	N/A

DATABASES WITH NO MAPPED SITES

No mapped sites were found in EDR's search of available ("reasonably ascertainable ") government records either on the target property or within the search radius around the target property for the following databases:

STANDARD ENVIRONMENTAL RECORDS

Federal NPL site list

NPL..... National Priority List

Proposed NPL...... Proposed National Priority List Sites NPL LIENS...... Federal Superfund Liens

Federal Delisted NPL site list

Delisted NPL..... National Priority List Deletions

Federal CERCLIS list

FEDERAL FACILITY______ Federal Facility Site Information listing SEMS______ Superfund Enterprise Management System

Federal CERCLIS NFRAP site list

SEMS-ARCHIVE...... Superfund Enterprise Management System Archive

Federal RCRA CORRACTS facilities list

CORRACTS..... Corrective Action Report

Federal RCRA non-CORRACTS TSD facilities list

RCRA-TSDF..... RCRA - Treatment, Storage and Disposal

Federal RCRA generators list

RCRA-CESQG______ RCRA - Conditionally Exempt Small Quantity Generator

Federal institutional controls / engineering controls registries

LUCIS...... Land Use Control Information System US ENG CONTROLS...... Engineering Controls Sites List US INST CONTROL...... Sites with Institutional Controls

State- and tribal - equivalent NPL

CA RESPONSE..... State Response Sites

State and tribal landfill and/or solid waste disposal site lists

CA SWF/LF..... Solid Waste Information System

State and tribal leaking storage tank lists

INDIAN LUST...... Leaking Underground Storage Tanks on Indian Land CA SLIC...... Statewide SLIC Cases

State and tribal registered storage tank lists

FEMA UST	Underground Storage Tank Listing
CA AST	Aboveground Petroleum Storage Tank Facilities
INDIAN UST	Underground Storage Tanks on Indian Land

State and tribal voluntary cleanup sites

CA VCP..... Voluntary Cleanup Program Properties

INDIAN VCP..... Voluntary Cleanup Priority Listing

State and tribal Brownfields sites

CA BROWNFIELDS..... Considered Brownfieds Sites Listing

ADDITIONAL ENVIRONMENTAL RECORDS

Local Brownfield lists

US BROWNFIELDS..... A Listing of Brownfields Sites

Local Lists of Landfill / Solid Waste Disposal Sites

CA WMUDS/SWAT	. Waste Management Unit Database
CA SWRCY	Recycler Database
INDIAN ODI	Report on the Status of Open Dumps on Indian Lands
ODI	Open Dump Inventory
DEBRIS REGION 9	Torres Martinez Reservation Illegal Dump Site Locations
IHS OPEN DUMPS	Open Dumps on Indian Land

Local Lists of Hazardous waste / Contaminated Sites

CA AOCONCERN	San Gabriel Valley Areas of Concern
US HIST CDL	Delisted National Clandestine Laboratory Register
CA HIST Cal-Sites	Historical Calsites Database
CA SCH	School Property Evaluation Program
CA CDL	Clandestine Drug Labs
CA Toxic Pits	_ Toxic Pits Cleanup Act Sites
US CDL	National Clandestine Laboratory Register

Local Land Records

CA LIENS	Environmental Liens Listing
LIENS 2	
CA DEED	Deed Restriction Listing

Records of Emergency Release Reports

CA LDS	Land Disposal Sites Listing
CA MCS	Military Cleanup Sites Listing
CA SPILLS 90	SPILLS 90 data from FirstSearch

Other Ascertainable Records

FUDS	Formerly Used Defense Sites
DOD	Department of Defense Sites
SCRD DRYCLEANERS	State Coalition for Remediation of Drycleaners Listing
US FIN ASSUR	Financial Assurance Information
EPA WATCH LIST	EPA WATCH LIST
2020 COR ACTION	2020 Corrective Action Program List
TSCA	Toxic Substances Control Act
TRIS	Toxic Chemical Release Inventory System
SSTS	Section 7 Tracking Systems

ROD	
RMP	Risk Management Plans
	RCRA Administrative Action Tracking System
	Potentially Responsible Parties
	PCB Activity Database System
	Integrated Compliance Information System
FTTS	FIFRA/ TSCA Tracking System - FIFRA (Federal Insecticide, Fungicide, & Rodenticide
	Act)/TSCA (Toxic Substances Control Act)
MLTS	Material Licensing Tracking System
	Steam-Electric Plant Operation Data
	Coal Combustion Residues Surface Impoundments List
	PCB Transformer Registration Database
	Radiation Information Database
HIST FTTS	FIFRA/TSCA Tracking System Administrative Case Listing
DOT OPS	
CONSENT	Superfund (CERCLA) Consent Decrees
INDIAN RESERV	Indian Reservations
FUSRAP	Formerly Utilized Sites Remedial Action Program
UMTRA	Uranium Mill Tailings Sites
LEAD SMELTERS	
US AIRS	Aerometric Information Retrieval System Facility Subsystem
US MINES	
ABANDONED MINES	
UXO	Unexploded Ordnance Sites
	Hazardous Waste Compliance Docket Listing
	EPA Fuels Program Registered Listing
CA BOND EXP. PLAN	
CA Cortese	"Cortese" Hazardous Waste & Substances Sites List
CA CUPA Listings	
CA ENF	
CA Financial Assurance	Financial Assurance Information Listing
CA ICE	ICE
CA LOS ANGELES CO. HMS.	HMS: Street Number List
CA HWP	EnviroStor Permitted Facilities Listing
CA HWT	Registered Hazardous Waste Transporter Database
CA MINES	Mines Site Location Listing
	Medical Waste Management Program Listing
CA PROC	Certified Processors Database
CA UIC	UIC Listing
CA WASTEWATER PITS	Oil Wastewater Pits Listing
CA WDS	Waste Discharge System
CA WIP	Well Investigation Program Case List

EDR HIGH RISK HISTORICAL RECORDS

EDR Exclusive Records

EDR MGP..... EDR Proprietary Manufactured Gas Plants

EDR RECOVERED GOVERNMENT ARCHIVES

Exclusive Recovered Govt. Archives

CA RGA LF...... Recovered Government Archive Solid Waste Facilities List

SURROUNDING SITES: SEARCH RESULTS

Surrounding sites were identified in the following databases.

Elevations have been determined from the USGS Digital Elevation Model and should be evaluated on a relative (not an absolute) basis. Relative elevation information between sites of close proximity should be field verified. Sites with an elevation equal to or higher than the target property have been differentiated below from sites with an elevation lower than the target property. Page numbers and map identification numbers refer to the EDR Radius Map report where detailed data on individual sites can be reviewed.

Sites listed in **bold italics** are in multiple databases.

Unmappable (orphan) sites are not considered in the foregoing analysis.

STANDARD ENVIRONMENTAL RECORDS

Federal RCRA generators list

RCRA-LQG: RCRAInfo is EPA's comprehensive information system, providing access to data supporting the Resource Conservation and Recovery Act (RCRA) of 1976 and the Hazardous and Solid Waste Amendments (HSWA) of 1984. The database includes selective information on sites which generate, transport, store, treat and/or dispose of hazardous waste as defined by the Resource Conservation and Recovery Act (RCRA). Large quantity generators (LQGs) generate over 1,000 kilograms (kg) of hazardous waste, or over 1 kg of acutely hazardous waste per month.

A review of the RCRA-LQG list, as provided by EDR, and dated 12/12/2016 has revealed that there is 1 RCRA-LQG site within approximately 0.375 miles of the target property.

Equal/Higher Elevation	Address	Direction / Distance	Map ID	Page
SANTA MONICA COMMUNI	1900 PICO BLVD.	NNW 1/8 - 1/4 (0.209 mi.)	O81	71

RCRA-SQG: RCRAInfo is EPA's comprehensive information system, providing access to data supporting the Resource Conservation and Recovery Act (RCRA) of 1976 and the Hazardous and Solid Waste Amendments (HSWA) of 1984. The database includes selective information on sites which generate, transport, store, treat and/or dispose of hazardous waste as defined by the Resource Conservation and Recovery Act (RCRA). Small quantity generators (SQGs) generate between 100 kg and 1,000 kg of hazardous waste per month.

A review of the RCRA-SQG list, as provided by EDR, and dated 12/12/2016 has revealed that there are 4 RCRA-SQG sites within approximately 0.375 miles of the target property.

Equal/Higher Elevation	Address	Direction / Distance	Map ID	Page
OMEGA CLEANERS	1703 PICO BLVD	NW 1/4 - 1/2 (0.251 mi.)	S102	98
Lower Elevation	Address	Direction / Distance	Map ID	Page
MODEL CLEANERS CITY OF SANTA MONICA TEXACO	1618 OCEAN PARK BLVD 2225 16TH ST 1410 PICO BLVD	SSE 0 - 1/8 (0.020 mi.) NW 0 - 1/8 (0.080 mi.) WNW 1/4 - 1/2 (0.263 mi.)	B13 E45 T116	18 46 114

Federal ERNS list

ERNS: The Emergency Response Notification System records and stores information on reported releases of oil and hazardous substances. The source of this database is the U.S. EPA.

A review of the ERNS list, as provided by EDR, and dated 09/26/2016 has revealed that there are 2 ERNS sites within approximately 0.375 miles of the target property.

Equal/Higher Elevation	Address	Direction / Distance	Map ID	Page
Not reported	1801 OCEAN PARK BLVD	E 0 - 1/8 (0.115 mi.)	F62	59
Not reported	1900 PICO BLVD	N 1/4 - 1/2 (0.266 mi.)	V120	117

State- and tribal - equivalent CERCLIS

CA ENVIROSTOR: The Department of Toxic Substances Control's (DTSC's) Site Mitigation and Brownfields Reuse Program's (SMBRP's) EnviroStor database identifes sites that have known contamination or sites for which there may be reasons to investigate further. The database includes the following site types: Federal Superfund sites (National Priorities List (NPL)); State Response, including Military Facilities and State Superfund; Voluntary Cleanup; and School sites. EnviroStor provides similar information to the information that was available in CalSites, and provides additional site information, including, but not limited to, identification of formerly-contaminated properties that have been released for reuse, properties where environmental deed restrictions have been recorded to prevent inappropriate land uses, and risk characterization information that is used to assess potential impacts to public health and the environment at contaminated sites.

A review of the CA ENVIROSTOR list, as provided by EDR, and dated 10/31/2016 has revealed that there is 1 CA ENVIROSTOR site within approximately 0.375 miles of the target property.

Equal/Higher Elevation	Address	Direction / Distance	Map ID	Page
SANTA MONICA COLLEGE Facility Id: 19750102 Status: Refer: 1248 Local Agency	1900 PICO BLVD	NNW 1/8 - 1/4 (0.209 mi.)	O83	73

State and tribal leaking storage tank lists

CA LUST: Leaking Underground Storage Tank (LUST) Sites included in GeoTracker. GeoTracker is the Water Boards data management system for sites that impact, or have the potential to impact, water quality in California, with emphasis on groundwater.

A review of the CA LUST list, as provided by EDR, has revealed that there are 8 CA LUST sites within approximately 0.375 miles of the target property.

Equal/Higher Elevation	Address	Direction / Distance	Map ID	Page
SANTA MONICA COLLEGE	1900 PICO BLVD	NNW 1/8 - 1/4 (0.209 mi.)	O83	73
Database: LUST REG 4, Date of G	overnment Version: 09/07/2004	. , , , , , , , , , , , , , , , , , , ,		
Database: LUST, Date of Governm	ent Version: 03/13/2017			
Status: Completed - Case Closed				
Facility Id: 904040316				

Status: Case Closed

Global Id: T0603701412 Global ID: T0603701412				
TOSCO S.S. #1974 Database: LUST, Date of Governme Status: Completed - Case Closed Global Id: T0603701432	1944 PICO nt Version: 03/13/2017	N 1/4 - 1/2 (0.296 mi.)	Y160	147
TOSCO S.S. #1974 Database: LUST REG 4, Date of Go Facility Id: 904050125 Status: Leak being confirmed Global ID: T0603701432	1944 PICO BLVD vernment Version: 09/07/2004	N 1/4 - 1/2 (0.296 mi.)	Y163	151
Lower Elevation	Address	Direction / Distance	Map ID	Page
GEORGE'S TEXACO Database: LUST REG 4, Date of Go Facility Id: 904050216 Status: Preliminary site assessment Global ID: T0603701441		WNW 1/4 - 1/2 (0.263 mi.)	T108	104
MARC GUIRGUIS TEXACO Database: LUST, Date of Governme Status: Completed - Case Closed Global Id: T0603701441 Global Id: T0603700045	1410 PICO BLVD nt Version: 03/13/2017	WNW 1/4 - 1/2 (0.263 mi.)	T115	111
TEXACO Database: LUST REG 4, Date of Go Facility Id: 006054 Status: Case Closed Global ID: T0603700045	1410 PICO BLVD vernment Version: 09/07/2004	WNW 1/4 - 1/2 (0.263 mi.)	T119	116
MACDOWELL TRUST PROP Database: LUST REG 4, Date of Go Database: LUST, Date of Governme Status: Completed - Case Closed Facility Id: 904050116 Status: Case Closed Global Id: T0603701431 Global ID: T0603701431		WNW 1/4 - 1/2 (0.294 mi.)	X157	143
FITZPATRICK'S SERVIC Database: LUST REG 4, Date of Go Database: LUST, Date of Governme Status: Completed - Case Closed Facility Id: 904050234 Status: Preliminary site assessment Global Id: T0603759171 Global ID: T0603759171	nt Version: 03/13/2017	WNW 1/4 - 1/2 (0.323 mi.)	X185	168

State and tribal registered storage tank lists

CA UST: The Underground Storage Tank database contains registered USTs. USTs are regulated under Subtitle I of the Resource Conservation and Recovery Act (RCRA). The data come from the State Water Resources Control Board's Hazardous Substance Storage Container Database.

A review of the CA UST list, as provided by EDR, has revealed that there are 3 CA UST sites within approximately 0.375 miles of the target property.

Equal/Higher Elevation	Address	Direction / Distance	Map ID	Page
TOSCO CORPORATION #3	1944 PICO BLVD	N 1/4 - 1/2 (0.296 mi.)	Y166	154
Database: UST, Date of Governme	ent Version: 03/12/2017			
Facility Id: 90-1362.02				
Facility Id: 600291				
Lower Elevation	Δddress	Direction / Distance	Man ID	Page

	Address	Direction / Distance		Faye
FRONTIER CALIFORNIA Database: UST, Date of Governmer Facility Id: 90-1143.01	1515 OCEAN PARK BLVD nt Version: 03/12/2017	S 0 - 1/8 (0.039 mi.)	B21	23
WEST PICO MOBIL Database: UST, Date of Governmer Facility Id: 600103	1348 PICO BLVD nt Version: 03/12/2017	WNW 1/4 - 1/2 (0.294 mi.)	X150	139

ADDITIONAL ENVIRONMENTAL RECORDS

Local Lists of Landfill / Solid Waste Disposal Sites

CA HAULERS: A listing of registered waste tire haulers.

A review of the CA HAULERS list, as provided by EDR, and dated 08/25/2016 has revealed that there are 2 CA HAULERS sites within approximately 0.375 miles of the target property.

Equal/Higher Elevation	Address	Direction / Distance	Map ID	Page
EDGAR E PULCINI DBA Facility ID: 1837439	2009 PICO BOULEVARD	N 1/4 - 1/2 (0.335 mi.)	Y197	178
Lower Elevation	Address	Direction / Distance	Map ID	Page
BYRON WOODLEY TIRE C Facility ID: 1419709	1330 PICO BLVD	WNW 1/4 - 1/2 (0.310 mi.)	Z172	158

Local Lists of Registered Storage Tanks

CA SWEEPS UST: Statewide Environmental Evaluation and Planning System. This underground storage tank listing was updated and maintained by a company contacted by the SWRCB in the early 1990's. The listing is no

longer updated or maintained. The local agency is the contact for more information on a site on the SWEEPS list.

A review of the CA SWEEPS UST list, as provided by EDR, and dated 06/01/1994 has revealed that there are 5 CA SWEEPS UST sites within approximately 0.375 miles of the target property.

Equal/Higher Elevation	Address	Direction / Distance	Map ID	Page
UNOCAL #1974 Status: A Tank Status: A Comp Number: 3864	1944 PICO BLVD	N 1/4 - 1/2 (0.296 mi.)	Y161	149
Lower Elevation	Address	Direction / Distance	Map ID	Page
VERIZON CALIFORNIA I Status: A Tank Status: A Comp Number: 60	1515 OCEAN PARK BLVD	S 0 - 1/8 (0.039 mi.)	B24	24
GEORGE'S TEXACO Status: A Comp Number: 6151	1410 PICO BLVD	WNW 1/4 - 1/2 (0.263 mi.)	T108	104
TEXACO STATION #0341 Status: A Tank Status: A Comp Number: 17127	1410 PICO BLVD	WNW 1/4 - 1/2 (0.263 mi.)	T109	105
HANS MOBIL Status: A Tank Status: A Comp Number: 60958	1348 PICO BLVD	WNW 1/4 - 1/2 (0.294 mi.)	X143	135

CA HIST UST: Historical UST Registered Database.

A review of the CA HIST UST list, as provided by EDR, and dated 10/15/1990 has revealed that there are 8 CA HIST UST sites within approximately 0.375 miles of the target property.

Equal/Higher Elevation	Address	Direction / Distance	Map ID	Page
SERVICE STATION 1974 Facility Id: 00000003864	1944 PICO BLVD	N 1/4 - 1/2 (0.296 mi.)	Y162	150
UNION OIL SERVICE ST Facility Id: 00000055758	1944 PICO BLVD	N 1/4 - 1/2 (0.296 mi.)	Y164	152
JOHNNYS AUTO REPAIR Facility Id: 00000006426	2102 PICO BLVD	N 1/4 - 1/2 (0.340 mi.)	AA201	181
Lower Elevation	Address	Direction / Distance	Map ID	Page
SANTA MONICA COLLEGE Facility Id: 00000029606	2121 16TH ST	NW 1/8 - 1/4 (0.180 mi.)	75	65
MARC GUIRGUIS TEXACO	1410 PICO BLVD	WNW 1/4 - 1/2 (0.263 mi.)	T115	111
HANS SHELL STATION	1348 W PICO BLVD	WNW 1/4 - 1/2 (0.294 mi.)	X146	137
HAN'S SHELL STATION Facility Id: 00000060958	1348 PICO BLVD	WNW 1/4 - 1/2 (0.294 mi.)	X154	141
FITZPATRICK'S SERVIC				

Facility Id: 0000004956

CA FID UST: The Facility Inventory Database contains active and inactive underground storage tank locations. The source is the State Water Resource Control Board.

A review of the CA FID UST list, as provided by EDR, and dated 10/31/1994 has revealed that there are 4 CA FID UST sites within approximately 0.375 miles of the target property.

Equal/Higher Elevation	Address	Direction / Distance	Map ID	Page
UNOCAL #1974 Facility Id: 19023195 Status: A	1944 PICO BLVD	N 1/4 - 1/2 (0.296 mi.)	Y161	149
Lower Elevation	Address	Direction / Distance	Map ID	Page
VERIZON CALIFORNIA I Facility Id: 19019385 Status: A	1515 OCEAN PARK BLVD	S 0 - 1/8 (0.039 mi.)	B24	24
TEXACO STATION #0341 Facility Id: 19015636 Status: A	1410 PICO BLVD	WNW 1/4 - 1/2 (0.263 mi.)	T109	105
HANS MOBIL Facility Id: 19002924 Status: A	1348 PICO BLVD	WNW 1/4 - 1/2 (0.294 mi.)	X143	135

Records of Emergency Release Reports

HMIRS: The Hazardous Materials Incident Report System contains hazardous material spill incidents reported to the Department of Transportation. The source of this database is the U.S. EPA.

A review of the HMIRS list, as provided by EDR, and dated 12/28/2016 has revealed that there is 1 HMIRS site within approximately 0.375 miles of the target property.

Equal/Higher Elevation	Address	Direction / Distance	Map ID	Page
1944 PICO BLVD	1944 PICO BLVD	N 1/4 - 1/2 (0.296 mi.)	Y167	154

CA CHMIRS: The California Hazardous Material Incident Report System contains information on reported hazardous material incidents, i.e., accidental releases or spills. The source is the California Office of Emergency Services.

A review of the CA CHMIRS list, as provided by EDR, and dated 12/06/2016 has revealed that there are 31 CA CHMIRS sites within approximately 0.375 miles of the target property.

Equal/Higher Elevation	Address	Direction / Distance	Map ID	Page
Not reported OES Incident Number: 3-4569	1801 OCEAN PARK BLVD	E 0 - 1/8 (0.115 mi.)	F61	57
SANTA MONICA COLLEGE	1900 PICO BLVD	NNW 1/8 - 1/4 (0.209 mi.)	O83	73

OES Incident Number: 7-2630 **OES Incident Number: 981** Not reported OES Incident Number: 16-4393 Not reported OES Incident Number: 976 Not reported OES Incident Number: 4-5553 Not reported OES Incident Number: 15-7635 Not reported OES Incident Number: 4-5688 Not reported OES Incident Number: 15-2556 Not reported OES Incident Number: 4-0660 Not reported OES Incident Number: 5-0842 Not reported OES Incident Number: 08-8566 Not reported OES Incident Number: 08-0782 Not reported OES Incident Number: 4-5576 Not reported OES Incident Number: 5-1046 OES Incident Number: 13-0358 Lower Elevation Not reported **OES** Incident Number Not reported **OES** Incident Number SANTA MONICA COL **OES** Incident Number Not reported **OES** Incident Number Not reported **OES** Incident Number

Not reported

Not reported

Not reported

Not reported

2231 20TH ST.	NNE 1/8 - 1/4 (0.218 mi.)	86	88
1700 PICO BLVD POOL	NNW 1/8 - 1/4 (0.238 mi.)	O92	94
2115 OCEAN PARK PLAC	ENE 1/4 - 1/2 (0.266 mi.)	R123	119
2121 OCEAN PARK BLVD	ENE 1/4 - 1/2 (0.274 mi.)	R124	120
2121 OCEAN PARK BLVD	ENE 1/4 - 1/2 (0.276 mi.)	R125	122
2122 OCEAN PARK BLVD	ENE 1/4 - 1/2 (0.285 mi.)	R137	129
1905 PICO BLVD X 19T	N 1/4 - 1/2 (0.293 mi.)	V141	133
1944 PICO BLVD.	N 1/4 - 1/2 (0.296 mi.)	Y165	153
PEARL PLACE NORTH AN	NE 1/4 - 1/2 (0.317 mi.)	AC178	161
2211 PEAL ST	NE 1/4 - 1/2 (0.326 mi.)	AC188	173
2102 PICO BLVD.	N 1/4 - 1/2 (0.340 mi.)	AA202	182
2019 PICO BLVD	N 1/4 - 1/2 (0.348 mi.)	AG209	187

Lower Elevation	Address	Direction / Distance	Map ID	Page
Not reported OES Incident Number: 08-7296	1420 MAPLE ST.	SSW 0 - 1/8 (0.073 mi.)	41	43
Not reported OES Incident Number: 7-4249	1524 GRANT STREET	WNW 1/8 - 1/4 (0.155 mi.)	170	62
SANTA MONICA COLLEGE OES Incident Number: 12-1619	2121 16TH ST	NW 1/8 - 1/4 (0.180 mi.)	75	65
Not reported OES Incident Number: 4-6657	2615 EUCLID STREET	SSW 1/8 - 1/4 (0.219 mi.)	P87	89
Not reported OES Incident Number: 4-1924	2621 EUCLID AVENUE	SSW 1/8 - 1/4 (0.219 mi.)	P88	90
Not reported OES Incident Number: 4-5005	2020 OAK STREET	E 1/8 - 1/4 (0.223 mi.)	M90	92
Not reported OES Incident Number: 16-4837	1510 PICO BLVD.	WNW 1/4 - 1/2 (0.252 mi.)	T104	100
Not reported OES Incident Number: 7-6705	1348 ASHLAND AVE	S 1/4 - 1/2 (0.256 mi.)	U106	102
Not reported	1400 PICO BLVD.	WNW 1/4 - 1/2 (0.287 mi.)	X139	131

155
156
160
163
179
193
194
196
)

WA SPILLS: Depending on the state, these may be active or inactive facilities or open dumps that failed to meet RCRA Subtitle D Section 4004 criteria for solid waste landfills or disposal sites.

A review of the WA SPILLS list, as provided by EDR, and dated 12/07/2016 has revealed that there is 1 WA SPILLS site within approximately 0.375 miles of the target property.

Lower Elevation	Address	Direction / Distance	Map ID	Page
UNKNOWN Facility ID: 205651	1-90 AT TRUCK SCALE	WNW 1/4 - 1/2 (0.281 mi.)	T127	124

Other Ascertainable Records

RCRA NonGen / NLR: RCRAInfo is EPA's comprehensive information system, providing access to data supporting the Resource Conservation and Recovery Act (RCRA) of 1976 and the Hazardous and Solid Waste Amendments (HSWA) of 1984. The database includes selective information on sites which generate, transport, store, treat and/or dispose of hazardous waste as defined by the Resource Conservation and Recovery Act (RCRA). Non-Generators do not presently generate hazardous waste.

A review of the RCRA NonGen / NLR list, as provided by EDR, and dated 12/12/2016 has revealed that there is 1 RCRA NonGen / NLR site within approximately 0.375 miles of the target property.

Lower Elevation	Address	Direction / Distance	Map ID	Page
I AND I INVESTMENTS	1706 OCEAN PARK BLVD	ESE 0 - 1/8 (0.039 mi.)	C30	29

FINDS: The Facility Index System contains both facility information and "pointers" to other sources of information that contain more detail. These include: RCRIS; Permit Compliance System (PCS); Aerometric Information Retrieval System (AIRS); FATES (FIFRA [Federal Insecticide Fungicide Rodenticide Act] and TSCA Enforcement System, FTTS [FIFRA/TSCA Tracking System]; CERCLIS; DOCKET (Enforcement Docket used to manage and track information on civil judicial enforcement cases for all environmental statutes); Federal Underground Injection Control (FURS); Federal Reporting Data System (FRDS); Surface Impoundments (SIA); TSCA Chemicals in Commerce Information System (CICS); PADS; RCRA-J (medical waste transporters/disposers); TRIS; and TSCA. The source of this database is the U.S. EPA/NTIS.

A review of the FINDS list, as provided by EDR, and dated 04/04/2017 has revealed that there are 19 FINDS sites within approximately 0.375 miles of the target property.

Equal/Higher Elevation	Address	Direction / Distance	Map ID	Page
SANTA MONICA COMMUNI	1900 PICO BLVD.	NNW 1/8 - 1/4 (0.209 mi.)	O81	71
OMEGA CLEANERS	1703 PICO BLVD	NW 1/4 - 1/2 (0.251 mi.)	S102	98
SANTA MONICA COLLEGE	1900 PICO BLVD	N 1/4 - 1/2 (0.266 mi.)	V121	117
TOSCO - 76 STATION #	1944 PICO BLVD	N 1/4 - 1/2 (0.284 mi.)	V133	128
POULDAR OIL	1944 PICO BLVD	N 1/4 - 1/2 (0.284 mi.)	V134	128
JOHNNY'S AUTO REPAIR	2102 PICO BLVD	N 1/4 - 1/2 (0.340 mi.)	AA204	184
Lower Elevation	Address	Direction / Distance	Map ID	Page
VERIZON WIRELESS: SA	1650 OCEAN PARK BOUL	SE 0 - 1/8 (0.011 mi.)	C10	17
MODEL CLEANERS	1618 OCEAN PARK BLVD	SSE 0 - 1/8 (0.020 mi.)	B13	18
VERIZON CALIFORNIA,	1515 OCEAN PARK BLVD	S 0 - 1/8 (0.039 mi.)	B22	24
I AND I INVESTMENTS	1706 OCEAN PARK BLVD	ESE 0 - 1/8 (0.039 mi.)	C30	29
CITY OF SANTA MONICA	2225 16TH ST	NW 0 - 1/8 (0.080 mi.)	E47	49
SANTA MONICA SWIM CE	2225 16TH ST	NW 0 - 1/8 (0.080 mi.)	E48	49
MARC GUIRGUIS TEXACO	1410 PICO BLVD	WNW 1/4 - 1/2 (0.263 mi.)	T113	109
TEXACO	1410 PICO BLVD	WNW 1/4 - 1/2 (0.263 mi.)	T116	114
SUPERCHARGED INC	1348 PICO BLVD	WNW 1/4 - 1/2 (0.294 mi.)	X144	137
MACDOWELL TRUST PROP	1348 PICO BLVD W	WNW 1/4 - 1/2 (0.294 mi.)	X147	138
FITZPATRICK'S SERVIC	1325 PICO BLVD.	WNW 1/4 - 1/2 (0.323 mi.)	X181	164
MORE JOY AUTOMOTIVE	1325 PICO BLVD	WNW 1/4 - 1/2 (0.323 mi.)	X186	171
SAMO WHEEL & BRAKE S	1310 PICO BLVD	WNW 1/4 - 1/2 (0.333 mi.)	Z194	176

ECHO: ECHO provides integrated compliance and enforcement information for about 800,000 regulated facilities nationwide.

A review of the ECHO list, as provided by EDR, and dated 03/19/2017 has revealed that there are 5 ECHO sites within approximately 0.375 miles of the target property.

Equal/Higher Elevation	Address	Direction / Distance	Map ID	Page
OMEGA CLEANERS	1703 PICO BLVD	NW 1/4 - 1/2 (0.251 mi.)	S102	98
Lower Elevation	Address	Direction / Distance	Map ID	Page
MODEL CLEANERS	1618 OCEAN PARK BLVD	SSE 0 - 1/8 (0.020 mi.)	B13	18
I AND I INVESTMENTS	1706 OCEAN PARK BLVD	ESE 0 - 1/8 (0.039 mi.)	C30	29
CITY OF SANTA MONICA	2225 16TH ST	NW 0 - 1/8 (0.080 mi.)	E47	49
TEXACO	1410 PICO BLVD	WNW 1/4 - 1/2 (0.263 mi.)	T116	114

CA DRYCLEANERS: A list of drycleaner related facilities that have EPA ID numbers. These are facilities with certain SIC codes: power laundries, family and commercial; garment pressing and cleaners' agents; linen supply; coin-operated laundries and cleaning; drycleaning plants except rugs; carpet and upholster cleaning; industrial launderers; laundry and garment services.

A review of the CA DRYCLEANERS list, as provided by EDR, and dated 09/02/2016 has revealed that there is 1 CA DRYCLEANERS site within approximately 0.375 miles of the target property.

Lower Elevation	Address	Direction / Distance	Map ID	Page
PARIS BELL CLEANERS EPA Id: CAL000311021 EPA Id: CAD981622152	1706 OCEAN PARK BLVD	ESE 0 - 1/8 (0.039 mi.)	C32	32

CA EMI: Toxics and criteria pollutant emissions data collected by the ARB and local air pollution agencies

A review of the CA EMI list, as provided by EDR, and dated 12/31/2014 has revealed that there are 5 CA EMI sites within approximately 0.375 miles of the target property.

Equal/Higher Elevation	Address	Direction / Distance	Map ID	Page
SANTA MONICA COLLEGE Facility Id: 44115	1900 PICO BLVD	NNW 1/8 - 1/4 (0.209 mi.)	O83	73
Lower Elevation	Address	Direction / Distance	Map ID	Page
MODEL CLEANERS Facility Id: 54873	1618 OCEAN PARK BLVD	SSE 0 - 1/8 (0.020 mi.)	B13	18
GTE CALIFORNIA Facility Id: 52206	1515 OCEAN PARK	S 0 - 1/8 (0.039 mi.)	B20	23
PARIS BELL CLEANERS Facility Id: 20660	1706 OCEAN PARK BLVD	ESE 0 - 1/8 (0.039 mi.)	C32	32
SANTA MONICA COL Facility Id: 12891	2121 16TH & PEARL ST	NW 1/8 - 1/4 (0.126 mi.)	E65	60

CA HAZNET: The data is extracted from the copies of hazardous waste manifests received each year by the DTSC. The annual volume of manifests is typically 700,000-1,000,000 annually, representing approximately 350,000-500,000 shipments. Data from non-California manifests & continuation sheets are not included at the present time. Data are from the manifests submitted without correction, and therefore many contain some invalid values for data elements such as generator ID, TSD ID, waste category, & disposal method. The source is the Department of Toxic Substance Control is the agency. This database begins with calendar year 1993.

A review of the CA HAZNET list, as provided by EDR, and dated 12/31/2015 has revealed that there are 78 CA HAZNET sites within approximately 0.375 miles of the target property.

Equal/Higher Elevation	Address	Direction / Distance	Map ID	Page
DOMINIQUE DROZDZ GEPAID: CAC002834837	1702 CEDAR ST	NNE 0 - 1/8 (0.020 mi.)	15	21
THOMAS JAMES CAPITAL GEPAID: CAC002808076	1724 PINE ST	ENE 0 - 1/8 (0.057 mi.)	37	38
GWENDOLYN SIMMONS	1811 OCEAN PARK BLVD	E 1/8 - 1/4 (0.133 mi.)	F66	60

GEPAID: CAC002721867				
ALVIN WOLK GEPAID: CAC002667699	2451 20TH ST APT 4	ENE 1/8 - 1/4 (0.180 mi.)	J74	65
SANTA MONICA COMMUNI GEPAID: CAD038735049	1900 PICO BLVD	NNW 1/8 - 1/4 (0.209 mi.)	O80	69
SANTA MONICA COLLEGE GEPAID: CAC002727101	1900 PICO BLVD	NNW 1/8 - 1/4 (0.209 mi.)	O83	73
SANTA MONICA COMMUNI GEPAID: CAC002639758	1900 PICO BLVD	NNW 1/8 - 1/4 (0.209 mi.)	O84	87
GUIDO LAMELL GEPAID: CAC002694450	2402 21ST ST	NE 1/8 - 1/4 (0.231 mi.)	Q91	94
CITY OF SANTA MONICA GEPAID: CAC002574472	1700 PICO BLVD	NNW 1/8 - 1/4 (0.238 mi.)	O93	95
OMEGA CLEANERS GEPAID: CAL000112521	1703 PICCO	NW 1/4 - 1/2 (0.251 mi.)	S101	98
ANDRES WILLE GEPAID: CAC002650909	2421 21ST ST	NE 1/4 - 1/2 (0.252 mi.)	Q103	100
JUSTIN MASTRANGELO GEPAID: CAC002835265	2415 21ST ST	NE 1/4 - 1/2 (0.252 mi.)	Q105	101
TOSCO CORPORATION ST GEPAID: CAL000139065	1944 PICO BLVD	N 1/4 - 1/2 (0.284 mi.)	V131	125
UNOCAL SERVICE STATI GEPAID: CAD981646318	1944 PICO BLVD	N 1/4 - 1/2 (0.284 mi.)	V132	126
COMMUNITY CORP OF SA GEPAID: CAC002567833	2122 PICO BLVD	N 1/4 - 1/2 (0.367 mi.)	218	192
	2122 PICO BLVD	N 1/4 - 1/2 (0.367 mi.) Direction / Distance	218 <u>Map ID</u>	192 Page
GEPAID: CAC002567833		· · · · · · · · · · · · · · · · · · ·		
GEPAID: CAC002567833 Lower Elevation SCHIFFER, ED	Address	Direction / Distance	Map ID	Page
GEPAID: CAC002567833 Lower Elevation SCHIFFER, ED GEPAID: CAC002752176 PAC RIM LLC	Address 2502 16TH ST.	Direction / Distance S 0 - 1/8 (0.020 mi.)	Map ID B16	Page 21
GEPAID: CAC002567833 Lower Elevation SCHIFFER, ED GEPAID: CAC002752176 PAC RIM LLC GEPAID: CAC002624459 VERIZON CALIFORNIA I	Address 2502 16TH ST. 1711 OCEAN PARK BLVD	Direction / Distance S 0 - 1/8 (0.020 mi.) E 0 - 1/8 (0.038 mi.)	<u>Map ID</u> B16 D19	Page 21 22
GEPAID: CAC002567833 Lower Elevation SCHIFFER, ED GEPAID: CAC002752176 PAC RIM LLC GEPAID: CAC002624459 VERIZON CALIFORNIA I GEPAID: CAC001448824 VERIZON CALIFORNIA I	Address 2502 16TH ST. 1711 OCEAN PARK BLVD 1515 OCEAN PK	Direction / Distance S 0 - 1/8 (0.020 mi.) E 0 - 1/8 (0.038 mi.) S 0 - 1/8 (0.039 mi.)	Map ID B16 D19 B23	Page 21 22 24
GEPAID: CAC002567833 Lower Elevation SCHIFFER, ED GEPAID: CAC002752176 PAC RIM LLC GEPAID: CAC002624459 VERIZON CALIFORNIA I GEPAID: CAC001448824 VERIZON CALIFORNIA I GEPAID: CAC002837808 VERIZON CALIFORNIA I	Address 2502 16TH ST. 1711 OCEAN PARK BLVD 1515 OCEAN PK 1515 OCEAN PARK BLVD	Direction / Distance S 0 - 1/8 (0.020 mi.) E 0 - 1/8 (0.038 mi.) S 0 - 1/8 (0.039 mi.) S 0 - 1/8 (0.039 mi.)	Map ID B16 D19 B23 B24	Page 21 22 24 24
GEPAID: CAC002567833 Lower Elevation SCHIFFER, ED GEPAID: CAC002752176 PAC RIM LLC GEPAID: CAC002624459 VERIZON CALIFORNIA I GEPAID: CAC001448824 VERIZON CALIFORNIA I GEPAID: CAC002837808 VERIZON CALIFORNIA I GEPAID: CAC002186361 VERIZON CALIFORNIA I	Address 2502 16TH ST. 1711 OCEAN PARK BLVD 1515 OCEAN PK 1515 OCEAN PARK BLVD 1515 OCEAN PARK	Direction / Distance S 0 - 1/8 (0.020 mi.) E 0 - 1/8 (0.038 mi.) S 0 - 1/8 (0.039 mi.) S 0 - 1/8 (0.039 mi.) S 0 - 1/8 (0.039 mi.)	Map ID B16 D19 B23 B24 B25	Page 21 22 24 24 24 26
GEPAID: CAC002567833 Lower Elevation SCHIFFER, ED GEPAID: CAC002752176 PAC RIM LLC GEPAID: CAC002624459 VERIZON CALIFORNIA I GEPAID: CAC001448824 VERIZON CALIFORNIA I GEPAID: CAC002837808 VERIZON CALIFORNIA I GEPAID: CAC002186361 VERIZON CALIFORNIA I GEPAID: CAC002326929 VERIZON CALIFORNIA I	Address 2502 16TH ST. 1711 OCEAN PARK BLVD 1515 OCEAN PK 1515 OCEAN PARK 1515 OCEAN PARK 1515 OCEAN PARK	Direction / Distance S 0 - 1/8 (0.020 mi.) E 0 - 1/8 (0.038 mi.) S 0 - 1/8 (0.039 mi.)	Map ID B16 D19 B23 B24 B25 B26	Page 21 22 24 24 26 27
GEPAID: CAC002567833 Lower Elevation SCHIFFER, ED GEPAID: CAC002752176 PAC RIM LLC GEPAID: CAC002624459 VERIZON CALIFORNIA I GEPAID: CAC001448824 VERIZON CALIFORNIA I GEPAID: CAC002837808 VERIZON CALIFORNIA I GEPAID: CAC002186361 VERIZON CALIFORNIA I GEPAID: CAC002326929 VERIZON CALIFORNIA I GEPAID: CAC002787247 GTE INC	Address 2502 16TH ST. 1711 OCEAN PARK BLVD 1515 OCEAN PK 1515 OCEAN PARK BLVD 1515 OCEAN PARK 1515 OCEAN PARK 1515 OCEAN PARK BLVD	Direction / Distance S 0 - 1/8 (0.020 mi.) E 0 - 1/8 (0.038 mi.) S 0 - 1/8 (0.039 mi.)	Map ID B16 D19 B23 B24 B25 B26 B27	Page 21 22 24 24 26 27 27

GEPAID: CAL000311021				
PARIS BELL CLEANERS GEPAID: CAD981622152	1706 OCEANPARK BLVD	ESE 0 - 1/8 (0.039 mi.)	C34	35
TIM BULLOCK DC GEPAID: CAL000113071	1712 OCEAN PARK BLVD	ESE 0 - 1/8 (0.043 mi.)	C35	36
JEFFREY TENN - RESID GEPAID: CAC002717268	1643 OAK ST	SE 0 - 1/8 (0.065 mi.)	C38	39
KRAMER SPORTING GOOD GEPAID: CAL000332612	1727 OCEAN PARK BLVD	E 0 - 1/8 (0.066 mi.)	D39	39
KRAMER SPORTING GOOD GEPAID: CAL000291743	1727 OCEAN PARK BLVD	E 0 - 1/8 (0.066 mi.)	D40	41
MARTY'S LIQUOR GEPAID: CAC002675905	1736 OCEAN PARK BLVD	E 0 - 1/8 (0.079 mi.)	D43	45
CITY OF SANTA MONICA GEPAID: CAP000166629	2225 16TH ST	NW 0 - 1/8 (0.080 mi.)	E44	45
CITY OF SANTA MONICA GEPAID: CAR000171942	2225 16TH ST	NW 0 - 1/8 (0.080 mi.)	E46	47
MR. KOBRITZ GEPAID: CAC002722756	1417 PEARL ST	W 0 - 1/8 (0.089 mi.)	50	50
JAMES DOTY GEPAID: CAC002675370	1640 OAK ST	SE 0 - 1/8 (0.090 mi.)	51	50
SHELDON FIGOTEN DDS GEPAID: CAL000043880	1746 OCEAN PARK BLVD	E 0 - 1/8 (0.091 mi.)	F52	52
OCEAN PARK PRINTING GEPAID: CAL000036523	1740 OCEAN PARK BLVD	E 0 - 1/8 (0.093 mi.)	F53	53
LUZ JIMENEZ GEPAID: CAC002703397	2222 16TH ST	WNW 0 - 1/8 (0.099 mi.)	E54	54
ANNA ORVARSSON GEPAID: CAC002744233	1428 OAK ST	S 0 - 1/8 (0.105 mi.)	55	55
CHRISTEN KENNEL GEPAID: CAC002714066	2319 14TH ST APT 11	WSW 0 - 1/8 (0.111 mi.)	G57	56
EISLER INVESTMENT CO GEPAID: CAC002719563	2319 14TH ST	WSW 0 - 1/8 (0.111 mi.)	G58	56
EISLER INVESTMENT GR GEPAID: CAC002647449	2315 14TH ST APT 1	W 0 - 1/8 (0.111 mi.)	G59	57
SANTA MONICA MALIBU GEPAID: CAL000340116	2401 14TH ST	SW 0 - 1/8 (0.120 mi.)	H63	59
SANTA MONICA-MALIBU GEPAID: CAC000869880	2401 FOURTEENTH ST	SW 0 - 1/8 (0.120 mi.)	H64	59
JOSHUA ADANDE GEPAID: CAC002788950	1411 PACIFIC ST	WNW 1/8 - 1/4 (0.134 mi.)	167	61
ANA AND WILLIAM GREE GEPAID: CAC002740609	1344 PEARL ST	W 1/8 - 1/4 (0.147 mi.)	68	61
GUNDLACH, NANCY GEPAID: CAC002809241	1644 HILL ST	SE 1/8 - 1/4 (0.157 mi.)	71	63
MARTIN EICHHOLZ	1344 PACIFIC ST	W 1/8 - 1/4 (0.169 mi.)	K72	64

	GEPAID: CAC002715832				
V	VALL TO WALL PROPERT GEPAID: CAC002761295	1722 HILL ST	ESE 1/8 - 1/4 (0.172 mi.)	L73	64
C	OANA WEISER GEPAID: CAC002751000	1742 HILL ST	ESE 1/8 - 1/4 (0.191 mi.)	L77	68
J	OHN WASSON GEPAID: CAC002788488	1609 ASHLAND AVE.	SSE 1/8 - 1/4 (0.201 mi.)	78	68
Д	RLENE J VAILLANCOUR GEPAID: CAC002808866	1315 PEARL ST	W 1/8 - 1/4 (0.203 mi.)	N79	69
F	OBERT HOLDEN GEPAID: CAC002757321	1310 PEARL ST.	WSW 1/8 - 1/4 (0.214 mi.)	N85	87
C	OLORS ON PARADE GEPAID: CAL000181572	2107 OAK ST	E 1/4 - 1/2 (0.262 mi.)	R107	103
Т	EXACO REFINING AND GEPAID: CAL000047462	1410 PICO	WNW 1/4 - 1/2 (0.263 mi.)	T114	109
7	EXACO GEPAID: CAR000067603	1410 PICO BLVD	WNW 1/4 - 1/2 (0.263 mi.)	T116	114
S	TEVEN LUFF GEPAID: CAC002761802	1211 PEARL ST	WSW 1/4 - 1/2 (0.282 mi.)	W128	124
ĸ	IM LUNDSFORD GEPAID: CAC002688307	1345 SUNSET AVE	SSE 1/4 - 1/2 (0.287 mi.)	U138	131
J	OHN ROBINSON GEPAID: CAC002678023	1207 PEARL ST	WSW 1/4 - 1/2 (0.291 mi.)	W140	132
Т	HE MACDOWELL TRUST GEPAID: CAC000950464	1348 PICO BLVD	WNW 1/4 - 1/2 (0.294 mi.)	X149	138
V	VEST PICO MOBILE GEPAID: CAL000207226	1348 PICO BLVD	WNW 1/4 - 1/2 (0.294 mi.)	X151	140
J	AQUES MASSACHI GEPAID: CAC002608911	1348 PICO BLVD	WNW 1/4 - 1/2 (0.294 mi.)	X152	140
S	SUPERCHARGED INC GEPAID: CAL000317579	1348 PICO BLVD	WNW 1/4 - 1/2 (0.294 mi.)	X155	142
E	YRON WOODLEY TIRE C GEPAID: CAL912674953	1330 PICO BLVD	WNW 1/4 - 1/2 (0.310 mi.)	Z173	158
N	IARCUS PERKINS GEPAID: CAC002725084	1602 SUNSET AVE	SSE 1/4 - 1/2 (0.312 mi.)	174	159
N	IORE JOY AUTOMOTIVE GEPAID: CAL000274593	1325 PICO BLVD	WNW 1/4 - 1/2 (0.323 mi.)	X184	166
F	ITZPATRICKS SERVICE GEPAID: CAL000028398	1325 PICO BLVD	WNW 1/4 - 1/2 (0.323 mi.)	X187	171
Т	UNICK, EILEEN GEPAID: CAC002775882	1639 SUNSET AVE	SE 1/4 - 1/2 (0.327 mi.)	190	175
F	AUL BLOUNT GEPAID: CAC002755267	3021 LINDA LN	SSE 1/4 - 1/2 (0.331 mi.)	AD192	175
Ν	IARTIN ROSMARIN GEPAID: CAC002744060	3015 LINDA LN	SSE 1/4 - 1/2 (0.332 mi.)	AD193	176
S	AMO WHEEL/BRAKE SER	1310 PICO BLVD	WNW 1/4 - 1/2 (0.333 mi.)	Z196	178

GEPAID: CAL912405751				
NOAM DOUTAGLOU GEPAID: CAC002687969	2205 HILL ST	E 1/4 - 1/2 (0.338 mi.)	198	179
FRED RAPOPORT GEPAID: CAC002781543	1726 WELLESLEY DR	SE 1/4 - 1/2 (0.343 mi.)	AE207	185
GRACE AKAZAWA GEPAID: CAC002672104	1129 ASHLAND AVE	S 1/4 - 1/2 (0.347 mi.)	AF208	186
FRASER, HARRIET GEPAID: CAC002829776	1749 WELLESLEY DR	SE 1/4 - 1/2 (0.351 mi.)	AE210	189
RONALD GOMEZ GEPAID: CAC002829228	3031 LINDA LN	SSE 1/4 - 1/2 (0.355 mi.)	AD212	190
RALPH RENNIE GEPAID: CAC002776106	1204 ASHLAND AVE.	S 1/4 - 1/2 (0.357 mi.)	AF213	190
ALAN RISCH GEPAID: CAC002792100	1102 MAPLE ST	SW 1/4 - 1/2 (0.357 mi.)	AH214	191

CA HIST CORTESE: The sites for the list are designated by the State Water Resource Control Board [LUST], the Integrated Waste Board [SWF/LS], and the Department of Toxic Substances Control [CALSITES]. This listing is no longer updated by the state agency.

A review of the CA HIST CORTESE list, as provided by EDR, and dated 04/01/2001 has revealed that there are 4 CA HIST CORTESE sites within approximately 0.375 miles of the target property.

Equal/Higher Elevation	Address	Direction / Distance	Map ID	Page
SANTA MONICA COLLEGE Reg ld: 904040316	1900 PICO BLVD	NNW 1/8 - 1/4 (0.209 mi.)	O83	73
TOSCO S.S. #1974 Reg ld: 904050125	1944 PICO	N 1/4 - 1/2 (0.296 mi.)	Y160	147
Lower Elevation	Address	Direction / Distance	Map ID	Page
MARC GUIRGUIS TEXACO Reg Id: 904050216 Reg Id: 006054	1410 PICO BLVD	 WNW 1/4 - 1/2 (0.263 mi.)	T115	111

CA NPDES: A listing of NPDES permits, including stormwater.

A review of the CA NPDES list, as provided by EDR, and dated 11/14/2016 has revealed that there are 2 CA NPDES sites within approximately 0.375 miles of the target property.

Equal/Higher Elevation	Address	Direction / Distance	Map ID	Page
SANTA MONICA COLLEGE Facility Status: Active	1900 PICO BLVD	NNW 1/8 - 1/4 (0.209 mi.)	O83	73
STUDENT SERVICES AND	1900 PICO BLVD	N 1/4 - 1/2 (0.266 mi.)	V122	118

CA PEST LIC: A listing of licenses and certificates issued by the Department of Pesticide Regulation. The DPR issues licenses and/or certificates to: Persons and businesses that apply or sell pesticides; Pest control dealers and brokers; Persons who advise on agricultural pesticide applications.

A review of the CA PEST LIC list, as provided by EDR, and dated 12/06/2016 has revealed that there is 1 CA PEST LIC site within approximately 0.375 miles of the target property.

Equal/Higher Elevation	Address	Direction / Distance	Map ID	Page
WEIGANG YANG	2141 21ST STREET	NNE 1/4 - 1/2 (0.312 mi.)	AA175	159

CA Notify 65: Listings of all Proposition 65 incidents reported to counties by the State Water Resources Control Board and the Regional Water Quality Control Board. This database is no longer updated by the reporting agency.

A review of the CA Notify 65 list, as provided by EDR, and dated 12/16/2016 has revealed that there is 1 CA Notify 65 site within approximately 0.375 miles of the target property.

Lower Elevation	Address	Direction / Distance	Map ID	Page
PARIS BELL CLEANERS	1706 OCEAN PARK BLVD	ESE 0 - 1/8 (0.039 mi.)	C32	32

The Los Angeles County Site Mitigation Log comes from Community Health Services.

A review of the LA Co. Site Mitigation list, as provided by EDR, and dated 03/29/2016 has revealed that there is 1 LA Co. Site Mitigation site within approximately 0.375 miles of the target property.

Equal/Higher Elevation	Address	Direction / Distance	Map ID	Page
SANTA MONICA COLLEGE	1900 PICO BLVD	NNW 1/8 - 1/4 (0.209 mi.)	O83	73
Case ID: RO0000096 Site ID: SD0000092				

EDR HIGH RISK HISTORICAL RECORDS

EDR Exclusive Records

EDR Hist Auto: EDR has searched selected national collections of business directories and has collected listings of potential gas station/filling station/service station sites that were available to EDR researchers. EDR's review was limited to those categories of sources that might, in EDR's opinion, include gas station/filling station/service station establishments. The categories reviewed included, but were not limited to gas, gas station, gasoline station, filling station, auto, automobile repair, auto service station, service station, etc. This database falls within a category of information EDR classifies as "High Risk Historical Records", or HRHR. EDR's HRHR effort presents unique and sometimes proprietary data about past sites and operations that typically create environmental concerns, but may not show up in current government records searches.

A review of the EDR Hist Auto list, as provided by EDR, has revealed that there are 24 EDR Hist Auto sites within approximately 0.375 miles of the target property.

Equal/Higher Elevation	Address	Direction / Distance	Map ID	Page
SILVERNALE JOHN D	1801 OCEAN PARK BL	E 0 - 1/8 (0.115 mi.)	F60	57

EXECUTIVE SUMMARY

Equal/Higher Elevation	Address	Direction / Distance	Map ID	Page
PERALES GILBERT P	1919 PICO BLVD	N 1/4 - 1/2 (0.285 mi.)	V136	129
HOCHHALTER VICTOR L	1944 PICO BLVD	N 1/4 - 1/2 (0.296 mi.)	Y159	146
TRIPP E L	1935 PICO BLVD	N 1/4 - 1/2 (0.301 mi.)	V169	155
PORTER VAUGHT	2001 PICO BLVD	N 1/4 - 1/2 (0.326 mi.)	Y189	174
BEASLEY W C	2102 PICO BLVD	N 1/4 - 1/2 (0.340 mi.)	AA203	183
AUTO MIO LLC	2110 PICO BLVD	N 1/4 - 1/2 (0.352 mi.)	AG211	190
RICARDO AUTO REPAIR	2116 PICO BLVD	N 1/4 - 1/2 (0.360 mi.)	AA216	192
DANFORTH & CO INC	2301 OCEAN PARK BL	ENE 1/4 - 1/2 (0.361 mi.)	AI217	192
FARNDELL C E	2301 OCEAN PARK BL	ENE 1/4 - 1/2 (0.371 mi.)	AI222	197
Lower Elevation	Address	Direction / Distance	Map ID	Page
BELL G C	2575 W 16TH ST	S 0 - 1/8 (0.008 mi.)	B9	17
MC NINCH DALLAS W	1703 OCEAN PARK BL	ESE 0 - 1/8 (0.023 mi.)	C17	22
SPICER R A SERVICE S	1523 OCEAN PARK BL	S 0 - 1/8 (0.028 mi.)	B18	22
KRAVETT ALEX ASSOCIA	1750 OCEAN PARK BL	E 0 - 1/8 (0.111 mi.)	F56	55
SALMON R B	1602 PICO BLVD	NW 1/8 - 1/4 (0.248 mi.)	S97	97
HILAIEL A E	1602 PICO BLVD	NW 1/8 - 1/4 (0.249 mi.)	S98	97
SYNANON FOUNDATION I	1410 PICO BLVD	WNW 1/4 - 1/2 (0.263 mi.)	T111	108
MEL S MOBIL SERVICE	1402 PICO BLVD	WNW 1/4 - 1/2 (0.282 mi.)	T129	125
WOODLEY B R	1348 PICO BLVD	WNW 1/4 - 1/2 (0.294 mi.)	X158	146
VOLVO SWEDISH AUTO	1350 PICO BLVD	WNW 1/4 - 1/2 (0.314 mi.)	X176	160
FITZPATRICK DONALD J	1325 PICO BLVD	WNW 1/4 - 1/2 (0.323 mi.)	X182	165
JOHNSON CLARENCE	1962 14TH ST	WNW 1/4 - 1/2 (0.330 mi.)	X191	175
OKUMURA MASANGE	1310 PICO	WNW 1/4 - 1/2 (0.333 mi.)	Z195	177
SIMON S SERVICE	1302 PICO BLVD	WNW 1/4 - 1/2 (0.343 mi.)	Z206	185

EDR Hist Cleaner: EDR has searched selected national collections of business directories and has collected listings of potential dry cleaner sites that were available to EDR researchers. EDR's review was limited to those categories of sources that might, in EDR's opinion, include dry cleaning establishments. The categories reviewed included, but were not limited to dry cleaners, cleaners, laundry, laundromat, cleaning/laundry, wash & dry etc. This database falls within a category of information EDR classifies as "High Risk Historical Records", or HRHR. EDR's HRHR effort presents unique and sometimes proprietary data about past sites and operations that typically create environmental concerns, but may not show up in current government records searches.

A review of the EDR Hist Cleaner list, as provided by EDR, has revealed that there are 22 EDR Hist Cleaner sites within approximately 0.375 miles of the target property.

Equal/Higher Elevation	Address	Direction / Distance	Map ID	Page
CASEY WHITE	2450 20TH ST	ENE 1/8 - 1/4 (0.155 mi.)	J69	62
BURNS WM	2102 OCEAN PARK BL	ENE 1/8 - 1/4 (0.242 mi.)	R94	96
THOMPSON S QUALITY C	1654 PICO BLVD	NW 1/8 - 1/4 (0.245 mi.)	S95	96
STEANS BERNARD J	1713 PICO BLVD	NNW 1/4 - 1/2 (0.251 mi.)	O99	97
OMEGA CLEANER	1703 PICO BLVD	NW 1/4 - 1/2 (0.251 mi.)	S100	97
MAXWELLS CARPET SERV	2006 18TH ST	NNW 1/4 - 1/2 (0.297 mi.)	168	154
PATIO LAUNDER IT	2020 PICO BLVD	N 1/4 - 1/2 (0.318 mi.)	Y179	163
MARKLE L H	2126 PICO BLVD	N 1/4 - 1/2 (0.359 mi.)	AG215	192
Lower Elevation	Address	Direction / Distance	Map ID	Page
PLATT SIMON	2586 W 16TH ST	SSE 0 - 1/8 (0.008 mi.)	B8	17
YOUR LAUNDRY	1616 OCEAN PARK BL	SSE 0 - 1/8 (0.016 mi.)	B11	17
MEE KONG LAUNDRY	1632 OCEAN PARK BL	SE 0 - 1/8 (0.019 mi.)	C12	18

EXECUTIVE SUMMARY

Lower Elevation Address **Direction / Distance** Map ID Page MODEL CLEANERS 1618 OCEAN PARK BL SSE 0 - 1/8 (0.020 mi.) B14 20 ESE 0 - 1/8 (0.039 mi.) PARIS BELL CSTM QLTY 1706 OCEAN PARK BLVD C33 34 CHEM DRY OF SANTA MO S 0 - 1/8 (0.045 mi.) B36 1501 OCEAN PARK BLVD 38 E 0 - 1/8 (0.078 mi.) D42 LLOYD B M 1734 OCEAN PARK BL 44 E 0 - 1/8 (0.085 mi.) SUNSET PARK LAUNDRET 1737 OCEAN PARK BL D49 49 SUPERIOR CARPET ENTE 1814 OAK ST E 1/8 - 1/4 (0.181 mi.) M76 67 BUCKWHEAT CARPET CLE 1319 PACIFIC ST W 1/8 - 1/4 (0.222 mi.) K89 92 2100 OCEAN PARK BL E 1/8 - 1/4 (0.246 mi.) R96 **J & B CLEANERS** 96 MAPLESDEN DK CSTM CR 1313 ASHLAND AVE S 1/4 - 1/2 (0.277 mi.) 126 123 **OLYMPIC CARPET & UPH** 1116 OAK ST SSW 1/4 - 1/2 (0.339 mi.) 200 181 ANDYS CLEANERS 1302 PICO BLVD WNW 1/4 - 1/2 (0.343 mi.) Z205 184

EDR RECOVERED GOVERNMENT ARCHIVES

Exclusive Recovered Govt. Archives

CA RGA LUST: The EDR Recovered Government Archive Leaking Underground Storage Tank database provides a list of LUST incidents derived from historical databases and includes many records that no longer appear in current government lists. Compiled from Records formerly available from the State Water Resources Control Board in California.

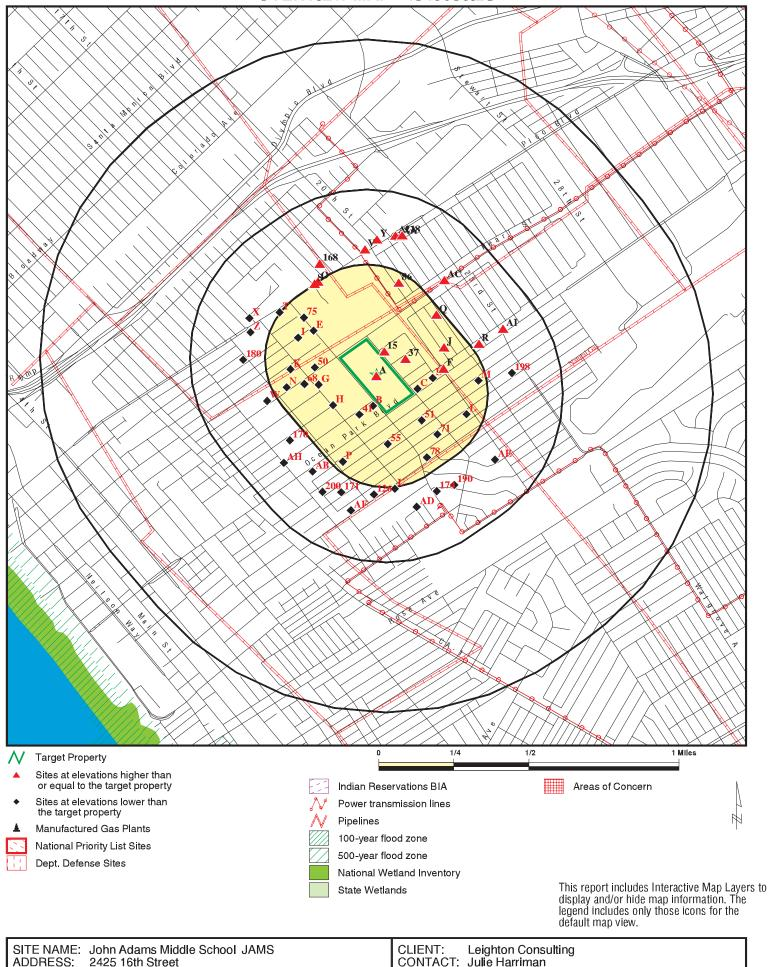
A review of the CA RGA LUST list, as provided by EDR, has revealed that there are 12 CA RGA LUST sites within approximately 0.375 miles of the target property.

Equal/Higher Elevation	Address	Direction / Distance	Map ID	Page
SANTA MONICA COLLEGE TOSCO S.S. #1974 TOSCO - 76 STATION #	1900 PICO BLVD 1944 PICO BLVD 1944 PICO BLVD	NNW 1/8 - 1/4 (0.209 mi.) N 1/4 - 1/2 (0.284 mi.) N 1/4 - 1/2 (0.284 mi.)	O82 V130	72 125 129
Lower Elevation	Address	Direction / Distance	V135 Map ID	Page
TEXACO MARC GUIRGUIS TEXACO TEXACO # TEXACO STATION # MACDOWELL TRUST PROP HAN'S SHELL SERVICE HAN'S SHELL SERVICE SHELL FITZPATRICK'S SERVIC	1410 PICO BLVD 1410 PICO BLVD 1410 PICO BLVD 1410 PICO BLVD 1348 PICO BLVD W 1348 PICO BLVD W 1348 PICO BLVD W 1348 PICO BLVD W 1348 PICO BLVD W 1345 PICO BLVD.	WNW 1/4 - 1/2 (0.263 mi.) WNW 1/4 - 1/2 (0.294 mi.)	T110 T112 T117 T118 X142 X145 X145 X148 X156 X183	107 108 116 135 137 138 143 166

EXECUTIVE SUMMARY

There were no unmapped sites in this report.

OVERVIEW MAP - 4945038.2S

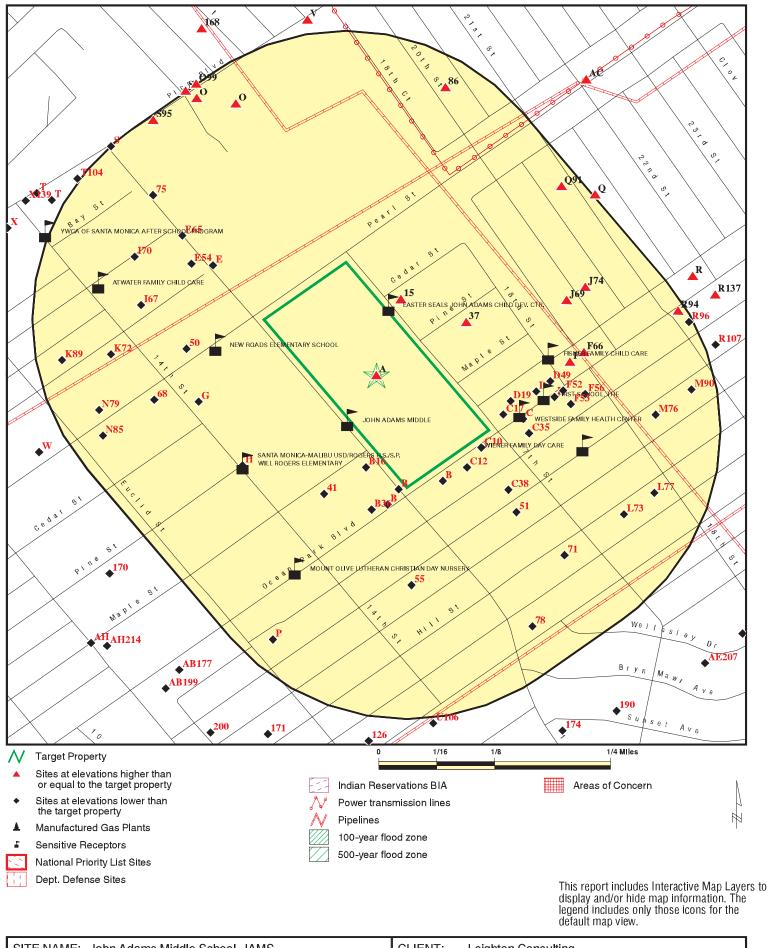


E NAME.	
DRESS:	2425 16th Street
	Santa Monica CA 90405
T/LONG:	34.013346 / 118.469152

LA.

CLIENT: Leighton Consulting CONTACT: Julie Harriman INQUIRY #: 4945038.2s DATE: May 22, 2017 9:12 pm Copyright © 2017 EDR, Inc. © 2015 TomTom Rel. 2015.

DETAIL MAP - 4945038.2S



SITE NAME: John Adams Middle School JAMSCLIENT: Leighton Consulting CONTACT: Julie Harriman INQUIRY # 4945038.2s DATE: May 22, 2017 9:16 pm
--

Database	Search Distance (Miles)	Target Property	< 1/8	1/8 - 1/4	1/4 - 1/2	1/2 - 1	> 1	Total Plotted
STANDARD ENVIRONMEN	TAL RECORDS							
Federal NPL site list								
NPL Proposed NPL NPL LIENS	0.375 0.375 0.375		0 0 0	0 0 0	0 0 0	NR NR NR	NR NR NR	0 0 0
Federal Delisted NPL sit	e list							
Delisted NPL	0.375		0	0	0	NR	NR	0
Federal CERCLIS list								
FEDERAL FACILITY SEMS	0.375 0.375		0 0	0 0	0 0	NR NR	NR NR	0 0
Federal CERCLIS NFRA	P site list							
SEMS-ARCHIVE	0.375		0	0	0	NR	NR	0
Federal RCRA CORRAC	TS facilities li	st						
CORRACTS	0.375		0	0	0	NR	NR	0
Federal RCRA non-COR	RACTS TSD f	acilities list						
RCRA-TSDF	0.375		0	0	0	NR	NR	0
Federal RCRA generator	rs list							
RCRA-LQG RCRA-SQG RCRA-CESQG	0.375 0.375 0.375		0 2 0	1 0 0	0 2 0	NR NR NR	NR NR NR	1 4 0
Federal institutional con engineering controls reg								
LUCIS	0.375		0	0	0	NR	NR	0
US ENG CONTROLS US INST CONTROL	0.375 0.375		0 0	0 0	0 0	NR NR	NR NR	0 0
Federal ERNS list	0.010		Ū	Ū	Ū			Ū
ERNS	0.375		1	0	1	NR	NR	2
State- and tribal - equiva			-	-	·			_
CA RESPONSE	0.375		0	0	0	NR	NR	0
State- and tribal - equiva		5	-	-	-			-
CA ENVIROSTOR	0.375		0	1	0	NR	NR	1
State and tribal landfill a solid waste disposal site	nd/or		-		-			
CA SWF/LF	0.375		0	0	0	NR	NR	0
State and tribal leaking	storage tank l	ists						
CA LUST	0.375		0	1	7	NR	NR	8

Database	Search Distance (Miles)	Target Property	< 1/8	1/8 - 1/4	1/4 - 1/2	1/2 - 1	> 1	Total Plotted
INDIAN LUST CA SLIC	0.375 0.375		0 0	0 0	0 0	NR NR	NR NR	0 0
State and tribal register	ed storage ta	nk lists						
FEMA UST CA UST CA AST INDIAN UST	0.375 0.375 0.375 0.375		0 1 0 0	0 0 0 0	0 2 0 0	NR NR NR NR	NR NR NR NR	0 3 0 0
State and tribal voluntar	ry cleanup sit	es						
CA VCP INDIAN VCP	0.375 0.375		0 0	0 0	0 0	NR NR	NR NR	0 0
State and tribal Brownfie	elds sites							
CA BROWNFIELDS	0.375		0	0	0	NR	NR	0
ADDITIONAL ENVIRONMEN	NTAL RECORD	s						
Local Brownfield lists								
US BROWNFIELDS	0.375		0	0	0	NR	NR	0
Local Lists of Landfill / S Waste Disposal Sites	Solid							
CA WMUDS/SWAT CA SWRCY CA HAULERS INDIAN ODI ODI DEBRIS REGION 9 IHS OPEN DUMPS	0.375 0.375 0.375 0.375 0.375 0.375 0.375 0.375		0 0 0 0 0 0	0 0 0 0 0 0	0 0 0 0 0 0	NR NR NR NR NR NR	NR NR NR NR NR NR	0 0 2 0 0 0 0
Local Lists of Hazardou Contaminated Sites	s waste /							
CA AOCONCERN US HIST CDL CA HIST Cal-Sites CA SCH CA CDL CA Toxic Pits US CDL	0.375 0.375 0.375 0.375 0.375 0.375 0.375 0.375		0 0 0 0 0 0	0 0 0 0 0 0	0 0 0 0 0 0	NR NR NR NR NR NR	NR NR NR NR NR NR	0 0 0 0 0 0
Local Lists of Registered Storage Tanks								
CA SWEEPS UST CA HIST UST CA FID UST	0.375 0.375 0.375		1 0 1	0 1 0	4 7 3	NR NR NR	NR NR NR	5 8 4
Local Land Records								
CA LIENS LIENS 2 CA DEED	0.375 0.375 0.375		0 0 0	0 0 0	0 0 0	NR NR NR	NR NR NR	0 0 0

Database	Search Distance (Miles)	Target Property	< 1/8	1/8 - 1/4	1/4 - 1/2	1/2 - 1	> 1	Total Plotted
Records of Emergency	Release Repo	rts						
HMIRS CA CHMIRS WA SPILLS CA LDS CA MCS CA SPILLS 90	0.375 0.375 0.375 0.375 0.375 0.375 0.375		0 2 0 0 0 0	0 8 0 0 0 0	1 21 1 0 0 0	NR NR NR NR NR NR	NR NR NR NR NR	1 31 1 0 0 0
Other Ascertainable Rec	cords							
RCRA NonGen / NLR FUDS DOD SCRD DRYCLEANERS US FIN ASSUR EPA WATCH LIST 2020 COR ACTION TSCA TRIS SSTS ROD RMP RAATS PRP PADS ICIS FTTS MLTS COAL ASH DOE COAL ASH DOE COAL ASH EPA PCB TRANSFORMER RADINFO HIST FTTS DOT OPS CONSENT INDIAN RESERV FUSRAP UMTRA LEAD SMELTERS US AIRS US MINES ABANDONED MINES FINDS	0.375 $0.3750.375$ 0.375 0.37		$\begin{array}{c} 1 \\ 0 \\ 0 \\ 0 \\ 0 \\ 0 \\ 0 \\ 0 \\ 0 \\ 0 \\$		$ \begin{array}{c} 0\\ 0\\ 0\\ 0\\ 0\\ 0\\ 0\\ 0\\ 0\\ 0\\ 0\\ 0\\ 0\\ $	NR R R R R R R R R R R R R R R R R R R	NR R R R R R R R R R R R R R R R R R R	$ \begin{array}{c} 1\\ 0\\ 0\\ 0\\ 0\\ 0\\ 0\\ 0\\ 0\\ 0\\ 0\\ 0\\ 0\\ 0\\$
UXO DOCKET HWC ECHO FUELS PROGRAM CA BOND EXP. PLAN CA Cortese CA CUPA Listings CA DRYCLEANERS	0.375 0.375 0.375 0.375 0.375 0.375 0.375 0.375 0.375		0 0 3 0 0 0 0 1	0 0 0 0 0 0 0 0	0 0 2 0 0 0 0 0 0	NR NR NR NR NR NR NR	NR NR NR NR NR NR NR	0 0 5 0 0 0 0 1

Database	Search Distance (Miles)	Target Property	< 1/8	1/8 - 1/4	1/4 - 1/2	1/2 - 1	> 1	Total Plotted
CA EMI CA ENF CA Financial Assurance CA HAZNET CA ICE CA HIST CORTESE CA LOS ANGELES CO. HI CA HWP CA HWT CA MINES CA MWMP CA NPDES CA PEST LIC CA PROC CA Notify 65 LA Co. Site Mitigation CA UIC	0.375 0.375	6 1	3 0 31 0 0 0 0 0 0 0 0 0 0 0 0 0 0 0 0 0	2 0 16 0 1 0 0 0 0 0 1 0 0 0 1 0 0	0 0 31 0 3 0 0 0 0 0 0 0 1 1 0 0 0 0 0	NR NR NR NR NR NR NR NR NR NR NR NR NR N	NR NR NR NR NR NR NR NR NR NR NR NR NR N	5 0 84 0 4 0 0 0 0 3 1 0 1 1 0
CA WASTEWATER PITS CA WDS CA WIP	0.375 0.375 0.375		0 0 0	0 0 0	0 0 0	NR NR NR	NR NR NR	0 0 0
EDR HIGH RISK HISTORICAL RECORDS EDR Exclusive Records								
EDR MGP EDR Hist Auto EDR Hist Cleaner	0.375 0.375 0.375		0 5 8	0 2 6	0 17 8	NR NR NR	NR NR NR	0 24 22
EDR RECOVERED GOVERNMENT ARCHIVES								
Exclusive Recovered Go CA RGA LF	vt. Archives 0.375		0	0	0	NR	NR	0
CA RGA LUST	0.375		0	1	11	NR	NR	12
- Totals		7	67	43	137	0	0	254

NOTES:

TP = Target Property

NR = Not Requested at this Search Distance

Sites may be listed in more than one database

Database(s)

EDR ID Number EPA ID Number

A1 Target Property	CITY OF SANTA MONIC 2425 16TH ST SANTA MONICA, CA 90	-	CA HAZNET	S113021036 N/A
	Site 1 of 7 in cluster A			
Actual: 143 ft.	Site 1 of 7 in cluster A HAZNET: envid: Year: GEPAID: Contact: Telephone: Mailing Name: Mailing Address: Mailing City,St,Zip: Gen County: TSD EPA ID: TSD County: Waste Category: Disposal Method: Tons: Cat Decode: Method Decode: Facility County: envid: Year: GEPAID: Contact: Telephone: Mailing Name: Mailing Name: Mailing Address: Mailing Address: Mailing City,St,Zip: Gen County: TSD EPA ID: TSD County: Waste Category: Disposal Method: Tons: Cat Decode: Method Decode:	S113021036 1996 CAH777000800 CITY OF SANTA MONICA 3104508338 Not reported ENVIRONMENTAL PROGRAMS SANTA MONICA, CA 904010000 Not reported OHD083377010 Not reported Household waste Not reported 1000 Not reported Los Angeles S113021036 1996 CAH777000800 CITY OF SANTA MONICA 3104508338 Not reported ENVIRONMENTAL PROGRAMS SANTA MONICA, CA 904010000 Not reported ENVIRONMENTAL PROGRAMS SANTA MONICA, CA 904010000 Not reported HOU83377010 Not reported Household waste Invalid Code 6.5246 Not reported Not reported Not reported		
	Facility County:	Los Angeles		

A2SANTA MONICA-MALIBU USD/JOHN ADAMS SCHOLTarget2425 SIXTEENTH STPropertySANTA MONICA, CA 90405

Site 2 of 7 in cluster A

Actual:	HAZNET:	
143 ft.	envid:	S112848701
	Year:	1997
	GEPAID:	CAC000869824
	Contact:	SANTA MONICA-MALIBU USD
	Telephone:	000000000
	Mailing Name:	Not reported
	Mailing Address:	SANTA MONICA-MALIBU USD
	Mailing City,St,Zip:	SANTA MONICA, CA 904040000
	Gen County:	Not reported
	TSD EPA ID:	CAD009007626

CA HAZNET S112848701 N/A

Database(s)

EDR ID Number EPA ID Number

SANTA MONICA-MALIB	U USD/JOHN ADAMS SCHOL (Continued)
TSD County:	Not reported
Waste Category:	Asbestos containing waste
Disposal Method:	Disposal, Land Fill
Tons:	33.7120
Cat Decode:	Not reported
Method Decode:	Not reported
Facility County:	Los Angeles
envid:	S112848701
Year:	1994
GEPAID:	CAC000869824
Contact:	SANTA MONICA-MALIBU USD
Telephone:	000000000
Mailing Name:	Not reported
Mailing Address:	SANTA MONICA-MALIBU USD
Mailing City,St,Zip:	SANTA MONICA, CA 904040000
Gen County:	Not reported
TSD EPA ID:	CAD067786749
TSD County:	Not reported
Waste Category:	Asbestos containing waste
Disposal Method:	Not reported
Tons:	77.5376
Cat Decode:	Not reported
Method Decode:	Not reported
Facility County:	Los Angeles
envid:	S112848701
Year:	1994
GEPAID:	CAC000869824
Contact:	SANTA MONICA-MALIBU USD
Telephone:	000000000
Mailing Name:	Not reported
Mailing Address:	SANTA MONICA-MALIBU USD
Mailing City,St,Zip:	SANTA MONICA, CA 904040000
Gen County:	Not reported
TSD EPA ID:	CAD009007626
TSD County:	Not reported
Waste Category:	Asbestos containing waste
Disposal Method:	Not reported
Tons:	16.0132
Cat Decode:	Not reported
Method Decode:	Not reported
Facility County:	Los Angeles
envid:	S112848701
Year:	1994
GEPAID:	CAC000869824
Contact:	SANTA MONICA-MALIBU USD
Telephone:	000000000
Mailing Name:	Not reported
Mailing Address:	SANTA MONICA-MALIBU USD
Mailing City,St,Zip:	SANTA MONICA, CA 904040000
Gen County:	Not reported
TSD EPA ID:	CAD067786749
TSD County:	Not reported
Waste Category:	Not reported
Disposal Method:	Disposal, Land Fill

S112848701

Database(s)

EDR ID Number EPA ID Number

SANTA MONICA-MALIBU USD/JOHN ADAMS SCHOL (Continued)				
Tons:	.0000			
Cat Decode:	Not reported			
Method Decode:	Not reported			
Facility County:	Los Angeles			
envid:	S112848701			
Year:	1994			
GEPAID:	CAC000869824			
Contact:	SANTA MONICA-MALIBU USD			
Telephone:	00000000			
Mailing Name:	Not reported			
Mailing Address:	SANTA MONICA-MALIBU USD			
Mailing City,St,Zip:	SANTA MONICA, CA 904040000			
Gen County:	Not reported			
TSD EPA ID:	CAD009007626			
TSD County:	Not reported			
Waste Category:	Asbestos containing waste			
Disposal Method:	Disposal, Land Fill			
Tons:	99.4504			
Cat Decode:	Not reported			
Method Decode:	Not reported			
Facility County:	Los Angeles			

S112848701

<u>Click this hyperlink</u> while viewing on your computer to access 3 additional CA_HAZNET: record(s) in the EDR Site Report.

A3 SANTA MONICA-MALIBU USD/JOHN ADAMS MIDDL Target 2425 16TH STREET Property SANTA MONICA, CA 90405

Site 3 of 7 in cluster A

HAZNET: Actual: S112912442 envid: 143 ft. Year: 2007 GEPAID: CAC002325513 Contact: BILLIE HARGER/ADMIN ASST TO Telephone: 3104508338 Mailing Name: Not reported Mailing Address: 1651 16TH STREET Mailing City, St, Zip: SANTA MONICA, CA 904040000 Gen County: Not reported TSD EPA ID: NVT330010000 TSD County: Not reported Waste Category: Other inorganic solid waste Landfill Or Surface Impoundment That Will Be Closed As Landfill(To **Disposal Method:** Include On-Site Treatment And/Or Stabilization) Tons: 0.2 Cat Decode: Not reported Method Decode: Not reported Facility County: Los Angeles

CA HAZNET S112912442 N/A

Database(s)

EDR ID Number EPA ID Number

A4	JOHN ADAMS MIDDLE SCHOOL		CA NPDES	S103957361
Target	2425 16TH STREET			N/A
Property	SANTA MONICA, CA 90405			
	Site 4 of 7 in cluster A			
Actual:	NPDES:			
143 ft.	Npdes Number:	Not reported		
	Facility Status:	Not reported		
	Agency Id:	Not reported		
	Region:	4		
	Regulatory Measure Id: Order No:	415864		
	Regulatory Measure Type:	Not reported Construction		
	Place Id:	Not reported		
	WDID:	4 19C361494		
	Program Type:	Not reported		
	Adoption Date Of Regulatory Measure:	Not reported		
	Effective Date Of Regulatory Measure:	Not reported		
	Expiration Date Of Regulatory Measure:	Not reported		
	Termination Date Of Regulatory Measure:	12/2/2013		
	Discharge Name:	Not reported		
	Discharge Address:	Not reported		
	Discharge City:	Not reported		
	Discharge State:	Not reported		
	Discharge Zip: RECEIVED DATE:	Not reported 7/12/2011		
	PROCESSED DATE:	7/22/2011		
	STATUS CODE NAME:	Terminated		
	STATUS DATE:	4/10/2014		
	PLACE SIZE:	2.3		
	PLACE SIZE UNIT:	Acres		
	FACILITY CONTACT NAME:	Stuart Sam		
	FACILITY CONTACT TITLE:	Not reported		
	FACILITY CONTACT PHONE:	310-450-8338		
	FACILITY CONTACT PHONE EXT:	Not reported		
	FACILITY CONTACT EMAIL:	ssam@smmusd.org		
	OPERATOR NAME:	Santa Monica Malibu Unified School Distric	t	
	OPERATOR ADDRESS:	2828 4th Street		
	OPERATOR CITY: OPERATOR STATE:	Santa Monica California		
	OPERATOR ZIP:	California 90405		
	OPERATOR CONTACT NAME:	Stuart Sam		
	OPERATOR CONTACT TITLE:	Not reported		
	OPERATOR CONTACT PHONE:	310-450-8338		
	OPERATOR CONTACT PHONE EXT:	Not reported		
	OPERATOR CONTACT EMAIL:	ssam@smmusd.org		
	OPERATOR TYPE:	Other		
	DEVELOPER NAME:	Santa Monica Malibu Unified School district		
	DEVELOPER ADDRESS:	1634 17th street		
	DEVELOPER CITY:	Santa Monica		
		California		
		90404 Stuart Sam		
		Stuart Sam		
	DEVELOPER CONTACT TITLE: CONSTYPE LINEAR UTILITY IND:	Not reported N		
	EMERGENCY PHONE NO:	N Not reported		
	EMERGENCY PHONE EXT:	Not reported		
	CONSTYPE ABOVE GROUND IND:	Not reported		

Database(s)

EDR ID Number EPA ID Number

JOHN ADAMS MIDDLE SCHOOL (Continued)

CONSTYPE BELOW GROUND IND: CONSTYPE CABLE LINE IND: CONSTYPE COMM LINE IND: CONSTYPE COMMERTIAL IND: CONSTYPE ELECTRICAL LINE IND: CONSTYPE GAS LINE IND: CONSTYPE INDUSTRIAL IND: CONSTYPE OTHER DESRIPTION: CONSTYPE OTHER IND: CONSTYPE RECONS IND: CONSTYPE RESIDENTIAL IND: CONSTYPE TRANSPORT IND: CONSTYPE UTILITY DESCRIPTION: CONSTYPE UTILITY IND: CONSTYPE WATER SEWER IND: DIR DISCHARGE USWATER IND: RECEIVING WATER NAME: CERTIFIER NAME: CERTIFIER TITLE: CERTIFICATION DATE: PRIMARY SIC: SECONDARY SIC: TERTIARY SIC: Npdes Number: Facility Status: Agency Id: Region: Regulatory Measure Id: Order No: Regulatory Measure Type: Place Id: WDID: Program Type: Adoption Date Of Regulatory Measure: Effective Date Of Regulatory Measure: Expiration Date Of Regulatory Measure: Termination Date Of Regulatory Measure: **Discharge Name: Discharge Address: Discharge City:** Discharge State: Discharge Zip: **RECEIVED DATE:** PROCESSED DATE: STATUS CODE NAME: STATUS DATE: PLACE SIZE: PLACE SIZE UNIT: FACILITY CONTACT NAME: FACILITY CONTACT TITLE: FACILITY CONTACT PHONE: FACILITY CONTACT PHONE EXT: FACILITY CONTACT EMAIL: OPERATOR NAME: **OPERATOR ADDRESS:** OPERATOR CITY:

Not reported School Modernization Υ Υ Not reported Not reported Not reported Not reported Not reported N Not reported stuart sam Not reported 12-JUL-11 Not reported Not reported Not reported CAS000002 Terminated 0 4 415864 2009-0009-DWQ Enrollee Not reported 4 19C361494 Construction Not reported 07/22/2011 Not reported 12/02/2013 Santa Monica Malibu Unified School District 2828 4th Street Santa Monica California 90405 Not reported Not reported

S103957361

Not reported

Not reported

Not reported

Not reported

Not reported

Not reported

Not reported Not reported

Not reported

Not reported

Not reported

Not reported

Not reported

Not reported

Not reported

Not reported

Not reported

Not reported

Not reported

Not reported

Not reported Not reported

Not reported

Not reported

Not reported

Not reported

Not reported

Not reported

Not reported

Not reported

Not reported

Not reported

Not reported

Not reported

Not reported

Not reported

Not reported

Not reported

Not reported

Not reported

Not reported

Not reported

Database(s)

EDR ID Number **EPA ID Number**

OPERATOR STATE: OPERATOR ZIP: OPERATOR CONTACT NAME: **OPERATOR CONTACT TITLE:** OPERATOR CONTACT PHONE: OPERATOR CONTACT PHONE EXT: OPERATOR CONTACT EMAIL: OPERATOR TYPE: **DEVELOPER NAME:** DEVELOPER ADDRESS: DEVELOPER CITY: DEVELOPER STATE: DEVELOPER ZIP: DEVELOPER CONTACT NAME: DEVELOPER CONTACT TITLE: CONSTYPE LINEAR UTILITY IND: EMERGENCY PHONE NO: EMERGENCY PHONE EXT: CONSTYPE ABOVE GROUND IND: CONSTYPE BELOW GROUND IND: CONSTYPE CABLE LINE IND: CONSTYPE COMM LINE IND: CONSTYPE COMMERTIAL IND: CONSTYPE ELECTRICAL LINE IND: CONSTYPE GAS LINE IND: CONSTYPE INDUSTRIAL IND: CONSTYPE OTHER DESRIPTION: CONSTYPE OTHER IND: CONSTYPE RECONS IND: CONSTYPE RESIDENTIAL IND: CONSTYPE TRANSPORT IND: CONSTYPE UTILITY DESCRIPTION: CONSTYPE UTILITY IND: CONSTYPE WATER SEWER IND: DIR DISCHARGE USWATER IND: RECEIVING WATER NAME: CERTIFIER NAME: CERTIFIER TITLE: CERTIFICATION DATE: PRIMARY SIC: SECONDARY SIC: **TERTIARY SIC:**

Α5 JOHN ADAMS ELEMENTARY Target 2425 - 16TH ST

Property SANTA MONICA, CA 90405

Site 5 of 7 in cluster A

Contact:

Actual: 143 ft.

HAZNET: envid: Year:

S112855913 1995 GEPAID: CAC000954272 SANTA MONICA/MALIBU UNIFIED Telephone: 000000000 Mailing Name: Not reported 2425 16TH ST RM 30 Mailing Address: Mailing City, St, Zip: SANTA MONICA, CA 904052621

CA HAZNET S112855913 N/A

Database(s)

EDR ID Number EPA ID Number

JOHN ADAMS ELEMENTARY (Continued)

Gen County:	Not reported
TSD EPA ID:	CAD067786749
TSD County:	Not reported
Waste Category:	Asbestos containing waste
Disposal Method:	Disposal, Land Fill
Tons:	96.0792
Cat Decode:	Not reported
Method Decode:	Not reported
Facility County:	Los Angeles
envid: Year: GEPAID: Contact: Telephone: Mailing Name: Mailing Address: Mailing City,St,Zip: Gen County: TSD EPA ID: TSD County: Waste Category: Disposal Method: Tons: Cat Decode: Method Decode: Facility County:	S112855913 1994 CAC000954272 SANTA MONICA/MALIBU UNIFIED 000000000 Not reported 2425 16TH ST RM 30 SANTA MONICA, CA 904052621 Not reported CAD067786749 Not reported Asbestos containing waste Disposal, Land Fill 21.0700 Not reported Not reported Not reported Los Angeles

JOHN ADAMS MIDDLE SCHOOL A6 2425 16TH ST Target Property SANTA MONICA, CA 90405

Site 6 of 7 in cluster A

Actual:	HAZNET:	
143 ft.	envid:	S113121609
	Year:	2014
	GEPAID:	CAL000258029
	Contact:	TERRY KAMIBAYASHI
	Telephone:	3104508338
	Mailing Name:	Not reported
	Mailing Address:	1651 16TH ST
	Mailing City,St,Zip:	SANTA MONICA, CA 904043801
	Gen County:	Los Angeles
	TSD EPA ID:	CAD009007626
	TSD County:	Los Angeles
	Waste Category:	Asbestos containing waste
	Disposal Method:	Landfill Or Surface Impoundment That Will Be Closed As Landfill(To
		Include On-Site Treatment And/Or Stabilization)
	Tons:	5.03
	Cat Decode:	Not reported
	Method Decode:	Not reported
	Facility County:	Los Angeles
	envid:	S113121609
	Year:	2013
	GEPAID:	CAL000258029
	Contact:	Terry Kamibayashi

S112855913

CA HAZNET S113121609 N/A

Database(s)

EDR ID Number EPA ID Number

JOHN ADAMS MIDDLE SCHOOL (Continued)

Telephone: Mailing Name: Mailing Address: Mailing City,St,Zip: Gen County: TSD EPA ID: TSD County: Waste Category: Disposal Method: Tons: Cat Decode: Method Decode: Facility County:	3104508338 Not reported 1651 16TH ST SANTA MONICA, CA 904043801 Los Angeles AZC950823111 99 Not reported Landfill Or Surface Impoundment That Will Be Closed As Landfill(To Include On-Site Treatment And/Or Stabilization) 0.4 Not reported Not reported Not reported Not reported
envid:	S113121609
Year:	2012
GEPAID:	CAL000258029
Contact:	Not reported
Telephone:	000000000
Mailing Name:	Not reported
Mailing Address:	1651 16TH ST
Mailing City,St,Zip:	SANTA MONICA, CA 904043801
Gen County:	Los Angeles
TSD EPA ID:	AZC950823111
TSD County:	99 Not reported
Waste Category: Disposal Method:	Not reported Landfill Or Surface Impoundment That Will Be Closed As Landfill(To
Disposal method.	Include On-Site Treatment And/Or Stabilization)
Tons:	4.4
Cat Decode:	Not reported
Method Decode:	Not reported
Facility County:	Los Angeles
envid:	S113121609
Year:	2012
GEPAID:	CAL000258029
Contact:	Not reported
Telephone: Mailing Name:	000000000 Not reported
Mailing Address:	1651 16TH ST
Mailing City, St, Zip:	SANTA MONICA, CA 904043801
Gen County:	Los Angeles
TSD EPA ID:	AZC950823111
TSD County:	99
Waste Category:	Not reported
Disposal Method:	Landfill Or Surface Impoundment That Will Be Closed As Landfill(To
	Include On-Site Treatment And/Or Stabilization)
Tons:	4.214
Cat Decode:	Not reported
Method Decode:	Not reported
Facility County:	Los Angeles
envid:	S113121609
Year:	2011
GEPAID:	CAL000258029
Contact:	T KAMIBAYASHI MGR MAINT&CONST.

	JOHN ADAMS MIDDLE	SCHOOL (Continued)		S113121609
	Telephone: Mailing Name: Mailing Address: Mailing City,St,Zip: Gen County: TSD EPA ID: TSD County: Waste Category: Disposal Method: Tons: Cat Decode: Method Decode: Facility County:	3104508338 Not reported 1651 16TH ST SANTA MONICA, CA 904040000 Not reported AZC950823111 Not reported Asbestos containing waste Landfill Or Surface Impoundment That Will Be Closed As Landfill(To Include On-Site Treatment And/Or Stabilization) 108 Not reported Not reported Los Angeles		
		lick this hyperlink while viewing on your computer to access additional CA_HAZNET: record(s) in the EDR Site Report.		
A7 Target Property	JOHN ADAMS MIDDLE 2425 16TH STREET SANTA MONICA, CA 90		A HAZNET	S112840274 N/A
	Site 7 of 7 in cluster A			
Actual:	HAZNET:			
143 ft.	Year: GEPAID: Contact: Telephone: Mailing Name: Mailing Address: Mailing City,St,Zip: Gen County: TSD EPA ID: TSD County: Waste Category: Disposal Method: Tons: Cat Decode: Method Decode: Facility County: envid: Year: GEPAID: Contact: Telephone: Mailing Name: Mailing Name: Mailing Address: Mailing City,St,Zip: Gen County: TSD EPA ID: TSD EPA ID: TSD County: Waste Category: Disposal Method:	1995 CAC000722600 CONTACT/GREG SNOWDEN 8053789112 Not reported 2425 16TH STREET SANTA MONICA, CA 904050000 Not reported AZD983478322 Not reported Polychlorinated biphenyls and material containing PCBs Not reported .2755 Not reported Los Angeles S112840274 1994 CAC000722600 CONTACT/GREG SNOWDEN 8053789112 Not reported 2425 16TH STREET SANTA MONICA, CA 904050000 Not reported AZD983478322 Not reported AZD983478322 Not reported Polychlorinated biphenyls and material containing PCBs Not reported		
	Disposal Method: Tons:	Not reported .3306		
	Cat Decode:	Not reported		

Cat Decode:

Not reported

TC4945038.2s Page 16

09

MAP FINDINGS

Map ID Direction Distance Elevation Site

EDR ID Number Database(s) EPA ID Number

Map ID Direction		MAP FINDINGS		
Distance Elevation	Site		Database(s)	EDR ID Number EPA ID Number
	JOHN ADAMS MIDDLE SCHOOL (Con Method Decode: Not reported Facility County: Los Angeles	ntinued)		S112840274
B8 SSE < 1/8 0.008 mi.	PLATT SIMON 2586 W 16TH ST LOS ANGELES, CA		EDR Hist Cleaner	1009185613 N/A
0.008 ml. 42 ft.	Site 1 of 18 in cluster B			
Relative:	EDR Hist Cleaner			
Lower Actual: 139 ft.	Year: Name: 1924 PLATT SIMON	Type: CLOTHES CLEANERS P	RESSERS AND DYER	S
B9 South < 1/8 0.008 mi. 42 ft.	BELL G C 2575 W 16TH ST LOS ANGELES, CA Site 2 of 18 in cluster B		EDR Hist Auto	1009079290 N/A
Relative:	EDR Hist Auto			
Lower Actual: 139 ft.	Year: Name: 1924 BELL G C	Type: AUTOMOBILE SERVICE	STATIONS	
C10 SE < 1/8 0.011 mi.	VERIZON WIRELESS: SANTA MONICA 1650 OCEAN PARK BOULEVARD SANTA MONICA, CA 90405	A COLLEGE	FINDS	1023302670 N/A
57 ft.	Site 1 of 10 in cluster C			
Relative: Lower	FINDS:			
Actual: 140 ft.	5	0065948988		
	Environmental Interest/Information STATE MASTEI			
		ink while viewing on your computer to access DS: record(s) in the EDR Site Report.		
B11 SSE < 1/8 0.016 mi.	YOUR LAUNDRY 1616 OCEAN PARK BLVD SANTA MONICA, CA		EDR Hist Cleaner	1009144877 N/A
86 ft.	Site 3 of 18 in cluster B			
Relative: Lower	EDR Hist Cleaner			
Actual: 138 ft.	Year: Name: 1954 YOUR LAUNDRY 1954 YOUR LAUNDRY	Type: LAUNDRIES LAUNDRIES		

Map ID		MAP FINDINGS	
Direction Distance Elevation	ل Site	Database(s)	EDR ID Number EPA ID Number
	YOUR LAUNDRY (Continued)		1009144877
	1987 STAR LAUNDROMA	AT Laundry And Garment Services, NEC	
C12 SE < 1/8	MEE KONG LAUNDRY 1632 OCEAN PARK BLVD SANTA MONICA, CA	EDR Hist Cleaner	1009144054 N/A
0.019 mi. 102 ft.	Site 2 of 10 in cluster C		
Relative:	EDR Hist Cleaner		
Lower Actual: 139 ft.	Year: Name: 1954 MEE KONG LAUND 1954 MEE KONG LAUND		
B13 SSE < 1/8 0.020 mi.	MODEL CLEANERS 1618 OCEAN PARK BLVD SANTA MONICA, CA 90405	RCRA-SQG FINDS ECHO CA EMI	1000203446 CAD981634322
103 ft.	Site 4 of 18 in cluster B		
Relative: Lower	RCRA-SQG: Date form received by agenc Facility name:	cy: 09/01/1996 MODEL CLEANERS	
Actual: 138 ft.	Facility address:	1618 OCEAN PARK BLVD SANTA MONICA, CA 90405	
	EPA ID:	CAD981634322	
	Mailing address:	OCEAN PARK BLVD SANTA MONICA, CA 90405	
	Contact:	Not reported	
	Contact address:	Not reported Not reported	
	Contact country: Contact telephone:	US Not reported	
	Contact email:	Not reported	
	EPA Region:	09	
	Classification: Description:	Small Small Quantity Generator Handler: generates more than 100 and less than 1000 kg of hazardous waste during any calendar month and accumulates less than 6000 kg of hazardous waste at any time; or generates 100 kg or less of hazardous waste during any calendar month, and accumulates more than 1000 kg o	f
		hazardous waste at any time	
	Owner/Operator Summary:		
	Owner/operator name:		
	Owner/operator address:	NOT REQUIRED NOT REQUIRED, ME 99999	
	Owner/operator country:	Not reported	
	Owner/operator telephone: Legal status:	(415) 555-1212 Private	
	Owner/Operator Type:	Owner	
	Owner/Op start date:	Not reported	
	Owner/Op end date:	Not reported	
	Owner/operator name:		
	Owner/operator address:	NOT REQUIRED NOT REQUIRED, ME 99999	

Database(s)

EDR ID Number EPA ID Number

1000203446

Owner/operator country: Owner/operator telephone:	(415)	eported 555-1212
Legal status: Owner/Operator Type:	Priva Oper	
Owner/Op start date:		eported
Owner/Op end date:		eported
Handler Activities Summary:		
U.S. importer of hazardous		No
Mixed waste (haz. and radi	,	
Recycler of hazardous was		No
Transporter of hazardous w		No
Treater, storer or disposer of Underground injection activ		No No
On-site burner exemption:	ity.	No
Furnace exemption:		No
Used oil fuel burner:		No
Used oil processor:		No
User oil refiner:		No
Used oil fuel marketer to bu	irner:	No
Used oil Specification mark	eter:	No
Used oil transfer facility:		No
Used oil transporter:		No
Violation Status:	No vi	iolations found
FINDS:		
Registry ID:	1100	02732099
Environmental Interest/Info RCRAInf		System tional information system that supports the Resource
Conserva	ation and	Recovery Act (RCRA) program through the tracking ies related to facilities that generate, transport,
and treat	, store, o	r dispose of hazardous waste. RCRAInfo allows RCI
program	staff to tr	rack the notification, permit, compliance, and activities required under RCRA.

<u>Click this hyperlink</u> while viewing on your computer to access 1 additional FINDS: record(s) in the EDR Site Report.

ECHO: Envid: Registry ID: DFR URL:

1000203446 110002732099 http://echo.epa.gov/detailed-facility-report?fid=110002732099

EMI:

Year:	1987
County Code:	19
Air Basin:	SC
Facility ID:	54873
Air District Name:	SC
SIC Code:	7216
Air District Name:	SOUTH COAST AQMD
Community Health Air Pollution Info System:	Not reported

Map ID Direction		M	IAP FINDINGS		
Distance Elevation	Site			Database(s)	EDR ID Number EPA ID Number
	Conso Total C Reacti Carbor NOX - SOX - Particu	EANERS (Continued) lidated Emission Reporting Rule: Drganic Hydrocarbon Gases Tons/Yr: ve Organic Gases Tons/Yr: n Monoxide Emissions Tons/Yr: Oxides of Nitrogen Tons/Yr: Oxides of Sulphur Tons/Yr: ulate Matter Tons/Yr: Matter 10 Micrometers and Smllr Tons/Y	Not reported 2 0 0 0 0 0 0 (r:0		1000203446
B14 SSE < 1/8 0.020 mi. 103 ft.	SANTA MO	AN PARK BLVD		EDR Hist Cleaner	1009144104 N/A
Relative: Lower	EDR Hist	Cleaner			
Actual: 138 ft.	Year: 1948 1954 1954 1954 1971 1972 1973 1974 1975 1976 1977 1978 1979 1980 1982 1983 1985 1986 1987 1988 1987 1988 1989 1990 1991 1992 1993 2004 2005 2006 2007 2008	Name: CLARK K J CLARK K J MODEL CLEANERS MODEL CLEANERS	Type: CLOTHES PRESSERS AND CLOTHES PRESSERS AND CLEANERS AND DYERS CLEANERS AND DYERS Drycleaning Plants, Except I Drycleaning Plants, Except I	D CLEANERS Rugs Rugs Rugs Rugs Rugs Rugs Rugs Rugs	

Database(s)

EDR ID Number EPA ID Number

15 NNE < 1/8 0.020 mi. 103 ft.	DOMINIQUE DROZDZ 1702 CEDAR ST SANTA MONICA, CA 90		CA HAZNET	S118932303 N/A
Relative:	HAZNET:			
Higher	envid:	S118932303		
•	Year:	2015		
Actual:	GEPAID:	CAC002834837		
147 ft.	Contact:	DOMINIQUE DROZDZ		
	Telephone:	9175335028		
	Mailing Name:	Not reported		
	Mailing Address:	1702 CEDAR ST		
	Mailing City,St,Zip:	SANTA MONICA, CA 904052724		
	Gen County:	Los Angeles		
	TSD EPA ID:	AZC950823111		
	TSD County:	99		
	Waste Category:	Asbestos containing waste		
	Disposal Method:	Landfill Or Surface Impoundment That Will Be Closed As Landfill(To)	
		Include On-Site Treatment And/Or Stabilization)		
	Tons:	0.69		
	Cat Decode:	Asbestos containing waste		
	Method Decode:	Landfill Or Surface Impoundment That Will Be Closed As Landfill(To	1	
		Include On-Site Treatment And/Or Stabilization)		
	Facility County:	Los Angeles		

CA HAZNET S117306839 B16 SCHIFFER, ED 2502 16TH ST. South N/A SANTA MONICA, CA 90405 < 1/8 0.020 mi. 103 ft. Site 6 of 18 in cluster B HAZNET: **Relative:** S117306839 Lower envid: Year: 2013 Actual: GEPAID: CAC002752176 140 ft. Contact: SCHIFFER, ED Telephone: 3104527842 Mailing Name: Not reported Mailing Address: 2502 16TH ST. Mailing City, St, Zip: SANTA MONICA, CA 90405 Gen County: Los Angeles TSD EPA ID: AZC950823111 TSD County: 99 Waste Category: Not reported Disposal Method: Landfill Or Surface Impoundment That Will Be Closed As Landfill(To Include On-Site Treatment And/Or Stabilization) Tons: 0.4 Cat Decode: Not reported Method Decode: Not reported

Facility County:

Not reported

Map ID Direction		MAP FIND	NINGS		
Distance Elevation	Site			Database(s)	EDR ID Number EPA ID Number
C17 ESE < 1/8 0.023 mi.	MC NINCH DALLAS W 1703 OCEAN PARK BL SANTA MONICA, CA	VD		EDR Hist Auto	1009018711 N/A
121 ft.	Site 3 of 10 in cluster C				
Relative: Lower	EDR Hist Auto		T		
Actual: 141 ft.	Year: Name: 1948 MC NINCH 1948 MC NINCH 1954 MC NINCH 1954 MC NINCH	D W DALLAS W	Type: GASOLINE AND OIL SER GASOLINE AND OIL SER GASOLINE STATIONS GASOLINE STATIONS		
B18 South < 1/8 0.028 mi. 146 ft.	SPICER R A SERVICE S 1523 OCEAN PARK BL SANTA MONICA, CA Site 7 of 18 in cluster B	-		EDR Hist Auto	1009019071 N/A
	EDR Hist Auto				
Relative: Lower	EDR HISI AUIO				
Actual: 138 ft.		A SERVICE STATION A SERVICE STATION AMES	Type: GASOLINE AND OIL SER GASOLINE AND OIL SER GASOLINE STATIONS GASOLINE STATIONS Gasoline Service Stations	RVICE STATIONS	
D19 East < 1/8 0.038 mi.	PAC RIM LLC 1711 OCEAN PARK BLV SANTA MONICA, CA 90			CA HAZNET	S112966403 N/A
202 ft.	Site 1 of 6 in cluster D				
Relative: Lower Actual: 141 ft.	HAZNET: envid: Year: GEPAID: Contact: Telephone: Mailing Name: Mailing Address: Mailing City,St,Zip: Gen County: TSD EPA ID: TSD County: Waste Category: Disposal Method: Tons: Cat Decode: Method Decode: Facility County:	S112966403 2007 CAC002624459 BRUCE MCHUGE 3108805141 Not reported 11664 NATIONAL BLVD STE 11 LOS ANGELES, CA 900643802 Not reported AZC950823111 Not reported Asbestos containing waste Landfill Or Surface Impoundment Include On-Site Treatment And/O 1.2 Not reported Not reported Not reported Los Angeles	t That Will Be Closed As Lar	ndfill(To	

Database(s)

EDR ID Number EPA ID Number

B20 South < 1/8 0.039 mi. 205 ft.	GTE CALIFORNIA 1515 OCEAN PARK SANTA MONICA, CA 90405 Site 8 of 18 in cluster B		CA EMI	S104567474 N/A
< 1/8 0.039 mi.	SANTA MONICA, CA 90405	1990 19 SC 52206 SC 4813		
	Air District Name: Community Health Air Pollution Info System: Consolidated Emission Reporting Rule: Total Organic Hydrocarbon Gases Tons/Yr: Reactive Organic Gases Tons/Yr: Carbon Monoxide Emissions Tons/Yr: NOX - Oxides of Nitrogen Tons/Yr: SOX - Oxides of Sulphur Tons/Yr: Particulate Matter Tons/Yr: Part. Matter 10 Micrometers and Smllr Tons/Y	SOUTH COAST AQMD Not reported Not reported 0 0 1 0 0 0 'r:0		

B21FRONTIER CALIFORNIA INC.: SUNSET COSouth1515 OCEAN PARK BLVD

< 1/8 SANTA MONICA, CA 90405 0.039 mi.

205 ft. Site 9 of 18 in cluster B

Relative:	UST:	
Lower	Facility ID:	90-1143.01
	Permitting Agency:	Santa Monica Fire Department
Actual:	Latitude:	34.01121
138 ft.	Longitude:	-118.4691

CA UST U004262848 N/A

B22 South < 1/8 0.039 mi. 205 ft. Relative: Lower	VERIZON CALIFORNIA, II 1515 OCEAN PARK BLVE SANTA MONICA, CA 904 Site 10 of 18 in cluster B FINDS:)	FINDS	1016424039 N/A
Actual: 138 ft.	Clin	110055726629 st/Information System ATE MASTER ck this hyperlink while viewing on your computer to access dditional FINDS: record(s) in the EDR Site Report.		
B23 South < 1/8 0.039 mi. 205 ft.	VERIZON CALIFORNIA IN 1515 OCEAN PK SANTA MONICA, CA 904 Site 11 of 18 in cluster B		CA HAZNET	S112892572 N/A
Relative: Lower Actual: 138 ft.	Year: GEPAID: Contact: Telephone: Mailing Name: Mailing Address: Mailing City,St,Zip: Gen County: TSD EPA ID: TSD County: Waste Category: Disposal Method: Tons: Cat Decode: Method Decode:	S112892572 2001 CAC001448824 KIM BRAY 9096131554 Not reported PO BOX 725 CHINO, CA 917080000 Not reported CAT080013352 Not reported Tank bottom waste Recycler 1.87 Not reported Not reported Not reported Not reported Los Angeles		
B24 South < 1/8 0.039 mi. 205 ft.	VERIZON CALIFORNIA IN 1515 OCEAN PARK BLVE SANTA MONICA, CA 904 Site 12 of 18 in cluster B)	CA SWEEPS UST CA FID UST CA HAZNET	S101585082 N/A
Relative: Lower Actual: 138 ft.	SWEEPS UST: Status: Comp Number: Number: Board Of Equalization Referral Date: Action Date: Created Date: Owner Tank Id: SW/RCB Tank Id:	Active 60 1 1: 44-007526 07-02-92 07-02-92 01-12-90 1 19-033-000060-000001		

SWRCB Tank Id:

19-033-000060-000001

Database(s)

EDR ID Number EPA ID Number

S101585082

Tank Status:	A
Capacity:	4000
Active Date:	07-02-92
Tank Use:	M.V. FUEL
STG:	P
Content:	DIESEL
Number Of Tanks:	1
CA FID UST:	
Facility ID:	19019385
Regulated By:	UTNKA
Regulated ID:	CAD980890
Cortese Code:	Not reported
SIC Code:	Not reported
Facility Phone:	2134500009
Mail To:	Not reported
Mailing Address:	P.O. BOX
Mailing Address 2:	Not reported
Mailing City,St,Zip:	SANTA MONICA 90401
Contact:	Not reported
Contact Phone:	Not reported
DUNs Number:	Not reported
NPDES Number:	Not reported
EPA ID:	Not reported
Comments: Status:	Not reported Active
Oldido.	
HAZNET:	
envid:	S101585082
Year:	2015
GEPAID:	CAC002837808
Contact:	MASOOD CHOUDHURY
Telephone:	9096205962
Mailing Name:	Not reported
Mailing Address:	PO BOX 725
Mailing City, St, Zip:	CHINO, CA 917080725
Gen County:	Los Angeles
TSD EPA ID:	CAD028409019
TSD County:	Los Angeles
Waste Category: Disposal Method:	Other organic solids
Disposal Method.	Storage, Bulking, And/Or Transfer Off SiteNo Treatment/Reovery (H010-H129) Or (H131-H135)
Tons:	0.04
Cat Decode:	Other organic solids
Method Decode:	Storage, Bulking, And/Or Transfer Off SiteNo Treatment/Reovery
Method Decode.	(H010-H129) Or (H131-H135)
Facility County:	Los Angeles
envid:	S101585082
Year:	2015
GEPAID:	CAC002837808
Contact:	MASOOD CHOUDHURY
Telephone:	9096205962
reiephone.	
Mailing Name:	Not reported
	PO BOX 725
Mailing Name:	•

TC4945038.2s Page 25

Database(s)

EDR ID Number EPA ID Number

S101585082

VERIZON CALIFORNIA INC. (Continued)

Gen County: TSD EPA ID: TSD County: Waste Category: Disposal Method: Tons:	Los Angeles CAD028409019 Los Angeles Hydrocarbon solvents (benzene, hexane, Stoddard, Etc.) Storage, Bulking, And/Or Transfer Off SiteNo Treatment/Reovery (H010-H129) Or (H131-H135) 0.22935
Cat Decode:	Hydrocarbon solvents (benzene, hexane, Stoddard, Etc.)
Method Decode:	Storage, Bulking, And/Or Transfer Off SiteNo Treatment/Reovery (H010-H129) Or (H131-H135)
Facility County:	Los Angeles
envid:	S101585082
Year:	2015
GEPAID:	CAC002837808
Contact:	MASOOD CHOUDHURY
Telephone:	9096205962
Mailing Name:	Not reported
Mailing Address:	PO BOX 725
Mailing City,St,Zip:	CHINO, CA 917080725
Gen County:	Los Angeles
TSD EPA ID:	CAD028409019
TSD County:	Los Angeles
Waste Category:	Unspecified oil-containing waste
Disposal Method:	Storage, Bulking, And/Or Transfer Off SiteNo Treatment/Reovery (H010-H129) Or (H131-H135)
Tons:	0.22935
Cat Decode:	Unspecified oil-containing waste
Method Decode:	Storage, Bulking, And/Or Transfer Off SiteNo Treatment/Reovery (H010-H129) Or (H131-H135)
Facility County:	Los Angeles

itelative.		
Lower	envid:	S112901876
	Year:	2004
Actual:	GEPAID:	CAC002186361
138 ft.	Contact:	ZAC FINEGOLD
	Telephone:	9096131554
	Mailing Name:	Not reported
	Mailing Address:	PO BOX 725
	Mailing City,St,Zip:	CHINO, CA 917080000
	Gen County:	Not reported
	TSD EPA ID:	CAD028409019
	TSD County:	Not reported
	Waste Category:	Other organic solids
	Disposal Method:	Transfer Station
	Tons:	0
	Cat Decode:	Not reported
	Method Decode:	Not reported
	Facility County:	Santa Barbara
	· ·	

CA HAZNET S112901876 N/A

Database(s)

EDR ID Number EPA ID Number

B26 South < 1/8 0.039 mi.	VERIZON CALIFORNIA 1515 OCEAN PARK SANTA MONICA, CA 90		CA HAZNET	S112912564 N/A
205 ft.	Site 14 of 18 in cluster E	3		
Relative: Lower Actual: 138 ft.	HAZNET: envid: Year: GEPAID: Contact: Telephone: Mailing Name: Mailing Address: Mailing City,St,Zip: Gen County: TSD EPA ID: TSD County: Waste Category: Disposal Method: Tons: Cat Decode: Method Decode: Facility County:	S112912564 2000 CAC002326929 KIM BRAY 8003318891 Not reported PO BOX 725 CHINO, CA 917080000 Not reported CAD028409019 Not reported Invalid waste code Transfer Station 0.72 Not reported Not reported Not reported Los Angeles		
B27 South < 1/8 0.039 mi. 205 ft.	VERIZON CALIFORNIA I 1515 OCEAN PARK BLV SANTA MONICA, CA 90 Site 15 of 18 in cluster E	/D 1405	CA HAZNET	S118223237 N/A
Relative: Lower	HAZNET: envid:	S118223237		
Actual: 138 ft.	Year: GEPAID: Contact: Telephone: Mailing Name: Mailing Address: Mailing City,St,Zip: Gen County: TSD EPA ID: TSD County: Waste Category: Disposal Method: Tons: Cat Decode: Method Decode: Facility County:	2014 CAC002787247 ZACH FEINGOLD 9096205498 Not reported PO BOX 725 CHINO, CA 917080725 Los Angeles CAD028409019 Los Angeles Unspecified oil-containing waste Storage, Bulking, And/Or Transfer Off SiteNo Treatment/Reovery (H010-H129) Or (H131-H135) 0.01668 Not reported Not reported Los Angeles		

Database(s)

EDR ID Number EPA ID Number

B28 South < 1/8 0.039 mi.	GTE INC 1515 OCEAN PARK BLV SANTA MONICA, CA 90		CA HAZNET	S112890762 N/A
205 ft.	Site 16 of 18 in cluster E	•		
	Site 16 of 18 in cluster E HAZNET: envid: Year: GEPAID: Contact: Telephone: Mailing Name: Mailing Address: Mailing City,St,Zip: Gen County: TSD EPA ID: TSD County: Waste Category: Disposal Method: Tons: Cat Decode: Method Decode: Facility County: envid: Year: GEPAID: Contact: Telephone: Mailing Name: Mailing Address: Mailing City,St,Zip: Gen County: TSD EPA ID: TSD County: Waste Category: Disposal Method: Tons: Cat Decode: Method Decode: Facility County:	S112890762 1999 CAC001428720 GTE 8003318891 Not reported PO BOX 725 CHINO, CA 917080000 Not reported CAD009007626 Not reported Asbestos containing waste Disposal, Land Fill .8428 Not reported Not reported Los Angeles S112890762 1999 CAC001428720 GTE 8003318891 Not reported PO BOX 725 CHINO, CA 917080000 Not reported PO BOX 725 CHINO, CA 917080000 Not reported CAD009007626 Not reported Asbestos containing waste Not reported Asbestos containing waste Not reported Asbestos containing waste Not reported Not reported		

B29VERIZON CALIFORNIA INCSouth1515 OCEAN PARK BLVD< 1/8</td>SANTA MONICA, CA 904050.039 mi.

205 ft.

Site 17 of 18 in cluster B

Relative:	HAZNET:	
Lower	envid:	S112926891
	Year:	2002
Actual:	GEPAID:	CAC002560096
138 ft.	Contact:	KIM BRAY
	Telephone:	9096131554
	Mailing Name:	Not reported
	Mailing Address:	PO BOX 725
	Mailing City,St,Zip:	CHINO, CA 917080000
	Gen County:	Not reported
	TSD EPA ID:	AZ0000337360

CA HAZNET S112926891 N/A

Map ID	
Direction	
Distance	
Elevation	Site

Database(s)

EDR ID Number EPA ID Number

	VERIZON CALIFORNIA	NC (Cor	ntinued)		S112926891
	TSD County: Waste Category: Disposal Method: Tons: Cat Decode: Method Decode: Facility County:	Not repo Polychlo Recycle 0.83 Not repo Not repo Los Ang	orinated biphenyls and material containing PCBs er orted orted		
C30 ESE		-		RCRA NonGen / NLR	
ESE < 1/8	1706 OCEAN PARK BLV SANTA MONICA, CA 90			FINDS ECHO	
< 1/0 0.039 mi.		405		Lono	
206 ft.	Site 4 of 10 in cluster C				
Deletive	RCRA NonGen / NLR:				
Relative: Lower	Date form received I	by agency	v:07/12/2007		
Lower	Facility name:	-,	I AND I INVESTMENTS LLC		
Actual:	Facility address:		1706 OCEAN PARK BLVD		
140 ft.			SANTA MONICA, CA 90405		
	EPA ID:		CAD981622152		
	Mailing address:		1204 OZONE AVE		
	Contact:		SANTA MONICA, CA 90405		
	Contact address:		CORY ROTHROCK 1204 OZONE AVE		
	Contact address.		SANTA MONICA, CA 90405		
	Contact country:		US		
	Contact telephone:		310-392-0454		
	Contact email:		JERRYGREEN2@HOTMAIL.COM		
	EPA Region:		09		
	Land type:		Private		
	Classification:		Non-Generator	nata haranda ya waata	
	Description:		Handler: Non-Generators do not presently gene	rate nazardous waste	
	Owner/Operator Summ	nary:			
	Owner/operator nam	ne:	I AND I INVESTMENTS LLC		
	Owner/operator add	ress:	Not reported		
	-		Not reported		
	Owner/operator cou		Not reported		
	Owner/operator tele	phone:	Not reported		
	Legal status: Owner/Operator Typ		Private		
	Owner/Op start date		Operator 05/12/2007		
	Owner/Op end date:		Not reported		
	Owner/operator nam	<u>.</u>	I AND I INVESTMENTS LLC		
	Owner/operator add		1204 OZONE AVE SANTA MONICA, CA 90405		
	Owner/operator cou	ntry:	US		
	Owner/operator tele	•	Not reported		
	Legal status:		Private		
	Owner/Operator Typ		Owner		
	Owner/Op start date		01/01/1971		
	Owner/Op end date:		Not reported		

Handler Activities Summary:

U.S. importer of hazardous waste:	No
Mixed waste (haz. and radioactive):	No

No

Database(s)

EDR ID Number EPA ID Number

1	0	0	0	2	6	1	9	3	6	
---	---	---	---	---	---	---	---	---	---	--

I AND I INVESTMENTS LLC (Contin	ued)
Recycler of hazardous waste:	1

I ransporter of hazardous was	ite: No
Treater, storer or disposer of I	HW: No
Underground injection activity	: No
On-site burner exemption:	No
Furnace exemption:	No
Used oil fuel burner:	No
Used oil processor:	No
User oil refiner:	No
Used oil fuel marketer to burn	
Used oil Specification markete	
Used oil transfer facility:	No
Used oil transporter:	No
Historical Generators:	
Date form received by agency	:: 05/25/2007
Site name:	I AND I INVESTMENTS LLC
Classification:	Small Quantity Generator
Clacomoatori	
. Waste code:	F002
. Waste name:	THE FOLLOWING SPENT HALOGENATED SOLVENTS: TETRACHLOROETHYLENE,
	METHYLENE CHLORIDE, TRICHLOROETHYLENE, 1,1,1-TRICHLOROETHANE,
	CHLOROBENZENE, 1,1,2-TRICHLORO-1,2,2-TRIFLUOROETHANE,
	ORTHO-DICHLOROBENZENE, TRICHLOROFLUOROMETHANE, AND 1,1,2,
	TRICHLOROETHANE; ALL SPENT SOLVENT MIXTURES/BLENDS CONTAINING, BEFORE
	USE, A TOTAL OF TEN PERCENT OR MORE (BY VOLUME) OF ONE OR MORE OF THE
	ABOVE HALOGENATED SOLVENTS OR THOSE SOLVENTS LISTED IN F001, F004, AND
	F005; AND STILL BOTTOMS FROM THE RECOVERY OF THESE SPENT SOLVENTS AND
	SPENT SOLVENT MIXTURES.
Date form received by agency	:: 09/01/1996
Site name:	PARIS BELL CLEANERS
Classification:	Small Quantity Generator
Clacomoatori	
Date form received by agency	r: 12/27/1986
Site name:	PARIS BELL CLEANERS
Classification:	Small Quantity Generator
Violation Status:	No violations found
Evaluation Action Summary:	
Evaluation Action Summary.	05/05/1994
Evaluation:	COMPLIANCE EVALUATION INSPECTION ON-SITE
Area of violation:	Not reported
Date achieved compliance:	Not reported
Evaluation lead agency:	State Contractor/Grantee
FINDS:	
Registry ID:	110002727318
- <u>-</u>	

Environmental Interest/Information System

RCRAInfo is a national information system that supports the Resource Conservation and Recovery Act (RCRA) program through the tracking of events and activities related to facilities that generate, transport, and treat, store, or dispose of hazardous waste. RCRAInfo allows RCRA program staff to track the notification, permit, compliance, and C31

ESE

< 1/8

0.039 mi. 206 ft. Relative: MAP FINDINGS

Database(s)

EDR ID Number EPA ID Number

1000261936

I AND I INVESTMENTS LLC (Continued)

corrective action activities required under RCRA.

<u>Click this hyperlink</u> while viewing on your computer to access 1 additional FINDS: record(s) in the EDR Site Report.

ECHO: Envid: Registry ID: DFR URL:

PARIS BELL CLEANERS

1706 OCEAN PARK BLVD

1000261936 110002727318 http://echo.epa.gov/detailed-facility-report?fid=110002727318

> CA HAZNET S113144219 N/A

SANTA MONICA, CA	90405
Site 5 of 10 in cluster	r C
HAZNET:	
envid:	S113144219
Voar	2006

Relative.		
Lower	envid:	S113144219
	Year:	2006
Actual:	GEPAID:	CAL000311021
140 ft.	Contact:	MIN SUNG LEE
	Telephone:	3104522341
	Mailing Name:	Not reported
	Mailing Address:	1706 OCEAN PARK BLVD
	0	
	Mailing City,St,Zip:	•
	Gen County:	Not reported
	TSD EPA ID:	NVR000076158
	TSD County:	Not reported
	Waste Category:	Aqueous solution with total organic residues less than 10 percent
	Disposal Method:	Recycler
	Tons:	Not reported
	Cat Decode:	Not reported
	Method Decode:	Not reported
	Facility County:	Los Angeles
		C C
	envid:	S113144219
	Year:	2006
	GEPAID:	CAL000311021
	Contact:	MIN SUNG LEE
	Telephone:	3104522341
	•	
	Mailing Name:	Not reported
	Mailing Address:	1706 OCEAN PARK BLVD
	Mailing City,St,Zip:	SANTA MONICA, CA 90405
	Gen County:	Not reported
	TSD EPA ID:	NVR000076158
	TSD County:	Not reported
	Waste Category:	Hydrocarbon solvents (benzene, hexane, Stoddard, Etc.)
	Disposal Method:	Recycler
	Tons:	Not reported
	Cat Decode:	Not reported
	Method Decode:	Not reported
	Facility County:	Los Angeles
	sonny county.	
	envid:	S113144219
	Year:	2006
	GEPAID:	CAL000311021
	CEITID.	

Database(s)

EDR ID Number EPA ID Number

S113144219

Contact: Telephone: Mailing Name: Mailing Address: Mailing City,St,Zip: Gen County: TSD EPA ID: TSD County: Waste Category:	MIN SUNG LEE 3104522341 Not reported 1706 OCEAN PARK BLVD SANTA MONICA, CA 90405 Not reported NVR000076158 Not reported Halogenated solvents (chloroforms, methyl chloride, perchloroethylene, etc)
Disposal Method:	Recycler
Tons:	0.22
Cat Decode:	Not reported
Method Decode:	Not reported
Facility County:	Los Angeles
envid:	S113144219
Year:	2006
GEPAID:	CAL000311021
Contact:	MIN SUNG LEE
Telephone:	3104522341
Mailing Name:	Not reported
Mailing Address:	1706 OCEAN PARK BLVD
Mailing City,St,Zip:	SANTA MONICA, CA 90405
Gen County:	Not reported
TSD EPA ID:	NVR000076158
TSD County:	Not reported
Waste Category:	Halogenated solvents (chloroforms, methyl chloride, perchloroethylene,
Disposal Method:	etc) Recycler
Tons:	Not reported
Cat Decode:	Not reported
Method Decode:	Not reported
Facility County:	Los Angeles
r donity Oburity.	2007.0.9000

C32 PARIS BELL CLEANERS ESE 1706 OCEAN PARK BLVD < 1/8 SANTA MONICA, CA 90405

0.039 mi. 206 ft.

Site 6 of 10 in cluster C

Relative:	DRYCLEANERS:	
Lower	EPA Id:	CAL000311021
	NAICS Code:	81232
Actual:	NAICS Description:	Drycleaning and Laundry Services (except Coin-Operated)
140 ft.	SIC Code:	7211
	SIC Description:	Power Laundries, Family and Commercial
	Create Date:	08/29/2006
	Facility Active:	No
	Inactive Date:	06/30/2007
	Facility Addr2:	Not reported
	Owner Name:	MIN SUNG LEE
	Owner Address:	1706 OCEAN PARK BLVD
	Owner Address 2:	Not reported
	Owner Telephone:	3104522341
	Contact Name:	MIN SUNG LEE
	Contact Address:	1706 OCEAN PARK BLVD
	Contact Address 2:	Not reported

CA DRYCLEANERS S100177942 CA EMI N/A CA Notify 65

Database(s)

EDR ID Number EPA ID Number

PARIS BELL CLEANERS (Continued)

S100177942

Contact Telephone:	3104522341	
Mailing Name:	Not reported	
Mailing Address 1:	1706 OCEAN F	PARK BLVD
Mailing Address 2:	Not reported	
Mailing City:	SANTA MONIC	A
Mailing State:	CA	
Mailing Zip:	90405	
Owner Fax:	Not reported	
Region Code:	3	
	0	
EPA ld:	CAD98162215	2
NAICS Code:	81232	_
NAICS Description:	• • = • =	d Laundry Services (except Coin-Operated)
SIC Code:	7211	
SIC Description:		es, Family and Commercial
Create Date:	07/03/1987	
Facility Active:	No	
Inactive Date:	07/05/2007	
Facility Addr2:	Not reported	
Owner Name:	YEON HWI HW	/ANG
Owner Address:	1706 OCEAN F	PARK BLVD
Owner Address 2:	Not reported	
Owner Telephone:	8183537230	
Contact Name:	YEON HWI HW	/ANG
Contact Address:	1706 OCEAN F	PARK BLVD
Contact Address 2:	Not reported	
Contact Telephone:	3104522341	
Mailing Name:	Not reported	
Mailing Address 1:	1706 OCEAN F	PARK BLVD
Mailing Address 2:	Not reported	
Mailing City:	SANTA MONIC	A
Mailing State:	CA	
Mailing Zip:	904050000	
Owner Fax:	Not reported	
Region Code:	3	
EMI:		
Year:		1987
County Code:		19
Air Basin:		SC
Facility ID:		20660
Air District Name:		SC
SIC Code:		7216
Air District Name:		SOUTH COAST AQMD
Community Health Air Pollutio	on Info System	Not reported
Consolidated Emission Repo	•	Not reported
Total Organic Hydrocarbon G		0
Reactive Organic Gases Ton		0
Carbon Monoxide Emissions		0
NOX - Oxides of Nitrogen Tor		0
SOX - Oxides of Sulphur Ton		0
Particulate Matter Tons/Yr:		0
Part. Matter 10 Micrometers a	and Smllr Tons/Y	r:0
NOTIFY 65:	ortod	

Database(s)

EDR ID Number **EPA ID Number**

S100177942

PARIS BELL CLEANERS (Continued)

Staff Initials:	Not reported
Board File Number:	Not reported
Facility Type:	Not reported
Discharge Date:	Not reported
Issue Date:	Not reported
Incident Description:	Not reported

C33 PARIS BELL CSTM QLTY DRPRY ESE **1706 OCEAN PARK BLVD**

EDR Hist Cleaner

SANTA MONICA, CA 90405 < 1/8

0.039 mi.

206 ft. Site 7 of 10 in cluster C

Relative:

Lower

Actual:

140 ft.

Year:	Name:
1948	PARIS BELL CLEANERS
1948	PARIS BELL CLEANERS
1940	PARIS BELL CLEANERS
1954	PARIS BELL CLEANERS
1976	PARIS BELL CT QUALITY DRPY SV
1977	PARIS BELL CT QULTY DRAPERY SV
1978	PARIS BELL CT QULTY DRAPERY SV
1979	PARIS BELL CT QULTY DRAPERY SV
1980	PARIS BELL CT QULTY DRAPERY SV
1982	PARIS BELL CT QULTY DRAPERY SV
1983	PARIS BELL CT QULTY DRAPERY SV
1985	PARIS BELL CT QULTY DRAPERY SV
1986	PARIS BELL CT QULTY DRAPERY SV
1987	PARIS BELL CT QULTY DRAPERY SV
1988	PARIS BELL CT QULTY DRAPERY SV
1989	PARIS BELL CSTM QLTY DRPERY SV
1990	PARIS BELL CSTM QLTY DRPERY SV
1991	PARIS BELL CSTM QLTY DRPERY SV
1992	PARIS BELL CSTM QLTY DRPERY SV
1993	PARIS BELL CSTM QLTY DRPRY
1994	PARIS BELL CSTM QLTY DRPRY
1995	PARIS BELL CSTM QLTY DRPRY
1996	PARIS BELL CSTM QLTY DRPRY
1997	PARIS BELL CSTM QLTY DRPRY
1998	PARIS BELL CSTM QLTY DRPRY
1999	PARIS BELL CSTM QLTY DRPRY
2000	PARIS BELL CSTM QLTY DRPRY
2001	PARIS BELL CSTM QLTY DRPRY
2002	PARIS BELL CSTM QLTY DRPRY
2003	PARIS BELL CSTM QLTY DRPRY
2004	PARIS BELL CSTM QLTY DRPRY
2005	PARIS BELL CSTM QLTY DRPRY
2006	PARIS BELL CSTM QLTY DRPRY
2007	PARIS BELL CSTM QLTY DRPRY
2008	PARIS BELL CSTM QLTY DRPRY
2009	PARIS BELL CSTM QLTY DRPRY
2010	PARIS BELL CSTM QLTY DRPRY

Type: CLOTHES PRESSERS AND CLEANERS CLOTHES PRESSERS AND CLEANERS CLEANERS AND DYERS CLEANERS AND DYERS Power Laundries, Family And Commercial Drycleaning Plants, Except Rugs Drycleaning Plants, Except Rugs, NEC Drycleaning Plants, Except Rugs, NEC

EDR Hist Cleaner N/A

1009144541

Database(s)

C34 ESE	PARIS BELL CLEANERS		CA HAZNET	S113008033 N/A
< 1/8	SANTA MONICA, CA 90			
0.039 mi.	,,,			
206 ft.	Site 8 of 10 in cluster C			
Relative:	HAZNET:			
Lower	envid:	S113008033		
	Year:	2007		
Actual:	GEPAID:	CAD981622152		
140 ft.	Contact:	YEON HWI HWANG		
	Telephone:	3104522341		
	Mailing Name:	Not reported		
	Mailing Address:	1706 OCEAN PARK BLVD		
	Mailing City,St,Zip:	SANTA MONICA, CA 904050000		
	Gen County:	Not reported		
	TSD EPA ID:	CAD008252405		
	TSD County:	Not reported		
	Waste Category: Disposal Method:	Other organic solids Storage, Bulking, And/Or Transfer Off SiteNo Treatment/Reovery		
	Disposal Methou.	(H010-H129) Or (H131-H135)		
	Tons:	0.02		
	Cat Decode:	Not reported		
	Method Decode:	Not reported		
	Facility County:	Los Angeles		
	envid:	S113008033		
	Year:	2007		
	GEPAID:	CAD981622152		
	Contact:	YEON HWI HWANG		
	Telephone:	3104522341		
	Mailing Name:	Not reported		
	Mailing Address:	1706 OCEAN PARK BLVD		
	Mailing City,St,Zip: Gen County:	SANTA MONICA, CA 904050000		
	TSD EPA ID:	Not reported CAD008252405		
	TSD County:	Not reported		
	Waste Category:	Other organic solids		
	Disposal Method:	Storage, Bulking, And/Or Transfer Off SiteNo Treatment/Reovery		
	·	(H010-H129) Or (H131-H135)		
	Tons:	0.02		
	Cat Decode:	Not reported		
	Method Decode:	Not reported		
	Facility County:	Los Angeles		
	envid:	S113008033		
	Year:	2007		
	GEPAID:	CAD981622152		
	Contact:	YEON HWI HWANG		
	Telephone: Mailing Name:	3104522341 Not reported		
	Mailing Address:	1706 OCEAN PARK BLVD		
	Mailing City,St,Zip:	SANTA MONICA, CA 904050000		
	Gen County:	Not reported		
	TSD EPA ID:	CAD008252405		
	TSD County:	Not reported		
	Waste Category:	Liquids with halogenated organic compounds >= 1,000 Mg./L		
	Disposal Method:	Fuel Blending Prior To Energy Recovery At Another Site		
	Tons:	0.12		

Database(s)

EDR ID Number EPA ID Number

S113008033

PARIS BELL CLEANERS (Continued)

Cat Decode:	Not reported
Method Decode:	Not reported
Facility County:	Los Angeles
envid:	S113008033
Year:	2007
GEPAID:	CAD981622152
Contact:	YEON HWI HWANG
Telephone:	3104522341
Mailing Name:	Not reported
Mailing Address:	1706 OCEAN PARK BLVD
Mailing City,St,Zip:	SANTA MONICA, CA 904050000
Gen County:	Not reported
TSD EPA ID:	CAD008252405
TSD County:	Not reported
Waste Category:	Liquids with halogenated organic compounds >= 1,000 Mg./L
Disposal Method:	Fuel Blending Prior To Energy Recovery At Another Site
Tons:	0.12
Cat Decode:	Not reported
Method Decode:	Not reported
Facility County:	Los Angeles
envid: Year: GEPAID: Contact: Telephone: Mailing Name: Mailing Address: Mailing City,St,Zip: Gen County: TSD EPA ID: TSD County: Waste Category: Disposal Method: Tons: Cat Decode: Method Decode: Facility County:	S113008033 2004 CAD981622152 YEON HWI HWANG 3104522341 Not reported 1706 OCEAN PARK BLVD SANTA MONICA, CA 904050000 Not reported NVR000076158 Not reported Halogenated solvents (chloroforms, methyl chloride, perchloroethylene, etc) Not reported 0.12 Not reported Not reported Not reported Los Angeles

<u>Click this hyperlink</u> while viewing on your computer to access 13 additional CA_HAZNET: record(s) in the EDR Site Report.

C35 ESE < 1/8 0.043 mi. 229 ft.	TIM BULLOCK DC 1712 OCEAN PARK BLVD SANTA MONICA, CA 90405 Site 9 of 10 in cluster C	
Relative: Lower Actual: 140 ft.	HAZNET: envid: Year: GEPAID: Contact: Telephone:	S113064368 1998 CAL000113071 TIM BULLOCK DC 3103941515
	Mailing Name: Mailing Address:	Not reported 1712 OCEAN PARK BLVD

CA HAZNET S113064368 N/A

Database(s)

EDR ID Number EPA ID Number

TIM BULLOCK DC (Continued)

BOLLOOK DO (OOM	linded)
Mailing City,St,Zip: Gen County: TSD EPA ID: TSD County: Waste Category: Disposal Method: Tons: Cat Decode: Method Decode: Facility County:	SANTA MONICA, CA 904054902 Not reported CAD108040858 Not reported Photochemicals/photoprocessing waste Recycler .0583 Not reported Not reported Los Angeles
envid: Year: GEPAID: Contact: Telephone: Mailing Name: Mailing Address: Mailing City,St,Zip: Gen County: TSD EPA ID: TSD County: Waste Category: Disposal Method: Tons: Cat Decode: Method Decode: Facility County:	S113064368 1997 CAL000113071 TIM BULLOCK DC 3103941515 Not reported 1712 OCEAN PARK BLVD SANTA MONICA, CA 904054902 Not reported CAD108040858 Not reported Photochemicals/photoprocessing waste Recycler .0333 Not reported Not reported Not reported Los Angeles
envid: Year: GEPAID: Contact: Telephone: Mailing Name: Mailing Address: Mailing City,St,Zip: Gen County: TSD EPA ID: TSD County: Waste Category: Disposal Method: Tons: Cat Decode: Method Decode: Facility County:	S113064368 1996 CAL000113071 TIM BULLOCK DC 3103941515 Not reported 1712 OCEAN PARK BLVD SANTA MONICA, CA 904054902 Not reported CAD108040858 Not reported Photochemicals/photoprocessing waste Recycler .0395 Not reported Not reported Not reported Los Angeles
envid: Year: GEPAID: Contact: Telephone: Mailing Name: Mailing Address: Mailing City,St,Zip: Gen County: TSD EPA ID:	S113064368 1995 CAL000113071 TIM BULLOCK DC 3103941515 Not reported 1712 OCEAN PARK BLVD SANTA MONICA, CA 904054902 Not reported CAD108040858

S113064368

Database(s)

EDR ID Number EPA ID Number

TIM BULLOCK DC (Continued)

TSD County:	Not reported
Waste Category:	Photochemicals/photoprocessing waste
Disposal Method:	Recycler
Tons:	.0416
Cat Decode:	Not reported
Method Decode:	Not reported
Facility County:	Los Angeles
envid: Year: GEPAID: Contact: Telephone: Mailing Name: Mailing Address: Mailing City,St,Zip: Gen County: TSD EPA ID: TSD County: Waste Category: Disposal Method: Tons: Cat Decode: Method Decode: Facility County:	S113064368 1994 CAL000113071 TIM BULLOCK DC 3103941515 Not reported 1712 OCEAN PARK BLVD SANTA MONICA, CA 904054902 Not reported CAD108040858 Not reported Photochemicals/photoprocessing waste Recycler .0541 Not reported Not reported Not reported Los Angeles

S113064368

<u>Click this hyperlink</u> while viewing on your computer to access 1 additional CA_HAZNET: record(s) in the EDR Site Report.

B36 South < 1/8 0.045 mi. 235 ft.	CHEM DRY OF SANTA MONICA 1501 OCEAN PARK BLVD SANTA MONICA, CA 90405 Site 18 of 18 in cluster B		EDR Hist Cleaner 1018524367 N/A
Relative: Lower	EDR Hist Cleaner		
	Year:	Name:	Туре:
Actual: 138 ft.	2007 2008 2009 2010	CHEM DRY OF SANTA MONICA CHEM DRY OF SANTA MONICA CHEM DRY OF SANTA MONICA CHEM DRY OF SANTA MONICA	Carpet And Upholstery Cleaning On Customer Premises Carpet And Upholstery Cleaning On Customer Premises Carpet And Upholstery Cleaning On Customer Premises Carpet And Upholstery Cleaning On Customer Premises

37 ENE < 1/8 0.057 mi. 302 ft.	THOMAS JAMES 1724 PINE ST SANTA MONICA,	
Relative: Higher	HAZNET: envid: Year:	S118914349 2015
Actual: 145 ft.	GEPAID: Contact:	CAC002808076 TAYLOR CARLSON

Telephone:

Mailing Name:

9494637883

Not reported

CA HAZNET S118914349 N/A

lap ID		MAP FINDINGS	
Direction Distance		4	EDR ID Nun
levation	Site	Database(s)	EPA ID Num
	THOMAS JAMES CAPIT	AL (Continued)	S118914349
	Mailing Address:	15 ENTERPRISE STE 545	
	Mailing City, St, Zip:	ALISO VIEJO, CA 926562685	
	Gen County:	Los Angeles	
	TSD EPA ID:	AZC950823111	
	TSD County:	99	
	Waste Category:	Asbestos containing waste	
	Disposal Method:	Landfill Or Surface Impoundment That Will Be Closed As Landfill(To Include On-Site Treatment And/Or Stabilization)	
	Tons:	0.23	
	Cat Decode:	Asbestos containing waste	
	Method Decode:	Landfill Or Surface Impoundment That Will Be Closed As Landfill(To	
	Facility County:	Include On-Site Treatment And/Or Stabilization) Los Angeles	
	Tacinty County.		
8	JEFFREY TENN - RESID 1643 OAK ST	ENCE CA HAZNET	S117282991 N/A
/8	SANTA MONICA, CA 90	405	N/A
)65 mi.	SANTA MONICA, CA 90		
2 ft.	Site 10 of 10 in cluster 0	>	
lative:	HAZNET:		
wer	envid:	S117282991	
	Year:	2013	
tual:	GEPAID:	CAC002717268	
7 ft.	Contact:	JEFFREY TENN	
	Telephone:	3106500145	
	Mailing Name:	Not reported	
	Mailing Address:	1643 OAK ST	
	Mailing City,St,Zip:	SANTA MONICA, CA 904054801	
	Gen County:	Los Angeles	
	TSD EPA ID:	NVT330010000	
	TSD County:	99	
	Waste Category:	Not reported	
	Disposal Method:	Landfill Or Surface Impoundment That Will Be Closed As Landfill(To	
	Tanan	Include On-Site Treatment And/Or Stabilization)	
	Tons:	0.35 Not concreted	
	Cat Decode: Method Decode:	Not reported	
	Facility County:	Not reported Not reported	
	r donity County.		
_			
9	KRAMER SPORTING GO		
st	1727 OCEAN PARK BLV		N/A
1/8)66 mi	SANTA MONICA, CA 90	1400	
066 mi. 9 ft.	Site 2 of 6 in cluster D		
lative:	HAZNET:		
wer	envid:	S113152636	
	Year:	2010	
tual:	GEPAID:	CAL000332612	
1 ft.	Contact:	VADIM GOLDENBERG	
	Telephone:	3104526266	
	Mailing Name:	Not reported	
	Mailing Address:	1727 OCEAN PARK BLVD	
	Mailing City,St,Zip:	SANTA MONICA, CA 90405	
	Gen County:	Not reported	

Gen County:

Not reported

Database(s)

EDR ID Number EPA ID Number

KRAMER SPORTING GOODS (Continued)

TSD EPA ID: TSD County: Waste Category: Disposal Method: Tons: Cat Decode: Method Decode: Facility County:	CAD093459485 Not reported Unspecified solvent mixture Storage, Bulking, And/Or Transfer Off SiteNo Treatment/Reovery (H010-H129) Or (H131-H135) 0.054 Not reported Not reported Los Angeles
envid: Year: GEPAID: Contact: Telephone: Mailing Name: Mailing Address: Mailing Address: Mailing City,St,Zip: Gen County: TSD EPA ID: TSD County: Waste Category: Disposal Method: Tons: Cat Decode: Method Decode: Facility County:	S113152636 2010 CAL000332612 VADIM GOLDENBERG 3104526266 Not reported 1727 OCEAN PARK BLVD SANTA MONICA, CA 90405 Not reported CAD093459485 Not reported Unspecified solvent mixture Storage, Bulking, And/Or Transfer Off SiteNo Treatment/Reovery (H010-H129) Or (H131-H135) 0.01 Not reported Not reported Not reported Los Angeles
envid: Year: GEPAID: Contact: Telephone: Mailing Name: Mailing Address: Mailing City,St,Zip: Gen County: TSD EPA ID:	S113152636 2010 CAL000332612 VADIM GOLDENBERG 3104526266 Not reported 1727 OCEAN PARK BLVD SANTA MONICA, CA 90405 Not reported
TSD County: Waste Category: Disposal Method: Tons: Cat Decode: Method Decode: Facility County:	TXD077603371 Not reported Unspecified solvent mixture Fuel Blending Prior To Energy Recovery At Another Site 0.07 Not reported Not reported Los Angeles

S113152636

Database(s)

EDR ID Number **EPA ID Number**

KRAMER SPORTING GOODS (Continued)

TSD County: Waste Category: Disposal Method: Tons: Cat Decode: Method Decode: Facility County:	Not reported Unspecified solvent mixture Fuel Blending Prior To Energy Recovery At Another Site 0.1055 Not reported Not reported Los Angeles
envid:	S113152636
Year:	2009
GEPAID:	CAL000332612
Contact:	VADIM GOLDENBERG
Telephone:	3104526266
Mailing Name:	Not reported
Mailing Address:	1727 OCEAN PARK BLVD
Mailing City,St,Zip:	SANTA MONICA, CA 90405
Gen County:	Not reported
TSD EPA ID:	CAD093459485
TSD County:	Not reported
Waste Category:	Unspecified solvent mixture
Disposal Method:	Storage, Bulking, And/Or Transfer Off SiteNo Treatment/Reovery (H010-H129) Or (H131-H135)
Tons:	0.054
Cat Decode:	Not reported
Method Decode:	Not reported
Facility County:	Los Angeles

Click this hyperlink while viewing on your computer to access 2 additional CA_HAZNET: record(s) in the EDR Site Report.

D40 **KRAMER SPORTING GOODS** 1727 OCEAN PARK BLVD East SANTA MONICA, CA 90405 < 1/8 0.066 mi.

Site 3 of 6 in cluster D

349 ft.

Deletive	HAZNET:	
Relative: Lower	envid:	S113136195
Lower	Year:	2008
Actual:	GEPAID:	CAL000291743
141 ft.	Contact:	CHRIS MARTIN
	Telephone:	3104526266
	Mailing Name:	Not reported
	Mailing Address:	1727 OCEAN PARK BLVD
	Mailing City, St, Zip:	
	Gen County:	Not reported
	TSD EPA ID:	CAD093459485
	TSD County:	Not reported
	Waste Category:	Unspecified solvent mixture
	Disposal Method:	Not reported
	Tons:	0.144
	Cat Decode:	Not reported
	Method Decode:	Not reported
	Facility County:	Los Angeles
		J.
	envid:	S113136195
	Year:	2007
	GEPAID:	CAL000291743

S113152636

CA HAZNET S113136195 N/A

Database(s)

EDR ID Number EPA ID Number

KRAMER SPORTING GOODS (Continued)

Contact: Telephone: Mailing Name: Mailing Address: Mailing City,St,Zip: Gen County: TSD EPA ID: TSD County: Waste Category: Disposal Method: Tons: Cat Decode: Method Decode:	CHRIS MARTIN 3104526266 Not reported 1727 OCEAN PARK BLVD SANTA MONICA, CA 90405 Not reported CAT000613976 Not reported Hydrocarbon solvents (benzene, hexane, Stoddard, Etc.) Storage, Bulking, And/Or Transfer Off SiteNo Treatment/Reovery (H010-H129) Or (H131-H135) 0.33 Not reported Not reported Not reported
Facility County:	Los Angeles
envid: Year: GEPAID: Contact: Telephone: Mailing Name: Mailing Address: Mailing City,St,Zip: Gen County: TSD EPA ID: TSD County: Waste Category: Disposal Method: Tons: Cat Decode: Method Decode: Facility County:	S113136195 2006 CAL000291743 CHRIS MARTIN 3104526266 Not reported 1727 OCEAN PARK BLVD SANTA MONICA, CA 90405 Not reported CAT000613976 Not reported Hydrocarbon solvents (benzene, hexane, Stoddard, Etc.) Storage, Bulking, And/Or Transfer Off SiteNo Treatment/Reovery (H010-H129) Or (H131-H135) 0.06 Not reported Not reported Not reported Not reported Not reported Los Angeles
envid: Year: GEPAID: Contact: Telephone: Mailing Name: Mailing Address: Mailing City,St,Zip: Gen County: TSD EPA ID: TSD County: Waste Category: Disposal Method: Tons: Cat Decode: Hethod Decode: Facility County:	S113136195 2006 CAL000291743 CHRIS MARTIN 3104526266 Not reported 1727 OCEAN PARK BLVD SANTA MONICA, CA 90405 Not reported CAT000613893 Not reported Hydrocarbon solvents (benzene, hexane, Stoddard, Etc.) Transfer Station 0.06 Not reported Not reported Los Angeles
envid: Year: GEPAID: Contact:	S113136195 2006 CAL000291743 CHRIS MARTIN

S113136195

	KRAMER SPORTING GOO	DDS (Continued)			S113136195
	Mailing Name: Mailing Address: Mailing City,St,Zip: Gen County: TSD EPA ID: TSD County: Waste Category: Disposal Method: Tons: Cat Decode: Method Decode:	•	0405 benzene, hexane, Stoddard, Etc.) or Transfer Off SiteNo Treatment/Reovery		
			ewing on your computer to access record(s) in the EDR Site Report.		
41 SSW < 1/8 0.073 mi. 383 ft.	1420 MAPLE ST. SANTA MONICA, CA			CA CHMIRS	S110418123 N/A
Relative:	CHMIRS:		00 7000		
Lower	OES Incident Number		08-7296 10/08/2008		
Actual:	OES notification: OES Date:		Not reported		
138 ft.	OES Time:		Not reported		
	Date Completed:		Not reported		
	Property Use:		Not reported		
	Agency Id Number:		Not reported		
	Agency Incident Numl	ber:	Not reported		
	Time Notified:		Not reported		
	Time Completed:		Not reported		
	Surrounding Area:		Not reported		
	Estimated Temperatu		Not reported		
	Property Managemen		Not reported		
	More Than Two Subs		Not reported		
		# Of Decontaminated:	Not reported		
	Responding Agency F		Not reported		
	Others Number Of De	Personel # Of Fatalities:	Not reported		
	Others Number Of Inj		Not reported		
	Others Number Of Fa		Not reported		
	Vehicle Make/year:		Not reported		
	Vehicle License Numb	ber:	Not reported		
	Vehicle State:		Not reported		
	Vehicle Id Number:		Not reported		
	CA DOT PUC/ICC Nu	imber:	Not reported		
	Company Name:		Not reported		
	Reporting Officer Nam	ne/ID:	Not reported		
	Report Date:		Not reported		
	Facility Telephone:		Not reported		
	Waterway Involved:		No Not reported		
	Waterway: Spill Site:		Not reported Other		
	Cleanup By:		Reporting Party		
	онеанир Бу.		Reporting Faily		

Map ID Direction Distance Elevation Site MAP FINDINGS

Database(s)

EDR ID Number EPA ID Number

95

Database(s)

EDR ID Number EPA ID Number

S110418123

(Continued)

Site

Containment: What Happened: Type: Measure: Other: Date/Time: Year: Agency: Incident Date: Admin Agency: Amount: Contained: Site Type: E Date: Substance: Quantity Released: Unknown: Substance #2: Substance #3: Evacuations: Number of Injuries: Number of Fatalities: #1 Pipeline: #2 Pipeline: #3 Pipeline: #1 Vessel >= 300 Tons: #2 Vessel >= 300 Tons: #3 Vessel >= 300 Tons: Evacs: Injuries: Fatals: Comments: Description:

Not reported Not reported Not reported Unknown Not reported 0922 2008 So Cal Gas 10/8/2008 City of Santa Monica Not reported Yes Not reported Not reported Natural Gas UNK Not reported Not reported Not reported 11 0 0 Not reported A contractor hit a 4 inch gas main.

D42 LLOYD B M East 1734 OCEAN PARK BLVD < 1/8 SANTA MONICA, CA 0.078 mi.		AN PARK BLVD	EDR Hist Clea
410 ft.	Site 4 of 6 i	n cluster D	
Relative: Lower	EDR Hist	Cleaner	
	Year:	Name:	Туре:
Actual:	1948	LLOYD B M	CLOTHES PRESSERS AND CLEANERS
141 ft.	1948	LLOYD B M	CLOTHES PRESSERS AND CLEANERS
	1954	LLOYD S OF SANTA MONICA	CLEANERS AND DYERS
	1954	LLOYD S OF SANTA MONICA	CLEANERS AND DYERS

EDR Hist Cleaner 1009145743 N/A

TC4945038.2s Page 44

Database(s)

EDR ID Number EPA ID Number

D43 East < 1/8 0.079 mi.	MARTY'S LIQUOR 1736 OCEAN PARK BLV SANTA MONICA, CA 90	D	CA HAZNET	S112993424 N/A
419 ft.	Site 5 of 6 in cluster D			
< 1/8 0.079 mi.	SANTA MONICA, CA 90			N/A
	Waste Category: Disposal Method:	Asbestos containing waste Landfill Or Surface Impoundment That Will Be Closed As Landfill(To Include On-Site Treatment And/Or Stabilization)		
	Tons: Cat Decode: Method Decode: Facility County:	0.4 Not reported Not reported Los Angeles		

E44 NW < 1/8 0.080 mi. 424 ft.	CITY OF SANTA MONICA SWIM CENTER 2225 16TH ST SANTA MONICA, CA 90405 Site 1 of 7 in cluster E	
Relative: Lower Actual: 142 ft.	HAZNET: envid: Year: GEPAID: Contact: Telephone: Mailing Name: Mailing Address: Mailing City,St,Zip:	S113171489 2005 CAP000166629 RICHARD H BERMAN 3104588711 Not reported 200 SANTA MONICA PIER SUITE C SANTA MONICA, CA 904010000

CA HAZNET S113171489 N/A

MAP FINDINGS

Database(s)

EDR ID Number EPA ID Number

CITY OF SANTA MONICA SWIM CENTER (Continued)

Gen County:	Not reported
TSD EPA ID:	CAD028409019
TSD County:	Not reported
Waste Category:	Off-specification, aged or surplus inorganics
Disposal Method:	Transfer Station
Tons:	0.37
Cat Decode:	Not reported
Method Decode:	Not reported
Facility County:	Los Angeles
envid: Year: GEPAID: Contact: Telephone: Mailing Name: Mailing Address: Mailing City,St,Zip: Gen County: TSD EPA ID: TSD County: Waste Category: Disposal Method: Tons: Cat Decode: Method Decode: Facility County:	S113171489 2005 CAP000166629 RICHARD H BERMAN 3104588711 Not reported 200 SANTA MONICA PIER SUITE C SANTA MONICA, CA 904010000 Not reported CAD028409019 Not reported Unspecified aqueous solution Transfer Station 0.16 Not reported Not reported Not reported Los Angeles

S113171489

RCRA-SQG 1009398215 942

E45 NW < 1/8 0.080 mi.	CITY OF SANTA MONICA 2225 16TH ST SANTA MONICA, CA 90405	RCRA-SQG	1009398215 CAR00017194
424 ft.	Site 2 of 7 in cluster E		
424 ft. Relative: Lower Actual: 142 ft.	RCRA-SQG: Date form received by agenc Facility name: Facility address: EPA ID: Mailing address: Contact: Contact: Contact address:	y: 03/03/2006 CITY OF SANTA MONICA 2225 16TH ST SANTA MONICA, CA 90405 CAR000171942 200 SANTA MONICA PIER STE C SANTA MONICA, CA 90401 JAMES F CONWAY 200 SANTA MONICA PIER STE C SANTA MONICA, CA 90401	
	Contact country: Contact telephone: Telephone ext.: Contact email: EPA Region: Classification: Description:	US 310-458-8916 2 Not reported 09 Small Small Quantity Generator Handler: generates more than 100 and less than 1000 kg of hazardous waste during any calendar month and accumulates less than 6000 kg of hazardous waste at any time; or generates 100 kg or less of hazardous waste during any calendar month, and accumulates more than 1000 kg or hazardous waste at any time	f

Database(s)

EDR ID Number EPA ID Number

CITY OF SANTA MONICA (Continued)

Owner/Operator Summary:	CITY OF SANTA MONICA
Owner/operator name:	Not reported
Owner/operator address:	Not reported
Owner/operator country:	US
Owner/operator telephone:	Not reported
Legal status:	Municipal
Owner/Operator Type:	Owner
Owner/Op start date:	01/01/2002
Owner/Op end date:	Not reported
Owner/operator name:	CITY OF SANTA MONICA
Owner/operator address:	Not reported
Owner/operator country:	US
Owner/operator telephone:	Not reported
Legal status:	Municipal
Owner/Operator Type:	Operator
Owner/Op start date:	12/01/2002
Owner/Op end date:	Not reported
Handler Activities Summary: U.S. importer of hazardous wa Mixed waste (haz. and radioad Recycler of hazardous waste: Transporter of hazardous waste: Treater, storer or disposer of H Underground injection activity: On-site burner exemption: Furnace exemption: Used oil fuel burner: Used oil fuel burner: Used oil fuel burner: Used oil refiner: Used oil refiner: Used oil fuel marketer to burnet Used oil Specification marketet Used oil transfer facility: Used oil transporter:	ttive): No No te: No W: No No No No No No No No No
. Waste code:	D002
. Waste name:	CORROSIVE WASTE
Violation Status:	No violations found

Mailing City, St, Zip: SANTA MONICA, CA 904010000

E46 NW < 1/8 0.080 mi. 424 ft.	CITY OF SANTA MONICA 2225 16TH ST SANTA MONICA, CA 90405 Site 3 of 7 in cluster E	
Relative: Lower	HAZNET: envid: Year:	S113468692 2010
Actual: 142 ft.	GEPAID: Contact: Telephone: Mailing Name: Mailing Address:	CAR000171942 JAMES F CONWAY 3104588711 Not reported 200 SANTA MONICA PIER STE C

CA HAZNET S113468692 N/A

Database(s)

EDR ID Number EPA ID Number

S113468692

CITY OF SANTA MONICA (Continued)

Gen County: TSD EPA ID: TSD County: Waste Category: Disposal Method:	Not reported CAD097030993 Not reported Unspecified aqueous solution Discharge To Sewer/Potw Or Npdes(With Prior StorageWith Or Without Treatment)
Tons:	2.73
Cat Decode:	Not reported
Method Decode:	•
	Not reported
Facility County:	Los Angeles
envid: Year:	S113468692 2010
GEPAID:	CAR000171942
Contact:	JAMES F CONWAY
Telephone:	3104588711
Mailing Name:	Not reported
Mailing Address:	200 SANTA MONICA PIER STE C
Mailing City,St,Zip:	SANTA MONICA, CA 904010000
Gen County:	Not reported
TSD EPA ID:	CAD097030993
TSD County:	Not reported
Waste Category:	Unspecified aqueous solution
Disposal Method:	Discharge To Sewer/Potw Or Npdes(With Prior StorageWith Or Without Treatment)
Tons:	1.575
Cat Decode:	Not reported
Method Decode:	Not reported
Facility County:	Los Angeles
envid:	S113468692
Year:	2010
GEPAID:	CAR000171942
Contact:	JAMES F CONWAY
Telephone:	3104588711
Mailing Name:	Not reported
Mailing Address:	200 SANTA MONICA PIER STE C
Mailing City, St, Zip:	SANTA MONICA, CA 904010000
Gen County:	Not reported
TSD EPA ID:	CAD008364432
TSD County:	Not reported
Waste Category:	Liquids with $pH \le 2$
Disposal Method:	Storage, Bulking, And/Or Transfer Off SiteNo Treatment/Reovery
	(H010-H129) Or (H131-H135)
Tons:	0.2085
Cat Decode:	Not reported
Method Decode:	Not reported
Facility County:	Los Angeles
	-

Map ID		MAP FIND	INGS		
Direction Distance Elevation	Site	1		Database(s)	EDR ID Number EPA ID Number
E47 NW < 1/8 0.080 mi.	CITY OF SANTA MONICA 2225 16TH ST SANTA MONICA, CA 904			FINDS ECHO	1009329464 N/A
0.080 mi. 424 ft.	Site 4 of 7 in cluster E				
Relative: Lower	FINDS:				
Actual:	Registry ID:	110024545946			
142 ft.	Co eve and pro	st/Information System RAInfo is a national information s nservation and Recovery Act (RC ents and activities related to facilit d treat, store, or dispose of hazard gram staff to track the notification rective action activities required u	RA) program through the t ies that generate, transpor dous waste. RCRAInfo allo I, permit, compliance, and	racking of t,	
		ck this hyperlink while viewing on dditional FINDS: record(s) in the			
	ECHO: Envid: Registry ID: DFR URL:	1009329464 110024545946 http://echo.epa	6 a.gov/detailed-facility-repor	t?fid=110024545946	
E48 NW < 1/8 0.080 mi.	SANTA MONICA SWIM C 2225 16TH ST SANTA MONICA, CA 904			FINDS	1023311134 N/A
424 ft.	Site 5 of 7 in cluster E				
Relative: Lower	FINDS:				
Actual:	Registry ID:	110066039619			
142 ft.	Environmental Interes ST	st/Information System ATE MASTER			
		<u>ck this hyperlink</u> while viewing on dditional FINDS: record(s) in the			
D49 East < 1/8 0.085 mi.	SUNSET PARK LAUNDRI 1737 OCEAN PARK BLV SANTA MONICA, CA			EDR Hist Cleaner	1009144894 N/A
448 ft.	Site 6 of 6 in cluster D				
Relative: Lower	EDR Hist Cleaner				
Actual: 141 ft.		RK LAUNDRETTE RK LAUNDRETTE	Type: LAUNDRIES SELF SER\ LAUNDRIES SELF SER\		

Map ID Direction Distance Elevation Site MAP FINDINGS

Database(s)

50 West < 1/8 0.089 mi. 471 ft.	MR. KOBRITZ 1417 PEARL ST SANTA MONICA, CA 90	405	CA HAZNET	S117286869 N/A
Relative: Lower Actual: 139 ft.	HAZNET: envid: Year: GEPAID: Contact: Telephone: Mailing Name: Mailing Address: Mailing City,St,Zip: Gen County: TSD EPA ID: TSD County: Waste Category: Disposal Method: Tons: Cat Decode: Method Decode: Facility County:	S117286869 2013 CAC002722756 JOSE LOPES 3103063668 Not reported 1503 HILL ST SANTA MONICA, CA 90405 Los Angeles AZC950823111 99 Not reported Landfill Or Surface Impoundment That Will Be Closed As Landfill(T Include On-Site Treatment And/Or Stabilization) 0.4 Not reported Not reported Not reported Not reported Not reported	ō	
51 SE < 1/8 0.090 mi. 473 ft.	JAMES DOTY 1640 OAK ST SANTA MONICA, CA 90	405	CA HAZNET	S112992992 N/A
Relative: Lower Actual: 135 ft.	HAZNET: envid: Year: GEPAID: Contact: Telephone: Mailing Name: Mailing Address: Mailing City,St,Zip: Gen County: TSD EPA ID: TSD County: Waste Category: Disposal Method: Tons: Cat Decode: Method Decode: Facility County: envid: Year: GEPAID: Contact: Telephone: Mailing Name: Mailing Address: Mailing City,St,Zip:	S112992992 2011 CAC002675370 JAMES DOTY 3104900645 Not reported 1640 OAK ST SANTA MONICA, CA 904054802 Not reported AZC950823111 Not reported Asbestos containing waste Landfill Or Surface Impoundment That Will Be Closed As Landfill(T Include On-Site Treatment And/Or Stabilization) 0.4 Not reported Not reported Los Angeles S112992992 2011 CAC002675370 JAMES DOTY 3104900645 Not reported 1640 OAK ST SANTA MONICA, CA 904054802	ō	

Database(s)

EDR ID Number EPA ID Number

JAMES DOTY (Continued)

S112992992

	54)
Gen County: TSD EPA ID: TSD County: Waste Category: Disposal Method: Tons: Cat Decode: Method Decode: Facility County:	Not reported NVT330010000 Not reported Off-specification, aged or surplus organics Other Recovery Of Reclamation For Reuse Including Acid Regeneration, Organics Recovery Ect 0.495 Not reported Not reported Los Angeles
envid: Year: GEPAID: Contact: Telephone: Mailing Name: Mailing Address: Mailing City,St,Zip: Gen County: TSD EPA ID: TSD County: Waste Category: Disposal Method: Tons: Cat Decode: Hethod Decode: Facility County:	S112992992 2011 CAC002675370 JAMES DOTY 3104900645 Not reported 1640 OAK ST SANTA MONICA, CA 904054802 Not reported NVT330010000 Not reported Off-specification, aged or surplus organics Other Recovery Of Reclamation For Reuse Including Acid Regeneration, Organics Recovery Ect 0.495 Not reported Not reported Not reported Los Angeles
envid: Year: GEPAID: Contact: Telephone: Mailing Name: Mailing Address: Mailing City,St,Zip: Gen County: TSD EPA ID: TSD County: Waste Category: Disposal Method: Tons: Cat Decode: Method Decode: Facility County:	S112992992 2011 CAC002675370 JAMES DOTY 3104900645 Not reported 1640 OAK ST SANTA MONICA, CA 904054802 Not reported AZC950823111 Not reported Asbestos containing waste Landfill Or Surface Impoundment That Will Be Closed As Landfill(To Include On-Site Treatment And/Or Stabilization) 0.4 Not reported Not reported Los Angeles

Database(s)

F52 East < 1/8	SHELDON FIGOTEN DD 1746 OCEAN PARK BLV SANTA MONICA, CA 90	۲D	CA HAZNET	S113039218 N/A
0.091 mi. 479 ft.	Site 1 of 7 in cluster F			
< 1/8 0.091 mi.	SANTA MONICA, CA 90			IV/A
	Waste Category: Disposal Method:	Unspecified solvent mixture Storage, Bulking, And/Or Transfer Off SiteNo Treatment/Reovery (H010-H129) Or (H131-H135)		
	Tons:	0.018		

Database(s)

EDR ID Number EPA ID Number

SHELDON FIGOTEN DDS INC (Continued)

Cat Decode: Method Decode: Facility County:	Not reported Not reported Los Angeles
envid: Year: GEPAID: Contact: Telephone: Mailing Name: Mailing Address: Mailing City,St,Zip: Gen County: TSD EPA ID: TSD County: Waste Category: Disposal Method: Tons: Cat Decode: Method Decode: Facility County:	S113039218 2004 CAL000043880 JOSIE MILLER Not reported 1746 OCEAN PARK BLVD SANTA MONICA, CA 904050000 Not reported IND000646943 Not reported Unspecified solvent mixture Transfer Station 0.04 Not reported Not reported Not reported Los Angeles
envid: Year: GEPAID: Contact: Telephone: Mailing Name: Mailing Address: Mailing City,St,Zip: Gen County: TSD EPA ID: TSD County: Waste Category: Disposal Method: Tons: Cat Decode: Method Decode: Facility County:	S113039218 1998 CAL000043880 SHELDON FIGOTEN INC 000000000 Not reported 1746 OCEAN PARK BLVD SANTA MONICA, CA 904050000 Not reported CAD108040858 Not reported Photochemicals/photoprocessing waste Recycler .0417 Not reported Not reported Not reported Los Angeles

<u>Click this hyperlink</u> while viewing on your computer to access 6 additional CA_HAZNET: record(s) in the EDR Site Report.

F53 East < 1/8 0.093 mi. 490 ft.	OCEAN PARK PRINTING 1740 OCEAN PARK BLVD SANTA MONICA, CA 90405 Site 2 of 7 in cluster F		
Relative:	HAZNET:		
Lower	envid:	S113036053	
	Year:	1995	
Actual:	GEPAID:	CAL000036523	
141 ft.	Contact:	ZUSSIN HOWARD	
	Telephone:	000000000	
	Mailing Name:	Not reported	
	Mailing Address:	1740 OCEAN PARK BLVD	

Mailing City, St, Zip: SANTA MONICA, CA 904050000

CA HAZNET S113036053 N/A

Database(s)

EDR ID Number EPA ID Number

OCEAN PARK PRINTING (Continued)

Gen County: TSD EPA ID: TSD County: Waste Category: Disposal Method: Tons: Cat Decode: Method Decode: Facility County:	Not reported CAT000613976 Not reported Photochemicals/photoprocessing waste Transfer Station .0041 Not reported Not reported Los Angeles
envid: Year: GEPAID: Contact: Telephone: Mailing Name: Mailing Address: Mailing City,St,Zip: Gen County: TSD EPA ID: TSD County: Waste Category: Disposal Method: Tons: Cat Decode: Method Decode: Facility County:	S113036053 1994 CAL000036523 ZUSSIN HOWARD 00000000 Not reported 1740 OCEAN PARK BLVD SANTA MONICA, CA 904050000 Not reported CAD982524613 Not reported Photochemicals/photoprocessing waste Recycler .1251 Not reported Not reported Not reported Los Angeles
envid: Year: GEPAID: Contact: Telephone: Mailing Name: Mailing Address: Mailing City,St,Zip: Gen County: TSD EPA ID: TSD County: Waste Category: Disposal Method: Tons: Cat Decode: Method Decode: Facility County:	S113036053 1993 CAL000036523 ZUSSIN HOWARD 000000000 Not reported 1740 OCEAN PARK BLVD SANTA MONICA, CA 904050000 Not reported CAD982524613 Not reported Photochemicals/photoprocessing waste Recycler 0.12509999999 Not reported Not reported Not reported Los Angeles

	Mailing Name:	Not reported
	Mailing Address:	1740 OCEAN PARK BLVD
	Mailing City, St, Zip:	SANTA MONICA, CA 90405000
	Gen County:	Not reported
	TSD EPA ID:	CAD982524613
	TSD County:	Not reported
	Waste Category:	Photochemicals/photoprocessin
	Disposal Method:	Recycler
	Tons:	0.12509999999
	Cat Decode:	Not reported
	Method Decode:	Not reported
	Facility County:	Los Angeles
_		

LUZ JIMENEZ E54 WNW 2222 16TH ST < 1/8 SANTA MONICA, CA 90405 0.099 mi. 521 ft. Site 6 of 7 in cluster E HAZNET: Relative: envid:

itelative.		
Lower	envid:	S113787526
	Year:	2012
Actual:	GEPAID:	CAC002703397
142 ft.	Contact:	LUZ JIMENEZ
	Telephone:	3104525833

CA HAZNET S113787526 N/A

S113036053

Map ID Direction		
Distance Elevation	Site	
	LUZ JIMENEZ (Continue	ed)
	Mailing Name: Mailing Address: Mailing City,St,Zip: Gen County: TSD EPA ID: TSD County: Waste Category: Disposal Method: Tons: Cat Decode:	Not reported 2222 16TH S SANTA MON Los Angeles AZC9508231 99 Not reported Landfill Or Su Include On-S 0.4 Not reported
	Method Decode: Facility County:	Not reported Los Angeles
55 South	ANNA ORVARSSON	

Database(s)

EDR ID Number **EPA ID Number**

S113787526

•	
Mailing Name:	Not reported
Mailing Address:	2222 16TH ST
Mailing City, St, Zip:	SANTA MONICA, CA 90405
Gen County:	Los Angeles
TSD EPA ID:	AZC950823111
TSD County:	99
Waste Category:	Not reported
Disposal Method:	Landfill Or Surface Impoundment That Will Be Closed As Landfill(To
	Include On-Site Treatment And/Or Stabilization)
Tons:	0.4
Cat Decode:	Not reported
Method Decode:	Not reported

CA HAZNET S117301251 N/A South 1428 OAK ST < 1/8 SANTA MONICA, CA 90405 0.105 mi. 557 ft. HAZNET: **Relative:** envid: S117301251 Lower Year: 2013 Actual: CAC002744233 GEPAID: 135 ft. Contact: ANNA ORVARSSON Telephone: 3109825390 Mailing Name: Not reported Mailing Address: 1428 OAK ST SANTA MONICA, CA 904054846 Mailing City, St, Zip: Gen County: Los Angeles TSD EPA ID: CAD009007626 TSD County: Los Angeles Waste Category: Not reported Disposal Method: Landfill Or Surface Impoundment That Will Be Closed As Landfill(To Include On-Site Treatment And/Or Stabilization) Tons: 0.4 Cat Decode: Not reported Method Decode: Not reported Facility County: Not reported F56 **KRAVETT ALEX ASSOCIATED SERVICE EDR Hist Auto** 1750 OCEAN PARK BLVD East N/A < 1/8 SANTA MONICA, CA

< 1/0	
0.111 mi.	
586 ft.	

Site 3 of 7 in cluster F

EDR Hist Auto

Relative:

Lower			
	Year:	Name:	Type:
Actual:	1948	ERB L E	GASO
141 ft.	1948	ERB L E	GASO
	1954	KRAVETT ALEX ASSOCIATED SERVICE	GASO
	1954	KRAVETT ALEX ASSOCIATED SERVICE	GASO
	1982	CURTS CHEVRON	Genera

DLINE AND OIL SERVICE STATIONS DLINE AND OIL SERVICE STATIONS DLINE STATIONS DLINE STATIONS ral Automotive Repair Shops

1009020812

Database(s)

CHRISTEN KENNEL 2319 14TH ST APT 11 SANTA MONICA, CA 90		CA HAZNET	S113794945 N/A
Site 1 of 3 in cluster G			
HAZNET: envid: Year: GEPAID: Contact: Telephone: Mailing Name: Mailing Address: Mailing City,St,Zip: Gen County: TSD EPA ID: TSD County: Waste Category: Disposal Method: Tons: Cat Decode: Method Decode: Facility County:	S113794945 2012 CAC002714066 CHRISTEN KENNEL 3106144070 Not reported 2319 14TH ST APT 11 SANTA MONICA, CA 904052628 Los Angeles AZC950823111 99 Not reported Landfill Or Surface Impoundment That Will Be Closed As Landfill(To Include On-Site Treatment And/Or Stabilization) 4 Not reported Not reported Los Angeles		
2319 14TH ST		 CA HAZNET	S117284609 N/A
HAZNET: envid: Year: GEPAID: Contact: Telephone: Mailing Name: Mailing Address: Mailing City,St,Zip: Gen County: TSD EPA ID: TSD County: Waste Category: Disposal Method: Tons: Cat Decode: Method Decode: Facility County:	S117284609 2013 CAC002719563 RUDY EISLER 8055648884 Not reported 1315 DE LA VINA ST SANTA BARBARA, CA 931013120 Los Angeles AZC950823111 99 Not reported Landfill Or Surface Impoundment That Will Be Closed As Landfill(To Include On-Site Treatment And/Or Stabilization) 1.2 Not reported Not reported Not reported Not reported Not reported Not reported		
	2319 14TH ST APT 11 SANTA MONICA, CA 90 Site 1 of 3 in cluster G HAZNET: envid: Year: GEPAID: Contact: Telephone: Mailing Name: Mailing Address: Mailing City,St,Zip: Gen County: TSD EPA ID: TSD County: Waste Category: Disposal Method: Tons: Cat Decode: Method Decode: Facility County: EISLER INVESTMENT C 2319 14TH ST SANTA MONICA, CA 90 Site 2 of 3 in cluster G HAZNET: envid: Year: GEPAID: Contact: Telephone: Mailing Name: Mailing Address: Mailing Address: Mailing Address: Mailing City,St,Zip: Gen County: TSD EPA ID: TSD County: Waste Category: Disposal Method: Tons: Cat Decode: Method Decode:	2319 14TH ST APT 11 SANTA MONICA, CA 90405 Site 1 of 3 in cluster G HAZNET: envid: S113794945 Year: 2012 GEPAID: CAC002714066 Contact: CHRISTEN KENNEL Telephone: 3106144070 Mailing Name: Not reported Mailing Address: 2319 14TH ST APT 11 Mailing City, St, Zip: SANTA MONICA, CA 904052628 Gen County: Los Angeles TSD EPA ID: AZC950823111 TSD County: 99 Waste Category: Not reported Disposal Method: Landfill Or Surface Impoundment That Will Be Closed As Landfill(To Include On-Site Treatment And/Or Stabilization) Tons: 4 Cat Decode: Not reported Method Decode: Not reported Method Decode: Not reported Facility County: Los Angeles EISLER INVESTMENT COMPANY 2319 14TH ST SANTA MONICA, CA 90405 Site 2 of 3 in cluster G HAZNET: envid: S117284609 Year: 2013 GEPAID: CAC002719563 Contact: RUDY EISLER Telephone: 805564884 Mailing Name: Not reported Mailing Address: 1315 DE LA VINA ST Mailing Name: Not reported Disposal Method: Land BABARA, CA 931013120 Gen County: Los Angeles TSD EPA ID: AZC950823111 TSD County: 99 Waste Category: Not reported Disposal Method: Landfill Or Surface Impoundment That Will Be Closed As Landfill(To Include On-Site Treatment And/Or Stabilization) Tons: 1.2 Cat Decode: Not reported Method Decode: Not reported Mailing City, St, Zip: SANTA BARBARA, CA 931013120 Gen County: Los Angeles TSD EPA ID: AZC950823111 TSD County: 99 Waste Category: Not reported Disposal Method: Landfill Or Surface Impoundment That Will Be Closed As Landfill(To Include On-Site Treatment And/Or Stabilization) Tons: 1.2 Cat Decode: Not reported Method Decode: Not reported Method Decode: Not reported Method Decode: Not reported Method Decode: Not reported	2319 14TH ST APT 11 SANTA MONICA, CA 90405 Site 1 of 3 in cluster G HAZNET: envic: S113794945 Year: 2012 GEPAID: CAC002714066 Contact: CHRISTEN KENNEL Telephone: 3106144070 Mailing Address: 2319 14TH ST APT 11 Mailing Address: 2319 14TH ST APT 11 TSD CPA ID: A2C950823111 TSD CPA ID: A2C950823111 TSD Category: Not reported Disposal Method: Landfill O' Surface Impoundment That Will Be Closed As Landfill(To Include On-Site Treatment And/Or Stabilization) Tons: 4 Cat Decode: Not reported Method Decode: Not reported Method Decode: Not reported HAZNET: envid: S117284609 Year: 2013 GEPAID: CAC002719563 Contact: RUDY EISLER Telephone: 8055648844 Mailing Name: Not reported Mailing Address: 1315 DE LA VINA ST Mailing City, SL2;p: SANTA BARBARA, CA 931013120 Gen County: Los Angeles TSD EPA ID: A2C950823111 TSD County: 99 Waste Category: Not reported Disposal Method: Landfill O' Surface Impoundment That Will Be Closed As Landfill(To Include On-Site Treatment And/Or Stabilization) Tons: 1.2 Cat Decode: Not reported Method Decode: Not reported Disposal Method: Landfill O' Surface Impoundment That Will Be Closed As Landfill(To Include On-Site Treatment And/Or Stabilization) Tons: 1.2 Cat Decode: Not reported Method Decode: Not reported

Time Completed:

MAP FINDINGS

Database(s)

EDR ID Number EPA ID Number

G59 West < 1/8 0.111 mi.	EISLER INVESTMENT GROUP 2315 14TH ST APT 1 SANTA MONICA, CA 90405			CA HAZNET	S112981051 N/A
587 ft.	Site 3 of 3 in cluster G				
Relative: Lower Actual: 138 ft.	HAZNET: envid: Year: GEPAID: Contact: Telephone: Mailing Name: Mailing Address: Mailing City,St,Zip: Gen County: TSD EPA ID: TSD County: Waste Category: Disposal Method: Tons: Cat Decode: Method Decode: Facility County:	Not reported AZC950823111 Not reported Asbestos containing v Landfill Or Surface Im	CA 931013120	Τo	
F60 East < 1/8 0.115 mi. 605 ft.	SILVERNALE JOHN D 1801 OCEAN PARK BL SANTA MONICA, CA Site 4 of 7 in cluster F	VD		EDR Hist Auto	1009019475 N/A
Relative: Higher	EDR Hist Auto				
Actual: 143 ft.	Year: Name: 1948 SMITH W V 1948 SMITH W V 1954 SILVERNAI 1954 SILVERNAI 1969 BERNARD	V _E JOHN D	Type: GASOLINE AND OIL SERVIC GASOLINE AND OIL SERVIC GASOLINE STATIONS GASOLINE STATIONS Gasoline Service Stations		
F61 East < 1/8 0.115 mi. 605 ft.	1801 OCEAN PARK BLV SANTA MONICA, CA Site 5 of 7 in cluster F	/D.		CA CHMIRS	S106398368 N/A
Relative: Higher	CHMIRS: OES Incident Numb OES notification:	er:	3-4569 09/05/2003		
Actual: 143 ft.	OES Notification. OES Date: OES Time: Date Completed: Property Use: Agency Id Number: Agency Incident Nu Time Notified: Time Completed:	mber:	Not reported Not reported Not reported Not reported Not reported Not reported Not reported Not reported		

Not reported

Database(s)

EDR ID Number EPA ID Number

S106398368

(Continued)

Site

Surrounding Area: Estimated Temperature: Property Management: More Than Two Substances Involved?: Resp Agncy Personel # Of Decontaminated: Responding Agency Personel # Of Injuries: Responding Agency Personel # Of Fatalities: Others Number Of Decontaminated: Others Number Of Injuries: Others Number Of Fatalities: Vehicle Make/year: Vehicle License Number: Vehicle State: Vehicle Id Number: CA DOT PUC/ICC Number: Company Name: Reporting Officer Name/ID: Report Date: Facility Telephone: Waterway Involved: Waterway: Spill Site: Cleanup By: Containment: What Happened: Type: Measure: Other: Date/Time: Year: Agency: Incident Date: Admin Agency: Amount: Contained: Site Type: E Date: Substance: Gallons: Unknown: Substance #2: Substance #3: Evacuations: Number of Injuries: Number of Fatalities: #1 Pipeline: #2 Pipeline: #3 Pipeline: #1 Vessel >= 300 Tons: #2 Vessel >= 300 Tons: #3 Vessel >= 300 Tons: Evacs: Injuries: Fatals: Comments: Description:

Not reported No Not reported Not reported Unknown Not reported Not reported Not reported Not reported Not reported Not reported 2003 NRC 9/5/200312:00:00 AM City of Santa Monica Not reported Yes Other Not reported Natural Gas 0.000000 0 Not reported Not reported 0 0 0 Not reported Via NRC report, materials released from a 3/4" pipeline, due to third party damage.

Map ID		MAP FINDINGS		
Direction Distance				EDR ID Number
Elevation	Site		Database(s)	EPA ID Number
F62 Foot	1801 OCEAN PARK BLV		ERNS	2003656030 N/A
East < 1/8	SAN MONICA, CA			N/A
0.115 mi.				
605 ft.	Site 6 of 7 in cluster F			
Relative:	<u>C</u>	lick this hyperlink while viewing on your computer to access		
Higher	a	dditional ERNS detail in the EDR Site Report.		
Actual: 143 ft.				
H63		U USD - ROGERS ELEMENTARY	CA HAZNET	S113155214
SW < 1/8	2401 14TH ST SANTA MONICA, CA 90	405		N/A
0.120 mi.				
631 ft.	Site 1 of 2 in cluster H			
Relative:	HAZNET:	0440455044		
Lower	envid: Year:	S113155214 2009		
Actual:	GEPAID:	CAL000340116		
138 ft.	Contact:	TERRY KAMIBAYASHI		
	Telephone: Mailing Name:	3104508338 Not reported		
	Mailing Address:	1651 16TH ST		
	Mailing City,St,Zip:	SANTA MONICA, CA 904043801		
	Gen County: TSD EPA ID:	Not reported CAD028409019		
	TSD County:	Not reported		
	Waste Category:	Other organic solids		
	Disposal Method:	Storage, Bulking, And/Or Transfer Off SiteNo Treatment/Reovery (H010-H129) Or (H131-H135)		
	Tons:	0.0475		
	Cat Decode:	Not reported Not reported		
	Method Decode: Facility County:	Los Angeles		
	, ,	ů,		
H64		U USD/ROGERS ELEM SCH	CA HAZNET	S112848708
SW < 1/8	2401 FOURTEENTH ST SANTA MONICA, CA 90	405		N/A
0.120 mi.	•••••••••••••••••••••••••••••••••••••••			
631 ft.	Site 2 of 2 in cluster H			
Relative:	HAZNET:	0440040700		
Lower	envid: Year:	S112848708 1994		
Actual:	GEPAID:	CAC000869880		
138 ft.	Contact:	SANTA MONICA-MALIBU USD		
	Telephone: Mailing Name:	000000000 Not reported		
	Mailing Address:	SANTA MONICA-MALIBU USD		
	Mailing City,St,Zip:	SANTA MONICA, CA 904040000		
	Gen County: TSD EPA ID:	Not reported CAD067786749		
	TSD County:	Not reported		
	Waste Category:	Asbestos containing waste		
	Disposal Method: Tons:	Disposal, Land Fill 1.0535		
	Cat Decode:	Not reported		
	Method Decode:	Not reported		
	Facility County:	Los Angeles		

E65 NW 1/8-1/4 0.126 mi. 667 ft.	SANTA MONICA COL 2121 16TH & PEARL STS SANTA MONICA, CA 90405 Site 7 of 7 in cluster E		CA EMI	S106838954 N/A
Relative: Lower Actual: 142 ft.	EMI: Year: County Code: Air Basin: Facility ID: Air District Name: SIC Code: Air District Name: Community Health Air Pollution Info System: Consolidated Emission Reporting Rule: Total Organic Hydrocarbon Gases Tons/Yr: Reactive Organic Gases Tons/Yr: Reactive Organic Gases Tons/Yr: Carbon Monoxide Emissions Tons/Yr: NOX - Oxides of Nitrogen Tons/Yr: SOX - Oxides of Sulphur Tons/Yr: Particulate Matter Tons/Yr: Part. Matter 10 Micrometers and Smllr Tons/Y	1987 19 SC 12891 SC 8221 SOUTH COAST AQMD Not reported Not reported 1 1 0 0 0 0		

F66 GWENDOLYN SIMMONS

East 1811 OCEAN PARK BLVD

1/8-1/4 SANTA MONICA, CA 90405

0.133 mi. 701 ft. Site 7 of 7 in cluster F

Relative:	HAZNET:	
Higher	envid:	S117286237
	Year:	2013
Actual:	GEPAID:	CAC002721867
143 ft.	Contact:	LATHON HOWELL
	Telephone:	3232948310
	Mailing Name:	Not reported
	Mailing Address:	33 LANE CT
	Mailing City,St,Zip:	OAKLAND, CA 946113153
	Gen County:	Los Angeles
	TSD EPA ID:	AZC950823111
	TSD County:	99
	Waste Category:	Not reported
	Disposal Method:	Landfill Or Surface Impoundment That Will Be Closed As Landfill(To
		Include On-Site Treatment And/Or Stabilization)
	Tons:	0.8
	Cat Decode:	Not reported
	Method Decode:	Not reported
	Facility County:	Not reported

CA HAZNET S117286237 N/A

Database(s)

167	JOSHUA ADANDE		CA HAZNET	S118224312
WNW 1/8-1/4	1411 PACIFIC ST SANTA MONICA, CA 90	405		N/A
0.134 mi.	SANTA MONICA, CA 30	405		
705 ft.	Site 1 of 2 in cluster I			
Relative:	HAZNET:			
Lower	envid:	S118224312		
A	Year:	2014		
Actual: 139 ft.	GEPAID:	CAC002788950		
100 10.	Contact: Telephone:	JOSHUA ADANDE 3109026997		
	Mailing Name:	Not reported		
	Mailing Address:	1411 PACIFIC ST		
	Mailing City,St,Zip:	SANTA MONICA, CA 904051617		
	Gen County:	Los Angeles		
	TSD EPA ID:	CAD028409019		
	TSD County:	Los Angeles		
	Waste Category:	Other inorganic solid waste		
	Disposal Method:	Storage, Bulking, And/Or Transfer Off SiteNo Treatment/Reovery		
	_	(H010-H129) Or (H131-H135)		
	Tons:	0.075		
	Cat Decode: Method Decode:	Not reported		
	Facility County:	Not reported Los Angeles		
	Facility County.	Los Angeles		
68	ANA AND WILLIAM GRE	ENBURG	CA HAZNET	S117298738
West	1344 PEARL ST		CA HAZNET	S117298738 N/A
West 1/8-1/4			CA HAZNET	
West 1/8-1/4 0.147 mi.	1344 PEARL ST		CA HAZNET	
West 1/8-1/4 0.147 mi. 774 ft.	1344 PEARL ST SANTA MONICA, CA 90		CA HAZNET	
West 1/8-1/4 0.147 mi. 774 ft. Relative:	1344 PEARL ST SANTA MONICA, CA 90 HAZNET:	405	CA HAZNET	
West 1/8-1/4 0.147 mi. 774 ft.	1344 PEARL ST SANTA MONICA, CA 90 HAZNET: envid:	9 405 S117298738	CA HAZNET	
West 1/8-1/4 0.147 mi. 774 ft. Relative:	1344 PEARL ST SANTA MONICA, CA 90 HAZNET: envid: Year:	405 S117298738 2013	CA HAZNET	
West 1/8-1/4 0.147 mi. 774 ft. Relative: Lower	1344 PEARL ST SANTA MONICA, CA 90 HAZNET: envid:	9 405 S117298738	CA HAZNET	
West 1/8-1/4 0.147 mi. 774 ft. Relative: Lower Actual:	1344 PEARL ST SANTA MONICA, CA 90 HAZNET: envid: Year: GEPAID:	405 S117298738 2013 CAC002740609	CA HAZNET	
West 1/8-1/4 0.147 mi. 774 ft. Relative: Lower Actual:	1344 PEARL ST SANTA MONICA, CA 90 HAZNET: envid: Year: GEPAID: Contact:	\$117298738 2013 CAC002740609 JOHN DUHON	CA HAZNET	
West 1/8-1/4 0.147 mi. 774 ft. Relative: Lower Actual:	1344 PEARL ST SANTA MONICA, CA 90 HAZNET: envid: Year: GEPAID: Contact: Telephone:	\$117298738 2013 CAC002740609 JOHN DUHON 3102183004	CA HAZNET	
West 1/8-1/4 0.147 mi. 774 ft. Relative: Lower Actual:	1344 PEARL ST SANTA MONICA, CA 90 HAZNET: envid: Year: GEPAID: Contact: Telephone: Mailing Name:	\$117298738 2013 CAC002740609 JOHN DUHON 3102183004 Not reported	CA HAZNET	
West 1/8-1/4 0.147 mi. 774 ft. Relative: Lower Actual:	1344 PEARL ST SANTA MONICA, CA 90 HAZNET: envid: Year: GEPAID: Contact: Telephone: Mailing Name: Mailing Address: Mailing Address: Mailing City,St,Zip: Gen County:	S117298738 2013 CAC002740609 JOHN DUHON 3102183004 Not reported 1344 PEARL ST SANTA MONICA, CA 904052606 Los Angeles	CA HAZNET	
West 1/8-1/4 0.147 mi. 774 ft. Relative: Lower Actual:	1344 PEARL ST SANTA MONICA, CA 90 HAZNET: envid: Year: GEPAID: Contact: Telephone: Mailing Name: Mailing Address: Mailing Address: Mailing City,St,Zip: Gen County: TSD EPA ID:	\$117298738 2013 CAC002740609 JOHN DUHON 3102183004 Not reported 1344 PEARL ST SANTA MONICA, CA 904052606 Los Angeles CAD009007626	CA HAZNET	
West 1/8-1/4 0.147 mi. 774 ft. Relative: Lower Actual:	1344 PEARL ST SANTA MONICA, CA 90 HAZNET: envid: Year: GEPAID: Contact: Telephone: Mailing Name: Mailing Address: Mailing Address: Mailing City,St,Zip: Gen County: TSD EPA ID: TSD County:	S117298738 2013 CAC002740609 JOHN DUHON 3102183004 Not reported 1344 PEARL ST SANTA MONICA, CA 904052606 Los Angeles CAD009007626 Los Angeles	CA HAZNET	
West 1/8-1/4 0.147 mi. 774 ft. Relative: Lower Actual:	1344 PEARL ST SANTA MONICA, CA 90 HAZNET: envid: Year: GEPAID: Contact: Telephone: Mailing Name: Mailing Name: Mailing Address: Mailing Address: Mailing City,St,Zip: Gen County: TSD EPA ID: TSD County: Waste Category:	S117298738 2013 CAC002740609 JOHN DUHON 3102183004 Not reported 1344 PEARL ST SANTA MONICA, CA 904052606 Los Angeles CAD009007626 Los Angeles Not reported		
West 1/8-1/4 0.147 mi. 774 ft. Relative: Lower Actual:	1344 PEARL ST SANTA MONICA, CA 90 HAZNET: envid: Year: GEPAID: Contact: Telephone: Mailing Name: Mailing Address: Mailing Address: Mailing City,St,Zip: Gen County: TSD EPA ID: TSD County:	S117298738 2013 CAC002740609 JOHN DUHON 3102183004 Not reported 1344 PEARL ST SANTA MONICA, CA 904052606 Los Angeles CAD009007626 Los Angeles Not reported Landfill Or Surface Impoundment That Will Be Closed As Landfill(To		
West 1/8-1/4 0.147 mi. 774 ft. Relative: Lower Actual:	1344 PEARL ST SANTA MONICA, CA 90 HAZNET: envid: Year: GEPAID: Contact: Telephone: Mailing Name: Mailing Address: Mailing Address: Mailing City,St,Zip: Gen County: TSD EPA ID: TSD County: Waste Category: Disposal Method:	S117298738 2013 CAC002740609 JOHN DUHON 3102183004 Not reported 1344 PEARL ST SANTA MONICA, CA 904052606 Los Angeles CAD009007626 Los Angeles Not reported Landfill Or Surface Impoundment That Will Be Closed As Landfill(To Include On-Site Treatment And/Or Stabilization)		
West 1/8-1/4 0.147 mi. 774 ft. Relative: Lower Actual:	1344 PEARL ST SANTA MONICA, CA 90 HAZNET: envid: Year: GEPAID: Contact: Telephone: Mailing Name: Mailing Address: Mailing Address: Mailing City,St,Zip: Gen County: TSD EPA ID: TSD County: Waste Category: Disposal Method: Tons:	S117298738 2013 CAC002740609 JOHN DUHON 3102183004 Not reported 1344 PEARL ST SANTA MONICA, CA 904052606 Los Angeles CAD009007626 Los Angeles Not reported Landfill Or Surface Impoundment That Will Be Closed As Landfill(To Include On-Site Treatment And/Or Stabilization) 0.4		
West 1/8-1/4 0.147 mi. 774 ft. Relative: Lower Actual:	1344 PEARL ST SANTA MONICA, CA 90 HAZNET: envid: Year: GEPAID: Contact: Telephone: Mailing Name: Mailing Address: Mailing Address: Mailing City,St,Zip: Gen County: TSD EPA ID: TSD County: Waste Category: Disposal Method:	S117298738 2013 CAC002740609 JOHN DUHON 3102183004 Not reported 1344 PEARL ST SANTA MONICA, CA 904052606 Los Angeles CAD009007626 Los Angeles Not reported Landfill Or Surface Impoundment That Will Be Closed As Landfill(To Include On-Site Treatment And/Or Stabilization) 0.4 Not reported		
West 1/8-1/4 0.147 mi. 774 ft. Relative: Lower Actual:	1344 PEARL ST SANTA MONICA, CA 90 HAZNET: envid: Year: GEPAID: Contact: Telephone: Mailing Name: Mailing Address: Mailing Address: Mailing City,St,Zip: Gen County: TSD EPA ID: TSD County: Waste Category: Disposal Method: Tons: Cat Decode:	S117298738 2013 CAC002740609 JOHN DUHON 3102183004 Not reported 1344 PEARL ST SANTA MONICA, CA 904052606 Los Angeles CAD009007626 Los Angeles Not reported Landfill Or Surface Impoundment That Will Be Closed As Landfill(To Include On-Site Treatment And/Or Stabilization) 0.4		

Map ID	N	IAP FINDINGS		
Direction Distance	4			EDR ID Number
Elevation	Site		Database(s)	EPA ID Number
J69	CASEY WHITE	EDB	Hist Cleaner	1018913998
ENE	2450 20TH ST	EDF	Thist Cleaner	N/A
1/8-1/4	SANTA MONICA, CA 90405			
0.155 mi.				
818 ft.	Site 1 of 2 in cluster J			
Relative: Higher	EDR Hist Cleaner			
-	Year: Name:	Туре:		
Actual: 145 ft.	1992 CASEY WHITE	Carpet And Upholstery Cleaning		
	4524 CDANT STREET		CA CHMIRS	S109036401
WNW 1/8-1/4	1524 GRANT STREET SANTA MONICA, CA 90403			N/A
0.155 mi.				
819 ft.	Site 2 of 2 in cluster I			
Relative:	CHMIRS:			
Lower	OES Incident Number:	7-4249		
	OES notification:	07/16/2007		
Actual: 140 ft.	OES Date: OES Time:	Not reported		
14010	Date Completed:	Not reported Not reported		
	Property Use:	Not reported		
	Agency Id Number:	Not reported		
	Agency Incident Number:	Not reported		
	Time Notified: Time Completed:	Not reported Not reported		
	Surrounding Area:	Not reported		
	Estimated Temperature:	Not reported		
	Property Management:	Not reported		
	More Than Two Substances Involved?:	Not reported		
	Resp Agncy Personel # Of Decontaminated: Responding Agency Personel # Of Injuries:	Not reported Not reported		
	Responding Agency Personel # Of Fatalities:	•		
	Others Number Of Decontaminated:	Not reported		
	Others Number Of Injuries:	Not reported		
	Others Number Of Fatalities:	Not reported		
	Vehicle Make/year: Vehicle License Number:	Not reported Not reported		
	Vehicle State:	Not reported		
	Vehicle Id Number:	Not reported		
	CA DOT PUC/ICC Number:	Not reported		
	Company Name: Reporting Officer Name/ID:	Not reported Not reported		
	Report Date:	Not reported		
	Facility Telephone:	Not reported		
	Waterway Involved:	Not reported		
	Waterway:	Not reported		
	Spill Site: Cleanup By:	Not reported Reporting Party		
	Containment:	Not reported		
	What Happened:	Not reported		
	Туре:	Not reported		
	Measure:	Not reported		
	Other: Date/Time:	Not reported Not reported		
	Year:	2007		
	Agency:	Water Resources Protection Program		
	Incident Date:	7/16/2007 12:00:00 AM		

Database(s)

EDR ID Number EPA ID Number

S109036401

(Continued)

Site

Admin Agency: Amount: Contained: Site Type: E Date: Substance: Gallons: Unknown: Substance #2: Substance #3: Evacuations: Number of Injuries: Number of Fatalities: #1 Pipeline: #2 Pipeline: #3 Pipeline: #1 Vessel >= 300 Tons: #2 Vessel >= 300 Tons: #3 Vessel >= 300 Tons: Evacs: Injuries: Fatals: Comments: Description:

City of Santa Monica Not reported Yes Residence Not reported **Raw Sewage** 75 0 Not reported Not reported 0 0 0 Not reported Caller states sewer blockage on private property resulted in release of substance. Substance entered a storm drain catch basin. Substance is contained in the storm drain. Storm drain is in dry conditions so there is no flow.

71 GUNDLACH, NANCY SE 1644 HILL ST 1/8-1/4 SANTA MONICA, CA 90405 0.157 mi.

831 ft.

HAZNET: **Relative:** Lower envid: S118915130 2015 Year: Actual: CAC002809241 GEPAID: 134 ft. GUNDLACH, NANCY Contact: Telephone: 3107795793 Mailing Name: Not reported Mailing Address: 1644 HILL ST Mailing City, St, Zip: SANTA MONICA, CA 904054842 Gen County: Los Angeles TSD EPA ID: AZC950823111 TSD County: 99 Waste Category: Asbestos containing waste **Disposal Method:** Landfill Or Surface Impoundment That Will Be Closed As Landfill(To Include On-Site Treatment And/Or Stabilization) Tons: 0.23 Cat Decode: Asbestos containing waste Landfill Or Surface Impoundment That Will Be Closed As Landfill(To Method Decode: Include On-Site Treatment And/Or Stabilization)

Los Angeles

Facility County:

CA HAZNET S118915130 N/A

Database(s)

K72 West 1/8-1/4 0.169 mi.	MARTIN EICHHOLZ 1344 PACIFIC ST SANTA MONICA, CA 90		IAZNET	S117281974 N/A
894 ft.	Site 1 of 2 in cluster K			
894 ft. Relative: Lower Actual: 137 ft.	Site 1 of 2 in cluster K HAZNET: envid: Year: GEPAID: Contact: Telephone: Mailing Name: Mailing Address: Mailing City,St,Zip: Gen County: TSD EPA ID: TSD County: Waste Category: Disposal Method: Tons: Cat Decode: Method Decode: Facility County:	S117281974 2013 CAC002715832 MARTIN EICHHOLZ 3109135698 Not reported 1344 PACIFIC ST SANTA MONICA, CA 904051515 Los Angeles AZC950823111 99 Not reported Landfill Or Surface Impoundment That Will Be Closed As Landfill(To Include On-Site Treatment And/Or Stabilization) 0.4 Not reported Not reported Not reported Not reported		
L73 ESE 1/8-1/4 0.172 mi. 907 ft. Relative: Lower Actual: 136 ft.	WALL TO WALL PROPE 1722 HILL ST SANTA MONICA, CA 90 Site 1 of 2 in cluster L HAZNET: envid: Year: GEPAID: Contact: Telephone: Mailing Name: Mailing Address: Mailing Address: Mailing City,St,Zip: Gen County: TSD EPA ID: TSD County: Waste Category: Disposal Method:	S118202346 2014 CAC002761295 BRIAN POTKIN 8186258010 Not reported 1758 LINCOLN BLVD, SANTA MONICA, CA 90404 Los Angeles AZC950823111 99 Asbestos containing waste Landfill Or Surface Impoundment That Will Be Closed As Landfill(To Include On-Site Treatment And/Or Stabilization)	IAZNET	S118202346 N/A
	Tons: Cat Decode: Method Decode: Facility County:	1.6 Not reported Los Angeles		

Database(s)

J74 ENE 1/8-1/4 0.180 mi.	ALVIN WOLK 2451 20TH ST APT 4 SANTA MONICA, CA 90	1405	CA HAZNET	S112987075 N/A
949 ft.	Site 2 of 2 in cluster J			
Relative: Higher Actual: 146 ft.	HAZNET: envid: Year: GEPAID: Contact: Telephone: Mailing Name: Mailing Address: Mailing City,St,Zip: Gen County: TSD EPA ID: TSD County: Waste Category: Disposal Method: Tons: Cat Decode: Method Decode: Facility County: envid: Year: GEPAID: Contact: Telephone: Mailing Name: Mailing Name: Mailing Address: Mailing Address: Mailing City,St,Zip: Gen County: TSD EPA ID: TSD County: Waste Category: Disposal Method: Tons: Cat Decode: Mailing Address: Mailing Address:	S112987075 2011 CAC002667699 ALVIN WOLK 9163968405 Not reported 1718 SAN REMO DR PACIFIC PALISADES, CA 902722743 Not reported AZC950823111 Not reported AzS950823111 Not reported Asbestos containing waste Landfill Or Surface Impoundment That Will Be Closed As Landfill(Include On-Site Treatment And/Or Stabilization) 2.4 Not reported Not reported Los Angeles S112987075 2011 CAC002667699 ALVIN WOLK 9163968405 Not reported 1718 SAN REMO DR PACIFIC PALISADES, CA 902722743 Not reported AZC950823111 Not reported AZC950823111 Not reported ASbestos containing waste Landfill Or Surface Impoundment That Will Be Closed As Landfill(Include On-Site Treatment And/Or Stabilization) 2.4 Not reported Not reported N		
75 NW 1/8-1/4 0.180 mi. 950 ft. Relative: Lower Actual: 141 ft.	SANTA MONICA COLLE 2121 16TH ST SANTA MONICA, CA 90 HIST UST: File Number: URL: Region: Facility ID: Facility Type: Other Type: Contact Name: Telephone:		CA HIST UST CA CHMIRS	U001564019 N/A
			TC 404	5028 2a Daga

Database(s)

EDR ID Number EPA ID Number

SANTA MONICA COLLEGE (Continued)

Owner Name:	SANTA MONICA COMMUNITY COLLEGE
Owner Address:	1900 PICO BLVD.
Owner City,St,Zip:	SANTA MONICA, CA 90405
Total Tanks:	0002
Tank Num:	001
Container Num:	I
Year Installed:	1980
Tank Capacity:	00005000
Tank Used for:	PRODUCT
Type of Fuel:	REGULAR
Container Construction Thickness:	1/4"
Leak Detection:	Stock Inventor
Tank Num:	002
Container Num:	II
Year Installed:	1980
Tank Capacity:	00005000
Tank Used for:	PRODUCT
Type of Fuel:	UNLEADED
Container Construction Thickness:	1/4"
Leak Detection:	Stock Inventor
Click here for Geo Tracker PDF: CHMIRS: OES Incident Number: OES notification: OES Date: OES Time: Date Completed: Property Use: Agency Id Number: Agency Incident Number: Time Notified: Time Completed: Surrounding Area: Estimated Temperature: Property Management: More Than Two Substances Involve Resp Agncy Personel # Of Decontai Responding Agency Personel # Of I Responding Agency Personel # Of I Responding Agency Personel # Of F Others Number Of Injuries: Others Number Of Injuries: Vehicle Make/year: Vehicle License Number: Vehicle State: Vehicle Id Number: CA DOT PUC/ICC Number: Company Name: Reporting Officer Name/ID: Report Date:	minated: Not reported njuries: Not reported Fatalities: Not reported
Facility Telephone:	Not reported
Waterway Involved:	No
Waterway:	Not reported

U001564019

Database(s)

EDR ID Number EPA ID Number

SANTA MONICA COLLEGE (Continued)

Spill Site: Cleanup By: Containment: What Happened: Type: Measure: Other: Date/Time: Year: Agency: Incident Date: Admin Agency: Amount: Contained: Site Type: E Date: Substance: Quantity Released: Unknown: Substance #2: Substance #3: Evacuations: Number of Injuries: Number of Fatalities: #1 Pipeline: #2 Pipeline: #3 Pipeline: #1 Vessel >= 300 Tons: #2 Vessel >= 300 Tons: #3 Vessel >= 300 Tons: Evacs: Injuries: Fatals: Comments: Description:

School **Responsible Party** Not reported Not reported Not reported Gal(s) Not reported 830 2012 City of Santa Monica 3/19/2012 City of Santa Monica Not reported Yes Not reported Not reported Raw Sewage 100 Not reported Caller states a debris blockage on a private sewer lateral line resulted in the release of substance out of a clean out on private property. All of the release was cleaned up and recovered.

M76 East 1/8-1/4 0.181 mi. 954 ft.	1814 OAK S	NICA, CA 90405	EDR Hist Cleaner	1018833557 N/A
Relative:	EDR Hist	Cleaner		
Lower	Year:	Name:	Type:	
Actual:	1992	SUPERIOR CARPET ENTERPRISES	Carpet And Upholstery Cleaning Plants	
141 ft.	1993	SUPERIOR CARPET ENTERPRISES	Carpet And Upholstery Cleaning Plants	
	1994	SUPERIOR CARPET ENTERPRISES	Carpet And Upholstery Cleaning Plants	
	1995	SUPERIOR CARPET ENTERPRISES	Carpet And Upholstery Cleaning Plants	
	1996	SUPERIOR CARPET ENTERPRISES	Carpet And Upholstery Cleaning Plants	

U001564019

Map ID Direction Distance Elevation Site MAP FINDINGS

Database(s)

_				
L77	DANA WEISER		CA HAZNET	S117306019
ESE 1/8-1/4	1742 HILL ST SANTA MONICA, CA 90	405		N/A
0.191 mi.				
1008 ft.	Site 2 of 2 in cluster L			
Relative:	HAZNET:			
Lower	envid:	S117306019		
Actual:	Year:	2013		
137 ft.	GEPAID: Contact:	CAC002751000 DANA WEISER		
	Telephone:	3102666836		
	Mailing Name:	Not reported		
	Mailing Address:	1742 HILL ST		
	Mailing City,St,Zip:	SANTA MONICA, CA 904054838		
	Gen County:	Los Angeles		
	TSD EPA ID:	CAD009007626		
	TSD County:	Los Angeles		
	Waste Category:	Not reported		
	Disposal Method:	Landfill Or Surface Impoundment That Will Be Closed As Landfill(To Include On-Site Treatment And/Or Stabilization))	
	Tons:	1.2		
	Cat Decode:	Not reported		
	Method Decode:	Not reported		
	Facility County:	Not reported		
78 SSE 1/8-1/4 0.201 mi. 1059 ft.	JOHN WASSON 1609 ASHLAND AVE. SANTA MONICA, CA 90		CA HAZNET	S118224007 N/A
1059 11.				
Relative:	HAZNET: envid:	S118224007		
Lower	Year:	2014		
Actual:	GEPAID:	CAC002788488		
118 ft.	Contact:	JOHN WASSON		
	Telephone:	3108041245		
	Mailing Name:	Not reported		
	Mailing Address:	1609 ASHLAND AVE.		
	Mailing City,St,Zip:	SANTA MONICA, CA 90405		
	Gen County:	Los Angeles		
	Gen County: TSD EPA ID:	Los Angeles AZC950823111		
	Gen County: TSD EPA ID: TSD County:	Los Angeles AZC950823111 99		
	Gen County: TSD EPA ID:	Los Angeles AZC950823111		
	Gen County: TSD EPA ID: TSD County: Waste Category:	Los Angeles AZC950823111 99 Asbestos containing waste	1	
	Gen County: TSD EPA ID: TSD County: Waste Category: Disposal Method: Tons:	Los Angeles AZC950823111 99 Asbestos containing waste Landfill Or Surface Impoundment That Will Be Closed As Landfill(To Include On-Site Treatment And/Or Stabilization) 0.46		
	Gen County: TSD EPA ID: TSD County: Waste Category: Disposal Method: Tons: Cat Decode:	Los Angeles AZC950823111 99 Asbestos containing waste Landfill Or Surface Impoundment That Will Be Closed As Landfill(To Include On-Site Treatment And/Or Stabilization) 0.46 Not reported		
	Gen County: TSD EPA ID: TSD County: Waste Category: Disposal Method: Tons:	Los Angeles AZC950823111 99 Asbestos containing waste Landfill Or Surface Impoundment That Will Be Closed As Landfill(To Include On-Site Treatment And/Or Stabilization) 0.46		

Database(s)

N79 West 1/8-1/4 0.203 mi.	ARLENE J VAILLANCOU 1315 PEARL ST SANTA MONICA, CA 90	JRT TR RAYES JANET TR 1405	CA HAZNET	S118914883 N/A
1071 ft.	Site 1 of 2 in cluster N			
Relative: Lower Actual: 137 ft.	HAZNET: envid: Year: GEPAID: Contact: Telephone: Mailing Name: Mailing Address: Mailing City,St,Zip: Gen County: TSD EPA ID: TSD County: Waste Category: Disposal Method: Tons: Cat Decode: Method Decode: Facility County:	S118914883 2015 CAC002808866 ARLENE J VAILLANCOURT TR RAYES JANE 3102831457 Not reported 1315 PEARL ST SANTA MONICA, CA 904052605 Los Angeles CAD009007626 Los Angeles Asbestos containing waste Landfill Or Surface Impoundment That Will Be Closed As Landfill(T Include On-Site Treatment And/Or Stabilization) 0.69 Asbestos containing waste Landfill Or Surface Impoundment That Will Be Closed As Landfill(T Include On-Site Treatment And/Or Stabilization) 0.69 Asbestos containing waste Landfill Or Surface Impoundment That Will Be Closed As Landfill(T Include On-Site Treatment And/Or Stabilization) Los Angeles		
O80 NNW 1/8-1/4 0.209 mi. 1103 ft.	SANTA MONICA COMM 1900 PICO BLVD SANTA MONICA, CA 90 Site 1 of 8 in cluster O		CA HAZNET	S113000393 N/A
Relative: Higher Actual: 149 ft.	HAZNET: envid: Year: GEPAID: Contact: Telephone: Mailing Name: Mailing Address: Mailing City,St,Zip: Gen County: TSD EPA ID: TSD County: Waste Category: Disposal Method: Tons: Cat Decode: Method Decode: Facility County: envid: Year: GEPAID: Contact: Telephone: Mailing Name: Mailing Address: Mailing Address: Mailing City,St,Zip:	S113000393 2015 CAD038735049 ADRIENE SMITH 3104344102 Not reported 1900 PICO BLVD SANTA MONICA, CA 904051628 Los Angeles NED981723513 99 Other organic solids IncinerationThermal Destruction Other Than Use As A Fuel 0.051 Other organic solids IncinerationThermal Destruction Other Than Use As A Fuel 0.051 Other organic solids IncinerationThermal Destruction Other Than Use As A Fuel Los Angeles S113000393 2015 CAD038735049 ADRIENE SMITH 3104344102 Not reported 1900 PICO BLVD SANTA MONICA, CA 904051628		

Database(s)

EDR ID Number EPA ID Number

SANTA MONICA COMMUNITY COLLEGE (Continued)

S113000393

Gen County:	Los Angeles
TSD EPA ID:	CAD044429835
-	Los Angeles
TSD County:	5
Waste Category:	Off-specification, aged or surplus organics
Disposal Method:	Storage, Bulking, And/Or Transfer Off SiteNo Treatment/Reovery (H010-H129) Or (H131-H135)
Tons:	0.003
Cat Decode:	Off-specification, aged or surplus organics
Method Decode:	Storage, Bulking, And/Or Transfer Off SiteNo Treatment/Reovery
	(H010-H129) Or (H131-H135)
Facility County:	Los Angeles
	J
envid:	S113000393
Year:	2015
GEPAID:	CAD038735049
Contact:	ADRIENE SMITH
Telephone:	3104344102
Mailing Name:	Not reported
Mailing Address:	1900 PICO BLVD
Mailing City,St,Zip:	SANTA MONICA, CA 904051628
Gen County:	Los Angeles
TSD EPA ID:	NED981723513
TSD County:	99
Waste Category:	Laboratory waste chemicals
Disposal Method:	Storage, Bulking, And/Or Transfer Off SiteNo Treatment/Reovery
Diopodal motiloa.	(H010-H129) Or (H131-H135)
Tons:	
Cat Decode:	Laboratory waste chemicals
Method Decode:	Storage, Bulking, And/Or Transfer Off SiteNo Treatment/Reovery
	(H010-H129) Or (H131-H135)
Facility County:	Los Angeles
envid:	
	S112000202
	S113000393
Year:	2015
Year: GEPAID:	2015 CAD038735049
Year: GEPAID: Contact:	2015 CAD038735049 ADRIENE SMITH
Year: GEPAID: Contact: Telephone:	2015 CAD038735049 ADRIENE SMITH 3104344102
Year: GEPAID: Contact:	2015 CAD038735049 ADRIENE SMITH
Year: GEPAID: Contact: Telephone:	2015 CAD038735049 ADRIENE SMITH 3104344102
Year: GEPAID: Contact: Telephone: Mailing Name:	2015 CAD038735049 ADRIENE SMITH 3104344102 Not reported
Year: GEPAID: Contact: Telephone: Mailing Name: Mailing Address:	2015 CAD038735049 ADRIENE SMITH 3104344102 Not reported 1900 PICO BLVD
Year: GEPAID: Contact: Telephone: Mailing Name: Mailing Address: Mailing City,St,Zip:	2015 CAD038735049 ADRIENE SMITH 3104344102 Not reported 1900 PICO BLVD SANTA MONICA, CA 904051628
Year: GEPAID: Contact: Telephone: Mailing Name: Mailing Address: Mailing City,St,Zip: Gen County: TSD EPA ID:	2015 CAD038735049 ADRIENE SMITH 3104344102 Not reported 1900 PICO BLVD SANTA MONICA, CA 904051628 Los Angeles
Year: GEPAID: Contact: Telephone: Mailing Name: Mailing Address: Mailing City,St,Zip: Gen County: TSD EPA ID: TSD County:	2015 CAD038735049 ADRIENE SMITH 3104344102 Not reported 1900 PICO BLVD SANTA MONICA, CA 904051628 Los Angeles TXD055141378 99
Year: GEPAID: Contact: Telephone: Mailing Name: Mailing Address: Mailing City,St,Zip: Gen County: TSD EPA ID: TSD County: Waste Category:	2015 CAD038735049 ADRIENE SMITH 3104344102 Not reported 1900 PICO BLVD SANTA MONICA, CA 904051628 Los Angeles TXD055141378 99 Biological waste other than sewage sludge
Year: GEPAID: Contact: Telephone: Mailing Name: Mailing Address: Mailing City,St,Zip: Gen County: TSD EPA ID: TSD County: Waste Category: Disposal Method:	2015 CAD038735049 ADRIENE SMITH 3104344102 Not reported 1900 PICO BLVD SANTA MONICA, CA 904051628 Los Angeles TXD055141378 99 Biological waste other than sewage sludge IncinerationThermal Destruction Other Than Use As A Fuel
Year: GEPAID: Contact: Telephone: Mailing Name: Mailing Address: Mailing City,St,Zip: Gen County: TSD EPA ID: TSD County: Waste Category: Disposal Method: Tons:	2015 CAD038735049 ADRIENE SMITH 3104344102 Not reported 1900 PICO BLVD SANTA MONICA, CA 904051628 Los Angeles TXD055141378 99 Biological waste other than sewage sludge IncinerationThermal Destruction Other Than Use As A Fuel 0.0125
Year: GEPAID: Contact: Telephone: Mailing Name: Mailing Address: Mailing City,St,Zip: Gen County: TSD EPA ID: TSD County: Waste Category: Disposal Method: Tons: Cat Decode:	2015 CAD038735049 ADRIENE SMITH 3104344102 Not reported 1900 PICO BLVD SANTA MONICA, CA 904051628 Los Angeles TXD055141378 99 Biological waste other than sewage sludge IncinerationThermal Destruction Other Than Use As A Fuel 0.0125 Biological waste other than sewage sludge
Year: GEPAID: Contact: Telephone: Mailing Name: Mailing Address: Mailing City,St,Zip: Gen County: TSD EPA ID: TSD County: Waste Category: Disposal Method: Tons: Cat Decode: Method Decode:	2015 CAD038735049 ADRIENE SMITH 3104344102 Not reported 1900 PICO BLVD SANTA MONICA, CA 904051628 Los Angeles TXD055141378 99 Biological waste other than sewage sludge IncinerationThermal Destruction Other Than Use As A Fuel 0.0125 Biological waste other than sewage sludge IncinerationThermal Destruction Other Than Use As A Fuel
Year: GEPAID: Contact: Telephone: Mailing Name: Mailing Address: Mailing City,St,Zip: Gen County: TSD EPA ID: TSD County: Waste Category: Disposal Method: Tons: Cat Decode:	2015 CAD038735049 ADRIENE SMITH 3104344102 Not reported 1900 PICO BLVD SANTA MONICA, CA 904051628 Los Angeles TXD055141378 99 Biological waste other than sewage sludge IncinerationThermal Destruction Other Than Use As A Fuel 0.0125 Biological waste other than sewage sludge
Year: GEPAID: Contact: Telephone: Mailing Name: Mailing Address: Mailing City,St,Zip: Gen County: TSD EPA ID: TSD County: Waste Category: Disposal Method: Tons: Cat Decode: Method Decode: Facility County:	2015 CAD038735049 ADRIENE SMITH 3104344102 Not reported 1900 PICO BLVD SANTA MONICA, CA 904051628 Los Angeles TXD055141378 99 Biological waste other than sewage sludge IncinerationThermal Destruction Other Than Use As A Fuel 0.0125 Biological waste other than sewage sludge IncinerationThermal Destruction Other Than Use As A Fuel Los Angeles
Year: GEPAID: Contact: Telephone: Mailing Name: Mailing Address: Mailing City,St,Zip: Gen County: TSD EPA ID: TSD County: Waste Category: Disposal Method: Tons: Cat Decode: Method Decode: Facility County: envid:	2015 CAD038735049 ADRIENE SMITH 3104344102 Not reported 1900 PICO BLVD SANTA MONICA, CA 904051628 Los Angeles TXD055141378 99 Biological waste other than sewage sludge IncinerationThermal Destruction Other Than Use As A Fuel 0.0125 Biological waste other than sewage sludge IncinerationThermal Destruction Other Than Use As A Fuel Los Angeles S113000393
Year: GEPAID: Contact: Telephone: Mailing Name: Mailing Address: Mailing City,St,Zip: Gen County: TSD EPA ID: TSD County: Waste Category: Disposal Method: Tons: Cat Decode: Method Decode: Facility County: Year:	2015 CAD038735049 ADRIENE SMITH 3104344102 Not reported 1900 PICO BLVD SANTA MONICA, CA 904051628 Los Angeles TXD055141378 99 Biological waste other than sewage sludge IncinerationThermal Destruction Other Than Use As A Fuel 0.0125 Biological waste other than sewage sludge IncinerationThermal Destruction Other Than Use As A Fuel Los Angeles S113000393 2015
Year: GEPAID: Contact: Telephone: Mailing Name: Mailing Address: Mailing City,St,Zip: Gen County: TSD EPA ID: TSD County: Waste Category: Disposal Method: Tons: Cat Decode: Method Decode: Facility County: envid:	2015 CAD038735049 ADRIENE SMITH 3104344102 Not reported 1900 PICO BLVD SANTA MONICA, CA 904051628 Los Angeles TXD055141378 99 Biological waste other than sewage sludge IncinerationThermal Destruction Other Than Use As A Fuel 0.0125 Biological waste other than sewage sludge IncinerationThermal Destruction Other Than Use As A Fuel Los Angeles S113000393
Year: GEPAID: Contact: Telephone: Mailing Name: Mailing Address: Mailing City,St,Zip: Gen County: TSD EPA ID: TSD County: Waste Category: Disposal Method: Tons: Cat Decode: Method Decode: Facility County: Year:	2015 CAD038735049 ADRIENE SMITH 3104344102 Not reported 1900 PICO BLVD SANTA MONICA, CA 904051628 Los Angeles TXD055141378 99 Biological waste other than sewage sludge IncinerationThermal Destruction Other Than Use As A Fuel 0.0125 Biological waste other than sewage sludge IncinerationThermal Destruction Other Than Use As A Fuel Los Angeles S113000393 2015
Year: GEPAID: Contact: Telephone: Mailing Name: Mailing Address: Mailing City,St,Zip: Gen County: TSD EPA ID: TSD County: Waste Category: Disposal Method: Tons: Cat Decode: Method Decode: Facility County: envid: Year: GEPAID:	2015 CAD038735049 ADRIENE SMITH 3104344102 Not reported 1900 PICO BLVD SANTA MONICA, CA 904051628 Los Angeles TXD055141378 99 Biological waste other than sewage sludge IncinerationThermal Destruction Other Than Use As A Fuel 0.0125 Biological waste other than sewage sludge IncinerationThermal Destruction Other Than Use As A Fuel Los Angeles S113000393 2015 CAD038735049
Year: GEPAID: Contact: Telephone: Mailing Name: Mailing Address: Mailing City,St,Zip: Gen County: TSD EPA ID: TSD County: Waste Category: Disposal Method: Tons: Cat Decode: Method Decode: Facility County: envid: Year: GEPAID: Contact:	2015 CAD038735049 ADRIENE SMITH 3104344102 Not reported 1900 PICO BLVD SANTA MONICA, CA 904051628 Los Angeles TXD055141378 99 Biological waste other than sewage sludge IncinerationThermal Destruction Other Than Use As A Fuel 0.0125 Biological waste other than sewage sludge IncinerationThermal Destruction Other Than Use As A Fuel Los Angeles S113000393 2015 CAD038735049 ADRIENE SMITH
Year: GEPAID: Contact: Telephone: Mailing Name: Mailing Address: Mailing City,St,Zip: Gen County: TSD EPA ID: TSD County: Waste Category: Disposal Method: Tons: Cat Decode: Method Decode: Facility County: envid: Year: GEPAID: Contact: Telephone:	2015 CAD038735049 ADRIENE SMITH 3104344102 Not reported 1900 PICO BLVD SANTA MONICA, CA 904051628 Los Angeles TXD055141378 99 Biological waste other than sewage sludge IncinerationThermal Destruction Other Than Use As A Fuel 0.0125 Biological waste other than sewage sludge IncinerationThermal Destruction Other Than Use As A Fuel Los Angeles S113000393 2015 CAD038735049 ADRIENE SMITH 3104344102

Map ID		MAP FINDINGS		
Direction Distance Elevation	Site		Database(s)	EDR ID Number EPA ID Number
	SANTA MONICA COMMUNITY COLLE	GF (Continued)		S113000393
	Mailing City,St,Zip:SANTA MONGen County:Los AngelesTSD EPA ID:TXD0551413TSD County:99Waste Category:Laboratory wDisposal Method:Incineration-Tons:0.05Cat Decode:Laboratory w	IICA, CA 904051628		
		ink while viewing on your computer to access A_HAZNET: record(s) in the EDR Site Report.		
O81 NNW 1/8-1/4 0.209 mi. 1103 ft.	SANTA MONICA COMMUNITY COLLE 1900 PICO BLVD. SANTA MONICA, CA 90405 Site 2 of 8 in cluster O	GE DISTRICT	RCRA-LQG FINDS	1007198815 CAD038735049
Relative:	RCRA-LQG:			
Higher	Date form received by agency:03/ Facility name: SA	01/1996 NTA MONICA COMMUNITY COLLEGE DISTRICT		
Actual: 149 ft.	Facility address: 190	10 PICO BLVD. NTA MONICA, CA 904051628		
	EPA ID: CA	D038735049		
		YLLIS AYERS reported		
		reported		
	Contact country: US Contact telephone: (31	0) 450-5150		
	Contact email: Not	reported		
	EPA Region: 09 Classification: Lar	ge Quantity Generator		
		ndler: generates 1,000 kg or more of hazardous waste	during any	
		endar month; or generates more than 1 kg of acutely h		
		ing any calendar month; or generates more than 100 k idue or contaminated soil, waste or other debris resulti		
		anup of a spill, into or on any land or water, of acutely		
		ste during any calendar month; or generates 1 kg or le ardous waste during any calendar month, and accume		1
	kg	of acutely hazardous waste at any time; or generates	00 kg or less	
		ny residue or contaminated soil, waste or other debris n the cleanup of a spill, into or on any land or water, of	-	
	haz	ardous waste during any calendar month, and accume) kg of that material at any time	•	
	Handler Activities Summary:			
	U.S. importer of hazardous waste: Mixed waste (haz. and radioactive			
	Recycler of hazardous waste:	No		
	Transporter of hazardous waste:	No		
	Treater, storer or disposer of HW: Underground injection activity:	No No		
	On-site burner exemption:	No		
	Furnace exemption: Used oil fuel burner:	No No		

Map ID Direction		MAP FINDINGS		
Distance Elevation	Site		Database(s)	EDR ID Number EPA ID Number
	SANTA MONICA COMMUNITY COL		1007198815	
	Used oil processor:	No		
	User oil refiner:	No		
	Used oil fuel marketer to burner			
	Used oil Specification marketer			
	Used oil transfer facility:	No		
	Used oil transporter:	No		
	Historical Generators:			
	Date form received by agency:	03/24/1994		
		SANTA MONICA COMMUNITY COLLEGE DISTRICT		
	Classification:	Large Quantity Generator		
	Date form received by agency:02/06/1992			
	Site name:	SANTA MONICA COMMUNITY		
	Classification:	Large Quantity Generator		
	Violation Status:	No violations found		
	FINDS:			
	Registry ID:	110055671839		
	Environmental Interest/Information System STATE MASTER			
		perlink while viewing on your computer to access FINDS: record(s) in the EDR Site Report.		

NNW 1/8-1/4 0.209 mi.	1900 PICO BLVD SANTA MONICA, CA	-		
1103 ft.	Site 3 of 8 in cluster O			
Relative: Higher	RGA LUST: 20	012	SANTA MONICA COLLEGE	1900 PICO BLVD
	20	011	SANTA MONICA COLLEGE	1900 PICO BLVD
Actual:	20	010	SANTA MONICA COLLEGE	1900 PICO BLVD
149 ft.	20	009	SANTA MONICA COLLEGE	1900 PICO BLVD
	20	208	SANTA MONICA COLLEGE	1900 PICO BLVD
	20	007	SANTA MONICA COLLEGE	1900 PICO BLVD
	20	006	SANTA MONICA COLLEGE	1900 PICO BLVD
	20	005	SANTA MONICA COLLEGE	1900 PICO BLVD
	20	003	SANTA MONICA COLLEGE	1900 PICO BLVD
	20	002	SANTA MONICA COLLEGE	1900 PICO BLVD
	20	001	SANTA MONICA COLLEGE	1900 PICO BLVD
	20	000	SANTA MONICA COLLEGE	1900 PICO BLVD
	19	998	SANTA MONICA COLLEGE	1900 PICO BLVD
	19	997	SANTA MONICA COLLEGE	1900 PICO BLVD
	19	996	SANTA MONICA COLLEGE	1900 PICO BLVD
	19	995	SANTA MONICA COLLEGE	1900 PICO BLVD
	19	994	SANTA MONICA COLLEGE	1900 PICO BLVD
	19	993	SANTA MONICA COLLEGE	1900 PICO BLVD

SANTA MONICA COLLEGE

082

CA RGA LUST S114682629 N/A

Database(s)

EDR ID Number EPA ID Number

083 NNW 1/8-1/4 0.209 mi. 1103 ft. Relative: Higher	SANTA MONICA COLLEGE H 1900 PICO BLVD SANTA MONICA, CA 90405 Site 4 of 8 in cluster O	EALTH PE FITNESS DANCE AND C	CA ENVIROSTOR CA LUST CA CHMIRS CA EMI CA HAZNET CA HIST CORTESE CA NPDES LA Co. Site Mitigation	1000395231 N/A
Actual: 149 ft.	Status: Status Date: Site Code: Site Type: Site Type Detailed: Acres: NPL: Regulatory Agencies: Lead Agency: Program Manager: Supervisor: Division Branch: Assembly: Senate: Special Program: Restricted Use: Site Mgmt Req: Funding: Latitude: Longitude: APN: Past Use: Potential COC: Confirmed COC:	19750102 Refer: 1248 Local Agency 03/16/2004 Not reported Evaluation Evaluation Not reported NO NONE SPECIFIED Not SPECIFIED Not reported Referred - Not Assigned Cleanup Cypress 41 Not reported Not reported Not reported NONE SPECIFIED Not Applicable 0 NONE SPECIFIED NONE SPECIFIED		
	Completed Info: Completed Area Name: Completed Sub Area Name Completed Document Typ Completed Date: Comments: Future Area Name: Future Sub Area Name: Future Due Date: Schedule Area Name: Schedule Area Name: Schedule Document Type Schedule Due Date: Schedule Due Date: Schedule Revised Date: LUST: Region: Global Id:	e: Not reported Not reported		

EDR ID Number Database(s) EPA ID Number

Latitude:	34.0170234	
Longitude:	-118.4697553	
Case Type:	LUST Cleanup Site	
Status:	Completed - Case Closed	
Status Date:	08/03/1991	
Lead Agency:	SANTA MONICA, CITY OF	
Case Worker:	Not reported	
Local Agency:	Not reported	
RB Case Number:	904040316	
LOC Case Number:	Not reported	
File Location:	Not reported	
Potential Media Affect:	Soil	
Potential Contaminants of Concern:		
Site History:	Not reported	
Click here to access the California C	SeoTracker records for this facility:	
Contact:		
Global Id:	T0603701412	
Contact Type:	Regional Board Caseworker	
Contact Name:	YUE RONG	
Organization Name:	LOS ANGELES RWQCB (REGION 4)	
Address:	320 W. 4TH ST., SUITE 200	
City:	Los Angeles	
Email:	yrong@waterboards.ca.gov	
Phone Number:	Not reported	
Status History:		
Global Id:	T0603701412	
Status:	Completed - Case Closed	
Status Date:	08/03/1991	
Global Id:	T0603701412	
Status:	Open - Case Begin Date	
Status Date:	09/20/1990	
Regulatory Activities:	T0602701412	
Global Id:	T0603701412	
Action Type:	Other	
Date:	09/29/1990	
Action:	Leak Discovery	
Global Id:	T0603701412	
Action Type:	Other	
Date:	09/20/1990	
Action:	Leak Stopped	
Global Id:	T0603701412	
Action Type:	Other	
Date:	11/14/1990	
Action:	Leak Reported	
UST REG 4:		
Region: 4		
Regional Board: 04		

EDR ID Number Database(s) EPA ID Number

County:	Los Angeles		
Facility Id:	904040316		
Status:	Case Closed		
Substance:	Gasoline		
Substance Quantity:	Not reported		
Local Case No:	Not reported		
Case Type:	Soil		
Abatement Method Used	at the Site:	Not reported	
Global ID:	T0603701412		
W Global ID:	Not reported		
Staff:	UNK		
Local Agency:	19033		
Cross Street:	16TH ST		
Enforcement Type:	Not reported		
Date Leak Discovered:	9/29/1990		
Date Leak First Reported:		11/14/1990	
Date Leak Record Entere			
Date Confirmation Began			
Date Leak Stopped:	9/20/1990		
Date Case Last Changed		7/20/1993	
Date the Case was Close		8/3/1991	
How Leak Discovered:	OM		
How Leak Stopped:	Not reported		
Cause of Leak:	UNK		
Leak Source:	UNK		
Operator:	Not reported		
Water System:	Not reported		
Well Name:	Not reported		
Approx. Dist To Productio	•	2912.0581966976668022599814467	
Source of Cleanup Fundir	· · /	UNK	
Preliminary Site Assessm	0	-	
Preliminary Site Assessm		Not reported	
Pollution Characterization		Not reported	
Remediation Plan Submit	0	Not reported	
Remedial Action Underwa		Not reported	
Post Remedial Action Mol	•	Not reported	
Enforcement Action Date:		Not reported	
Historical Max MTBE Date		Not reported	
Hist Max MTBE Conc in C		Not reported	
Hist Max MTBE Conc in S		Not reported	
Significant Interim Remed		Not reported	
GW Qualifier:	Not reported		
Soil Qualifier:	Not reported		
Organization:	Not reported		
Owner Contact:	Not reported		
Responsible Party:	SANTA MONICA COI	LEGE	
RP Address:		ANTA MONICA, CA 90405-1628	
Program:	LUST	101 A 1001010A, OA 30403-1020	
Lat/Long:	34.0194572 / -1		
-	UNK		
Local Agency Staff:			
Beneficial Use:	Not reported		
Priority:	Not reported		
Cleanup Fund Id:	Not reported		
Suspended:	Not reported		
Assigned Name:	Not reported		
Summary:	Not reported		

EDR ID Number Database(s) EPA ID Number

SANTA MONICA COLLEGE HEALTH PE FITNESS DANCE AND CENTRAL PLA (Continued)

1000395231

CHMIRS:	7 0000
OES Incident Number:	7-2630
OES notification:	07/03/1997
OES Date:	Not reported
OES Time:	Not reported
Date Completed:	Not reported
Property Use:	Not reported
Agency Id Number:	Not reported
Agency Incident Number:	Not reported
Time Notified:	Not reported
Time Completed:	Not reported
Surrounding Area:	Not reported
Estimated Temperature:	Not reported
Property Management:	Not reported
More Than Two Substances Involved?:	Not reported
Resp Agncy Personel # Of Decontaminated:	Not reported
Responding Agency Personel # Of Injuries:	Not reported
Responding Agency Personel # Of Fatalities:	•
Others Number Of Decontaminated:	Not reported
Others Number Of Injuries:	Not reported
Others Number Of Fatalities:	Not reported
Vehicle Make/year:	Not reported
Vehicle License Number:	Not reported
Vehicle State:	Not reported
Vehicle Id Number:	Not reported
CA DOT PUC/ICC Number:	Not reported
Company Name:	Not reported
Reporting Officer Name/ID:	Not reported
Report Date:	Not reported
Facility Telephone:	Not reported
Waterway Involved:	No
Waterway:	no
Spill Site:	Not reported
Cleanup By:	Co. Health
Containment:	Not reported
What Happened:	Not reported
Туре:	Not reported
Measure:	Not reported
Other:	Not reported
Date/Time:	Not reported
Year:	1997 Sente Manies ED
Agency:	Santa Monica FD
Incident Date:	7/3/199712:00:00 AM
Admin Agency:	Not reported
Amount:	Not reported No
Contained: Site Type:	Road
E Date:	
E Date. Substance:	Not reported hydrochloric acid 37% concentration
	0.000000
Gallons: Unknown:	0
Unknown: Substance #2:	
Substance #2: Substance #3:	Not reported
Evacuations:	Not reported 200
Number of Injuries:	1
Number of Injuries: Number of Fatalities:	0
#1 Pipeline:	-
	Not reported

Database(s)

EDR ID Number EPA ID Number

SAN	ITA MONICA COLLEGE HEALTH PE FITNES	S DANCE AND CENTRAL PLA (Continued)	1000395231
	#2 Pipeline:	Not reported	
	#3 Pipeline:	Not reported	
	#1 Vessel >= 300 Tons:	Not reported	
	#2 Vessel >= 300 Tons:	Not reported	
	#3 Vessel >= 300 Tons:	Not reported	
	Evacs:	Not reported	
	Injuries:	Not reported	
	Fatals:	Not reported	
	Comments:	Not reported	
	Description:	Transferring of chemical from storage site, cart	
	Description.	tipped over spilling acid. Precautionary	
		evacuations of a nearby pool, evacuees were	
		returned.	
		Tetumed.	
	OES Incident Number:	981	
	OES notification:	Not reported	
	OES Date:	7/6/1994	
	OES Time:	08:41:52 AM	
	Date Completed:	Not reported	
	Property Use:	Not reported	
	Agency Id Number:	Not reported	
	Agency Incident Number:	Not reported	
	Time Notified:	Not reported	
	Time Completed:	Not reported	
	Surrounding Area:	Not reported	
	Estimated Temperature:	Not reported	
	Property Management:	Not reported	
	More Than Two Substances Involved?:	Not reported	
	Resp Agncy Personel # Of Decontaminated:	Not reported	
	Responding Agency Personel # Of Injuries:	Not reported	
	Responding Agency Personel # Of Fatalities:	Not reported	
	Others Number Of Decontaminated:	Not reported	
	Others Number Of Injuries:	Not reported	
	Others Number Of Fatalities:	Not reported	
	Vehicle Make/year:	Not reported	
	Vehicle License Number:	Not reported	
	Vehicle State:	Not reported	
	Vehicle Id Number:	Not reported	
	CA DOT PUC/ICC Number:	Not reported	
	Company Name:	Not reported	
	Reporting Officer Name/ID:	Not reported	
	Report Date:	Not reported	
	Facility Telephone:	Not reported	
	Waterway Involved:	NO	
	Waterway:	Not reported	
	Spill Site:	Not reported	
	Cleanup By:	none required	
	Containment:	Not reported	
	What Happened:	Not reported	
	Туре:	CHEMICAL	
	Measure:	Not reported	
	Other:	Not reported	
	Date/Time:	Not reported	
	Year:	1994	
	Agency:	city of santa monica	
	Incident Date:	1130 5 jul 94	
	Admin Agency:	Not reported	

EDR ID Number Database(s) EPA ID Number

Amount:	300 pounds	
Contained:	NO	
Site Type:	Not reported	
E Date:	Not reported	
Substance:	pool chlorine	
Unknown:	Not reported	
Substance #2:	Not reported	
Substance #3:	Not reported	
Evacuations:	YES	
Number of Injuries:	YES	
Number of Fatalities:	NO	
#1 Pipeline:	Not reported	
#2 Pipeline:	Not reported	
#3 Pipeline:	Not reported	
#1 Vessel >= 300 Tons:	Not reported	
#2 Vessel >= 300 Tons:	Not reported	
#3 Vessel >= 300 Tons:	Not reported	
Evacs:	Not reported	
Injuries:	Not reported	
Fatals:	Not reported	
Comments:	Not reported	
Description:	leak in public pool system, two cylinders of	
	chlorine emptied 4 persons exposed and pool area	
	was evacuated also reported by Jones chem at 0940 6 jul 94 cby	
MI:		
Year:	1990	
County Code:	19	
Air Basin:	SC	
Facility ID:	44115	
Air District Name:	SC	
SIC Code:	8222	
Air District Name:	SOUTH COAST AQMD	
Community Health Air Pollution Info System:	Not reported	
Consolidated Emission Reporting Rule:	Not reported	
Total Organic Hydrocarbon Gases Tons/Yr:	1	
Reactive Organic Gases Tons/Yr:	0	
Carbon Monoxide Emissions Tons/Yr:	0	
NOX - Oxides of Nitrogen Tons/Yr:	1	
SOX - Oxides of Sulphur Tons/Yr:	0	
Particulate Matter Tons/Yr:	0	
Part. Matter 10 Micrometers and Smllr Tons/Y	′r:0	
Year:	1995	
County Code:	19	
Air Basin:	SC	
Facility ID:	44115	
Air District Name:	SC	
SIC Code:	8222	
Air District Name:	SOUTH COAST AQMD	
Community Health Air Pollution Info System:	Not reported	
Consolidated Emission Reporting Rule:	Not reported	
Total Organic Hydrocarbon Gases Tons/Yr:	1	
Reactive Organic Gases Tons/Yr:	0	
Carbon Monoxide Emissions Tons/Yr:	2	
NOX - Oxides of Nitrogen Tons/Yr:	1	

Distance Elevation Site Database(s) EDR ID Nu EPA ID Nu SANTA MONICA COLLEGE HEALTH PE FITNESS DANCE AND CENTRAL PLA (Continued) 100039523 SOX - Oxides of Sulphur Tons/Yr: 0 0 Part. Matter 10 Micrometers and Smill*Tons/Yr:0 0 100039523 Year: 2002 Courty Code: 19 Air Bain: SC SC Facility ID: Air District Name: SC SIC Code: 8222 Air District Name: SC SIC Code: 8222 Air District Name: SOUTH COAST AQMD Community Health Air Pollution Info System: Not reported Total Organic Hydrocarbon Gases Tons/Yr: 0 0 Part. Matter Tons/Yr:: NOX < Oxides of Mitogen Tons/Yr: 0 0 Part. Matter 10 Micrometers and Smill*Tons/Yr:0 Part. Matter Tons/Yr:: 0 Year: 2003 0 0 County Code: 19 3 Ar Bain: SC Air District Name: SC SC SC SC County Code: 19 Ar Bain: Not reported Consolidated Emissions Reporting Rule: Not reported Not reported County Code: SC SC SC Air District Name: SC SC	Map ID Direction	M	IAP FINDINGS		
SOX - Oxides of Sulphur Tons/Yr: 0 Part. Matter 10 Micrometers and Smilr Tons/Yr: 0 Year: 2002 County Code: 19 Air Basin: SC Pacified (1) (1): 44115 Air District Name: SC SIC Code: 8222 Air District Name: SC Community Health Air Pollution Info System: Not reported Consolidated Emission Reporting Rule: Not reported Consolidated Emission Tons/Yr: 1 NOX - Oxides of Nitrogen Tons/Yr: 1 NOX - Oxides of Julphur Tons/Yr: 0 Part. Matter 10 Micrometers and Smilr Tons/Yr: 0 County Code: 19 Air District Name: SOUTH COAST AOMD	Distance	Site		Database(s)	EDR ID Number EPA ID Number
SOX - Oxides of Sulphur Tons/Yr: 0 Part. Matter 10 Micrometers and Smilr Tons/Yr: 0 Year: 2002 County Code: 19 Air Basin: SC Pacified (1) (1): 44115 Air District Name: SC SIC Code: 8222 Air District Name: SC Community Health Air Pollution Info System: Not reported Consolidated Emission Reporting Rule: Not reported Consolidated Emission Tons/Yr: 1 NOX - Oxides of Nitrogen Tons/Yr: 1 NOX - Oxides of Julphur Tons/Yr: 0 Part. Matter 10 Micrometers and Smilr Tons/Yr: 0 County Code: 19 Air District Name: SOUTH COAST AOMD					
Particulate Matter 10 Micrometers and Smilr Tons/Yr.0 Year: 2002 County Code: 19 Air Basin: SC Facility ID: 44115 Air District Name: SC SIC Code: 8222 Air District Name: SOUTH COAST ACMD Community Health Air Pollution Info System: Not reported Consolidated Emission Reporting Rule: Not reported Consolidated Emissions Tons/Yr: 0 Reactive Organic Gases Tons/Yr: 0 Carton Monoxide Emissions Tons/Yr: 1 NOX - Oxides of Nitrogen Tons/Yr: 0 Particulate Matter Tons/Yr: 0 Particulate Emission Reporting Rule: Not reported County Code: 19 Air Basin: SC SUC Code 8222 SIC Code: 8222 SIC Code: 8222 SOX - Oxides of Nitrogen Tons/Yr: 1 NOX - Oxi		SANTA MONICA COLLEGE HEALTH PE FITNES	S DANCE AND CENTRAL PLA (Co	ntinued)	1000395231
Part. Matter 10 Micrometers and Smllr Tons/Yr:0Year:2002County Code:19Air Basin:SCFacility ID:44115Air District Name:SUUTH COAST AQMDConsolidated Emission Reporting Rule:Not reportedConsolidated Emission Reporting Rule:Not reportedConsolidated Emission Tons/Yr:0Reactive Organic Gases Tons/Yr:0Carbon Monxide Emissions Tons/Yr:1NOX - Oxides of Nitrogen Tons/Yr:0Part: Matter 10 Micrometers and Smllr Tons/Yr:0Vear:SOU - Oxides of Sulphur Tons/Yr:Vear:SOU - Oxides of Sulphur Tons/Yr:SOX - Oxides of Sulphur Tons/Yr:1Oconsolidated Emissions Reporting Rule:Not reportedCommunity Health Air Pollution Info System:Not reportedConsolidated Emission Reporting Rule:Not reportedConsolidated Emission Reporting Rule:Not reportedConsolidated Emission Reporting Rule:Not reportedConsolidated Emission Reporting Rule:Not reported <td< td=""><td></td><td></td><td></td><td></td><td></td></td<>					
County Code:19Air Basin:SCFacility ID:44115Air District Name:SCSIC Code:8222Air District Name:SOUTH COAST AQMDCommunity Health Air Pollution Info System:Not reportedConsolidated Emission Reporting Rule:Not reportedConsolidated Emission Tons/Yr:0Reactive Organic Gases Tons/Yr:1NOX - Oxides of Nitrogen Tons/Yr:1NOX - Oxides of Nitrogen Tons/Yr:0Particulate Matter Tons/Yr:0Silc Code:8222Air District Name:SCSilc Code:8222Air District Name:SOUTH COAST AQMDCommunity Health Air Pollution Info System:Not reportedConsolidated Emissions Tons/Yr:1Octobes Of Nitrogen Tons/Yr:0Reactive Organic Gases Tons/Yr:1NOX - Oxides of Nitrogen Tons/Yr:1SOX - Oxides of Sulphur Tons/Yr:1Community Health Air Pollution Info System:Not reportedCommunity Health Air Pollution Info System:Not reportedConsolidated Emissions Tons/Yr:1NOX - Oxides of Nitrogen Tons/Yr:1SOX - Oxides of Nitrogen Tons/Yr:1NOX - Oxi					
Air Baśm:SCFacility ID:44115Air District Name:SCSIC Code:8222Air District Name:SUTH COAST AQMDCommunity Health Air Pollution Info System:Not reportedConsolidated Emission Reporting Rule:Not reportedConsolidated Emission Reporting Rule:Not reportedCarbon Monxide Emission Stors/Yr:1NOX - Oxides of Nitrogen Tons/Yr:1NOX - Oxides of Nitrogen Tons/Yr:0Particulate Matter Tons/Yr:0Part. Matter 10 Micrometers and Smllr Tons/Yr:0Part. Matter 10 Micrometers and Smllr Tons/Yr:0Part. Matter 10 Micrometers and Smllr Tons/Yr:0Vear:2003County Code:19Air District Name:SCSIC Code:8222Air District Name:SCSIC Code:8222Air District Name:SOUTH COAST AQMDCommunity Health Air Pollution Info System:Not reportedConsolidated Emission Reporting Rule:Not reportedConsolidated Emission Reporting Rule:Not reportedConsolidated Stringen Tons/Yr:1NOX - Oxides of Nitrogen Tons/Yr:0Reactive Organic Hydrocarbon Gases Tons/Yr:0Reactive Organic Hydrocarbon Gases Tons/Yr:0Reactive Organic Hydrocarbon Gases Tons/Yr:1NOX - Oxides of Sulphur Tons/Yr:0Reactive Organic Hydrocarbon Gases Tons/Yr:0Reactive Organic Hydrocarbon Gases Tons/Yr:0Reactive Organic Hydrocarbo		Year:	2002		
Facility ID:44115Air District Name:SCSIC Code:8222Air District Name:SOUTH COAST AQMDCommunity Health Air Pollution Info System:Not reportedTotal Organic Hydrocarbon Gases Tons/Yr:0Reactive Organic Gases Tons/Yr:1NOX - Oxides of Nitrogen Tons/Yr:0Barticulate Matter Tons/Yr:0Particulate Air Pollution Info System:Not reportedCommunity Health Air Pollution Info System:Not reportedConsolidated Emissions Tons/Yr:1NOX - Oxides of Nitrogen Tons/Yr:0Particulate Matter Tons/Yr:0Particulate Matter Tons/Yr:0Particulate Matter Tons/Yr:0Particulate Matter Tons/Yr:0Particulate Matter Tons/		County Code:	19		
Air District Name:SCSIC Code:8222Air District Name:SOUTH COAST AQMDConsolidated Emission Reporting Rule:Not reportedConsolidated Emissions Tons/Yr:0Total Organic Hydrocarbon Gases Tons/Yr:1NOX - Oxides of Nitrogen Tons/Yr:0Reactive Organic Gases Tons/Yr:1NOX - Oxides of Nitrogen Tons/Yr:0Particulate Matter Tons/Yr:0Particulate Matter Tons/Yr:0Particulate Matter Tons/Yr:0Particulate Matter Tons/Yr:0Particulate Matter Tons/Yr:0Year:2003County Code:19Air Basin:SCSIC Code:8222Air Basin:SCSIC Code:8222Air District Name:SCSIC Code:8222Air District Name:SOUTH COAST AQMDConnolidated Emissions Tons/Yr:0Consolidated Emissions Tons/Yr:0Reactive Organic Gases Tons/Yr:0Consolidated Emissions Tons/Yr:0Consolidated Emissions Tons/Yr:1NOX - Oxides of Sulphur Tons/Yr:0Reactive Organic Gases Tons/Yr:1NOX - Oxides of Sulphur Tons/Yr:0Part. Matter 10 Micrometers and Smill Tons/Yr:0Part. Matter 10 Micrometers and Smill Tons/Yr:1NOX - Oxides of Sulphur Tons/Yr:0Part. Matter 10 Micrometers and Smill Tons/Yr:1NOX - Oxides of Sulphur Tons/Yr:1NOX - Oxides of Sulphur					
SIC Code:8222Air District Name:SOUTH COAST AQMDCommunity Health Air Pollution Info System:Not reportedConsolidated Emission Reporting Rule:Not reportedTotal Organic Hydrocarbo Gases Tons/Yr:0Carbon Monoxide Emissions Tons/Yr:1NOX - Oxides of Sulphur Tons/Yr:0Particulate Matter Tons/Yr:0Part. Matter 10 Micrometers and Smilr Tons/Yr:0Vear:2003County Code:19Air Basin:SCFacility ID:44115Air District Name:SOUTH COAST AQMDCommunity Health Air Pollution Info System:Not reportedTotal Organic Hydrocarbon Gases Tons/Yr:0Reactive Organic Gases Tons/Yr:0Reactive Organic Gases Tons/Yr:0Reactive Organic Gases Tons/Yr:1NOX - Oxides of Nitrogen Tons/Yr:0Reactive Organic Gases Tons/Yr:0Part. Matter 10 Micrometers and Smillr Tons/Yr:0Part. Matter 10 Micrometers and Smillr Tons/Yr:0Part. Matter 10 Micrometers and Smillr Tons/Yr:0Particulate Matter Tons/Yr:0Part. Matter 10 Micrometers and Smillr Tons/Yr:0Part. Matter 10 Micrometers and Smillr Tons/Yr:0Part. Matter 10 Micrometers and Smillr Tons/Yr:0 </td <td></td> <td>Facility ID:</td> <td></td> <td></td> <td></td>		Facility ID:			
Air District Name:SOUTH COAST AQMDCommunity Health Air Pollution Info System:Not reportedConsolidated Emission Reporting Rule:Not reportedTotal Organic Hydrocarbon Gases Tons/Yr:0Reactive Organic Gases Tons/Yr:1NOX - Oxides of Nitrogen Tons/Yr:1NOX - Oxides of Sulphur Tons/Yr:0Particulate Matter Tons/Yr:0Year:2003County Code:19Air Basin:SCFacility ID:44115Air District Name:SOUTH COAST AQMDCommunity Health Air Pollution Info System:Not reportedConsolidated Emission Reporting Rule:Not reportedConsolidated Emission Tons/Yr:0Carbon Monoxide Emissions Tons/Yr:0Carbon Monoxide Emissions Tons/Yr:1NOX - Oxides of Nitrogen Tons/Yr:0Carbon Monoxide Emissions Tons/Yr:0Particulate Matter Tons/Yr:0 <td< td=""><td></td><td></td><td></td><td></td><td></td></td<>					
Community Health Air Pollution Info System:Not reportedConsolidated Emission Reporting Rule:Not reportedTotal Crganic Hytroarbon Gases Tons/Yr:0Reactive Organic Gases Tons/Yr:1NOX - Oxides of Nitrogen Tons/Yr:1SOX - Oxides of Sulphur Tons/Yr:0Particulate Matter Tons/Yr:0Part. Matter 10 Micrometers and Smllr Tons/Yr:0Year:2003County Code:19Air Basin:SCCounty Code:19Air Basin:SCSIC Code:8222Air District Name:SCSIC Code:8222Air District Name:SOUTH COAST AQMDCommunity Health Air Pollution Info System:Not reportedConsolidated Emission Reporting Rule:Not reportedConsolidated Emission Tons/Yr:0Reactive Organic Gases Tons/Yr:0Reactive Organic Gases Tons/Yr:0Reactive Organic Gases Tons/Yr:0Consolidated Emission Reporting Rule:Not reportedConsolidated Emissions Tons/Yr:1NOX - Oxides of Sulphur Tons/Yr:1SOX - Oxides of Sulphur Tons/Yr:0Particulate Matter Tons/			-		
Consolidated Emission Reporting Rule:Not reportedTotal Organic Hydrocarbon Gases Tons/Yr:0Reactive Organic Gases Tons/Yr:1NOX - Oxides of Nitrogen Tons/Yr:1SOX - Oxides of Sulphur Tons/Yr:0Particulate Matter Tons/Yr:0Vear:2003County Code:19Air Basin:SCSIC Code:8222Air District Name:SOUTH COAST AQMDCommunity Health Air Pollution Info System:Not reportedConsolidated Emission Roporting Rule:Not reportedTotal Organic Hydrocarbon Gases Tons/Yr:0Reactive Organic Gases Tons/Yr:0Reactive Organic Gases Tons/Yr:0Carbon Monoxide Emission Roporting Rule:Not reportedTotal Organic Hydrocarbon Gases Tons/Yr:1SOX - Oxides of Sulphur Tons/Yr:0Particulate Matter Tons/Yr:0Part. Matter 10 Micrometers and Smllr Tons/Yr:1 <td< td=""><td></td><td></td><td></td><td></td><td></td></td<>					
Total Organic Hydrocarbon Gases Tons/Yr:0Reactive Organic Gases Tons/Yr:1NOX - Oxides of Nitrogen Tons/Yr:1NOX - Oxides of Sulphur Tons/Yr:0Particulate Matter Tons/Yr:0Particulate Matter Tons/Yr:0Part. Matter 10 Micrometers and Smillr Tons/Yr:0Year:2003County Code:19Air Basin:SCFacility ID:44115Air District Name:SCSIC Code:8222Air District Name:SOUTH COAST AQMDConsolidated Emission Reporting Rule:Not reportedConsolidated Emissions Tons/Yr:1NOX - Oxides of Nitrogen Tons/Yr:0Part. Matter 10 Micrometers and Smillr Tons/Yr:50UTH COAST AQMDCommunity Health Air Pollution Info System:Not reportedConsolidated Emission Reporting Rule:Not reportedConsolidated Solphur Tons/Yr:1NOX - Oxides of Nitrogen Tons/Yr:1NOX - Oxides of Nitrogen Tons/Yr:1NOX - Oxides of Nitrogen Tons/Yr:0Particulate Matter Tons/Yr:0Particulate Matter Tons/Yr:0Particulate Matter Tons/Yr:1NOX - Oxides of Nitrogen Tons/Yr:1NOX - Oxides of Nitrogen Tons/Yr:1NOX - Oxides of Nitrogen Tons/Yr:0Part. Matter 10 Micrometers and Smillr Tons/Yr:0Part. Matter 10 Micrometers and Smillr Tons/Yr:1Year:SCFacility ID:41115Air Basin:SC <td></td> <td></td> <td></td> <td></td> <td></td>					
Reactive Organic Gases Tons/Yr: 0 Carbon Monoxide Ernissions Tons/Yr: 1 NOX - Oxides of Sulphur Tons/Yr: 0 Particulate Matter Tons/Yr: 0 Particulate Matter Tons/Yr: 0 Part. Matter 10 Micrometers and Smllr Tons/Yr: 0 Vear: 2003 County Code: 19 Air Basin: SC Facility ID: 44115 Air District Name: SC SIC Code: 8222 Air District Name: SOUTH COAST AQMD Community Health Air Pollution Info System: Not reported Total Organic Hydrocarbon Gases Tons/Yr: 0 Reactive Organic Gases Tons/Yr: 0 Reactive Organic Gases Tons/Yr: 0 Reactive Soulphur Tons/Yr: 0 Reactive Soulphur Tons/Yr: 0 Particulate Matter Tons/Yr: 0 Particulate Miter Tons/Yr: 0 Particulate Matter Tons/Yr:			•		
Carbon Monoxide Emissions Tons/Yr: 1 NOX - Oxides of Nitrogen Tons/Yr: 0 Particulate Matter Tons/Yr: 0 Part. Matter 10 Micrometers and Smllr Tons/Yr: 0 Year: 2003 County Code: 19 Air Basin: SC Facility ID: 44115 Air District Name: SC SIC Code: 8222 Air District Name: Not reported Consolidated Emission Reporting Rule: Not reported Consolidated Emission Reporting Rule: Not reported Total Organic Hydrocarbon Gases Tons/Yr: 0 Reactive Organic Gases Tons/Yr: 1 NOX - Oxides of Nitrogen Tons/Yr: 0 Part. Matter 10 Micrometers and Smllr Tons/Yr: 0 Part. Matter 10 Micrometers and Sm					
NOX - Oxides of Nitrogen Tons/Yr:1SOX - Oxides of Sulphur Tons/Yr:0Particulate Matter Tons/Yr:0Part. Matter 10 Micrometers and Smllr Tons/Yr:Year:2003County Code:19Air Basin:SCFacility ID:44115Air District Name:SCSIC Code:8222Air District Name:SOUTH COAST AQMDCommunity Health Air Pollution Info System:Not reportedConsolidated Emission Reporting Rule:Not reportedCotobes of Sulphur Tons/Yr:0Reactive Organic Hydrocarbon Gases Tons/Yr:1NOX - Oxides of Nitrogen Tons/Yr:1NOX - Oxides of Sulphur Tons/Yr:0Particulate Matter Tons/Yr:0Particulate Matter Tons/Yr:0Particulate Matter Tons/Yr:0Part. Matter 10 Micrometers and Smllr Tons/Yr:0Particulate Matter Tons/Yr:0Particulate Matter Tons/Yr:0Part. Matter 10 Micrometers and Smllr Tons/Yr:0Particulate Matter Tons/Yr:0Particulate Matter Tons/Yr:0Particulate Matter Tons/Yr:0Part. Matter 10 Micrometers and Smllr Tons/Yr:0Particulate Matter Tons/Yr:0Part. Matter 10 Micrometers and Smllr Tons/Yr:0Particulate Matter Tons/Yr:0Part. Matter 10 Micrometers and Smllr Tons/Yr:0Part. Matter 10 Micrometers and Smllr Tons/Yr:0Part. Matter 10 Micrometers and Smllr Tons/Yr:0Part. Mat			0		
SOX - Oxides of Sulphur Tons/Yr:0Particulate Matter Tons/Yr:0Part. Matter 10 Micrometers and Smllr Tons/Yr:Year:2003County Code:19Air Basin:SCFacility ID:44115Air District Name:SCSIC Code:8222Air District Name:SOUTH COAST AQMDCommunity Health Air Pollution Info System:Not reportedConsolidated Emission Reporting Rule:Not reportedCotal Organic Hydrocarbon Gases Tons/Yr:0Reactive Organic Gases Tons/Yr:1SOX - Oxides of Sulphur Tons/Yr:1SOX - Oxides of Sulphur Tons/Yr:0Particulate Matter Tons/Yr:0<			1		
Particulate Matter Tons/Yr:0Part. Matter 10 Micrometers and Smllr Tons/Yr:Year:2003County Code:19Air Basin:SCFacility ID:44115Air District Name:SCSIC Code:8222Air District Name:SOUTH COAST AQMDCommunity Health Air Pollution Info System:Not reportedTotal Organic Hydrocarbon Gases Tons/Yr:0Carbon Monoxide Emission Reporting Rule:Not reportedTotal Organic Hydrocarbon Gases Tons/Yr:1NOX - Oxides of Sulphur Tons/Yr:0Particulate Matter Tons/Yr:0Part. Matter 10 Micrometers and Smllr Tons/Yr:0Particulate Matter Tons/Yr:0Part. Matter 10 Micrometers and Smllr Tons/Yr:0Part. Matter Tons/Yr:0Part. Matter:SC <t< td=""><td></td><td></td><td>0</td><td></td><td></td></t<>			0		
Part. Matter 10 Micrometers and Smllr Tons/Yr:Year:2003County Code:19Air Basin:SCFacility ID:44115Air District Name:SCSIC Code:8222Air District Name:SOUTH COAST AQMDCommunity Health Air Pollution Info System:Not reportedConsolidated Emission Reporting Rule:Not reportedConsolidated Emission Reporting Rule:Not reportedCarbon Monoxide Emissions Tons/Yr:0Reactive Organic Gases Tons/Yr:1NOX - Oxides of Nitrogen Tons/Yr:1SOX - Oxides of Sulphur Tons/Yr:0Particulate Matter 10 Micrometers and Smllr Tons/Yr:0Part. Matter 10 Micrometers and Smllr Tons/Yr:0Particulate Matter 10 Micrometers and Smllr Tons/Yr:0Part. Matter 10 Micrometers SCSC<		•			
County Code:19Air Basin:SCFacility ID:44115Air District Name:SCSIC Code:8222Air District Name:SOUTH COAST AQMDCommunity Health Air Pollution Info System:Not reportedConsolidated Emission Reporting Rule:Not reportedConsolidated Emission Reporting Rule:Not reportedTotal Organic Hydrocarbon Gases Tons/Yr:0Reactive Organic Gases Tons/Yr:1NOX - Oxides of Nitrogen Tons/Yr:1NOX - Oxides of Sulphur Tons/Yr:0Particulate Matter Tons/Yr:0Particulate Matter Tons/Yr:0Part. Matter 10 Micrometers and Smillr Tons/Yr:0Vear:2004County Code:19Air Basin:SCFacility ID:44115Air District Name:SCSIC Code:8222Air District Name:SOUTH COAST AQMDCommunity Health Air Pollution Info System:Not reported			/r:0		
County Code:19Air Basin:SCFacility ID:44115Air District Name:SCSIC Code:8222Air District Name:SOUTH COAST AQMDCommunity Health Air Pollution Info System:Not reportedConsolidated Emission Reporting Rule:Not reportedConsolidated Emission Reporting Rule:Not reportedTotal Organic Hydrocarbon Gases Tons/Yr:0Reactive Organic Gases Tons/Yr:1NOX - Oxides of Nitrogen Tons/Yr:1NOX - Oxides of Sulphur Tons/Yr:0Particulate Matter Tons/Yr:0Particulate Matter Tons/Yr:0Part. Matter 10 Micrometers and Smillr Tons/Yr:0Part. Matter 10 Micrometers and Smillr Tons/Yr:19Air Basin:SCFacility ID:44115Air District Name:SCSIC Code:8222Air District Name:SCSIC Code:8222Air District Name:SOUTH COAST AQMDCommunity Health Air Pollution Info System:Not reported		Year:	2003		
Facility ID:44115Air District Name:SCSIC Code:8222Air District Name:SOUTH COAST AQMDCommunity Health Air Pollution Info System:Not reportedConsolidated Emission Reporting Rule:Not reportedConsolidated Emission Reporting Rule:Not reportedTotal Organic Hydrocarbon Gases Tons/Yr:0Reactive Organic Gases Tons/Yr:1NOX - Oxides of Nitrogen Tons/Yr:1NOX - Oxides of Sulphur Tons/Yr:0Particulate Matter Tons/Yr:0Part. Matter 10 Micrometers and Smllr Tons/Yr:0Part:2004County Code:19Air Basin:SCFacility ID:44115Air District Name:SCSIC Code:8222Air District Name:SOUTH COAST AQMDCommunity Health Air Pollution Info System:NOT eported		County Code:			
Air District Name:SCSIC Code:8222Air District Name:SOUTH COAST AQMDCommunity Health Air Pollution Info System:Not reportedConsolidated Emission Reporting Rule:Not reportedTotal Organic Hydrocarbon Gases Tons/Yr:0Reactive Organic Gases Tons/Yr:1NOX - Oxides of Nitrogen Tons/Yr:1NOX - Oxides of Sulphur Tons/Yr:0Particulate Matter Tons/Yr:0Particulate Matter Tons/Yr:0Part. Matter 10 Micrometers and Smllr Tons/Yr:0Year:2004County Code:19Air Basin:SCFacility ID:44115Air District Name:SCSIC Code:8222Air District Name:SOUTH COAST AQMDCommunity Health Air Pollution Info System:Not reported		Air Basin:	SC		
SIC Code:8222Air District Name:SOUTH COAST AQMDCommunity Health Air Pollution Info System:Not reportedConsolidated Emission Reporting Rule:Not reportedTotal Organic Hydrocarbon Gases Tons/Yr:0Reactive Organic Gases Tons/Yr:1Carbon Monoxide Emissions Tons/Yr:1NOX - Oxides of Nitrogen Tons/Yr:0Particulate Matter Tons/Yr:0Particulate Matter Tons/Yr:0Part. Matter 10 Micrometers and Smllr Tons/Yr:0Year:2004County Code:19Air Basin:SCFacility ID:44115Air District Name:SCSIC Code:8222Air District Name:SOUTH COAST AQMDCommunity Health Air Pollution Info System:Not reported		Facility ID:	44115		
Air District Name:SOUTH COAST AQMDCommunity Health Air Pollution Info System:Not reportedConsolidated Emission Reporting Rule:Not reportedTotal Organic Hydrocarbon Gases Tons/Yr:0Reactive Organic Gases Tons/Yr:1Carbon Monoxide Emissions Tons/Yr:1NOX - Oxides of Nitrogen Tons/Yr:0Particulate Matter Tons/Yr:0Particulate Matter Tons/Yr:0Particulate Matter 10 Micrometers and Smllr Tons/Yr:0Year:2004County Code:19Air Basin:SCFacility ID:44115Air District Name:SCSIC Code:8222Air District Name:SOUTH COAST AQMDCommunity Health Air Pollution Info System:Not reported		Air District Name:	SC		
Community Health Air Pollution Info System:Not reportedConsolidated Emission Reporting Rule:Not reportedTotal Organic Hydrocarbon Gases Tons/Yr:0Reactive Organic Gases Tons/Yr:1Carbon Monoxide Emissions Tons/Yr:1NOX - Oxides of Nitrogen Tons/Yr:0Particulate Matter Tons/Yr:0Si Code:2004County Code:19Air Basin:SCFacility ID:44115Air District Name:SCSIC Code:8222Air District Name:SOUTH COAST AQMDCommunity Health Air Pollution Info System:Not reported			-		
Consolidated Emission Reporting Rule:Not reportedTotal Organic Hydrocarbon Gases Tons/Yr:0Reactive Organic Gases Tons/Yr:1NOX - Oxides of Nitrogen Tons/Yr:1NOX - Oxides of Sulphur Tons/Yr:0Particulate Matter Tons/Yr:0Part. Matter 10 Micrometers and Smllr Tons/Yr:0Year:2004County Code:19Air Basin:SCFacility ID:44115Air District Name:SCSIC Code:8222Air District Name:SOUTH COAST AQMDCommunity Health Air Pollution Info System:Not reported					
Total Organic Hydrocarbon Gases Tons/Yr:0Reactive Organic Gases Tons/Yr:0Carbon Monoxide Emissions Tons/Yr:1NOX - Oxides of Nitrogen Tons/Yr:1SOX - Oxides of Sulphur Tons/Yr:0Particulate Matter Tons/Yr:0Particulate Matter Tons/Yr:0Part. Matter 10 Micrometers and Smllr Tons/Yr:0Year:2004County Code:19Air Basin:SCFacility ID:44115Air District Name:SCSIC Code:8222Air District Name:SOUTH COAST AQMDCommunity Health Air Pollution Info System:Not reported			•		
Reactive Organic Gases Tons/Yr:0Carbon Monoxide Emissions Tons/Yr:1NOX - Oxides of Nitrogen Tons/Yr:1SOX - Oxides of Sulphur Tons/Yr:0Particulate Matter Tons/Yr:0Particulate Matter 10 Micrometers and Smllr Tons/Yr:0Year:2004County Code:19Air Basin:SCFacility ID:44115Air District Name:SCSIC Code:8222Air District Name:SOUTH COAST AQMDCommunity Health Air Pollution Info System:Not reported			•		
Carbon Monoxide Emissions Tons/Yr:1NOX - Oxides of Nitrogen Tons/Yr:1SOX - Oxides of Sulphur Tons/Yr:0Particulate Matter Tons/Yr:0Part. Matter 10 Micrometers and Smllr Tons/Yr:0Year:2004County Code:19Air Basin:SCFacility ID:44115Air District Name:SCSIC Code:8222Air District Name:SOUTH COAST AQMDCommunity Health Air Pollution Info System:Not reported					
NOX - Oxides of Nitrogen Tons/Yr:1SOX - Oxides of Sulphur Tons/Yr:0Particulate Matter Tons/Yr:0Part. Matter 10 Micrometers and Smllr Tons/Yr:0Year:2004County Code:19Air Basin:SCFacility ID:44115Air District Name:SCSIC Code:8222Air District Name:SOUTH COAST AQMDCommunity Health Air Pollution Info System:Not reported					
SOX - Oxides of Sulphur Tons/Yr: 0 Particulate Matter Tons/Yr: 0 Part. Matter 10 Micrometers and Smllr Tons/Yr: 0 Year: 2004 County Code: 19 Air Basin: SC Facility ID: 44115 Air District Name: SC SIC Code: 8222 Air District Name: SOUTH COAST AQMD Community Health Air Pollution Info System: Not reported					
Particulate Matter Tons/Yr: 0 Part. Matter 10 Micrometers and Smllr Tons/Yr:0 Year: 2004 County Code: 19 Air Basin: SC Facility ID: 44115 Air District Name: SC SIC Code: 8222 Air District Name: SOUTH COAST AQMD Community Health Air Pollution Info System: Not reported		-	•		
Year:2004County Code:19Air Basin:SCFacility ID:44115Air District Name:SCSIC Code:8222Air District Name:SOUTH COAST AQMDCommunity Health Air Pollution Info System:Not reported		•			
County Code:19Air Basin:SCFacility ID:44115Air District Name:SCSIC Code:8222Air District Name:SOUTH COAST AQMDCommunity Health Air Pollution Info System:Not reported		Part. Matter 10 Micrometers and Smllr Tons/Y	′r:0		
Air Basin:SCFacility ID:44115Air District Name:SCSIC Code:8222Air District Name:SOUTH COAST AQMDCommunity Health Air Pollution Info System:Not reported			2004		
Facility ID:44115Air District Name:SCSIC Code:8222Air District Name:SOUTH COAST AQMDCommunity Health Air Pollution Info System:Not reported			-		
Air District Name:SCSIC Code:8222Air District Name:SOUTH COAST AQMDCommunity Health Air Pollution Info System:Not reported					
SIC Code:8222Air District Name:SOUTH COAST AQMDCommunity Health Air Pollution Info System:Not reported			-		
Air District Name: SOUTH COAST AQMD Community Health Air Pollution Info System: Not reported					
Community Health Air Pollution Info System: Not reported					
L'ODSOURDIER EMISSION REPORTING RUID: Not reported		Community Health Air Pollution Info System: Consolidated Emission Reporting Rule:	Not reported		
Total Organic Hydrocarbon Gases Tons/Yr: 0.293955		1 5	•		
Reactive Organic Gases Tons/Yr: 0.11					
Carbon Monoxide Emissions Tons/Yr: 0.78387		-			
NOX - Oxides of Nitrogen Tons/Yr: 1.07468					
SOX - Oxides of Sulphur Tons/Yr: 0.0070849					
Particulate Matter Tons/Yr: 0.07878775		Particulate Matter Tons/Yr:	0.07878775		
Part. Matter 10 Micrometers and Smllr Tons/Yr:0.07		Part. Matter 10 Micrometers and Smllr Tons/Y	′r:0.07		
HAZNET:					
envid: 1000395231					

EDR ID Number Database(s) EPA ID Number

1000395231

SANTA MONICA COLLE	GE HEALTH PE FITNESS DANCE AND CENTRAL PLA (Continued)
Year:	2015
GEPAID:	CAC002727101
Contact:	ADRIENE DANIELS
Telephone:	3104344102
Mailing Name:	
0	
Mailing Address:	1900 PICO BLVD
Mailing City,St,Zip:	SANTA MONICA, CA 90405
Gen County:	Los Angeles
TSD EPA ID:	TXD055141378
TSD County:	99
Waste Category:	Biological waste other than sewage sludge
Disposal Method:	IncinerationThermal Destruction Other Than Use As A Fuel
Tons:	0.0025
Cat Decode:	Biological waste other than sewage sludge
Method Decode:	IncinerationThermal Destruction Other Than Use As A Fuel
Facility County:	Los Angeles
envid:	1000395231
Year:	2015
GEPAID:	
Contact:	ADRIENE DANIELS
Telephone:	3104344102
Mailing Name:	Not reported
Mailing Address:	1900 PICO BLVD
Mailing City,St,Zip:	SANTA MONICA, CA 90405
Gen County:	Los Angeles
TSD EPA ID:	UTD981552177
TSD County:	99
Waste Category:	Biological waste other than sewage sludge
Disposal Method:	IncinerationThermal Destruction Other Than Use As A Fuel
Tons:	0.0145
Cat Decode:	Biological waste other than sewage sludge
Method Decode:	IncinerationThermal Destruction Other Than Use As A Fuel
Facility County:	Los Angeles
envid:	1000395231
Year:	2013
GEPAID:	CAC002727101
Contact:	ADRIENE DANIELS
Telephone:	3104344102
Mailing Name:	Not reported
Mailing Address:	1900 PICO BLVD
Mailing City,St,Zip:	SANTA MONICA, CA 90405
Gen County:	Los Angeles
TSD EPA ID:	UTD981552177
TSD County:	99
Waste Category:	Not reported
Disposal Method:	IncinerationThermal Destruction Other Than Use As A Fuel
Tons:	0.0125
Cat Decode:	Not reported
Method Decode:	Not reported
Facility County:	Not reported
envid:	1000395231
Year:	2013
GEPAID:	CAC002727101
Contact:	ADRIENE DANIELS

EDR ID Number Database(s) EPA ID Number

Telephone:	3104344102		
Mailing Name:	Not reported		
Mailing Address:	1900 PICO BLVD		
Mailing City,St,Zip:	SANTA MONICA, CA	90405	
Gen County:	Los Angeles		
TSD EPA ID:	CAD982444481		
TSD County:	San Bernardino		
Waste Category:	Not reported		
Disposal Method:		Or Transfer Off SiteNo Treatment/Reovery	
Tons:	(H010-H129) Or (H131 1.14	-H135)	
Cat Decode:	Not reported		
Method Decode:	Not reported		
Facility County:	Not reported		
racinty County.	NotTeponeu		
HIST CORTESE:			
Region:	CORTESE		
Facility County Code			
Reg By:	LTNKA		
Reg Id:	904040316		
NPDES:			
Npdes Number:		Not reported	
Facility Status:		Not reported	
Agency Id:		Not reported	
Region:		4	
Regulatory Measure	ld:	454622	
Order No:		Not reported	
Regulatory Measure	Tvpe:	Construction	
Place Id:	51 -	Not reported	
WDID:		4 19C372884	
Program Type:		Not reported	
Adoption Date Of Re	egulatory Measure:	Not reported	
Effective Date Of Re		Not reported	
Expiration Date Of F		Not reported	
	Regulatory Measure:	Not reported	
Discharge Name:	0 /	Not reported	
Discharge Address:		Not reported	
Discharge City:		Not reported	
Discharge State:		Not reported	
Discharge Zip:		Not reported	
RECEIVED DATE:		5/12/2015	
PROCESSED DATE	:	5/12/2015	
STATUS CODE NA	ME:	Active	
STATUS DATE:		5/12/2015	
PLACE SIZE:		1.84	
PLACE SIZE UNIT:		Acres	
FACILITY CONTAC		Greg Brown	
FACILITY CONTAC		Not reported	
FACILITY CONTAC	-	310-434-4203	
FACILITY CONTAC		Not reported	
FACILITY CONTAC		brown_gregory@smc.edu	
OPERATOR NAME		Santa Monica Community College District	
OPERATOR ADDRI	ESS:	1900 Pico Blvd	
OPERATOR CITY:		Santa Monica	

Map ID	
Direction	
Distance	
Elevation	Site

EDR ID Number Database(s) EPA ID Number

SANTA MONICA COLLEGE HEALTH PE FITNE	SS DANCE AND CENTRAL PLA (Continued)	1000395231
OPERATOR ZIP:	90405	
OPERATOR CONTACT NAME:	Greg Brown	
OPERATOR CONTACT NAME.	Not reported	
OPERATOR CONTACT TITLE.	310-434-4203	
OPERATOR CONTACT PHONE EXT:		
OPERATOR CONTACT PHONE EXT.	Not reported	
OPERATOR CONTACT EMAIL. OPERATOR TYPE:	brown_gregory@smc.edu Special District	
DEVELOPER NAME:	Santa Monica Community College District	
DEVELOPER ADDRESS:	1900 Pico Blvd	
DEVELOPER ADDRESS. DEVELOPER CITY:	Santa Monica	
DEVELOPER STATE:	California	
DEVELOPER STATE.	90405	
DEVELOPER CONTACT NAME:	Greg Brown	
	Not reported	
CONSTYPE LINEAR UTILITY IND:	N Not reported	
EMERGENCY PHONE NO:	Not reported	
EMERGENCY PHONE EXT:	Not reported	
CONSTYPE ABOVE GROUND IND:	N	
CONSTYPE BELOW GROUND IND:	N	
CONSTYPE CABLE LINE IND:	N N	
CONSTYPE COMM LINE IND:	N	
CONSTYPE COMMERTIAL IND: CONSTYPE ELECTRICAL LINE IND:	N	
CONSTITUE ELECTRICAL LINE IND.	N	
CONSTYPE INDUSTRIAL IND:	N	
CONSTYPE OTHER DESRIPTION:	Not reported	
CONSTYPE OTHER IND:	N	
CONSTYPE RECONS IND:	Y	
CONSTYPE RESIDENTIAL IND:	N	
CONSTYPE TRANSPORT IND:	N	
CONSTYPE UTILITY DESCRIPTION:	Not reported	
CONSTYPE UTILITY IND:	N	
CONSTYPE WATER SEWER IND:	N	
DIR DISCHARGE USWATER IND:	N	
RECEIVING WATER NAME:	Not reported	
CERTIFIER NAME:	Greg Brown	
CERTIFIER TITLE:	Director of Facilities Planning	
CERTIFICATION DATE:	12-MAY-15	
PRIMARY SIC:	Not reported	
SECONDARY SIC:	Not reported	
TERTIARY SIC:	Not reported	
Npdes Number:	Not reported	
Facility Status:	Not reported	
Agency Id:	Not reported	
Region:	4	
Regulatory Measure Id:	362816	
Order No:	Not reported	
Regulatory Measure Type:	Construction	
Place Id:	Not reported	
WDID:	4 19C355000	
Program Type:	Not reported	
Adoption Date Of Regulatory Measure:	Not reported	
Effective Date Of Regulatory Measure:	Not reported	
Expiration Date Of Regulatory Measure:	Not reported	
Termination Date Of Regulatory Measure:	9/2/2010	
Discharge Name:	Not reported	

Not reported

EDR ID Number Database(s) EPA ID Number

SANTA MONICA COLLEGE HEALTH PE FITNESS DANCE AND CENTRAL PLA (Continued)

1000395231

Discharge Address: Discharge City: Discharge State: Discharge Zip: RECEIVED DATE: PROCESSED DATE: STATUS CODE NAME: STATUS DATE: PLACE SIZE: PLACE SIZE UNIT: FACILITY CONTACT NAME: FACILITY CONTACT TITLE: FACILITY CONTACT PHONE: FACILITY CONTACT PHONE EXT: FACILITY CONTACT EMAIL: OPERATOR NAME: **OPERATOR ADDRESS:** OPERATOR CITY: **OPERATOR STATE:** OPERATOR ZIP: OPERATOR CONTACT NAME: **OPERATOR CONTACT TITLE: OPERATOR CONTACT PHONE:** OPERATOR CONTACT PHONE EXT: **OPERATOR CONTACT EMAIL: OPERATOR TYPE:** DEVELOPER NAME: **DEVELOPER ADDRESS: DEVELOPER CITY:** DEVELOPER STATE: DEVELOPER ZIP: DEVELOPER CONTACT NAME: DEVELOPER CONTACT TITLE: CONSTYPE LINEAR UTILITY IND: EMERGENCY PHONE NO: EMERGENCY PHONE EXT: CONSTYPE ABOVE GROUND IND: CONSTYPE BELOW GROUND IND: CONSTYPE CABLE LINE IND: CONSTYPE COMM LINE IND: CONSTYPE COMMERTIAL IND: CONSTYPE ELECTRICAL LINE IND: CONSTYPE GAS LINE IND: CONSTYPE INDUSTRIAL IND: CONSTYPE OTHER DESRIPTION: CONSTYPE OTHER IND: CONSTYPE RECONS IND: CONSTYPE RESIDENTIAL IND: CONSTYPE TRANSPORT IND: CONSTYPE UTILITY DESCRIPTION: CONSTYPE UTILITY IND: CONSTYPE WATER SEWER IND: DIR DISCHARGE USWATER IND: RECEIVING WATER NAME: CERTIFIER NAME: CERTIFIER TITLE: CERTIFICATION DATE:

Not reported Not reported Not reported 3/20/2009 4/2/2009 Active 2/21/2013 4.78 Acres Lee Paul Not reported 310-434-4730 Not reported ej011@me.com Santa Monica Community College District 1900 Pico Blvd Santa Monica California 90405 Lee Paul **Construction Manager** 310-434-4730 Not reported ej011@me.com **Special District** Santa Monica Community College District 1900 Pico Blvd Santa Monica California 90405 Lee Paul **Construction Manager** Ν 310-863-2201 Not reported Ν Ν Ν Ν Ν Ν Ν Ν Not reported Ν Ν Ν Ν Not reported Ν Ν Ν Ocean Greg Brown Not reported 21-SEP-10

EDR ID Number Database(s) EPA ID Number

PRIMARY SIC:	Not reported
SECONDARY SIC:	Not reported
TERTIARY SIC:	Not reported
Npdes Number:	CAS00002
Facility Status:	Active
Agency Id:	0
Region:	4
Regulatory Measure Id:	362816
Order No:	2009-0009-DWQ
Regulatory Measure Type:	Enrollee
Place Id:	Not reported
WDID:	4 19C355000
Program Type:	Construction
Adoption Date Of Regulatory Measure:	Not reported
Effective Date Of Regulatory Measure:	04/02/2009
Expiration Date Of Regulatory Measure:	Not reported
Termination Date Of Regulatory Measure:	09/02/2010
Discharge Name:	Santa Monica Community College District
Discharge Address:	1900 Pico Blvd
Discharge City:	Santa Monica
Discharge State:	California
Discharge Zip:	90405
RECEIVED DATE:	Not reported
PROCESSED DATE:	Not reported
STATUS CODE NAME:	Not reported
STATUS DATE:	Not reported
PLACE SIZE:	Not reported
PLACE SIZE UNIT:	Not reported
FACILITY CONTACT NAME:	Not reported
FACILITY CONTACT TITLE:	Not reported
FACILITY CONTACT PHONE:	Not reported
FACILITY CONTACT PHONE EXT:	Not reported
FACILITY CONTACT EMAIL:	Not reported
OPERATOR NAME:	Not reported
OPERATOR ADDRESS:	Not reported
OPERATOR CITY:	Not reported
OPERATOR STATE:	Not reported
OPERATOR ZIP:	Not reported
OPERATOR CONTACT NAME:	Not reported
OPERATOR CONTACT TITLE:	Not reported
OPERATOR CONTACT PHONE:	Not reported
OPERATOR CONTACT PHONE EXT: OPERATOR CONTACT EMAIL:	Not reported
OPERATOR CONTACT EMAIL: OPERATOR TYPE:	Not reported Not reported
DEVELOPER NAME:	Not reported
DEVELOPER ADDRESS:	Not reported
DEVELOPER ADDRESS. DEVELOPER CITY:	Not reported
DEVELOPER STATE:	Not reported
DEVELOPER STATE. DEVELOPER ZIP:	Not reported
DEVELOPER ZIP. DEVELOPER CONTACT NAME:	Not reported
DEVELOPER CONTACT NAME. DEVELOPER CONTACT TITLE:	Not reported
CONSTYPE LINEAR UTILITY IND:	Not reported
EMERGENCY PHONE NO:	Not reported
EMERGENCY PHONE EXT:	Not reported
CONSTYPE ABOVE GROUND IND:	Not reported
CONSTYPE BELOW GROUND IND:	Not reported

Map ID Direction Distance Elevation Site MAP FINDINGS

EDR ID Number Database(s) EPA ID Number

CONSTYPE CABLE LINE IND:	Not reported	
CONSTYPE COMM LINE IND:	Not reported	
CONSTYPE COMMERTIAL IND:	Not reported	
CONSTYPE ELECTRICAL LINE IND:	Not reported	
CONSTYPE GAS LINE IND:	Not reported	
CONSTYPE INDUSTRIAL IND:	Not reported	
CONSTYPE OTHER DESRIPTION:	Not reported	
CONSTYPE OTHER IND:	Not reported	
CONSTYPE RECONS IND:	Not reported	
CONSTYPE RESIDENTIAL IND:	Not reported	
CONSTYPE TRANSPORT IND:	Not reported	
CONSTYPE UTILITY DESCRIPTION:	Not reported	
CONSTYPE UTILITY IND:	Not reported	
CONSTYPE WATER SEWER IND:	Not reported	
DIR DISCHARGE USWATER IND:	Not reported	
RECEIVING WATER NAME:	Not reported	
CERTIFIER NAME:	Not reported	
CERTIFIER TITLE:	Not reported	
CERTIFICATION DATE:	Not reported	
PRIMARY SIC:	Not reported	
SECONDARY SIC:	Not reported	
TERTIARY SIC:	Not reported	
Npdes Number:	CAS00002	
Facility Status:	Active	
Agency Id:	0	
Region:	4	
Regulatory Measure Id:	454622	
Order No:	2009-0009-DWQ	
Regulatory Measure Type:	Enrollee	
Place Id:	Not reported	
WDID:	4 19C372884	
Program Type:	Construction	
Adoption Date Of Regulatory Measure:	Not reported	
Effective Date Of Regulatory Measure:	05/12/2015	
Expiration Date Of Regulatory Measure:	Not reported	
Termination Date Of Regulatory Measure:	Not reported	
Discharge Name:	Santa Monica Community College District	
Discharge Address:	1900 Pico Blvd	
Discharge City:	Santa Monica	
Discharge State:	California	
Discharge Zip:	90405	
RECEIVED DATE:	Not reported	
PROCESSED DATE:	Not reported	
STATUS CODE NAME:	Not reported	
STATUS DATE:	Not reported	
PLACE SIZE:	Not reported	
PLACE SIZE UNIT:	Not reported	
FACILITY CONTACT NAME:	Not reported	
FACILITY CONTACT TITLE:	Not reported	
FACILITY CONTACT PHONE:	Not reported	
FACILITY CONTACT PHONE EXT:	Not reported	
FACILITY CONTACT EMAIL:	Not reported	
OPERATOR NAME:	Not reported	
OPERATOR ADDRESS:	Not reported	
OPERATOR CITY:	Not reported	

EDR ID Number Database(s) EPA ID Number

OPERATOR ZIP:	Not reported	
OPERATOR CONTACT NAME:	Not reported	
OPERATOR CONTACT TITLE:	Not reported	
OPERATOR CONTACT PHONE:	Not reported	
OPERATOR CONTACT PHONE EXT:	Not reported	
OPERATOR CONTACT EMAIL:	Not reported	
OPERATOR TYPE:	Not reported	
DEVELOPER NAME:	Not reported	
DEVELOPER ADDRESS:	Not reported	
DEVELOPER CITY:	Not reported	
DEVELOPER STATE:	Not reported	
DEVELOPER ZIP:	Not reported	
DEVELOPER CONTACT NAME:	Not reported	
DEVELOPER CONTACT TITLE:	Not reported	
CONSTYPE LINEAR UTILITY IND:	Not reported	
EMERGENCY PHONE NO:	Not reported	
EMERGENCY PHONE EXT:	Not reported	
CONSTYPE ABOVE GROUND IND:	Not reported	
CONSTYPE BELOW GROUND IND:	Not reported	
CONSTYPE CABLE LINE IND:	•	
	Not reported	
CONSTYPE COMM LINE IND: CONSTYPE COMMERTIAL IND:	Not reported	
CONSTITUE COMMERTIAL IND.	Not reported	
	Not reported	
CONSTYPE GAS LINE IND:	Not reported	
	Not reported	
CONSTYPE OTHER DESRIPTION:	Not reported	
CONSTYPE OTHER IND:	Not reported	
CONSTYPE RECONS IND:	Not reported	
CONSTYPE RESIDENTIAL IND:	Not reported	
CONSTYPE TRANSPORT IND:	Not reported	
CONSTYPE UTILITY DESCRIPTION:	Not reported	
CONSTYPE UTILITY IND:	Not reported	
CONSTYPE WATER SEWER IND:	Not reported	
DIR DISCHARGE USWATER IND:	Not reported	
RECEIVING WATER NAME:	Not reported	
CERTIFIER NAME:	Not reported	
CERTIFIER TITLE:	Not reported	
CERTIFICATION DATE:	Not reported	
PRIMARY SIC:	Not reported	
SECONDARY SIC:	Not reported	
TERTIARY SIC:	Not reported	
LA Co. Site Mitigation:		
Facility ID: Not reported		
Site ID: SD000092		
Jurisdiction: County		
Case ID: RO0000096		
Abated: Yes		

Don Thompson 03/09/2004

05/07/2004

Assigned To: Entered Date: Abated Date:

Database(s)

EDR ID Number EPA ID Number

084 NNW 1/8-1/4	SANTA MONICA COMM 1900 PICO BLVD SANTA MONICA, CA 90		CA HAZNET	S112976247 N/A
0.209 mi. 1103 ft.	Site 5 of 8 in cluster O			
Relative: Higher Actual: 149 ft.	HAZNET: envid: Year: GEPAID: Contact: Telephone: Mailing Name: Mailing Address: Mailing City,St,Zip: Gen County: TSD EPA ID: TSD County: Waste Category: Disposal Method: Tons: Cat Decode: Method Decode: Facility County:	S112976247 2009 CAC002639758 MAGBY GIRGIS 3105168100 Not reported 1900 PICO BLVD SANTA MONICA, CA 90405 Not reported AZC950823111 Not reported Asbestos containing waste Landfill Or Surface Impoundment That Will Be Closed As Landfill(To Include On-Site Treatment And/Or Stabilization) 12 Not reported Not reported Not reported Los Angeles)	
N85 WSW 1/8-1/4 0.214 mi. 1131 ft	ROBERT HOLDEN 1310 PEARL ST. SANTA MONICA, CA 90 Site 2 of 2 in cluster N	405	CA HAZNET	S118199114 N/A
WSW 1/8-1/4	1310 PEARL ST.	405	CA HAZNET	
WSW 1/8-1/4 0.214 mi. 1131 ft.	1310 PEARL ST. SANTA MONICA, CA 90 Site 2 of 2 in cluster N	405 S118199114 2014	CA HAZNET	

Database(s)

EDR ID Number EPA ID Number

86 NNE	2231 20TH ST.		CA CHMIRS	S118999788 N/A
1/8-1/4	SANTA MONICA, CA 90405			
0.218 mi.				
1149 ft.				
Relative:	CHMIRS:	40.4000		
Higher	OES Incident Number: OES notification:	16-4393 07/20/2016		
Actual:	OES Date:	Not reported		
154 ft.	OES Time:	Not reported		
	Date Completed:	Not reported		
	Property Use:	Not reported		
	Agency Id Number:	Not reported		
	Agency Incident Number:	Not reported		
	Time Notified: Time Completed:	Not reported		
	Surrounding Area:	Not reported Not reported		
	Estimated Temperature:	Not reported		
	Property Management:	Not reported		
	More Than Two Substances Involved?:	Not reported		
	Resp Agncy Personel # Of Decontaminated:	Not reported		
	Responding Agency Personel # Of Injuries:	Not reported		
	Responding Agency Personel # Of Fatalities:	•		
	Others Number Of Decontaminated:	Not reported		
	Others Number Of Injuries: Others Number Of Fatalities:	Not reported		
	Vehicle Make/year:	Not reported Not reported		
	Vehicle License Number:	Not reported		
	Vehicle State:	Not reported		
	Vehicle Id Number:	Not reported		
	CA DOT PUC/ICC Number:	Not reported		
	Company Name:	Not reported		
	Reporting Officer Name/ID:	Not reported		
	Report Date: Facility Telephone:	Not reported Not reported		
	Waterway Involved:	No		
	Waterway:	Not reported		
	Spill Site:	Residence		
	Cleanup By:	Responsible Party		
	Containment:	Not reported		
	What Happened:	Not reported		
	Туре:	Not reported		
	Measure: Other:	Not reported		
	Туре:	Not reported SEWAGE		
	Measure:	Gal(s)		
	Other:	Not reported		
	Date/Time:	800		
	Year:	2016		
	Agency:	City of Santa Monica		
	Incident Date:	07/20/2016		
	Admin Agency:	City of Santa Monica		
	Amount: Contained:	Not reported Yes		
	Site Type:	Not reported		
	E Date:	Not reported		
	Substance:	Sewage		
	Quantity Released:	15		

Database(s) EF

EDR ID Number EPA ID Number

S118999788

(Continued)

Unknown: Substance #2: Substance #3: Evacuations: Number of Injuries: Number of Fatalities: #1 Pipeline: #2 Pipeline: #3 Pipeline: #1 Vessel >= 300 Tons: #2 Vessel >= 300 Tons: #3 Vessel >= 300 Tons: Evacs: Injuries: Fatals: Comments: Description:

Not reported Not reported Not reported Not reported Not reported Not reported No No No No No No No No No Not reported RP states, "Due to a blockage of a private lateral due to roots, approx 15 gallons of sewage was released. No waterways or storm drains impacted by the release. The release has been contained. The responsible party will be conducting cleanup of the releas

> CA CHMIRS S117454553 N/A

P87 SSW 1/8-1/4 0.219 mi. 1156 ft.	2615 EUCLID STREET SANTA MONICA, CA 90405 Site 1 of 2 in cluster P	
Relative: Lower	CHMIRS: OES Incident Number:	4-6657
Actual: 132 ft.	OES notification: OES Date: OES Time: Date Completed: Property Use: Agency Id Number: Agency Incident Number: Time Notified: Time Completed: Surrounding Area: Estimated Temperature: Property Management: More Than Two Substances Involved?: Resp Agncy Personel # Of Decontaminated: Responding Agency Personel # Of Injuries: Responding Agency Personel # Of Fatalities: Others Number Of Decontaminated: Others Number Of Injuries: Others Number Of Injuries: Vehicle Make/year: Vehicle License Number: Vehicle Id Number:	Not reported Not reported Not reported Not reported Not reported Not reported
	CA DOT PUC/ICC Number: Company Name: Reporting Officer Name/ID: Report Date:	Not reported Not reported Not reported Not reported Not reported

Database(s)

EDR ID Number EPA ID Number

S117454553

(Continued)

Site

Facility Telephone: Waterway Involved: Waterway: Spill Site: Cleanup By: Containment: What Happened: Type: Measure: Other: Type: Measure: Other: Date/Time: Year: Agency: Incident Date: Admin Agency: Amount: Contained: Site Type: E Date: Substance: Quantity Released: Unknown: Substance #2: Substance #3: Evacuations: Number of Injuries: Number of Fatalities: #1 Pipeline: #2 Pipeline: #3 Pipeline: #1 Vessel >= 300 Tons: #2 Vessel >= 300 Tons: #3 Vessel >= 300 Tons: Evacs: Injuries: Fatals: Comments: Description:

Not reported Yes Storm Drain Residence No Not reported Not reported Not reported Not reported Not reported SEWAGE Gal(s) Not reported 812 2014 City of Santa Monica 11/21/2014 Not reported Not reported Yes Storm Drain Not reported Sewage, Raw 340 Not reported Not reported Not reported Not reported Not reported Not reported No No No No No No No Blockage No Not reported Caller states a root blockage occurred in a city sewer main causing an overflow through a manhole cover and into a nearby storm drain. The storm drain is diverted back into a sewer line (Rose Avenue Diversion). A clean-up has been completed.

P88 SSW 1/8-1/4 0.219 mi.	2621 EUCLID AVENUE SANTA MONICA, CA 90405		CA CHN
1156 ft.	Site 2 of 2 in cluster P		
Relative:	CHMIRS:		
Lower	OES Incident Number:	4-1924	
	OES notification:	04/01/2014	
Actual:	OES Date:	Not reported	
132 ft.	OES Time:	Not reported	
	Date Completed:	Not reported	

A CHMIRS S116778461 N/A

Database(s)

EDR ID Number **EPA ID Number**

S116778461

(Continued)

Site

Property Use: Agency Id Number: Agency Incident Number: Time Notified: Time Completed: Surrounding Area: Estimated Temperature: **Property Management:** More Than Two Substances Involved?: Resp Agncy Personel # Of Decontaminated: Responding Agency Personel # Of Injuries: Responding Agency Personel # Of Fatalities: Not reported Others Number Of Decontaminated: Others Number Of Injuries: Others Number Of Fatalities: Vehicle Make/year: Vehicle License Number: Vehicle State: Vehicle Id Number: CA DOT PUC/ICC Number: Company Name: Reporting Officer Name/ID: Report Date: Facility Telephone: Waterway Involved: Waterway: Spill Site: Cleanup By: Containment: What Happened: Type: Measure: Other: Type: Measure: Other: Date/Time: Year: Agency: Incident Date: Admin Agency: Amount: Contained: Site Type: E Date: Substance: Quantity Released: Unknown: Substance #2: Substance #3: Evacuations: Number of Injuries: Number of Fatalities: #1 Pipeline: #2 Pipeline: #3 Pipeline: No #1 Vessel >= 300 Tons:

Not reported No Not reported Residence No Not reported Not reported Not reported Not reported Not reported SEWAGE Gal(s) Not reported 900 2014 City of Santa Monica 4/1/2014 Not reported Not reported Yes Not reported Not reported Raw Sewage 750 Not reported Not reported Not reported Not reported Not reported Not reported No No No

Map ID Direction		MAP FINDINGS		
Distance Elevation	Site		Database(s)	EDR ID Number EPA ID Number
	(Continued) #2 Vessel >= 300 Tons: #3 Vessel >= 300 Tons: Evacs: Injuries: Fatals: Comments: Description:	No No No Blockage No Not reported Caller states a roots blockage on a sewer r line resulted in the release of 750 gallons of raw sewage out of a man hole. Clean up is complete and the release was returned bac the sewer system.	f	S116778461
K89 West 1/8-1/4 0.222 mi. 1173 ft.	BUCKWHEAT CARPET CLEANERS 1319 PACIFIC ST SANTA MONICA, CA 90405 Site 2 of 2 in cluster K	EDR	Hist Cleaner	1018891688 N/A
Relative:	EDR Hist Cleaner			
Lower Actual: 136 ft.	Year: Name: 1986 BUCKWHEAT CARPET CLEANERS 1987 BUCKWHEAT CARPET CLEANERS 1988 BUCKWHEAT CARPET CLEANERS 1989 BUCKWHEAT CARPET CLEANERS 1990 BUCKWHEAT CARPET CLEANERS 1991 BUCKWHEAT CARPET CLEANERS 1993 BUCKWHEAT CARPET CLEANERS 1994 BUCKWHEAT CARPET CLEANERS 1995 BUCKWHEAT CARPET CLEANERS	 Carpet And Upholstery Cleaning 		
M90 East 1/8-1/4 0.223 mi.	2020 OAK STREET SANTA MONICA, CA 90401		CA CHMIRS	S107449123 N/A
1177 ft.	Site 2 of 2 in cluster M CHMIRS:			
Relative: Lower	OES Incident Number: OES notification:	4-5005 09/27/2004		
Actual: 141 ft.	OES Notification: OES Date: OES Time: Date Completed: Property Use: Agency Id Number: Agency Incident Number: Time Notified:	Not reported Not reported Not reported Not reported Not reported Not reported		

Not reported

Time Notified:

Time Completed:

Surrounding Area:

Estimated Temperature:

More Than Two Substances Involved?:

Responding Agency Personel # Of Injuries:

Resp Agncy Personel # Of Decontaminated: Not reported

Responding Agency Personel # Of Fatalities: Not reported

Property Management:

Database(s)

EDR ID Number EPA ID Number

(Continued)

Site

Others Number Of Decontaminated: Others Number Of Injuries: Others Number Of Fatalities: Vehicle Make/year: Vehicle License Number: Vehicle State: Vehicle Id Number: CA DOT PUC/ICC Number: Company Name: Reporting Officer Name/ID: Report Date: Facility Telephone: Waterway Involved: Waterway: Spill Site: Cleanup By: Containment: What Happened: Type: Measure: Other: Date/Time: Year: Agency: Incident Date: Admin Agency: Amount: Contained: Site Type: E Date: Substance: Gallons: Unknown: Substance #2: Substance #3: Evacuations: Number of Injuries: Number of Fatalities: #1 Pipeline: #2 Pipeline: #3 Pipeline: #1 Vessel >= 300 Tons: #2 Vessel >= 300 Tons: #3 Vessel >= 300 Tons: Evacs: Injuries: Fatals: Comments: Description:

Not reported **Reporting Party** Not reported Not reported Not reported Not reported Not reported Not reported 2004 City of Santa Monica 9/26/200412:00:00 AM Not reported Not reported Yes Residence Not reported sewage 100 0 Not reported Not reported 0 0 0 Not reported Overflowed from a manhole due to a blockage.

S107449123

Database(s)

EDR ID Number EPA ID Number

Q91	GUIDO LAMELL			CA HAZNET	S113780387
NE	2402 21ST ST				N/A
1/8-1/4 0.231 mi.	SANTA MONICA, CA 90	405			
1218 ft.	Site 1 of 3 in cluster Q				
Relative:	HAZNET:				
Higher	envid:	S113780387			
Actual:	Year: GEPAID:	2012 CAC002694450			
150 ft.	Contact:	GUIDO LAMELL			
	Telephone:	3104522455			
	Mailing Name:	Not reported			
	Mailing Address:	1119 PINE ST	2405		
	Mailing City,St,Zip: Gen County:	SANTA MONICA, CA 90 Los Angeles	J405		
	TSD EPA ID:	AZC950823111			
	TSD County:	99			
	Waste Category:	Not reported			
	Disposal Method:		oundment That Will Be Closed As Landfill(To	0	
	Tons:	Include On-Site Treatme 0.8	ent And/Or Stabilization)		
	Cat Decode:	Not reported			
	Method Decode:	Not reported			
	Facility County:	Los Angeles			
O92				CA CHMIRS	S106389622
		STORAGE SHED SANT	A MONICA CITY COLLEGE		N/A
1/8-1/4 0.238 mi.	SANTA MONICA, CA				
1255 ft.	Site 6 of 8 in cluster O				
Relative:	CHMIRS:				
Higher	OES Incident Numb	er:	976		
	OES notification:		Not reported		
Actual: 147 ft.	OES Date:		7/5/1994		
147 10	OES Time: Date Completed:		02:44:46 PM Not reported		
	Property Use:		Not reported		
	Agency Id Number:		Not reported		
	Agency Incident Nu	mber:	Not reported		
	Time Notified: Time Completed:		Not reported		
	Surrounding Area:		Not reported Not reported		
	Estimated Tempera	ture:	Not reported		
	Property Manageme	ent:	Not reported		
	More Than Two Sub		Not reported		
		el # Of Decontaminated: / Personel # Of Injuries:	Not reported Not reported		
		Personel # Of Fatalities:	•		
	Others Number Of [Not reported		
	Others Number Of I		Not reported		
	Others Number Of F	atalities:	Not reported		
	Vehicle Make/year: Vehicle License Nur	nher.	Not reported Not reported		
	Vehicle State:		Not reported		
	Vehicle Id Number:		Not reported		
	CA DOT PUC/ICC N	Number:	Not reported		
	Company Name:		Not reported		
	Reporting Officer Na	ame/ID.	Not reported		

Database(s)

EDR ID Number EPA ID Number

S106389622

(Continued)

Site

Report Date: Facility Telephone: Waterway Involved: Waterway: Spill Site: Cleanup By: Containment: What Happened: Type: Measure: Other: Date/Time: Year: Agency: Incident Date: Admin Agency: Amount: Contained: Site Type: E Date: Substance: Unknown: Substance #2: Substance #3: Evacuations: Number of Injuries: Number of Fatalities: #1 Pipeline: #2 Pipeline: #3 Pipeline: #1 Vessel >= 300 Tons: #2 Vessel >= 300 Tons: #3 Vessel >= 300 Tons: Evacs: Injuries: Fatals: Comments: Description:

Not reported Not reported YES Not reported Not reported SANTA MONICA FD Not reported Not reported CHEMICAL Not reported Not reported Not reported 1994 LA CITY FD 1151 7/5/94 Not reported LESS THAN 1 GAL NO OTHER Not reported CHLORINE Not reported Not reported Not reported NO NO NO Not reported CONTAINER SPILLED IN STORAGE SHED. CAUSE UNKNOWN

O93 CITY OF SANTA MONICA/HAZ MATERIALS NNW 1700 PICO BLVD 1/8-1/4 SANTA MONICA, CA 90405 0.238 mi. 1255 ft. Site 7 of 8 in cluster O HAZNET: Relative: S112935614 envid: Higher Year: 2004 Actual: CAC002574472 GEPAID: 147 ft. Contact: ALAN RODRIGUEZ Telephone: 3104588255 Mailing Name: Not reported Mailing Address: 200 SANTA MONICA PIER STE J Mailing City, St, Zip: SANTA MONICA, CA 90405 Gen County: Not reported TSD EPA ID: CAD008302904 TSD County: Not reported

Off-specification, aged or surplus inorganics

Waste Category:

CA HAZNET S112935614 N/A

Map ID Direction	MAP FI	INDINGS	
Distance Elevation	Site	Database(s)	EDR ID Number EPA ID Number
	CITY OF SANTA MONICA/HAZ MATERIALS (Continue	ed)	S112935614
	Disposal Method:Transfer StationTons:0.62Cat Decode:Not reportedMethod Decode:Not reportedFacility County:Los Angeles		
R94 ENE 1/8-1/4 0.242 mi. 1276 ft.	BURNS WM 2102 OCEAN PARK BLVD SANTA MONICA, CA Site 1 of 7 in cluster R	EDR Hist Cleaner	1009146522 N/A
Relative:	EDR Hist Cleaner		
Higher	Year: Name:	Туре:	
Actual: 143 ft.	1948 BURNS WM 1948 BURNS WM	CLOTHES PRESSERS AND CLEANERS	
S95 NW	THOMPSON S QUALITY CLEANERS 1654 PICO BLVD	EDR Hist Cleaner	1009145748 N/A
1/8-1/4 0.245 mi.	SANTA MONICA, CA		
1295 ft.	Site 1 of 6 in cluster S		
Relative: Higher	EDR Hist Cleaner		
Actual: 144 ft.	Year: Name: 1948 MARKS G A 1948 MARKS G A 1954 THOMPSON S QUALITY CLEANERS 1954 THOMPSON S QUALITY CLEANERS	Type: CLOTHES PRESSERS AND CLEANERS CLOTHES PRESSERS AND CLEANERS CLEANERS AND DYERS CLEANERS AND DYERS	
R96 East 1/8-1/4 0.246 mi.	J & B CLEANERS 2100 OCEAN PARK BLVD SANTA MONICA, CA	EDR Hist Cleaner	1009143770 N/A
1297 ft.	Site 2 of 7 in cluster R EDR Hist Cleaner		
Relative: Lower		T	
Actual:	Year: Name: 1954 J & B CLEANERS	Type: CLEANERS AND DYERS	
142 ft.	1954 J & B CLEANERS	CLEANERS AND DYERS	

Map ID		MAP FIN	IDINGS		
Direction Distance Elevation	Site	ų		Database(s)	EDR ID Number EPA ID Number
S97 NW 1/8-1/4 0.248 mi.	SALMON R B 1602 PICO BLVD SANTA MONICA, CA			EDR Hist Auto	1009020381 N/A
1308 ft.	Site 2 of 6 in cluster S				
Relative: Lower	EDR Hist Auto Year: Name:				
Actual: 141 ft.	1933 ELIAS ABDO 1933 ELIAS ABDO 1936 CRANE JACK 1936 CRANE JACK 1936 CRANE JACK 1940 DEATON V A 1940 DEATON V A 1948 SALMON R B 1948 JIN DIVAAN 1948 SALMON R B	RA WIONICA WILLIAM RA WIONICA WILLIAM	Type: GASOLINE AND OIL SE GASOLINE AND OIL SE GASOLINE AND OIL SE GASOLINE AND OIL SE GASOLINE AND OIL SE AUTO REPAIRS GASOLINE AND OIL SE AUTOMOBILE REPAIRI GASOLINE AND OIL SE	RVICE STATIONS RVICE STATIONS RVICE STATIONS RVICE STATIONS RVICE STATIONS RVICE STATIONS NG	
S98 NW 1/8-1/4 0.249 mi. 1317 ft.	HILAIEL A E 1602 PICO BLVD OCEAN PARK, CA Site 3 of 6 in cluster S			EDR Hist Auto	1009052026 N/A
Relative:	EDR Hist Auto				
Lower Actual: 141 ft.	Year: Name: 1928 HILAIEL A E		Type: GASOLINE AND OIL SE	RVICE STATIONS	
O99 NNW 1/4-1/2 0.251 mi. 1324 ft.	STEANS BERNARD J 1713 PICO BLVD SANTA MONICA, CA 90304 Site 8 of 8 in cluster O	1		EDR Hist Cleaner	1018518943 N/A
Relative: Higher	EDR Hist Cleaner				
Actual: 148 ft.	Year: Name: 1969 STEANS BERN 1970 STEANS BERN 1971 STEANS BERN 1972 STEANS BERN	NARD J NARD J	Type: Coin-Operated Laundries Coin-Operated Laundries Coin-Operated Laundries Coin-Operated Laundries	s And Cleaning s And Cleaning	
S100 NW 1/4-1/2 0.251 mi. 1326 ft.	OMEGA CLEANER 1703 PICO BLVD SANTA MONICA, CA 90405 Site 4 of 6 in cluster S	5		EDR Hist Cleaner	1018409315 N/A
Relative:	EDR Hist Cleaner				
Higher	Year: Name:		Туре:		

Year:Name:Actual:1986OMEGA CLEANER147 ft.1987OMEGA CLEANER1988OMEGA CLEANER

Type: Drycleaning Plants, Except Rugs Drycleaning Plants, Except Rugs Drycleaning Plants, Except Rugs

Database(s)

EDR ID Number EPA ID Number

1018409315

OMEGA CLEANER (Continued)

1989	OMEGA CLEANER	Drycleaning Plants, Except Rugs
1990	OMEGA CLEANER	Drycleaning Plants, Except Rugs
1991	OMEGA CLEANER	Drycleaning Plants, Except Rugs
1992	OMEGA CLEANER	Drycleaning Plants, Except Rugs
1993	OMEGA CLEANER	Drycleaning Plants, Except Rugs

S101 NW 1/4-1/2 0.251 mi.	OMEGA CLEANERS 1703 PICCO SANTA MONICA, CA 90	405	CA HAZNET	S113064020 N/A
1326 ft.	Site 5 of 6 in cluster S			
Relative: Higher	HAZNET: envid: Year:	S113064020 2002		
Actual: 147 ft.	GEPAID: Contact: Telephone: Mailing Name: Mailing Address: Mailing City,St,Zip: Gen County: TSD EPA ID: TSD County: Waste Category: Disposal Method: Tons: Cat Decode: Method Decode: Facility County:	CAL000112521 DEACT NON-DELIV. PER 95 FEES - 3103929496 Not reported 1703 PICCO SANTA MONICA, CA 904050000 Not reported CAD981402522 Not reported Photochemicals/photoprocessing waste Recycler 0.25 Not reported Not reported Not reported Los Angeles		
S102 NW 1/4-1/2 0.251 mi. 1326 ft.	OMEGA CLEANERS 1703 PICO BLVD SANTA MONICA, CA 90 Site 6 of 6 in cluster S	405	RCRA-SQG FINDS ECHO	1000904868 CA0000142323
Relative: Higher	RCRA-SQG: Date form received	by agency:03/09/1994		
Actual: 147 ft.	Facility name: Facility address: EPA ID: Mailing address: Contact: Contact address: Contact country: Contact country: Contact telephone: Contact email: EPA Region: Classification: Description:	OMEGA CLEANERS 1703 PICO BLVD SANTA MONICA, CA 90405 CA0000142323 PICO BLVD SANTA MONICA, CA 90405 JIN WOO PARK 1703 PICO BLVD SANTA MONICA, CA 90405 US (310) 392-9496 Not reported 09 Small Small Quantity Generator Handler: generates more than 100 and less than 1000 kg	of bozordous	

hazardous waste at any time; or generates 100 kg or less of hazardous

EDR ID Number Database(s) EPA ID Number

OMEGA CLEANERS (Continued)

1000904868

waste during any calendar month, and accumulates more than 1000 kg of hazardous waste at any time

JIN WOO PARK
1703 PICO BLVD
SANTA MONICA, CA 90405
Not reported
(310) 392-9496
Private
Owner
Not reported
Not reported

Handler Activities Summary:

U.S. importer of hazardous waste:	No
Mixed waste (haz. and radioactive):	No
Recycler of hazardous waste:	No
Transporter of hazardous waste:	No
Treater, storer or disposer of HW:	No
Underground injection activity:	No
On-site burner exemption:	No
Furnace exemption:	No
Used oil fuel burner:	No
Used oil processor:	No
User oil refiner:	No
Used oil fuel marketer to burner:	No
Used oil Specification marketer:	No
Used oil transfer facility:	No
Used oil transporter:	No

Violation Status:

No violations found

FINDS:

Registry ID: 110002614733

Environmental Interest/Information System

RCRAInfo is a national information system that supports the Resource Conservation and Recovery Act (RCRA) program through the tracking of events and activities related to facilities that generate, transport, and treat, store, or dispose of hazardous waste. RCRAInfo allows RCRA program staff to track the notification, permit, compliance, and corrective action activities required under RCRA.

<u>Click this hyperlink</u> while viewing on your computer to access 1 additional FINDS: record(s) in the EDR Site Report.

ECHO: Envid: Registry ID: DFR URL:

1000904868 110002614733 http://echo.epa.gov/detailed-facility-report?fid=110002614733

Reporting Officer Name/ID:

MAP FINDINGS

Database(s)

EDR ID Number EPA ID Number

Q103	ANDRES WILLE			CA HAZNET	S113458713
NE	2421 21ST ST				N/A
1/4-1/2 0.252 mi.	SANTA MONICA, CA 90)405			
1328 ft.	Site 2 of 3 in cluster Q				
Relative:	HAZNET:				
Higher	envid:	S113458713			
	Year:	2010			
Actual: 150 ft.	GEPAID:	CAC002650909			
150 11.	Contact:	ANDRES WILLE			
	Telephone:	3102041720			
	Mailing Name:	Not reported 2421 21ST ST			
	Mailing Address: Mailing City,St,Zip:	SANTA MONICA, CA 9	04052711		
	Gen County:	Not reported	5-052711		
	TSD EPA ID:	AZC950823111			
	TSD County:	Not reported			
	Waste Category:	Asbestos containing wa	ste		
	Disposal Method:		oundment That Will Be Closed As Landfill(To	0	
		Include On-Site Treatme	ent And/Or Stabilization)		
	Tons:	1.6			
	Cat Decode:	Not reported			
	Method Decode:	Not reported			
	Facility County:	Los Angeles			
T104 WNW 1/4-1/2 0.252 mi. 1332 ft. Relative: Lower	1510 PICO BLVD. SANTA MONICA, CA 90 Site 1 of 15 in cluster T CHMIRS: OES Incident Numb OES notification:		16-4837 08/09/2016	CA CHMIRS	S119000112 N/A
Actual:	OES Date:		Not reported		
140 ft.	OES Time:		Not reported		
	Date Completed:		Not reported		
	Property Use:		Not reported		
	Agency Id Number:		Not reported		
	Agency Incident Nu	mber:	Not reported		
	Time Notified: Time Completed:		Not reported Not reported		
	Surrounding Area:		Not reported		
	Estimated Tempera	ture:	Not reported		
	Property Manageme		Not reported		
	More Than Two Sub		Not reported		
	1 0 1	el # Of Decontaminated:	Not reported		
		Personel # Of Injuries:	Not reported		
	1 0 0 ,	Personel # Of Fatalities:	•		
	Others Number Of [Not reported		
	Others Number Of I	,	Not reported		
	Others Number Of F Vehicle Make/year:	atailles.	Not reported Not reported		
	Vehicle License Nur	mber:	Not reported		
	Vehicle State:		Not reported		
	Vehicle Id Number:		Not reported		
	CA DOT PUC/ICC	Number:	Not reported		
	Company Name:		Not reported		
	Reporting Officer Name/ID:		Not reported		

Not reported

Database(s)

EDR ID Number EPA ID Number

S119000112

(Continued)

Site

Report Date: Facility Telephone: Waterway Involved: Waterway: Spill Site: Cleanup By: Containment: What Happened: Type: Measure: Other: Type: Measure: Other: Date/Time: Year: Agency: Incident Date: Admin Agency: Amount: Contained: Site Type: E Date: Substance: Quantity Released: Unknown: Substance #2: Substance #3: Evacuations: Number of Injuries: Number of Fatalities: #1 Pipeline: #2 Pipeline: #3 Pipeline: #1 Vessel >= 300 Tons: #2 Vessel >= 300 Tons: #3 Vessel >= 300 Tons: Evacs: Injuries: Fatals: Comments: Description:

Not reported Not reported No None. School Reporting Party Not reported Not reported Not reported Not reported Not reported SEWAGE Gal(s) Not reported 400 2016 City of Santa Monica 08/09/2016 City of Santa Monica Not reported Yes None. Not reported Sewage 1,200 Not reported Not reported Not reported Not reported Not reported Not reported No No No No No No No No No Not reported A private lateral blockage occurred due to roots in the system. The sewage release impacted a parking lot and a building. A cleanup by the City of Santa Monica is in progress. The blockage has been cleared and no waterways were impacted.

Q105 NE 1/4-1/2 0.252 mi. 1333 ft.	JUSTIN MASTRANGELO 2415 21ST ST SANTA MONICA, CA 90405 Site 3 of 3 in cluster Q		
Relative: Higher	HAZNET: envid: Year:	S118932591 2015	
Actual: 150 ft.	GEPAID: Contact:	CAC002835265 JUSTIN MASTRANGELO	

CA HAZNET S118932591 N/A

Database(s)

EDR ID Number EPA ID Number

S118932591

JUSTIN MASTRANGELO (Continued)

Telephone: Mailing Name:	3104874214 Not reported
Mailing Address:	2415 21ST ST
0	
Mailing City,St,Zip:	SANTA MONICA, CA 90405
Gen County:	Los Angeles
TSD EPA ID:	CAD009007626
TSD County:	Los Angeles
Waste Category:	Asbestos containing waste
Disposal Method:	Landfill Or Surface Impoundment That Will Be Closed As Landfill(To Include On-Site Treatment And/Or Stabilization)
Tons:	0.23
Cat Decode:	Asbestos containing waste
Method Decode:	Landfill Or Surface Impoundment That Will Be Closed As Landfill(To Include On-Site Treatment And/Or Stabilization)
Facility County:	Los Angeles

U106

S 1 0	J106 South /4-1/2 J.256 mi. 352 ft.	1348 ASHLAND AVE SANTA MONICA, CA Site 1 of 2 in cluster U	
	Relative: .ower	CHMIRS: OES Incident Number:	7-6705
		OES notification:	10/31/2007
A	Actual:	OES Date:	Not reported
1	32 ft.	OES Time:	Not reported
		Date Completed:	Not reported
		Property Use:	Not reported
		Agency Id Number:	Not reported
		Agency Incident Number:	Not reported
		Time Notified:	Not reported
		Time Completed:	Not reported
		Surrounding Area:	Not reported
		Estimated Temperature:	Not reported
		Property Management:	Not reported
		More Than Two Substances Involved?:	Not reported
		Resp Agncy Personel # Of Decontaminated:	Not reported
		Responding Agency Personel # Of Injuries:	Not reported
		Responding Agency Personel # Of Fatalities:	Not reported
		Others Number Of Decontaminated:	Not reported
		Others Number Of Injuries:	Not reported
		Others Number Of Fatalities:	Not reported
		Vehicle Make/year:	Not reported
		Vehicle License Number:	Not reported
		Vehicle State:	Not reported
		Vehicle Id Number:	Not reported
		CA DOT PUC/ICC Number:	Not reported
		Company Name:	Not reported
		Reporting Officer Name/ID:	Not reported
		Report Date:	Not reported
		Facility Telephone:	Not reported
		Waterway Involved:	Not reported
		Waterway:	Not reported
		Spill Site:	Not reported
		Cleanup By:	Reporting Party
		Containment:	Not reported
		What Happened:	Not reported

CA CHMIRS \$109036081 N/A

Database(s)

EDR ID Number **EPA ID Number**

S109036081

(Continued)

ontinued)	
Type:	Not reported
Measure:	Not reported
Other:	Not reported
Date/Time:	Not reported
Year:	2007
Agency:	City of Santa Monica
Incident Date:	10/30/2007 12:00:00 AM
Admin Agency:	City of Santa Monica
Amount:	Not reported
Contained:	Yes
Site Type:	Other
E Date:	Not reported
Substance:	Sewage
Gallons:	10
Unknown:	0
Substance #2:	Not reported
Substance #3:	Not reported
Evacuations:	0
Number of Injuries:	0
Number of Fatalities:	0
#1 Pipeline:	Not reported
#2 Pipeline:	Not reported
#3 Pipeline:	Not reported
#1 Vessel >= 300 Tons:	Not reported
#2 Vessel >= 300 Tons:	Not reported
#3 Vessel >= 300 Tons:	Not reported
Evacs:	Not reported
Injuries:	Not reported
Fatals:	Not reported
Comments:	Not reported
Description:	Sewage overflowed on to private property

R107 COLORS ON PARADE East 2107 OAK ST 1/4-1/2 SANTA MONICA, CA 90405 0.262 mi. 1381 ft. Site 3 of 7 in cluster R HAZNET: Relative: envid: S113096269 Lower Year: 1998 Actual: GEPAID: CAL000181572 141 ft. STEVEN MAHARD Contact: Telephone: 3104500677 Mailing Name: Not reported Mailing Address: 2107 OAK ST Mailing City, St, Zip:

SANTA MONICA, CA 904050000 Gen County: Not reported CAT000613893 TSD EPA ID: TSD County: Not reported Waste Category: Oxygenated solvents (acetone, butanol, ethyl acetate, etc.) Disposal Method: **Transfer Station** Tons: .0180 Cat Decode: Not reported Method Decode: Not reported Facility County: Los Angeles

S113096269 CA HAZNET N/A

Database(s)

EDR ID Number EPA ID Number

T108 WNW 1/4-1/2 0 263 mi	GEORGE'S TEXACO 1410 PICO BLVD SANTA MONICA, CA 90405			CA LUST CA SWEEPS UST	U003783647 N/A
1388 ft.	Site 2 of 15 in cluster T				
WNW 1/4-1/2 0.263 mi.	1410 PICO BLVD SANTA MONICA, CA 90405 Site 2 of 15 in cluster T LUST REG 4: Region: Regional Board: County: Facility Id: Status: Substance: Substance Quantity: Local Case No: Case Type: Abatement Method Used at Global ID: W Global ID: Staff: Local Agency: Cross Street: Enforcement Type: Date Leak Discovered: Date Leak First Reported: Date Leak First Reported: Date Leak Record Entered: Date Leak Stopped: Date Leak Stopped: Date Leak Stopped: Date Leak Stopped: Date the Case was Closed: How Leak Discovered: How Leak Stopped: Date the Case was Closed: How Leak Stopped: Date the Case was Closed: How Leak Stopped: Date the Case was Closed: How Leak Stopped: Cause of Leak: Leak Source: Operator: Water System: Well Name: Approx. Dist To Production Source of Cleanup Funding Preliminary Site Assessment Pollution Characterization E Remedial Action Underway Post Remedial Action Monit Enforcement Action Date: Hist Max MTBE Conc in Gr Hist Max MTBE Conc in Gr Hist Max MTBE Conc in Gr	T0603701441 Not reported UNK 19033 14TH ST Not reported 1/12/1999 Not reported Not reported 6/25/1999 n Database: OM Not reported Not reported UNK MARC GUIRGUIS Not reported Not reported Not reported Well (ft): pr tworkplan Submitted nt Began: Began: d: : toring Began: d: : toring Began: Not reported Not reported	Not reported 1/21/2000 7/31/2000 Not reported 4722.281169160666066373930 UNK	CA SWEEPS UST	
	Owner Contact: Responsible Party:	Not reported EQUIVA SERVICES			
	RP Address: Program: Lat/Long:	9532 WOODLAWN D LUST 34.0162572 / -1	DR., HUNTINGTON BEACH, CA	92646	
	Local Agency Staff:	UNK			

Database(s)

EDR ID Number EPA ID Number

U003783647

GEORGE'S TEXACO (Continued)

Beneficial Use:	Not reported
Priority:	Not reported
Cleanup Fund Id:	Not reported
Suspended:	Not reported
Assigned Name:	Not reported
Summary:	Not reported

SWEEPS UST:

NEE! 0 001.	
Status:	Active
Comp Number:	6151
Number:	2
Board Of Equalization:	Not reported
Referral Date:	02-25-93
Action Date:	02-25-93
Created Date:	02-29-88
Owner Tank Id:	Not reported
SWRCB Tank Id:	Not reported
Tank Status:	Not reported
Capacity:	Not reported
Active Date:	Not reported
Tank Use:	Not reported
STG:	Not reported
Content:	Not reported
Number Of Tanks:	Not reported

CA SWEEPS UST S101584789 CA FID UST N/A

T109 WNW 1/4-1/2 0.263 mi. 1388 ft.	TEXACO STATION #0341 1410 PICO BLVD SANTA MONICA, CA 90405 Site 3 of 15 in cluster T	5
Relative: Lower Actual: 138 ft.	SWEEPS UST: Status: Comp Number: Number: Board Of Equalization: Referral Date: Action Date: Created Date: Owner Tank Id: SWRCB Tank Id: Tank Status: Capacity: Active Date: Tank Use: STG: Content: Number Of Tanks:	Active 17127 1 44-000217 02-12-91 02-12-91 02-29-88 19033017127001 19-033-017127-000001 A 550 02-12-91 OIL W WASTE OIL 5 Active
	Comp Number: Number: Board Of Equalization: Referral Date: Action Date: Created Date: Owner Tank Id:	17127 1

Database(s)

EDR ID Number EPA ID Number

ACO STATION #0341 (Continued)		
SWRCB Tank Id: Tank Status: Capacity: Active Date: Tank Use: STG: Content: Number Of Tanks: Status: Comp Number: Number:	19-033-017127-000002 A 10000 02-12-91 M.V. FUEL P REG UNLEADED Not reported Active 17127 1	
Board Of Equalization: Referral Date: Action Date: Created Date: Owner Tank Id: SWRCB Tank Id: Tank Id:	02-12-91 02-12-91 02-29-88 19033017127003 19-033-017127-000003	
Tank Status: Capacity: Active Date: Tank Use: STG: Content: Number Of Tanks:	A 10000 02-12-91 M.V. FUEL P LEADED Not reported	
Status: Comp Number: Number: Board Of Equalization: Referral Date: Action Date: Created Date: Owner Tank Id: SWRCB Tank Id: Tank Status: Capacity: Active Date: Tank Use: STG: Content: Number Of Tanks:	Active 17127 1 44-000217 02-12-91 02-29-88 19033017127004 19-033-017127-000005 A 10000 02-12-91 M.V. FUEL P REG UNLEADED Not reported	
Status: Comp Number: Number: Board Of Equalization: Referral Date: Action Date: Created Date: Owner Tank Id: SWRCB Tank Id: Tank Status: Capacity: Active Date: Tank Use: STG:	Active 17127 1 44-000217 02-12-91 02-29-88 19033017127005 19-033-017127-000007 A 10000 02-12-91 M.V. FUEL P	

S101584789

Database(s)

EDR ID Number **EPA ID Number**

S101584789

TEXACO STATION #0341 (Continued)

	(Continueu)
Content:	DIESEL
Number Of Tanks:	Not reported
CA FID UST:	
Facility ID:	19015636
Regulated By:	UTNKA
Regulated ID:	00017127
Cortese Code:	Not reported
SIC Code:	Not reported
Facility Phone:	2134529967
Mail To:	Not reported
Mailing Address:	POBOX
Mailing Address 2:	Not reported
Mailing City, St, Zip:	SANTA MONICA 90405
Contact:	Not reported
Contact Phone:	Not reported
DUNs Number:	Not reported
NPDES Number:	Not reported
EPA ID:	Not reported
Comments:	Not reported
Status:	Active
	10015000
Facility ID:	19015636
Regulated By:	UTNKA Natura anta d
Regulated ID:	Not reported
Cortese Code:	Not reported
SIC Code:	Not reported 2134529967
Facility Phone: Mail To:	Not reported
Mailing Address:	1410 PICO BLVD
Mailing Address 2:	Not reported
Mailing City,St,Zip:	SANTA MONICA 904050000
Contact:	Not reported
Contact Phone:	Not reported
DUNs Number:	Not reported
NPDES Number:	Not reported
EPA ID:	Not reported
Comments:	Not reported
Status:	Active

T110 WNW 1/4-1/2 0.263 mi. 1388 ft.	TEXACO 1410 PICO BLVD SANTA MONICA, CA Site 4 of 15 in cluster	т		
Relative:	RGA LUST:			
Lower		2012	TEXACO	1410 PICO BLVD
		2011	TEXACO	1410 PICO BLVD
Actual:		2010	TEXACO	1410 PICO BLVD
138 ft.		2009	TEXACO	1410 PICO BLVD
		2008	TEXACO	1410 PICO BLVD
		2007	TEXACO	1410 PICO BLVD
		2006	TEXACO	1410 PICO BLVD
		2005	TEXACO	1410 PICO BLVD
		2003	TEXACO	1410 PICO BLVD
		2002	TEXACO	1410 PICO BLVD

CA RGA LUST S114701257 N/A

Map ID			MAP FIND	INGS		
Direction Distance Elevation	Site	L			Database(s)	EDR ID Number EPA ID Number
	TEXACO (Co	ontinued) 2001 2000 1998 1997 1996 1995	TEXACO 1410 PICO BLV TEXACO 1410 PICO BLV	D D D D		S114701257
T111 WNW 1/4-1/2 0.263 mi. 1388 ft.	1410 PICO BL	CA, CA 90405	;		EDR Hist Auto	1021924803 N/A
Relative: Lower Actual: 138 ft.	EDR Hist A 1974 \$ 1975 \$ 1976 \$ 1977 \$ 1978 \$ 1979 \$ 1979 \$ 1989 \$ 1989 \$ 1991 \$	uto SYNANON FOUI SYNANON FOUI SYNANON FOUI SYNANON FOUI SYNANON FOUI SYNANON FOUI SYNANON FOUI WESTSIDE INTE WESTSIDE INTE WESTSIDE INTE	NDATION INC NDATION INC NDATION INC NDATION INC NDATION INC	Type: Gasoline Service Stations Gasoline Service Stations Gasoline Service Stations Gasoline Service Stations Gasoline Service Stations Gasoline Service Stations Gasoline Service Stations General Automotive Repair General Automotive Repair General Automotive Repair General Automotive Repair	Shops Shops	
T112 WNW 1/4-1/2 0.263 mi. 1388 ft. Relative: Lower Actual: 138 ft.	MARC GUIRG 1410 PICO BL SANTA MONI Site 6 of 15 in RGA LUST	LVD CA, CA cluster T 2012 2011 2010 2009 2008	MARC GUIRGUIS TEXACO MARC GUIRGUIS TEXACO MARC GUIRGUIS TEXACO MARC GUIRGUIS TEXACO MARC GUIRGUIS TEXACO	1410 PICO BLVD 1410 PICO BLVD 1410 PICO BLVD 1410 PICO BLVD 1410 PICO BLVD 1410 PICO BLVD	CA RGA LUST	S114647299 N/A
		2007 2006 2005 2003 2002 2001 2000	MARC GUIRGUIS TEXACO MARC GUIRGUIS TEXACO MARC GUIRGUIS TEXACO MARC GUIRGUIS TEXACO MARC GUIRGUIS TEXACO MARC GUIRGUIS TEXACO	1410 PICO BLVD 1410 PICO BLVD 1410 PICO BLVD 1410 PICO BLVD 1410 PICO BLVD 1410 PICO BLVD 1410 PICO BLVD		

Map ID Direction			
Distance			
Elevation	Site		

Database(s)

T113 WNW 1/4-1/2 0.263 mi.	MARC GUIRGUIS TEXA 1410 PICO BLVD SANTA MONICA, CA 90		FINDS	1023227371 N/A
0.263 ml. 1388 ft.	Site 7 of 15 in cluster T			
Relative: Lower	FINDS:			
Actual:	Registry ID:	110065141956		
138 ft.		est/Information System TATE MASTER		
		lick this hyperlink while viewing on your computer to access additional FINDS: record(s) in the EDR Site Report.		
T114 WNW 1/4-1/2 0.263 mi.	TEXACO REFINING AND 1410 PICO SANTA MONICA, CA 90		CA HAZNET	S113041036 N/A
1388 ft.	Site 8 of 15 in cluster T			
Relative:	HAZNET:			
Lower	envid: Year:	S113041036 2000		
Actual: 138 ft.	GEPAID: Contact: Telephone:	CAL000047462 ED DINKFELD 8185052802		
	Mailing Name: Mailing Address:	Not reported PO BOX 4453		
	Mailing City, St, Zip:	HOUSTON, TX 772104453		
	Gen County: TSD EPA ID:	Not reported CAD982484933		
	TSD County:	Not reported		
	Waste Category:	Empty containers less than 30 gallons		
	Disposal Method: Tons:	Disposal, Other 2.5		
	Cat Decode:	Not reported		
	Method Decode: Facility County:	Not reported Los Angeles		
	envid:	S113041036		
	Year: GEPAID:	1999 CAL000047462		
	Contact:	TEXACO REFINING AND MARKETING		
	Telephone:	8185052802		
	Mailing Name: Mailing Address:	Not reported 10 UNIVERSAL CITY PLAZA 7TH FLOOR		
	Mailing City,St,Zip:	UNIVERSAL CITY, CA 916081009		
	Gen County:	Not reported		
	TSD EPA ID: TSD County:	CAD028409019 Not reported		
	Waste Category:	Tank bottom waste		
	Disposal Method:	Treatment, Tank		
	Tons: Cat Decode:	1.0425 Not reported		
	Method Decode:	Not reported Not reported		
	Facility County:	Los Angeles		

Database(s)

EDR ID Number EPA ID Number

TEXACO REFINING AND MARKETING INC (Continued)

S113041036

ACO KEI INING ANE	
envid:	S113041036
Year:	1999
GEPAID:	CAL000047462
Contact:	TEXACO REFINING AND MARKETING
Telephone:	8185052802
Mailing Name:	Not reported
Mailing Address:	10 UNIVERSAL CITY PLAZA 7TH FLOOR
Mailing City, St, Zip:	UNIVERSAL CITY, CA 916081009
Gen County:	Not reported
TSD EPA ID:	CAD028409019
TSD County:	Not reported
Waste Category:	Aqueous solution with total organic residues less than 10 percent
Disposal Method:	Treatment, Tank
Tons:	.6255
Cat Decode:	Not reported
Method Decode:	Not reported
Facility County:	Los Angeles
r donity County.	
envid:	S113041036
Year:	1999
GEPAID:	CAL000047462
Contact:	TEXACO REFINING AND MARKETING
Telephone:	8185052802
Mailing Name:	Not reported
Mailing Address:	10 UNIVERSAL CITY PLAZA 7TH FLOOR
Mailing City, St, Zip:	UNIVERSAL CITY, CA 916081009
Gen County:	Not reported
TSD EPA ID:	CAD982484933
TSD County:	Not reported
Waste Category:	Other empty containers 30 gallons or more
Disposal Method:	Not reported
Tons:	14.5000
Cat Decode:	Not reported
Method Decode:	Not reported
Facility County:	Los Angeles
r donity obuilty.	2007.41.90100
envid:	S113041036
Year:	1999
GEPAID:	CAL000047462
Contact:	TEXACO REFINING AND MARKETING
Telephone:	8185052802
Mailing Name:	Not reported
Mailing Address:	10 UNIVERSAL CITY PLAZA 7TH FLOOR
Mailing City, St, Zip:	UNIVERSAL CITY, CA 916081009
Gen County:	Not reported
TSD EPA ID:	CAD982484933
TSD County:	Not reported
Waste Category:	Empty containers less than 30 gallons
Disposal Method:	Disposal, Other
Tons:	4.0000
Cat Decode:	Not reported
Method Decode:	Not reported
Facility County:	Los Angeles
. Long county.	

<u>Click this hyperlink</u> while viewing on your computer to access 3 additional CA_HAZNET: record(s) in the EDR Site Report.

Database(s)

T115 WNW	MARC GUIRGUIS TEXACO 1410 PICO BLVD	CA LUST S10363 CA HIST UST N/A	30126
1/4-1/2 0.263 mi.	SANTA MONICA, CA 90405	CA HIST CORTESE	
1388 ft.	Site 9 of 15 in cluster T		
Relative:	LUST:		
Lower	Region: Global Id:	STATE T0603701441	
Actual:	Latitude:	34.016088	
138 ft.	Longitude:	-118.475254	
	Case Type:	LUST Cleanup Site	
	Status:	Completed - Case Closed	
	Status Date: Lead Agency:	01/21/2000 SANTA MONICA, CITY OF	
	Case Worker:	RB	
	Local Agency:	SANTA MONICA, CITY OF	
	RB Case Number:	904050216	
	LOC Case Number:	Not reported	
	File Location:	Not reported	
	Potential Media Affect:	Soil Other Solvent or Nen Datroloum Lludragerhen	
	Site History:	Other Solvent or Non-Petroleum Hydrocarbon Not reported	
	Click here to access the California G	GeoTracker records for this facility:	
	Contact:		
	Global Id:	T0603701441	
	Contact Type:	Local Agency Caseworker	
	Contact Name:	RICHARD H. BERMAN	
	Organization Name:	SANTA MONICA, CITY OF	
	Address:	Not reported	
	City: Email:	SANTA MONICA Not reported	
	Phone Number:	Not reported	
	Global Id:	T0603701441	
	Contact Type:	Regional Board Caseworker	
	Contact Name: Organization Name:	YUE RONG LOS ANGELES RWQCB (REGION 4)	
	Address:	320 W. 4TH ST., SUITE 200	
	City:	Los Angeles	
	Email:	yrong@waterboards.ca.gov	
	Phone Number:	Not reported	
	Status History:		
	Global Id:	T0603701441	
	Status:	Completed - Case Closed	
	Status Date:	01/21/2000	
	Global Id:	T0603701441	
	Status:	Open - Case Begin Date	
	Status Date:	01/12/1999	
	Global Id:	T0603701441	
	Status:	Open - Site Assessment	
	Status Date:	01/20/2000	

Database(s)

EDR ID Number EPA ID Number

MARC GUIRGUIS TEXACO (Continued)

Regulatory Activities: Global Id: Action Type: Date: Action:	T0603701441 Other 01/12/1999 Leak Discovery
Global Id:	T0603701441
Action Type:	Other
Date:	06/25/1999
Action:	Leak Stopped
Global Id:	T0603701441
Action Type:	Other
Date:	01/21/2000
Action:	Leak Reported
Region:	STATE
Global Id:	T0603700045
Latitude:	34.016088
Longitude:	-118.475254
Case Type:	LUST Cleanup Site
Status:	Completed - Case Closed
Status Date:	04/02/1991
Lead Agency:	SANTA MONICA, CITY OF
Case Worker:	Not reported
Local Agency:	Not reported
RB Case Number:	Not reported
LOC Case Number:	Not reported
File Location:	Not reported
Potential Media Affect:	Soil
Potential Contaminants of Concern:	Gasoline
Site History:	Not reported

Click here to access the California GeoTracker records for this facility:

Contact:

Global Id:	T0603700045
Contact Type:	Regional Board Caseworker
Contact Name:	YUE RONG
Organization Name:	LOS ANGELES RWQCB (REGION 4)
Address:	320 W. 4TH ST., SUITE 200
City:	Los Angeles
Email:	yrong@waterboards.ca.gov
Phone Number:	Not reported
Status History: Global Id: Status: Status Date:	T0603700045 Completed - Case Closed 04/02/1991
Global Id:	T0603700045
Status:	Open - Case Begin Date

08/30/1985

Regulatory Activities:

Status Date:

S103630126

Database(s)

EDR ID Number EPA ID Number

MARC GUIRGUIS TEXACO (Continued)

Global Id:	T0603700045
Action Type:	Other
Date:	08/30/1985
Action:	Leak Reported
Global Id:	T0603700045
Action Type:	Other
Date:	08/30/1985

HIST UST:

Action:

Ľ,	51 051.	
	File Number:	00028A38
	URL:	http://geotracker.waterboards.ca.gov/ustpdfs/pdf/00028A38.pdf
	Region:	Not reported
	Facility ID:	Not reported
	Facility Type:	Not reported
	Other Type:	Not reported
	Contact Name:	Not reported
	Telephone:	Not reported
	Owner Name:	Not reported
	Owner Address:	Not reported
	Owner City,St,Zip:	Not reported
	Total Tanks:	Not reported
	Tank Num:	Not reported
	Container Num:	Not reported
	Year Installed:	Not reported
	Tank Capacity:	Not reported
	Tank Used for:	Not reported
	Type of Fuel:	Not reported
	Container Construction Thickness:	Not reported
	Leak Detection:	Not reported

Leak Discovery

Click here for Geo Tracker PDF:

HIST CORTESE: Region: Facility County Code: Reg By: Reg Id:	CORTESE 19 LTNKA 904050216
Region:	CORTESE
Facility County Code:	19
Reg By:	LTNKA
Reg Id:	006054

S103630126

Map ID Direction Distance Elevation Site

Database(s)

T116 WNW 1/4-1/2 0.263 mi. 1388 ft.	TEXACO 1410 PICO BLVD SANTA MONICA, CA 90405 Site 10 of 15 in cluster T		RCRA-SQG FINDS ECHO CA HAZNET	1001967330 CAR000067603
1500 11.				
Relative: Lower Actual: 138 ft.	RCRA-SQG: Date form received by agency Facility name: Facility address: EPA ID: Mailing address: Contact: Contact address: Contact country: Contact country: Contact telephone: Contact email: EPA Region: Classification: Description:	r: 03/10/2000 TEXACO SERVICE STATION 1410 PICO BLVD SANTA MONICA, CA 90405 CAR000067603 P O BOX 2099 ROOM 1341 HOUSTON, TX 77252 SONDRA BIENVENU P O BOX 2099 ROOM 1341 HOUSTON, TX 77252 US (713) 241-2258 Not reported 09 Small Small Quantity Generator Handler: generates more than 100 and less than 1000 kg waste during any calendar month and accumulates less t hazardous waste at any time; or generates 100 kg or less waste during any calendar month, and accumulates more	han 6000 kg of s of hazardous	
	Owner/Operator Summary: Owner/operator name: Owner/operator address: Owner/operator country: Owner/operator telephone: Legal status: Owner/Operator Type: Owner/Op start date: Owner/Op end date:	EQUILON ENTERPRISES LLC P O BOX 2099 ROOM 1341 HOUSTON, TX 77252 Not reported (713) 241-2258 Private Owner Not reported Not reported		
	Handler Activities Summary: U.S. importer of hazardous was Mixed waste (haz. and radioa Recycler of hazardous wase: Transporter of hazardous was Treater, storer or disposer of I Underground injection activity On-site burner exemption: Furnace exemption: Used oil fuel burner: Used oil fuel burner: Used oil processor: User oil refiner: Used oil fuel marketer to burn Used oil fuel marketer to burn Used oil specification marketer Used oil transfer facility: Used oil transporter: . Waste code: . Waste name:	ctive): No No ste: No HW: No : No No No No No No No No No		

Database(s)

TEXACO (Continued)		1001967330
. Waste code:	D001	
. Waste name:	IGNITABLE WASTE	
. Waste code:	D018	
. Waste name:	BENZENE	
Historical Generators:		
Site name:	by agency: 03/10/2000 TEXACO SERVICE STATION	
Classification:	Small Quantity Generator	
Violation Status:	No violations found	
FINDS:		
Registry ID:	110002933586	
Environmental Inte	rest/Information System	
	California Hazardous Waste Tracking System - Datamart (HWTS-DATAMART)	
	provides California with information on hazardous waste shipments for	
	generators, transporters, and treatment, storage, and disposal	
f	acilities.	
	RCRAInfo is a national information system that supports the Resource	
	Conservation and Recovery Act (RCRA) program through the tracking of events and activities related to facilities that generate, transport,	
	and treat, store, or dispose of hazardous waste. RCRAInfo allows RCRA	
	program staff to track the notification, permit, compliance, and	
	corrective action activities required under RCRA.	
Registry ID:	110065652083	
i togioti y i z i		
	rest/Information System	
\$	STATE MASTER	
<u>(</u>	Click this hyperlink while viewing on your computer to access	
	I additional FINDS: record(s) in the EDR Site Report.	
ECHO:		
Envid:	1001967330	
Registry ID:	110002933586	
DFR URL:	http://echo.epa.gov/detailed-facility-report?fid=110002933586	
HAZNET:		
envid:	1001967330	
Year:	2000	
GEPAID:	CAR000067603	
Contact:	N CORTEZ/ENVT'L DATA ANALYST	
Telephone:	2818742224	
Mailing Name:	Not reported	
Mailing Address:	12700 NORTHBOROUGH DR MFT240G	
Mailing City,St,Zip: Gen County:		
TSD EPA ID:	Not reported CAD028409019	
TSD County:	Not reported	
	·····	

Map ID Direction		GS	
Distance Elevation	Site	Database(s)	EDR ID Number EPA ID Number
	TEXACO (Continued)Waste Category:Unspecified oil-containing wasteDisposal Method:Treatment, TankTons:1.6Cat Decode:Not reportedMethod Decode:Not reportedFacility County:Los Angeles		1001967330
T117 WNW 1/4-1/2 0.263 mi. 1388 ft.	TEXACO # 1410 PICO BLVD SANTA MONICA, CA Site 11 of 15 in cluster T	CA RGA LUST	S114699618 N/A
Relative: Lower	RGA LUST: 1994 TEXACO # 1410 PICO BLVI	D	
Actual: 138 ft.			
T118 WNW 1/4-1/2 0.263 mi.	TEXACO STATION # 1410 PICO BLVD SANTA MONICA, CA	CA RGA LUST	S114700723 N/A
1388 ft. Relative:	Site 12 of 15 in cluster T RGA LUST:		
Lower Actual:	1993 TEXACO STATION # 1410		
138 ft. T119 WNW 1/4-1/2 0.263 mi. 1388 ft.	TEXACO 1410 PICO BLVD SANTA MONICA, CA 90405 Site 13 of 15 in cluster T	CA LUST	S105033713 N/A
Relative: Lower	LUST REG 4: Region: 4		
Actual: 138 ft.	Regional Board:04County:Los AngelesFacility Id:006054Status:Case ClosedSubstance:GasolineSubstance Quantity:Not reportedLocal Case No:Not reportedCase Type:Soil	991	

TEXACO (Continued)

MAP FINDINGS

Database(s)

EDR ID Number EPA ID Number

S105033713

					5105055715
	How Leak Discovered:	Not reported			
	How Leak Stopped:	Not reported			
	Cause of Leak:	UNK			
	Leak Source:	UNK			
	Operator:	Not reported			
	•	•			
	Water System:	Not reported			
	Well Name:	Not reported			
	Approx. Dist To Producti		4722.2811691606660663739301447		
	Source of Cleanup Fund		UNK		
	Preliminary Site Assessr	•			
	Preliminary Site Assessr	nent Began:	Not reported		
	Pollution Characterizatio	n Began:	Not reported		
	Remediation Plan Subm	itted:	Not reported		
	Remedial Action Underw	ay:	Not reported		
	Post Remedial Action Me	onitoring Began:	Not reported		
	Enforcement Action Date		Not reported		
	Historical Max MTBE Da	te:	Not reported		
	Hist Max MTBE Conc in		Not reported		
	Hist Max MTBE Conc in		Not reported		
	Significant Interim Reme		Not reported		
	GW Qualifier:	Not reported			
	Soil Qualifier:	Not reported			
	Organization:	Not reported			
	Owner Contact:	Not reported			
	Responsible Party:	TEXACO USA			
	RP Address:	PO BOX 3756, LO	DS ANGELES, CA 90056		
	Program:	LUST			
	Lat/Long:	34.0162572 / -1			
	Local Agency Staff:	UNK			
	Beneficial Use:	Not reported			
	Priority:	Not reported			
	Cleanup Fund Id:	Not reported			
	Suspended:				
	•	Not reported			
	Assigned Name:	Not reported			
	Summary:	Not reported			
				-	
V120				ERNS	94247833
North	1900 PICO BLVD				N/A
1/4-1/2	SANTA MONICA, CA				
0.266 mi.					
1402 ft.	Site 1 of 12 in cluster V				
Relative:	Click t	<u>his hyperlink</u> while vie	ewing on your computer to access		
Higher		onal ERNS detail in th			
			·		
Actual:				-	
155 ft. V121	SANTA MONICA COLLEGE			FINDS	1023234368
North	1900 PICO BLVD			1	N/A
1/4-1/2	SANTA MONICA, CA 90404				
0.266 mi.	SANTA MONICA, CA 30404				
1402 ft.	Site 2 of 12 in cluster V				
1402 11.	Sile 2 of 12 in cluster v				
Relative:	FINDS:				
Higher					
	Registry ID:	110065217688	i de la construcción de la constru		
Actual:					
155 ft.	Environmental Interest/Ir				
	STAT	E MASTER			

Database(s)

EDR ID Number EPA ID Number

1023234368

SANTA MONICA COLLEGE (Continued)

<u>Click this hyperlink</u> while viewing on your computer to access 1 additional FINDS: record(s) in the EDR Site Report.

V122 North 1/4-1/2	STUDENT SERVICES AND ADMINSTRATION BUILDING 1900 PICO BLVD SANTA MONICA, CA 90066			S119087566 N/A
0.266 mi.				
1402 ft.	Site 3 of 12 in cluster V			
Relative:	NPDES:			
Higher	Npdes Number:	Not reported		
•	Facility Status:	Not reported		
Actual:	Agency Id:	Not reported		
155 ft.	Region:	4		
	Regulatory Measure Id:	432038		
	Order No:	Not reported		
	Regulatory Measure Type:	Construction		
	Place Id:	Not reported		
	WDID:	4 19C365053		
	Program Type:	Not reported		
	Adoption Date Of Regulatory Measure:	Not reported		
	Effective Date Of Regulatory Measure:	Not reported		
	Expiration Date Of Regulatory Measure:	Not reported		
	Termination Date Of Regulatory Measure:	3/20/2013		
	Discharge Name:	Not reported		
	Discharge Address:	Not reported		
	Discharge City:	Not reported		
	Discharge State:	Not reported		
	Discharge Zip:	Not reported		
	RECEIVED DATE:	10/26/2012		
	PROCESSED DATE:	11/16/2012		
	STATUS CODE NAME:	Terminated		
	STATUS DATE:	3/26/2013		
	PLACE SIZE:	4		
	PLACE SIZE UNIT:	Acres		
	FACILITY CONTACT NAME:	Lee Paul		
	FACILITY CONTACT TITLE:	Construction Manager		
	FACILITY CONTACT PHONE:	310-434-4730		
	FACILITY CONTACT PHONE EXT:	Not reported		
	FACILITY CONTACT EMAIL:	ej011@me.com		
	OPERATOR NAME:	Santa Monica Community College District		
	OPERATOR ADDRESS:	1900 Pico Blvd		
	OPERATOR CITY:	Santa Monica		
	OPERATOR STATE:	California		
	OPERATOR ZIP:	90405		
	OPERATOR CONTACT NAME:	Lee Paul		
	OPERATOR CONTACT TITLE:	Construction Manager		
	OPERATOR CONTACT PHONE:	310-434-4730		
	OPERATOR CONTACT PHONE EXT:	Not reported		
	OPERATOR CONTACT EMAIL: OPERATOR TYPE:	ej011@me.com Special District		
		•		
		Santa Monica Community College District		
	DEVELOPER ADDRESS:	1900 Pico Blvd		
		Santa Monica California		
	DEVELOPER ZIP: DEVELOPER CONTACT NAME:	90405 Lee Paul		
	DEVELOPER CONTACT NAME.			

Map ID Direction	N	AP FINDINGS		
Distance Elevation	Site		Database(s)	EDR ID Number EPA ID Number
	STUDENT SERVICES AND ADMINSTRATION BU	ILDING (Continued)		S119087566
	DEVELOPER CONTACT TITLE:	Construction Manager		
	CONSTYPE LINEAR UTILITY IND:	N		
	EMERGENCY PHONE NO: EMERGENCY PHONE EXT:	Not reported Not reported		
	CONSTYPE ABOVE GROUND IND:	N		
	CONSTYPE BELOW GROUND IND:	Ν		
	CONSTYPE CABLE LINE IND:	N		
	CONSTYPE COMM LINE IND: CONSTYPE COMMERTIAL IND:	N		
	CONSTYPE ELECTRICAL LINE IND:	N		
	CONSTYPE GAS LINE IND:	Ν		
	CONSTYPE INDUSTRIAL IND:	N		
	CONSTYPE OTHER DESRIPTION: CONSTYPE OTHER IND:	Student Services and Admin Building Y		
	CONSTYPE RECONS IND:	N		
	CONSTYPE RESIDENTIAL IND:	N		
	CONSTYPE TRANSPORT IND:	Ν		
	CONSTYPE UTILITY DESCRIPTION: CONSTYPE UTILITY IND:	Not reported N		
	CONSTIPE UTILITY IND. CONSTYPE WATER SEWER IND:	N		
	DIR DISCHARGE USWATER IND:	N		
	RECEIVING WATER NAME:	Pacific Ocean		
		Greg Brown		
	CERTIFIER TITLE: CERTIFICATION DATE:	Not reported 26-OCT-12		
	PRIMARY SIC:	Not reported		
	SECONDARY SIC:	Not reported		
	TERTIARY SIC:	Not reported		
D 402	TERTIARY SIC:	Not reported		6407440209
R123 ENE		Not reported	CA CHMIRS	S107449208 N/A
R123 ENE 1/4-1/2	TERTIARY SIC: 2115 OCEAN PARK PLACE NORTH SANTA MONICA, CA	Not reported	CA CHMIRS	S107449208 N/A
ENE 1/4-1/2 0.266 mi.	2115 OCEAN PARK PLACE NORTH SANTA MONICA, CA	Not reported	CA CHMIRS	
ENE 1/4-1/2	2115 OCEAN PARK PLACE NORTH SANTA MONICA, CA Site 4 of 7 in cluster R	Not reported	CA CHMIRS	
ENE 1/4-1/2 0.266 mi. 1402 ft. Relative:	2115 OCEAN PARK PLACE NORTH SANTA MONICA, CA Site 4 of 7 in cluster R CHMIRS:		CA CHMIRS	
ENE 1/4-1/2 0.266 mi. 1402 ft.	2115 OCEAN PARK PLACE NORTH SANTA MONICA, CA Site 4 of 7 in cluster R CHMIRS: OES Incident Number:	4-5553	CA CHMIRS	
ENE 1/4-1/2 0.266 mi. 1402 ft. Relative:	2115 OCEAN PARK PLACE NORTH SANTA MONICA, CA Site 4 of 7 in cluster R CHMIRS:		CA CHMIRS	
ENE 1/4-1/2 0.266 mi. 1402 ft. Relative: Higher	2115 OCEAN PARK PLACE NORTH SANTA MONICA, CA Site 4 of 7 in cluster R CHMIRS: OES Incident Number: OES notification:	4-5553 10/25/2004	CA CHMIRS	
ENE 1/4-1/2 0.266 mi. 1402 ft. Relative: Higher Actual:	2115 OCEAN PARK PLACE NORTH SANTA MONICA, CA Site 4 of 7 in cluster R CHMIRS: OES Incident Number: OES notification: OES Date: OES Time: Date Completed:	4-5553 10/25/2004 Not reported Not reported Not reported	CA CHMIRS	
ENE 1/4-1/2 0.266 mi. 1402 ft. Relative: Higher Actual:	2115 OCEAN PARK PLACE NORTH SANTA MONICA, CA Site 4 of 7 in cluster R CHMIRS: OES Incident Number: OES notification: OES Date: OES Time: Date Completed: Property Use:	4-5553 10/25/2004 Not reported Not reported Not reported Not reported	CA CHMIRS	
ENE 1/4-1/2 0.266 mi. 1402 ft. Relative: Higher Actual:	2115 OCEAN PARK PLACE NORTH SANTA MONICA, CA Site 4 of 7 in cluster R CHMIRS: OES Incident Number: OES notification: OES Date: OES Time: Date Completed: Property Use: Agency Id Number:	4-5553 10/25/2004 Not reported Not reported Not reported Not reported Not reported Not reported	CA CHMIRS	
ENE 1/4-1/2 0.266 mi. 1402 ft. Relative: Higher Actual:	2115 OCEAN PARK PLACE NORTH SANTA MONICA, CA Site 4 of 7 in cluster R CHMIRS: OES Incident Number: OES notification: OES Date: OES Time: Date Completed: Property Use:	4-5553 10/25/2004 Not reported Not reported Not reported Not reported	CA CHMIRS	
ENE 1/4-1/2 0.266 mi. 1402 ft. Relative: Higher Actual:	2115 OCEAN PARK PLACE NORTH SANTA MONICA, CA Site 4 of 7 in cluster R CHMIRS: OES Incident Number: OES notification: OES Date: OES Time: Date Completed: Property Use: Agency Id Number: Agency Incident Number: Time Notified: Time Completed:	4-5553 10/25/2004 Not reported Not reported	CA CHMIRS	
ENE 1/4-1/2 0.266 mi. 1402 ft. Relative: Higher Actual:	2115 OCEAN PARK PLACE NORTH SANTA MONICA, CA Site 4 of 7 in cluster R CHMIRS: OES Incident Number: OES notification: OES Date: OES Time: Date Completed: Property Use: Agency Id Number: Agency Incident Number: Time Notified: Time Completed: Surrounding Area:	4-5553 10/25/2004 Not reported Not reported	CA CHMIRS	
ENE 1/4-1/2 0.266 mi. 1402 ft. Relative: Higher Actual:	2115 OCEAN PARK PLACE NORTH SANTA MONICA, CA Site 4 of 7 in cluster R CHMIRS: OES Incident Number: OES notification: OES Date: OES Time: Date Completed: Property Use: Agency Id Number: Agency Incident Number: Time Notified: Time Completed: Surrounding Area: Estimated Temperature:	4-5553 10/25/2004 Not reported Not reported	CA CHMIRS	
ENE 1/4-1/2 0.266 mi. 1402 ft. Relative: Higher Actual:	2115 OCEAN PARK PLACE NORTH SANTA MONICA, CA Site 4 of 7 in cluster R CHMIRS: OES Incident Number: OES notification: OES Date: OES Time: Date Completed: Property Use: Agency Id Number: Agency Incident Number: Time Notified: Time Completed: Surrounding Area:	4-5553 10/25/2004 Not reported Not reported	CA CHMIRS	
ENE 1/4-1/2 0.266 mi. 1402 ft. Relative: Higher Actual:	2115 OCEAN PARK PLACE NORTH SANTA MONICA, CA Site 4 of 7 in cluster R CHMIRS: OES Incident Number: OES notification: OES Date: OES Time: Date Completed: Property Use: Agency Id Number: Agency Incident Number: Time Notified: Time Completed: Surrounding Area: Estimated Temperature: Property Management: More Than Two Substances Involved?: Resp Agncy Personel # Of Decontaminated:	4-5553 10/25/2004 Not reported Not reported	CA CHMIRS	
ENE 1/4-1/2 0.266 mi. 1402 ft. Relative: Higher Actual:	2115 OCEAN PARK PLACE NORTH SANTA MONICA, CA Site 4 of 7 in cluster R CHMIRS: OES Incident Number: OES notification: OES Date: OES Time: Date Completed: Property Use: Agency Incident Number: Time Notified: Time Completed: Surrounding Area: Estimated Temperature: Property Management: More Than Two Substances Involved?: Resp Agncy Personel # Of Decontaminated: Responding Agency Personel # Of Injuries:	4-5553 10/25/2004 Not reported Not reported	CA CHMIRS	
ENE 1/4-1/2 0.266 mi. 1402 ft. Relative: Higher Actual:	2115 OCEAN PARK PLACE NORTH SANTA MONICA, CA Site 4 of 7 in cluster R CHMIRS: OES Incident Number: OES notification: OES Date: OES Time: Date Completed: Property Use: Agency Id Number: Agency Incident Number: Time Notified: Time Completed: Surrounding Area: Estimated Temperature: Property Management: More Than Two Substances Involved?: Resp Agncy Personel # Of Decontaminated: Responding Agency Personel # Of Injuries: Responding Agency Personel # Of Injuries:	4-5553 10/25/2004 Not reported Not reported	CA CHMIRS	
ENE 1/4-1/2 0.266 mi. 1402 ft. Relative: Higher Actual:	2115 OCEAN PARK PLACE NORTH SANTA MONICA, CA Site 4 of 7 in cluster R CHMIRS: OES Incident Number: OES notification: OES Date: OES Time: Date Completed: Property Use: Agency Incident Number: Time Notified: Time Completed: Surrounding Area: Estimated Temperature: Property Management: More Than Two Substances Involved?: Resp Agncy Personel # Of Decontaminated: Responding Agency Personel # Of Injuries:	4-5553 10/25/2004 Not reported Not reported	CA CHMIRS	
ENE 1/4-1/2 0.266 mi. 1402 ft. Relative: Higher Actual:	2115 OCEAN PARK PLACE NORTH SANTA MONICA, CA Site 4 of 7 in cluster R CHMIRS: OES Incident Number: OES notification: OES Date: OES Time: Date Completed: Property Use: Agency Id Number: Agency Incident Number: Time Notified: Time Completed: Surrounding Area: Estimated Temperature: Property Management: More Than Two Substances Involved?: Resp Agncy Personel # Of Decontaminated: Responding Agency Personel # Of Injuries: Responding Agency Personel # Of Fatalities: Others Number Of Injuries:	4-5553 10/25/2004 Not reported Not reported	CA CHMIRS	
ENE 1/4-1/2 0.266 mi. 1402 ft. Relative: Higher Actual:	2115 OCEAN PARK PLACE NORTH SANTA MONICA, CA Site 4 of 7 in cluster R CHMIRS: OES Incident Number: OES notification: OES Date: OES Time: Date Completed: Property Use: Agency Id Number: Agency Incident Number: Time Notified: Time Completed: Surrounding Area: Estimated Temperature: Property Management: More Than Two Substances Involved?: Resp Agncy Personel # Of Decontaminated: Responding Agency Personel # Of Injuries: Responding Agency Personel # Of Fatalities: Others Number Of Injuries:	4-5553 10/25/2004 Not reported Not reported	CA CHMIRS	

Database(s)

EDR ID Number EPA ID Number

S107449208

(Continued)

Site

Vehicle State: Vehicle Id Number: CA DOT PUC/ICC Number: Company Name: Reporting Officer Name/ID: Report Date: Facility Telephone: Waterway Involved: Waterway: Spill Site: Cleanup By: Containment: What Happened: Type: Measure: Other: Date/Time: Year: Agency: Incident Date: Admin Agency: Amount: Contained: Site Type: E Date: Substance: Gallons: Unknown: Substance #2: Substance #3: Evacuations: Number of Injuries: Number of Fatalities: #1 Pipeline: #2 Pipeline: #3 Pipeline: #1 Vessel >= 300 Tons: #2 Vessel >= 300 Tons: #3 Vessel >= 300 Tons: Evacs: Injuries: Fatals: Comments: Description:

Not reported **Reporting Party** Not reported Not reported Not reported Not reported Not reported Not reported 2004 City of Santa Monica 10/25/200412:00:00 AM City of Santa Monica Not reported Yes Residence Not reported Sewage 200 0 Not reported Not reported 0 0 0 Not reported Grease and root in the main caused the release.

15-7635 12/30/2015 Not reported Not reported Not reported Not reported

R124 ENE 1/4-1/2 0.274 mi. 1448 ft.	2121 OCEAN PARK BLVD SANTA MONICA, CA 90405 Site 5 of 7 in cluster R
Relative: Higher Actual: 144 ft.	CHMIRS: OES Incident Number: OES notification: OES Date:
144 II.	OES Time: Date Completed: Property Use:

CA CHMIRS S118576621 N/A

Database(s)

EDR ID Number **EPA ID Number**

S118576621

(Continued)

Site

Agency Id Number: Agency Incident Number: Time Notified: Time Completed: Surrounding Area: Estimated Temperature: Property Management: More Than Two Substances Involved?: Resp Agncy Personel # Of Decontaminated: Responding Agency Personel # Of Injuries: Responding Agency Personel # Of Fatalities: Not reported Others Number Of Decontaminated: Others Number Of Injuries: Others Number Of Fatalities: Vehicle Make/year: Vehicle License Number: Vehicle State: Vehicle Id Number: CA DOT PUC/ICC Number: Company Name: Reporting Officer Name/ID: Report Date: Facility Telephone: Waterway Involved: Waterway: Spill Site: Cleanup By: Containment: What Happened: Type: Measure: Other: Type: Measure: Other: Date/Time: Year: Agency: Incident Date: Admin Agency: Amount: Contained: Site Type: E Date: Substance: Quantity Released: Unknown: Substance #2: Substance #3: Evacuations: Number of Injuries: Number of Fatalities: #1 Pipeline: #2 Pipeline: #3 Pipeline: #1 Vessel >= 300 Tons: #2 Vessel >= 300 Tons:

Not reported Yes Stormdrain Residence Reporting Party Not reported Not reported Not reported Not reported Not reported SEWAGE Gal(s) Not reported 1115 2015 City of Santa Monica 12/30/2015 City of Santa Monica Not reported Yes Stormdrain Not reported Sewage 105 Not reported Not reported Not reported Not reported Not reported Not reported No No No No No

R125

MAP FINDINGS

No

Database(s)

EDR ID Number EPA ID Number

S118576621

(Continued)

Type:

Site

#3 Vessel >= 300 Tons: Evacs: Injuries: Fatals: Comments: Description:

No No No No Caller states that a sewage overflow occurred on a private lateral due to root blockage. Released approx 105 gallons of sewage, 90 gallons has been recovered and the remaining 15 gallons flowed into a near by storm drain. Storm drain lead to the county diversion tank and was returned- fully recovered release amount. No impacts to any water ways/water. Release is contained, Blockage remediated and clean up has been completed.

CA CHMIRS \$107449209 N/A

ENE 1/4-1/2 0.276 mi	2121 OCEAN PARK BLVD SANTA MONICA, CA	
1457 ft.	Site 6 of 7 in cluster R	
Relative Higher	CHMIRS: OES Incident Number:	4-5688
•	OES notification:	11/01/2004
Actual: 145 ft.	OES Date:	Not reported
145 11.	OES Time:	Not reported
	Date Completed: Property Use:	Not reported
	Agency Id Number:	Not reported Not reported
	Agency Incident Number:	Not reported
	Time Notified:	Not reported
	Time Completed:	Not reported
	Surrounding Area:	Not reported
	Estimated Temperature:	Not reported
	Property Management:	Not reported
	More Than Two Substances Involved?:	Not reported
	Resp Agncy Personel # Of Decontaminated:	Not reported
	Responding Agency Personel # Of Injuries:	Not reported
	Responding Agency Personel # Of Fatalities:	Not reported
	Others Number Of Decontaminated:	Not reported
	Others Number Of Injuries:	Not reported
	Others Number Of Fatalities:	Not reported
	Vehicle Make/year:	Not reported
	Vehicle License Number: Vehicle State:	Not reported
	Vehicle Id Number:	Not reported Not reported
	CA DOT PUC/ICC Number:	Not reported
	Company Name:	Not reported
	Reporting Officer Name/ID:	Not reported
	Report Date:	Not reported
	Facility Telephone:	Not reported
	Waterway Involved:	Not reported
	Waterway:	storm drain
	Spill Site:	Not reported
	Cleanup By:	Reporting Party
	Containment:	Not reported
	What Happened:	Not reported
		Nature autori

Not reported

Database(s)

EDR ID Number **EPA ID Number**

S107449209

(Continued)

Site

Measure: Other: Date/Time: Year: Agency: Incident Date: Admin Agency: Amount: Contained: Site Type: E Date: Substance: Gallons: Unknown: Substance #2: Substance #3: Evacuations: Number of Injuries: Number of Fatalities: #1 Pipeline: #2 Pipeline: #3 Pipeline: #1 Vessel >= 300 Tons: #2 Vessel >= 300 Tons: #3 Vessel >= 300 Tons: Evacs: Injuries: Fatals: Comments: Description:

Not reported Not reported Not reported 2004 City of Santa Monica 11/1/200412:00:00 AM City of Santa Monica Not reported Unknown Road Not reported Sewage 30 0 Not reported Not reported 0 0 0 Not reported A blocked lateral at apartment complex caused spill. A few gallons of the spill went into storm drain.

126 MAPLESDEN DK CSTM CRPT CLNG South 1313 ASHLAND AVE 1/4-1/2 SANTA MONICA, CA 90405 0.277 mi. 1461 ft.

Relative: Lower	EDR Hist	Cleaner
	Year:	Name:
Actual:	1976	MAPLESDEN DICK
131 ft.	1977	MAPLESDEN DICK
	1978	MAPLESDEN DICK
	1979	MAPLESDEN DICK
	1980	MAPLESDEN DICK
	1982	MAPLESDEN DK CSTM CRPT CLNG
	1983	MAPLESDEN DK CSTM CRPT CLNG
	1985	MAPLESDEN DK CSTM CRPT CLNG

1986

1987

1988

MAPLESDEN DK CSTM CRPT CLNG

MAPLESDEN DK CSTM CRPT CLNG MAPLESDEN DK CSTM CRPT CLNG

Type:

Carpet And Upholstery Cleaning Carpet And Upholstery Cleaning

EDR Hist Cleaner 1018805939 N/A

Database(s)

T127 WNW 1/4-1/2	UNKNOWN 1-90 AT TRUCK SCALE (UNKNOWN, WA	69.		WA SPILLS	S107482604 N/A
0.281 mi. 1482 ft.	Site 14 of 15 in cluster T				
14 02 ft.					
Relative: Lower Actual: 138 ft.	SPILLS: Facility ID: Medium: Material Desc: Material Qty: Material Units: Date Received: Contact Name: Incident Date: Incident Category Ty Incident Category: Latitude: Longitude: Source Type: Source: Vessel Facility Name Recovered Quantity: Resp Party Name:	N B 2 G 0 N N N N N N N 22: N	205651 Not reported BATTERY 20 GALLON 04/01/1996 Not reported Not reported		
W128 WSW 1/4-1/2 0.282 mi. 1487 ft.	STEVEN LUFF 1211 PEARL ST SANTA MONICA, CA 90 Site 1 of 2 in cluster W	405		CA HAZNET	S118202739 N/A
Relative: Lower Actual: 137 ft.	HAZNET: envid: Year: GEPAID: Contact: Telephone: Mailing Name: Mailing Address: Mailing City,St,Zip: Gen County: TSD EPA ID: TSD County: Waste Category: Disposal Method: Tons: Cat Decode: Method Decode: Facility County:		A, CA 904052519)	

Map ID		MA	P FINDINGS		
Direction Distance Elevation	Site			Database(s)	EDR ID Number EPA ID Number
T129 WNW 1/4-1/2 0.282 mi. 1489 ft.	MEL S MOBIL SERVICE 1402 PICO BLVD SANTA MONICA, CA Site 15 of 15 in cluster T			EDR Hist Auto	1009017710 N/A
Relative: Lower	EDR Hist Auto Year: Name:		Туре:		
Actual: 138 ft.	1940 JACKSON H 1948 HOOPER T 1948 HOOPER T 1954 MEL S MOE	т	GASOLINE AND OIL SER GASOLINE AND OIL SER GASOLINE AND OIL SER GASOLINE STATIONS GASOLINE STATIONS	/ICE STATIONS	
V130 North 1/4-1/2 0.284 mi.	TOSCO S.S. #1974 1944 PICO BLVD SANTA MONICA, CA			CA RGA LUST	S114705422 N/A
1497 ft.	Site 4 of 12 in cluster V RGA LUST:				
Relative: Higher	20	005 TOSCO S.S. #1974	1944 PICO BLVD		
Actual: 159 ft.	20 20 20	103 TOSCO S.S. #1974 102 TOSCO S.S. #1974 101 TOSCO S.S. #1974 1000 TOSCO S.S. #1974 1000 TOSCO S.S. #1974 1098 TOSCO S.S. #1974	1944 PICO BLVD 1944 PICO BLVD 1944 PICO BLVD 1944 PICO BLVD 1944 PICO BLVD		
V131 North 1/4-1/2 0.284 mi.	TOSCO CORPORATION 1944 PICO BLVD SANTA MONICA, CA 90			CA HAZNET	S113075989 N/A
1497 ft. Relative:	Site 5 of 12 in cluster V HAZNET:				
Relative: Higher Actual: 159 ft.	 PhAZINET. envid: Year: GEPAID: Contact: Telephone: Mailing Name: Mailing Address: Mailing City,St,Zip: Gen County: TSD EPA ID: TSD County: Waste Category: Disposal Method: Tons: Cat Decode: Method Decode: Facility County: envid: Year: GEPAID: 	S113075989 2001 CAL000139065 HAZMAT SPECIALIST 6027284180 Not reported PO BOX 52085 PHOENIX, AZ 850722085 Not reported CAD028409019 Not reported Unspecified aqueous solut Transfer Station 0.41 Not reported Not reported Los Angeles S113075989 1999 CAL000139065			
	GEPAID: Contact:	CAL000139065 TOSCO MARKETING			

Database(s)

EDR ID Number EPA ID Number

TOSCO CORPORATION STATION #30418 (Continued)

Telephone: 6027284180 Mailing Name: Not reported P O BOX 52085 Mailing Address: PHOENIX, AZ 850722085 Mailing City, St, Zip: Gen County: Not reported CAD028409019 TSD EPA ID: TSD County: Not reported Waste Category: Other inorganic solid waste **Disposal Method:** Transfer Station Tons: .0006 Cat Decode: Not reported Not reported Method Decode: Facility County: Los Angeles envid: S113075989 Year: 1998 GEPAID: CAL000139065 Contact: **TOSCO MARKETING** Telephone: 6027284180 Mailing Name: Not reported Mailing Address: P O BOX 52085 Mailing City, St, Zip: PHOENIX, AZ 850722085 Not reported Gen County: TSD EPA ID: CAD028409019 TSD County: Not reported Waste Category: Aqueous solution with total organic residues less than 10 percent Treatment, Tank **Disposal Method:** Tons: .6963 Cat Decode: Not reported Method Decode: Not reported Facility County: Los Angeles

V132 **UNOCAL SERVICE STATION #1974** North 1944 PICO BLVD 1/4-1/2 SANTA MONICA, CA 90405 0.284 mi. Site 6 of 12 in cluster V 1497 ft. HAZNET: Relative: S113008927 envid: Higher Year: 2010 Actual: GEPAID: CAD981646318 159 ft. Contact: CHRISTOPHER Z HILL Telephone: 7144286802 Mailing Name: Not reported Mailing Address: PO BOX 25376 SANTA ANA, CA 927995376 Mailing City, St, Zip: Gen County: Not reported TSD EPA ID: CAT080013352 Not reported TSD County: Waste Category: Oil/water separation sludge **Disposal Method:** Other Recovery Of Reclamation For Reuse Including Acid Regeneration, **Organics Recovery Ect** 0.68805 Tons: Cat Decode: Not reported Method Decode: Not reported

Los Angeles

Facility County:

S113075989

CA HAZNET S113008927

N/A

Database(s)

EDR ID Number EPA ID Number

UNOCAL SERVICE STATION #1974 (Continued)

envid: S113008927 Year: 1999 CAD981646318 GEPAID: Contact: UNION OIL COMPANY OF CALIFORNI Telephone: 7144286560 Mailing Name: Not reported Mailing Address: PO BOX 25376 Mailing City, St, Zip: SANTA ANA, CA 927995376 Gen County: Not reported TSD EPA ID: CAD099452708 TSD County: Not reported Oil/water separation sludge Waste Category: Transfer Station **Disposal Method:** Tons: 2.0349 Cat Decode: Not reported Method Decode: Not reported Facility County: Los Angeles envid: S113008927 Year: 1998 CAD981646318 GEPAID: UNION OIL COMPANY OF CALIFORNI Contact: Telephone: 7144286560 Mailing Name: Not reported Mailing Address: PO BOX 25376 Mailing City, St, Zip: SANTA ANA, CA 927995376 Gen County: Not reported TSD EPA ID: CAD099452708 TSD County: Not reported Waste Category: Oil/water separation sludge Transfer Station **Disposal Method:** Tons: .8506 Cat Decode: Not reported Method Decode: Not reported Facility County: Los Angeles S113008927 envid: Year: 1997 CAD981646318 GEPAID: UNION OIL COMPANY OF CALIFORNI Contact: Telephone: 7144286560 Mailing Name: Not reported Mailing Address: PO BOX 25376 Mailing City, St, Zip: SANTA ANA, CA 927995376 Not reported Gen County: TSD EPA ID: CAD099452708 TSD County: Not reported Waste Category: Oil/water separation sludge **Disposal Method: Transfer Station** .9340 Tons: Cat Decode: Not reported Method Decode: Not reported Facility County: Los Angeles envid: S113008927 1996 Year:

CAD981646318

GEPAID:

S113008927

Map ID		MAP FINDINGS		
Direction Distance Elevation	Site		Database(s)	EDR ID Number EPA ID Number
	UNOCAL SERVICE STA	TION #1974 (Continued)		S113008927
	Contact: Telephone: Mailing Name: Mailing Address: Mailing City,St,Zip: Gen County: TSD EPA ID: TSD County:	UNION OIL COMPANY OF CALIFORNI 7144286560 Not reported PO BOX 25376 SANTA ANA, CA 927995376 Not reported CAD028409019 Not reported		
	Waste Category: Disposal Method: Tons: Cat Decode: Method Decode: Facility County:	Aqueous solution with total organic residues less than 10 percent Treatment, Tank .1459 Not reported Not reported Los Angeles		
		lick this hyperlink while viewing on your computer to access additional CA_HAZNET: record(s) in the EDR Site Report.		
V133 North 1/4-1/2 0.284 mi.	TOSCO - 76 STATION #1 1944 PICO BLVD SANTA MONICA, CA 90		FINDS	1023318746 N/A
1497 ft.	Site 7 of 12 in cluster V			
Relative: Higher	FINDS: Registry ID:	110066121967		
Actual: 159 ft.	Environmental Intere	est/Information System TATE MASTER		
		lick this hyperlink while viewing on your computer to access additional FINDS: record(s) in the EDR Site Report.		
V134 North 1/4-1/2 0.284 mi.	POULDAR OIL 1944 PICO BLVD SANTA MONICA, CA 90	405	FINDS	1016424303 N/A
1497 ft.	Site 8 of 12 in cluster V			
Relative: Higher	FINDS:	110055720550		
Actual: 159 ft.		110055730650 est/Information System		
	S	TATE MASTER		

<u>Click this hyperlink</u> while viewing on your computer to access 1 additional FINDS: record(s) in the EDR Site Report.

Map ID	MAP FINDINGS		
Direction Distance Elevation	Site	Database(s)	EDR ID Number EPA ID Number
V135 North 1/4-1/2 0.284 mi. 1497 ft.	TOSCO - 76 STATION #1974 1944 PICO BLVD SANTA MONICA, CA Site 9 of 12 in cluster V	CA RGA LUST	S114704769 N/A
Relative: Higher Actual: 159 ft.	RGA LUST: 2012 TOSCO - 76 STATION #1974 1944 PICO BLVI 2011 TOSCO - 76 STATION #1974 1944 PICO BLVI 2010 TOSCO - 76 STATION #1974 1944 PICO BLVI 2010 TOSCO - 76 STATION #1974 1944 PICO BLVI 2009 TOSCO - 76 STATION #1974 1944 PICO BLVI 2008 TOSCO - 76 STATION #1974 1944 PICO BLVI 2007 TOSCO - 76 STATION #1974 1944 PICO BLVI 2006 TOSCO - 76 STATION #1974 1944 PICO BLVI	D D D D D	
V136 North 1/4-1/2 0.285 mi. 1503 ft.	PERALES GILBERT P 1919 PICO BLVD SANTA MONICA, CA 90405 Site 10 of 12 in cluster V	EDR Hist Auto	1020591988 N/A
Relative: Higher Actual: 160 ft.	EDR Hist Auto Year: Name: Type: 1969 PERALES GILBERT P Gasoline Service Sta 1971 PERALES GILBERT P Gasoline Service Sta 1972 PERALES GILBERT P Gasoline Service Sta	ations	
R137 ENE 1/4-1/2 0.285 mi. 1505 ft.	2122 OCEAN PARK BLVD SANTA MONICA, CA 90405 Site 7 of 7 in cluster R	CA CHMIRS	S117976524 N/A
Relative: Higher Actual: 143 ft.	CHMIRS:15-2556OES Incident Number:05/07/2015OES notification:05/07/2015OES Date:Not reportedOES Time:Not reportedDate Completed:Not reportedProperty Use:Not reportedAgency Id Number:Not reportedAgency Incident Number:Not reportedTime Notified:Not reportedTime Completed:Not reportedSurrounding Area:Not reportedSurrounding Area:Not reportedProperty Management:Not reportedMore Than Two Substances Involved?:Not reportedResp Agncy Personel # Of Decontaminated:Not reportedResponding Agency Personel # Of Fatalities:Not reportedOthers Number Of Decontaminated:Not reportedOthers Number Of Fatalities:Not reportedOthers Number Of Fatalities:Not reportedOthers Number Of Fatalities:Not reportedVehicle Make/year:Not reportedVehicle State:Not reportedVehicle State:Not reported		

Database(s)

EDR ID Number EPA ID Number

S117976524

(Continued)

Site

Vehicle Id Number: CA DOT PUC/ICC Number: Company Name: Reporting Officer Name/ID: Report Date: Facility Telephone: Waterway Involved: Waterway: Spill Site: Cleanup By: Containment: What Happened: Type: Measure: Other: Type: Measure: Other: Date/Time: Year: Agency: Incident Date: Admin Agency: Amount: Contained: Site Type: E Date: Substance: Quantity Released: Unknown: Substance #2: Substance #3: Evacuations: Number of Injuries: Number of Fatalities: #1 Pipeline: #2 Pipeline: #3 Pipeline: #1 Vessel >= 300 Tons: #2 Vessel >= 300 Tons: #3 Vessel >= 300 Tons: Evacs: Injuries: Fatals: Comments: Description:

Not reported Not reported Not reported Not reported Not reported Not reported Yes Storm Drain Residence Reporting Party Not reported Not reported Not reported Not reported Not reported SEWAGE Gal(s) Not reported 600 2015 City of Santa Monica 05/07/2015 City of Santa Monica Not reported Yes Storm Drain Not reported Sewage 50 Not reported Not reported Not reported Not reported Not reported Not reported No No No No No No No No No Not reported Caller states due to root blockage in a private lateral sewage released into an alley way and into a storm drain. Caller states the washdown entered the storm drain but the storm drain gets diverted to the sanitary sewer at the Rose Ave

diversion.

Vehicle State:

Vehicle Id Number: CA DOT PUC/ICC Number: Company Name: Reporting Officer Name/ID: MAP FINDINGS

Database(s)

EDR ID Number EPA ID Number

U138 SSE 1/4-1/2 0.287 mi.	KIM LUNDSFORD 1345 SUNSET AVE SANTA MONICA, CA 90	9405		CA HAZNET	S113775431 N/A
1514 ft.	Site 2 of 2 in cluster U				
Relative: Lower Actual: 98 ft.	HAZNET: envid: Year: GEPAID: Contact: Telephone: Mailing Name: Mailing Address: Mailing City,St,Zip: Gen County: TSD EPA ID: TSD County: Waste Category: Disposal Method: Tons: Cat Decode: Method Decode: Facility County:	S113775431 2012 CAC002688307 KIM LUNDSFORD 3103941579 Not reported 1345 SUNSET AVE SANTA MONICA, CA 90 Los Angeles AZC950823111 99 Not reported Landfill Or Surface Impo Include On-Site Treatme 0.4 Not reported Not reported Los Angeles	oundment That Will Be Closed As Landfill(T	0	
X139 WNW 1/4-1/2 0.287 mi. 1517 ft.	1400 PICO BLVD. SANTA MONICA, CA 90 Site 1 of 27 in cluster X	1405		CA CHMIRS	S110979476 N/A
Relative: Lower	CHMIRS: OES Incident Numb				
Actual:	OES notification:	er:	10-2936 05/11/2010		

Not reported Not reported Not reported

Not reported Not reported Site

MAP FINDINGS

Database(s) EPA ID N

EDR ID Number EPA ID Number

S110979476

(Continued) Report Date: Facility Telephone: Waterway Involved: Waterway: Spill Site: Cleanup By: Containment: What Happened: Type: Measure: Other: Date/Time: Year: Agency: Incident Date: Admin Agency: Amount: Contained: Site Type: E Date: Substance: Quantity Released: Unknown: Substance #2: Substance #3: Evacuations: Number of Injuries: Number of Fatalities: #1 Pipeline: #2 Pipeline: #3 Pipeline: #1 Vessel >= 300 Tons: #2 Vessel >= 300 Tons: #3 Vessel >= 300 Tons: Evacs: Injuries: Fatals: Comments: Description:

Not reported Not reported No 1 gallon contained in the storm drain, did NOT reach the Ocean Merchant/Business, Residence **Responsible Party** Not reported Not reported Not reported Gal(s) Not reported 1000 2010 City of Santa Monica 5/11/2010 City of Santa Monica Not reported Yes 1 gallon contained in the storm drain, did NOT reach the Ocean Not reported Sewage 50 Not reported A city main sewer line overflowed due to a blockage (roots).

W140 WSW 1/4-1/2 0.291 mi. 1537 ft.	JOHN ROBINSON 1207 PEARL ST SANTA MONICA, CA 90405 Site 2 of 2 in cluster W		
Relative:	HAZNET:	C110005001	
Lower	envid: Year:	S112995084 2011	
Actual: 136 ft.	GEPAID: Contact: Telephone: Mailing Name: Mailing Address: Mailing City,St,Zip: Gen County: TSD EPA ID:	CAC002678023 JOHN ROBINSON 3104520368 Not reported 1207 PEARL ST SANTA MONICA, CA 90405 Not reported AZC950823111	

CA HAZNET S112995084 N/A

Database(s)

EDR ID Number EPA ID Number

JOHN ROBINSON (Continued)

TSD County: Waste Category: Disposal Method:	Not reported Asbestos containing waste Landfill Or Surface Impoundment That Will Be Closed As Landfill(To Include On-Site Treatment And/Or Stabilization)
Tons:	0.4
Cat Decode:	Not reported
Method Decode:	Not reported
Facility County:	Los Angeles
envid:	S112995084
Year:	2011
GEPAID:	CAC002678023
Contact:	JOHN ROBINSON
Telephone:	3104520368
Mailing Name:	Not reported
Mailing Address:	1207 PEARL ST
Mailing City,St,Zip:	SANTA MONICA, CA 90405
Gen County:	Not reported
TSD EPA ID:	AZC950823111
TSD County:	Not reported
Waste Category:	Asbestos containing waste
Disposal Method:	Landfill Or Surface Impoundment That Will Be Closed As Landfill(To
	Include On-Site Treatment And/Or Stabilization)
Tons:	0.4
Cat Decode:	Not reported
Method Decode:	Not reported
Facility County:	Los Angeles

V141

North 1/4-1/2 0.293 mi.	1905 PICO BLVD X 19TH CT SANTA MONICA, CA 90401	
1545 ft.	Site 11 of 12 in cluster V	
Relative: Higher Actual: 161 ft.	CHMIRS: OES Incident Number: OES notification: OES Date: OES Time: Date Completed: Property Use: Agency Id Number: Agency Incident Number: Time Notified: Time Completed:	4-0660 02/04/2014 Not reported Not reported Not reported Not reported Not reported Not reported Not reported
	Surrounding Area:	Not reported
	Estimated Temperature:	Not reported
	Property Management:	Not reported
	More Than Two Substances Involved?:	Not reported
	Resp Agncy Personel # Of Decontaminated:	Not reported
	Responding Agency Personel # Of Injuries:	Not reported
	Responding Agency Personel # Of Fatalities: Others Number Of Decontaminated:	Not reported Not reported
	Others Number Of Injuries:	Not reported
	Others Number Of Fatalities:	Not reported
	Vehicle Make/year:	Not reported
	Vehicle License Number: Vehicle State:	Not reported Not reported

S112995084

CA CHMIRS S116362505 N/A

Database(s)

EDR ID Number EPA ID Number

S116362505

(Continued)

Site

Vehicle Id Number: CA DOT PUC/ICC Number: Company Name: Reporting Officer Name/ID: Report Date: Facility Telephone: Waterway Involved: Waterway: Spill Site: Cleanup By: Containment: What Happened: Type: Measure: Other: Type: Measure: Other: Date/Time: Year: Agency: Incident Date: Admin Agency: Amount: Contained: Site Type: E Date: Substance: Quantity Released: Unknown: Substance #2: Substance #3: Evacuations: Number of Injuries: Number of Fatalities: #1 Pipeline: #2 Pipeline: #3 Pipeline: #1 Vessel >= 300 Tons: #2 Vessel >= 300 Tons: #3 Vessel >= 300 Tons: Evacs: Injuries: Fatals: Comments: Description:

Not reported Not reported Not reported Not reported Not reported Not reported Yes Pico - Kenner Diversion Road No Not reported Not reported Not reported Not reported Not reported SEWAGE Gal(s) Not reported 905 2014 City of Santa Monica 2/4/2014 Not reported Not reported Yes Pico - Kenner Diversion Not reported Sewage 300 Not reported Not reported Not reported Not reported Not reported Not reported No No No No No No No Blockage No Not reported Caller states a root blockage in a clean out line caused the overflow of 300 gallons of sewage and flowed down an alley and on to Pico Blvd and 50 gallons flowed into a storm drain. The release on the street was cleaned by a vacuum truck.

Map ID		MAP FINDINGS			
Direction Distance Elevation	Site	۲		Database(s)	EDR ID Number EPA ID Number
X142 WNW 1/4-1/2 0.294 mi.	MACDOWELL TRUST PRO 1348 PICO BLVD W SANTA MONICA, CA	PERTY		CA RGA LUST	S114646426 N/A
1552 ft.	Site 2 of 27 in cluster X				
Relative: Lower	RGA LUST: 2012 2011		1348 PICO BLVD W 1348 PICO BLVD W		
Actual: 137 ft.	2010 2009 2008 2007 2006 2005 2003 2002 2001 2000	MACDOWELL TRUST PROPERTY MACDOWELL TRUST PROPERTY	1348 PICO BLVD W 1348 PICO BLVD W		
X143 WNW 1/4-1/2 0.294 mi.	HANS MOBIL 1348 PICO BLVD SANTA MONICA, CA 9040	;	CA	A SWEEPS UST CA FID UST	S101583176 N/A
1552 ft.	Site 3 of 27 in cluster X				
Relative: Lower	SWEEPS UST: Status: Comp Number:	Active 60958			
Actual: 137 ft.	Number: Board Of Equalization: Referral Date: Action Date: Created Date: Owner Tank Id: SWRCB Tank Id: Tank Status: Capacity: Active Date: Tank Use: STG: Content: Number Of Tanks: Status: Comp Number: Number: Board Of Equalization: Referral Date: Action Date: Created Date: Owner Tank Id: SWRCB Tank Id: Tank Status: Capacity: Active Date: Tank Use: STG: Content: Number Of Tanks:	2			

Database(s)

EDR ID Number EPA ID Number

HANS MOBIL (Continued)

	(,	
	Status:	Active
	Comp Number:	60958
	Number:	2
	Board Of Equalization:	44-010581
	Referral Date:	06-18-91
	Action Date:	06-18-91
	Created Date:	02-29-88
	Owner Tank Id:	H-91002
	SWRCB Tank Id:	19-033-060958-000003
	Tank Status:	А
	Capacity:	8000
	Active Date:	06-18-91
	Tank Use:	M.V. FUEL
	STG:	P
	Content:	LEADED
	Number Of Tanks:	
	Number OF Fairks.	Not reported
	Status:	Active
	Comp Number:	60958
	Number:	2
	Board Of Equalization:	44-010581
	Referral Date:	06-18-91
	Action Date:	06-18-91
	Created Date:	02-29-88
	Owner Tank Id:	M-91002
	SWRCB Tank Id:	19-033-060958-000004
	Tank Status:	A
	Capacity:	8000
	Active Date:	06-18-91
	Tank Use:	M.V. FUEL
	STG:	P
	-	
	Content:	REG UNLEADED
	Number Of Tanks:	Not reported
	Status:	Active
	Comp Number:	60958
	Number:	2
	Board Of Equalization:	44-010581
	Referral Date:	06-18-91
	Action Date:	06-18-91
	Created Date:	02-29-88
	Owner Tank Id:	5
	SWRCB Tank Id:	19-033-060958-000005
	Tank Status:	А
	Capacity:	7900
	Active Date:	01-12-90
	Tank Use:	M.V. FUEL
	STG:	P
	Content:	REG UNLEADED
	Number Of Tanks:	Not reported
•	A FID UST:	
,,		

CA FID UST:

19002924
UTNKA
00060958
Not reported
Not reported

S101583176

Map ID Direction Distance		MAP FINDINGS		EDR ID Number
Elevation	Site		Database(s)	EPA ID Number
	HANS MOBIL (Continu	ed)		S101583176
	Facility Phone: Mail To: Mailing Address: Mailing Address 2: Mailing City,St,Zip: Contact: Contact Phone: DUNs Number: NPDES Number: EPA ID: Comments: Status:	2134521632 Not reported 1348 PICO BLVD Not reported SANTA MONICA 90405 Not reported Not reported Not reported Not reported Not reported Not reported Active		
X144 WNW 1/4-1/2 0.294 mi. 1552 ft.	SUPERCHARGED INC 1348 PICO BLVD SANTA MONICA, CA 9 Site 4 of 27 in cluster X	0405	FINDS	1016435034 N/A
Relative:	FINDS:			
Lower	Registry ID:	110055876707		
Actual: 137 ft.		est/Information System TATE MASTER		
		Click this hyperlink while viewing on your computer to access additional FINDS: record(s) in the EDR Site Report.		
X145 WNW 1/4-1/2 0.294 mi.	HAN'S SHELL SERVICI 1348 PICO BLVD., W. SANTA MONICA, CA	CENTER	CA RGA LUST	S114630409 N/A
1552 ft.	Site 5 of 27 in cluster X			
Relative: Lower		994 HAN'S SHELL SERVICE CENTER 1348 PICO BLVD., W. 993 HAN'S SHELL SERVICE CENTER 1348 PICO BLVD., W.		
Actual: 137 ft.				
X146 WNW 1/4-1/2 0.294 mi. 1552 ft.	HANS SHELL STATION 1348 W PICO BLVD SANTA MONICA, CA 9 Site 6 of 27 in cluster X	0405	CA HIST UST	S118410907 N/A
Relative: Lower	HIST UST: File Number:	00026B08		
Actual: 137 ft.	URL: Region: Facility ID: Facility Type: Other Type: Contact Name: Telephone:	http://geotracker.waterboards.ca.gov/ustpdfs/pdf/00 Not reported Not reported Not reported Not reported Not reported Not reported Not reported	0026B08.pdf	

Database(s)

	HANS SHELL STATION	(Continued)				S118410907
	Owner Name:		Not reported			
	Owner Address:		Not reported			
	Owner City,St,Zip:		Not reported			
	Total Tanks:		Not reported			
	Tank Num:		Not reported			
	Container Num:		Not reported			
	Year Installed: Tank Capacity:		Not reported			
	Tank Used for:		Not reported Not reported			
	Type of Fuel:		Not reported			
	Container Construct	tion Thickness:	Not reported			
	Leak Detection:		Not reported			
	Click here for Geo T	Fracker PDF:				
47 NW 1-1/2 294 mi.	MACDOWELL TRUST P 1348 PICO BLVD W SANTA MONICA, CA 90				FINDS	1023316590 N/A
52 ft.	Site 7 of 27 in cluster X					
elative: wer	FINDS:					
tual:	Registry ID:	1100	66098591			
7 ft.	Environmental Inter S	est/Information S	5			
			k while viewing on your com S: record(s) in the EDR Site			
48 NW 1-1/2	HAN'S SHELL SERVICE 1348 PICO BLVD W SANTA MONICA, CA	CENTER			CA RGA LUST	S114630408 N/A
294 mi. 52 ft.	Site 8 of 27 in cluster X					
lative: wer	RGA LUST: 1	995 HAN'S SI	HELL SERVICE CENTER	1348 PICO BLVD W		
tual: 7 ft.						
49	THE MACDOWELL TRU	ST			CA HAZNET	S112855583
W	1348 PICO BLVD					N/A
-1/2	SANTA MONICA, CA 90	0405				
	Site 9 of 27 in cluster X					
	Site 3 Of 21 III Clustel A					
52 ft.						
52 ft. elative:	HAZNET:	C112055502				
52 ft. elative:	envid:	S112855583				
52 ft. elative: ower	envid: Year:	1994	54			
52 ft. elative: ower ctual:	envid: Year: GEPAID:	1994 CAC00095046				
294 mi. 52 ft. elative: ower ctual: 7 ft.	envid: Year:	1994				

Database(s)

EDR ID Number EPA ID Number

S112855583

THE MACDOWELL TRUST (Continued)

355 S GRAND AVE, #2600 Mailing Address: LOS ANGELES, CA 900710000 Mailing City, St, Zip: Gen County: Not reported TSD EPA ID: CAT080013352 TSD County: Not reported Waste Category: Tank bottom waste Disposal Method: Recycler 7.5060 Tons: Cat Decode: Not reported Method Decode: Not reported Facility County: Los Angeles S112855583 envid: Year: 1993 GEPAID: CAC000950464 Contact: THE MACDOWELL TRUST Telephone: 2133461419 Mailing Name: Not reported 355 S GRAND AVE, #2600 Mailing Address: Mailing City, St, Zip: LOS ANGELES, CA 900710000 Gen County: Not reported CAD981696420 TSD EPA ID: TSD County: Not reported Waste Category: Oil/water separation sludge Transfer Station Disposal Method: 3.50280000000 Tons: Cat Decode: Not reported Method Decode: Not reported Facility County: Los Angeles

CA UST U003783625 N/A

X150 WNW 1/4-1/2 0.294 mi. 1552 ft.	WEST PICO MOBIL 1348 PICO BLVD SANTA MONICA, CA 90405 Site 10 of 27 in cluster X	
Relative: Lower Actual:	UST: Facility ID: Permitting Agency: Latitude:	600103 SANTA I 34.01692
137 ft.	Longitude:	-118.474
	Facility ID: Permitting Agency: Latitude: Longitude:	Not repo Santa M 34.01565 -118.476

SANTA MONICA, CITY OF 34.0169201 -118.4747906

Not reported Santa Monica Fire Department 34.01565 -118.47609

Database(s)

		~ · · · · - · ·	0
		CA HAZNET	S113105421 N/A
	405		
Site 11 of 27 in cluster X	4		
HAZNET:			
envid:	S113105421		
Contact:			
Telephone:	3104520900		
Mailing Name:	Not reported		
0			
• • •			
TSD EPA ID:			
TSD County:	Not reported		
Waste Category:	Aqueous solution with total organic residues less than 10 percent		
•	•		
Method Decode:	•		
Facility County:	Los Angeles		
		CA HAZNET	S112956717 N/A
	Site 11 of 27 in cluster X HAZNET: envid: Year: GEPAID: Contact: Telephone: Mailing Name: Mailing Address: Mailing City,St,Zip: Gen County: TSD EPA ID: TSD County: Waste Category: Disposal Method: Tons: Cat Decode: Method Decode: Facility County: JAQUES MASSACHI 1348 PICO BLVD SANTA MONICA, CA 90 Site 12 of 27 in cluster X HAZNET: envid: Year: GEPAID: Contact: Telephone: Mailing Name: Mailing Address: Mailing City,St,Zip: Gen County: TSD EPA ID: TSD County: Waste Category:	1348 PICO BLVD SANTA MONICA, CA 90405 Site 11 of 27 in cluster X HAZNET: envid: S113105421 Year: 2004 GEPAID: CAL000207226 Contact: OSKO KARAGHOSSIAN/OWNER Telephone: 3104520900 Mailing Name: Not reported Mailing City, SLZip: SAN JOSE, CA 95110000 Gen County: Not reported TSD EPA ID: CAT080013352 TSD County: Not reported Waste Category: Aqueous solution with total organic residues less than 10 percent Disposal Method: Not reported Method Decode: Not reported Method Decode: Not reported Method Decode: Not reported SANTA MONICA, CA 90405 Site 12 of 27 in cluster X HAZNET: envid: S112956717 Year: 2006 GEPAID: CAC002608911 Contact: JAQUES MASSACHI Telephone: 2138401200 Mailing Name: Not reported Mailing Name: Not reported Mathod Decode: Not reported SANTA MONICA, CA 90405 Site 12 of 27 in cluster X HAZNET: envid: S112956717 Year: 2006 GEPAID: CAC002608911 Contact: JAQUES MASSACHI Telephone: 2138401200 Mailing Name: Not reported Mailing Name: Not reported Mailing City, St,Zip: HOLLYWOOD, CA 900288125 Gen County: Not reported Mailing City, St,Zip: HOLLYWOOD, CA 900288125 Gen County: Not reported Waste Category: Waste oil and mixed oil Disposal Method: Storage, Bulking, And/Or Transfer Off SiteNo Treatment/Reovery	1348 PICO BLVD SANTA MONICA, CA 90405 Site 11 of 27 in cluster X HAZNET: envici: S113105421 Year: 2004 GEPAID: CAL000207226 Contact: OSKO KARAGHOSSIAN/OWNER Telephone: 3104520900 Mailing Name: Not reported Mailing Address: 1762 TECHNOLOGY DR #223 Mailing City,SLZp: SAN JOSE, CA 951100000 Gen County: Not reported TSD EPA ID: CAT080013352 TSD County: Not reported TSD EPA ID: CAT080013352 TSD County: Not reported Mailing Address: 0.39 Cat Decode: Not reported Method Decode: Not reported Mathed Decode: Not reported Mathed Decode: Not reported Mathed Decode: Not reported Method Decode: Not reported Method Decode: Not reported SANTA MONICA, CA 90405 Site 12 of 27 in cluster X HAZNET: envid: S112956717 Year: 2006 GEPAID: CAC002608911 Contact: JAQUES MASSACHI Telephone: 2138401200 Mailing Name: Not reported Mailing Name: Not reporte

Man ID]		
Map ID Direction		MAP FINDINGS		
Distance Elevation	Site		Database(s)	EDR ID Number EPA ID Number
X153 WNW 1/4-1/2 0.294 mi. 1552 ft.	MACDOWELL TRUST PROPERTY 1348 PICO SANTA MONICA, CA 90405 Site 13 of 27 in cluster X		CA HIST CORTESE	S102436825 N/A
Relative:	HIST CORTESE:			
Lower		TESE		
Actual: 137 ft.	Reg By: LTN	ΚΑ 50116		
	Reg ld: 9040	50116		
X154 WNW 1/4-1/2 0.294 mi. 1552 ft.	HAN'S SHELL STATION 1348 PICO BLVD SANTA MONICA, CA 90405 Site 14 of 27 in cluster X		CA HIST UST	U001564010 N/A
Relative: Lower	HIST UST: File Number:	Not reported		
Actual: 137 ft.	URL: Region: Facility ID: Facility Type: Other Type: Contact Name: Telephone: Owner Name: Owner Address: Owner City,St,Zip: Total Tanks: Tank Num: Container Num:	Not reported STATE 00000060958 Gas Station Not reported CHANG J HAN 2134521632 CHANG J HAN 1348 W PICO BLVD SANTA MONICA, CA 90405 0005 001		
	Year Installed:	Not reported		
	Tank Capacity: Tank Used for:	PRODUCT		
	Type of Fuel: Container Construction Thickness:	UNLEADED Not reported		
	Leak Detection:	Stock Inventor, 10		
	Tank Num: Container Num: Year Installed: Tank Capacity: Tank Used for: Type of Fuel: Container Construction Thickness: Leak Detection:	002 2 Not reported 00000000 WASTE WASTE OIL Not reported None		
	Tank Num: Container Num:	003 3		
	Year Installed:	Not reported		
	Tank Capacity: Tank Used for:	00000000 PRODUCT		
	Type of Fuel: Container Construction Thickness:	REGULAR Not reported		
	Leak Detection:	None		
	Tank Num:	004		

Database(s)

EDR ID Number **EPA ID Number**

HAN'S SHELL STATION (Continued)

Container Num:	4
Year Installed:	Not reported
Tank Capacity:	00000000
Tank Used for:	PRODUCT
Type of Fuel:	PREMIUM
Container Construction Thickness:	Not reported
Leak Detection:	None
Tank Num:	005
Container Num:	5
Year Installed:	Not reported
Tank Capacity:	0000000
Tank Used for:	PRODUCT
Type of Fuel:	DIESEL
Container Construction Thickness:	Not reported
Leak Detection:	None

X155 SUPERCHARGED INC WNW 1348 PICO BLVD

Tons:

Cat Decode:

2.91 Not reported

1/4-1/2 SANTA MONICA, CA 90405 0.294 mi. 1552 ft. Site 15 of 27 in cluster X HAZNET: **Relative:** envid: S113146747 Lower 2013 Year: Actual: GEPAID: CAL000317579 137 ft. Contact: JAZMIN RAMOS 3102550926 Telephone: Mailing Name: Not reported Mailing Address: 1425 N CAHUENGA BLVD Mailing City, St, Zip: LOS ANGELES, CA 900288125 Gen County: Los Angeles TSD EPA ID: CAD008252405 Los Angeles TSD County: Waste Category: Not reported **Disposal Method:** Fuel Blending Prior To Energy Recovery At Another Site Tons: 0.18 Cat Decode: Not reported Method Decode: Not reported Facility County: Not reported envid: S113146747 Year: 2007 GEPAID: CAL000317579 Contact: JAQUES MASSACHI 3234676646 Telephone: Mailing Name: Not reported 1425 N CAHUENGA BLVD Mailing Address: Mailing City, St, Zip: HOLLYWOOD, CA 900288125 Gen County: Not reported TSD EPA ID: CAT080013352 Not reported TSD County: Waste Category: Tank bottom waste **Disposal Method:** Discharge To Sewer/Potw Or Npdes(With Prior Storage--With Or Without Treatment)

CA HAZNET S113146747 N/A

Site History:

MAP FINDINGS

Database(s)

EDR ID Number EPA ID Number

	SUPERCHARGED INC	(Continued)			S113146747
	Method Decode:	Not reported			
	Facility County:	Los Angeles			
	Facility County.	LUS Aligeles			
	envid:	S113146747			
	Year:	2007			
	GEPAID:	CAL00031757	0		
	Contact:	JAQUES MAS			
		3234676646	5ACI II		
	Telephone:				
	Mailing Name:	Not reported			
	Mailing Address:	1425 N CAHU			
	Mailing City,St,Zip		0, CA 900288125		
	Gen County:	Not reported			
	TSD EPA ID:	CAT08001335	52		
	TSD County:	Not reported	un et e		
	Waste Category:	Tank bottom w			
	Disposal Method:		ry Of Reclamation For Reuse Including Acid Regen	eration,	
	-	Organics Reco	overy Ect		
	Tons:	16.68			
	Cat Decode:	Not reported			
	Method Decode:	Not reported			
	Facility County:	Los Angeles			
X156 WNW 1/4-1/2 0.294 mi.	SHELL 1348 PICO BLVD W SANTA MONICA, CA			CA RGA LUST	S114689312 N/A
1552 ft.	Site 16 of 27 in cluster	х			
	DOALUOT				
Relative:	RGA LUST:				
Lower		1998 SHELL 1997 SHELL	1348 PICO BLVD W 1348 PICO BLVD W		
Actual:		1996 SHELL	1348 PICO BLVD W		
137 ft.		1550 ONLEE	1340 T 100 DEVD W		
X157 WNW	MACDOWELL TRUST			CA LUST	S103891108 N/A
1/4-1/2	SANTA MONICA, CA	90405			
0.294 mi. 1552 ft.	Site 17 of 27 in cluster	v			
1552 11.		^			
Relative:	LUST:				
Lower	Region:		STATE		
	Global Id:		T0603701431		
Actual:	Latitude:		34.015657		
137 ft.	Longitude:		-118.476086		
	Case Type:		LUST Cleanup Site		
	Status:		Completed - Case Closed		
	Status Date:		03/07/1996		
	Lead Agency:		SANTA MONICA, CITY OF		
	Case Worker:		Not reported		
	Local Agency:		Not reported		
	RB Case Number:		904050116		
	LOC Case Numbe	r:	Not reported		
	File Location:		Not reported		
	Potential Media Af	fect:	Soil		
	Potential Contamir	nants of Concern:	Gasoline		
	Site History		Not reported		

Not reported

Database(s)

EDR ID Number EPA ID Number

MACDOWELL TRUST PROPERTY (Continued)

S103891108

Click here to access the California GeoTracker records for this facility:

Contact: Global Id: T0603701431 Regional Board Caseworker Contact Type: Contact Name: YUE RONG Organization Name: LOS ANGELES RWQCB (REGION 4) Address: 320 W. 4TH ST., SUITE 200 City: Los Angeles Email: yrong@waterboards.ca.gov Phone Number: Not reported Status History: Global Id: T0603701431 Completed - Case Closed Status: Status Date: 03/07/1996 Global Id: T0603701431 Open - Case Begin Date Status: Status Date: 11/29/1990 Global Id: T0603701431 Status: **Open - Remediation** 07/16/1992 Status Date: T0603701431 Global Id: Status: **Open - Site Assessment** 12/19/1990 Status Date: **Regulatory Activities:** Global Id: T0603701431 Action Type: Other Date: 11/29/1990 Action: Leak Discovery T0603701431 Global Id: Action Type: Other 11/29/1990 Date: Action: Leak Stopped Global Id: T0603701431 Action Type: Other 12/19/1990 Date: Action: Leak Reported LUST REG 4: Region: 4 Regional Board: 04 Los Angeles County: 904050116 Facility Id: Case Closed Status: Substance: Gasoline Substance Quantity: Not reported

Not reported

Local Case No:

Database(s)

EDR ID Number EPA ID Number

S103891108

мас	DOWELL TRUST PROPER	TY (Continued)	
	Case Type:	Soil	
	Abatement Method Used at	the Site:	Not reported
	Global ID:	T0603701431	•
	W Global ID:	Not reported	
	Staff:	UNK	
	Local Agency:	19033	
	Cross Street:	014TH ST.	
	Enforcement Type:	Not reported	
	Date Leak Discovered:	11/29/1990	
	Date Leak First Reported:		12/19/1990
	Date Leak Record Entered:	1/11/1991	
	Date Confirmation Began:	Not reported	
	Date Leak Stopped:	11/29/1990	
	Date Case Last Changed or	n Database:	3/7/1996
	Date the Case was Closed:		3/7/1996
	How Leak Discovered:	Tank Closure	
	How Leak Stopped:	Not reported	
	Cause of Leak:	UNK	
	Leak Source:	UNK	
	Operator:	HAN, CONNIE	
	Water System:	Not reported	
	Well Name:	Not reported	
	Approx. Dist To Production	Well (ft):	5150.0162075200881151498336899
	Source of Cleanup Funding		UNK
	Preliminary Site Assessmer		: Not reported
	Preliminary Site Assessmer	nt Began:	12/19/1990
	Pollution Characterization B	0	Not reported
	Remediation Plan Submitte		Not reported
	Remedial Action Underway:		7/16/1992
	Post Remedial Action Monit	oring Began:	Not reported
	Enforcement Action Date:		Not reported
	Historical Max MTBE Date:		Not reported
	Hist Max MTBE Conc in Gro		Not reported
	Hist Max MTBE Conc in Soi		Not reported
	Significant Interim Remedia		Not reported
	GW Qualifier: Soil Qualifier:	Not reported	
	Organization:	Not reported	
	Ovner Contact:	Not reported Not reported	
	Responsible Party:	NORTHERN TRUST	
	RP Address:		SUITE #2600, LOS ANGELES, CA 90071
	Program:	LUST	00112 #2000, 200 ANGE220, 0A 30071
	Lat/Long:	34.0155712 / -1	
	Local Agency Staff:	UNK	
	Beneficial Use:	Not reported	
	Priority:	Not reported	
	Cleanup Fund Id:	Not reported	
	Suspended:	Not reported	
	Assigned Name:	Not reported	
	Summary:	Not reported	
	-	-	

Database(s)

X158 WNW 1/4-1/2 0.294 mi.	WOODLEY B R 1348 PICO BLVD SANTA MONICA, CA	EDR Hist Auto 1009018284 N/A
1552 ft.	Site 18 of 27 in cluster X	
Relative: Lower	EDR Hist Auto	
Actual: 137 ft.	Year: Name: 1933 HONEYWELL L D 1933 HONEYWELL L D 1936 CROMWELL D M 1936 CROMWELL D M 1940 WOODLEY B B 1948 WOODLEY B R 1948 WOODLEY B R 1954 WOODLEY BYRON R 1954 WOODLEY BYRON R 1954 WOODLEY BYRON R 1986 HANS SERVICE CENTER 1987 HANS SERVICE CENTER 1988 HANS SERVICE CENTER 1990 HANS SERVICE CENTER 1990 HANS SERVICE CENTER 1991 HANS SERVICE CENTER 1997 WEST PICO MOBILE SERVICE 1998 WEST PICO MOBILE SERVICE 2003 WEST PICO ULTRAMAR 2003 SIDEWORKS AUTOMOTIVE 2004 WEST PICO ULTRAMAR 2005 WEST PICO ULTRAMAR 2005 WEST PICO ULTRAMAR 2006 GOLDEN COAST LLC 2010 CHEVRON 5027 2011 CHEVRON 5027 2013 CHEVRON 5027 2014 CHEVRON 5027	Type: GASOLINE AND OIL SERVICE STATIONS GASOLINE STATIONS GASOLINE STATIONS GASOLINE STATIONS General Automotive Repair Shops General Automotive Repair Shops General Automotive Repair Shops Gasoline Service Stations, NEC Gasoline Service Stations Gasoline Service Stations Gasoline Service Stations General Automotive Repair Shops Gasoline Service Stations Gasoline Service Stations Gasoline Service Stations Gasoline Service Stations General Automotive Repair Shops Gasoline Service Stations Gasoline Service Stations Casoline Service Stations Gasoline Service Stations Casoline Service Stations, NEC Gasoline Service Stations, NEC Gasoline Service Stations, NEC Gasoline Service Stations, NEC Gasoline Service Stations, NEC
Y159 North 1/4-1/2 0.296 mi.	HOCHHALTER VICTOR L 1944 PICO BLVD SANTA MONICA, CA	EDR Hist Auto 1009019010 N/A
1564 ft.	Site 1 of 12 in cluster Y	
Relative: Higher	EDR Hist Auto	Time
Actual: 158 ft.	Year: Name: 1948 KRATZER 0 A 1948 HOCHHALTER V L 1948 HOCHHALTER V L 1948 KRATZER 0 A 1954 HOCHHALTER VICTOR L 1954 HOCHHALTER VICTOR L 1969 HOCHHALTER VICTOR L 1969 HOCHHALTER VICTOR L 1989 PAES UNION SERVICE 1991 PAES UNION SERVICE 1992 PAES UNION SERVICE 1993 PAES UNION SERVICE 1993 PAES UNION SERVICE 1994 SANTA MONICA UNOCAL 1995 SANTA MONICA UNOCAL 1996 SMB CORPORATION	Type: GASOLINE AND OIL SERVICE STATIONS AUTO REPAIRS AUTOMOBILE REPAIRING GASOLINE AND OIL SERVICE STATIONS AUTOMOBILE REPAIRING AUTOMOBILE REPAIRING Gasoline Service Stations Gasoline Service Stations

Database(s)

EDR ID Number **EPA ID Number**

1009019010

HOCHHALTER VICTOR L (Continued)

1997	SMB CORPORATION
1998	SMB CORPORATION
1999	SMB CORPORATION
2000	SMB CORPORATION
2001	SMB CORPORATION
2002	JOHNATHAN INC
2002	SMB CORPORATION
2003	SMB CORPORATION
2003	JOHNATHAN INC
2004	JOHNATHAN INC
2004	SMB CORPORATION
2005	SMB CORPORATION
2005	JOHNATHAN INC
2006	JOHNATHAN INC
2006	SMB CORPORATION
2007	JOHNATHAN INC
2007	SMB CORPORATION
2008	SMB CORPORATION
2008	JOHNATHAN INC
2009	SMB CORPORATION
2009	JOHNATHAN INC
2010	SMB CORPORATION
2010	JOHNATHAN INC
2011	JOHNATHAN INC
2011	SMB CORPORATION
2012	SMB CORPORATION
2012	JOHNATHAN INC
2013	SMB CORPORATION
2013	JOHNATHAN INC
2014	JOHNATHAN INC
2014	SMB CORPORATION

Gasoline Service Stations Gasoline Service Stations Gasoline Service Stations **Gasoline Service Stations Gasoline Service Stations Gasoline Service Stations Gasoline Service Stations Gasoline Service Stations** Gasoline Service Stations **Gasoline Service Stations Gasoline Service Stations**

Y160	TOSCO S.S. #1974
North	1944 PICO
1/4-1/2	SANTA MONICA C

SANTA MONICA, CA 90405	
Site 2 of 12 in cluster f	
LUST: Region: Global Id:	STATE T0603701432
Latitude: Longitude: Case Type: Status: Status Date: Lead Agency: Case Worker: Local Agency: RB Case Number: LOC Case Number: File Location: Potential Media Affect: Potential Contaminants of Concern:	34.0194872 -118.4693938 LUST Cleanup Site Completed - Case Closed 04/24/2008 SANTA MONICA, CITY OF MH SANTA MONICA, CITY OF 904050125 Not reported Not reported Soil
	Site 2 of 12 in cluster Y LUST: Region: Global Id: Latitude: Longitude: Case Type: Status: Status Date: Lead Agency: Case Worker: Local Agency: RB Case Number: LOC Case Number: File Location:

Click here to access the California GeoTracker records for this facility:

N/A

S100876964 CA LUST CA HIST CORTESE

Database(s)

EDR ID Number EPA ID Number

TOSCO S.S. #1974 (Continued)

S100876964

Contact: Global Id: T0603701432 Contact Type: Local Agency Caseworker Contact Name: MONICA HANLEY SANTA MONICA, CITY OF Organization Name: Address: 333 Olympic Drive - 2nd Floor SANTA MONICA City: monica.hanley@smgov.net Email: Phone Number: Not reported T0603701432 Global Id: Contact Type: Regional Board Caseworker Contact Name: YUE RONG LOS ANGELES RWQCB (REGION 4) Organization Name: 320 W. 4TH ST., SUITE 200 Address: City: Los Angeles Email: yrong@waterboards.ca.gov Phone Number: Not reported Status History: Global Id: T0603701432 Status: Completed - Case Closed 04/24/2008 Status Date: Global Id: T0603701432 Status: Open - Case Begin Date Status Date: 09/15/1997 T0603701432 Global Id: Open - Site Assessment Status: Status Date: 09/15/1997 **Regulatory Activities:** Global Id: T0603701432 Action Type: ENFORCEMENT 04/24/2008 Date: Action: Closure/No Further Action Letter T0603701432 Global Id: Action Type: Other Date: 09/15/1997 Action: Leak Discovery T0603701432 Global Id: Other Action Type: 09/15/1997 Date: Leak Reported Action: HIST CORTESE: CORTESE Region: Facility County Code: 19 LTNKA Reg By: Reg Id: 904050125

Database(s)

Y161 North 1/4-1/2 0.296 mi.	UNOCAL #1974 1944 PICO BLVD SANTA MONICA, CA 90405		CA SWEEPS UST CA FID UST	S101585403 N/A
1564 ft.	Site 3 of 12 in cluster Y			
0.296 mi. 1564 ft. Relative: Higher Actual: 158 ft.	Site 3 of 12 in cluster Y SWEEPS UST: Status: Comp Number: Number: Board Of Equalization: Referral Date: Action Date: Created Date: Owner Tank Id: SWRCB Tank Id: Tank Status: Capacity: Active Date: Tank Use: STG: Content: Number Of Tanks: Status: Created Date: Owner Tank Id: SWRCB Tank Id: Tank Status: Capacity: Active Date: Tank Use: STG: Content: Number: Board Of Equalization: Referral Date: Owner Tank Id: SWRCB Tank Id: Tank Status: Capacity: Active Date: Tank Use: STG: Content: Number Of Tanks: Status: Capacity: Active Date: Tank Use: STG: Content: Number Of Tanks: Status: Capacity: Active Date: Tank Use: STG: Content: Number Of Tanks: Status: Capacity: Active Date: Tank Use: STG: Content: Number Of Tanks: Status: Capacity: Active Date: Tank Use: STG: Comp Number: Number: Board Of Equalization: Referral Date: Created Date: Owner Tank Id: SWRCB Tank Id: Tank Status: Capacity: Active Date: Tank Use: STG: Capacity: Active Date: Tank Id: SWRCB Tank Id: Tank Status: Capacity: Active Date: Tank Use: STG: STG: Capacity: Active Date: Tank Use: STG: Capacity: Active Date: Tank Use: STG: Capacity: Cattive: Capacity: Capacity: Catt	02-11-91 02-29-88 1974-1 19-033-003864-000001 A 12000 02-12-91 M.V. FUEL P REG UNLEADED 3 Active 3864 1 44-001057 02-11-91 02-29-88 1974-2 19-033-003864-000002 A 12000 02-12-91 M.V. FUEL P REG UNLEADED Not reported Active 3864 1		
	Content: Number Of Tanks:	WASTE OIL Not reported		

Y162

MAP FINDINGS

Database(s)

EDR ID Number EPA ID Number

UNOCAL #1974 (Continued)

SERVICE STATION 1974

CA FID UST: Facility ID: Regulated By: Regulated ID: Cortese Code: SIC Code: Facility Phone: Mail To: Mailing Address: Mailing Address 2: Mailing Address 2: Mailing City,St,Zip: Contact: Contact Phone: DUNs Number: NPDES Number: EPA ID: Comments	19023195 UTNKA 00003864 Not reported 2134503376 Not reported 17700 CASTLETON ST Not reported SANTA MONICA 90405 Not reported Not reported Not reported Not reported Not reported Not reported Not reported
Comments:	Not reported Not reported Active
Status:	Active

S101585403

CA HIST UST U001564023

North 1/4-1/2	1944 PICO BLVD SANTA MONICA, CA 90405		N/A
0.296 mi. 1564 ft.	Site 4 of 12 in cluster Y		
Relative:	HIST UST:		
Higher	File Number:	00028F07	
Actual:	URL:	http://geotracker.waterboards.ca.gov/ustpdfs/pdf/00028F07.pdf STATE	
158 ft.	Region: Facility ID:	0000003864	
	Facility Type:	Gas Station	
	Other Type:	Not reported	
	Contact Name:	STEVE PAE	
	Telephone:	2134503376	
	Owner Name:	UNION OIL COMPANY OF CALIFORNI	
	Owner Address:	3701 WILSHIRE BOULEVARD SUITE	
	Owner City,St,Zip:	LOS ANGELES, CA 90010	
	Total Tanks:	0003	
	Tank Num:	001	
	Container Num:	1974-1	
	Year Installed:	1971	
	Tank Capacity:	00009940	
	Tank Used for:	PRODUCT	
	Type of Fuel: Container Construction Thickness:	UNLEADED	
	Leak Detection:	Not reported Stock Inventor, Pressure Test	
	Leak Detection.		
	Tank Num:	002	
	Container Num:	1974-2	
	Year Installed:	1971	
	Tank Capacity:	00009940	
	Tank Used for:	PRODUCT	
	Type of Fuel: Container Construction Thickness:	PREMIUM Not reported	
	Leak Detection:	Not reported Stock Inventor, Pressure Test, 10	

Y163

North 1/4-1/2 0.296 mi. 1564 ft. Relative: Higher Actual: 158 ft.

Enforcement Action Date:

Historical Max MTBE Date:

MAP FINDINGS

Database(s)

EDR ID Number EPA ID Number

SERVICE STATION 1974 (Cont	inued)			U001564023
Tank Num:	003			
Container Num:	19744			
Year Installed:	1961			
Tank Capacity:	00000550			
1 3				
Tank Used for:	WASTE			
Type of Fuel:	UNLEADED			
Container Construction Thic				
Leak Detection:	Stock Invento	or, Pressure Test, 10		
Click here for Geo Tracker F	PDF:		_	
TOSCO S.S. #1974 1944 PICO BLVD SANTA MONICA, CA 90405			CA LUST	S103282043 N/A
Site 5 of 12 in cluster Y				
LUST REG 4:				
Region:	4			
Regional Board:	04			
County:	Los Angeles			
Facility Id:	904050125			
Status:	Leak being confirmed			
Substance:	Benzene			
Substance Quantity:	Not reported			
Local Case No:	Not reported			
Case Type:	Soil			
Abatement Method Used at	the Site:	Not reported		
Global ID:	T0603701432			
W Global ID:	Not reported			
Staff:	UNK			
Local Agency:	19033			
Cross Street:	Not reported			
Enforcement Type:	Not reported			
Date Leak Discovered:	9/15/1997			
Date Leak First Reported:		9/15/1997		
Date Leak Record Entered:				
Date Confirmation Began:	9/15/1997			
Date Leak Stopped:	Not reported			
Date Case Last Changed or		1/16/2001		
Date the Case was Closed:		Not reported		
How Leak Discovered:	Subsurface Monitoring	g		
How Leak Stopped:	Not reported			
Cause of Leak:	Not reported			
Leak Source:	Not reported			
Operator:	Not reported			
Water System:	Not reported			
Well Name:	Not reported			
Approx. Dist To Production		2914.6875786787715174836596792		
Source of Cleanup Funding		Not reported		
Preliminary Site Assessmer				
Preliminary Site Assessmer		Not reported		
Pollution Characterization B	0	Not reported		
Remediation Plan Submittee	***	Not reported		
Remedial Action Underway:		Not reported		
Post Remedial Action Monit		Not reported		
Enforcement Action Date:		Not reported		

Not reported

Not reported

Database(s)

EDR ID Number EPA ID Number

TOSCO S.S. #1974 (Continued)

Hist Max MTBE Conc in Groundwater: Not reported Hist Max MTBE Conc in Soil: 3.8 Significant Interim Remedial Action Taken: Not reported GW Qualifier: Not reported Soil Qualifier: Not reported Organization: Not reported Not reported Owner Contact: Responsible Party: TOSCO MARKETING CO RP Address: P.O. BOX 25376, SANTA ANA, CA 92799 Program: LUST Lat/Long: 34.0194872 / -1 Local Agency Staff: UNK Beneficial Use: Not reported Not reported Priority: Cleanup Fund Id: Not reported Suspended: Not reported Assigned Name: Not reported Summary: Not reported

Y164 North	UNION OIL SERVICE STATION 197 1944 PICO BLVD	CA HIST US
1/4-1/2 0.296 mi. 1564 ft.	SANTA MONICA, CA 90405 Site 6 of 12 in cluster Y	
Relative: Higher Actual: 158 ft.	HIST UST: File Number: URL: Region: Facility ID: Facility Type: Other Type: Contact Name: Telephone: Owner Name: Owner Address: Owner City,St,Zip: Total Tanks: Tank Num: Container Num: Year Installed: Tank Capacity: Tank Used for: Type of Fuel: Container Construction Thickness: Leak Detection:	0002827A http://geotracker.waterboards.ca.gov/ustpdfs/pdf/0002827A.pdf STATE 00000055758 Gas Station Not reported STEVE PAE 2134503376 UNION OIL COMPANY OF CALIFORNI 3701 WILSHIRE BOULEVARD - SUIT LOS ANGELES, CA 90010 0001 0001 1 Not reported 00000120 WASTE WASTE OIL Not reported None

Click here for Geo Tracker PDF:

S103282043

CA HIST UST U001564027 N/A

Database(s)

Y165 North 1/4-1/2	1944 PICO BLVD. SANTA MONICA, CA 90805		CA CHMIRS	S108401537 N/A
0.296 mi. 1564 ft.	Site 7 of 12 in cluster Y			
Relative:	CHMIRS:			
Higher	OES Incident Number:	5-0842		
Actual:	OES notification:	02/07/2005		
158 ft.	OES Date:	Not reported		
100 11.	OES Time:	Not reported		
	Date Completed: Property Use:	Not reported Not reported		
	Agency Id Number:	Not reported		
	Agency Incident Number:	Not reported		
	Time Notified:	Not reported		
	Time Completed:	Not reported		
	Surrounding Area:	Not reported		
	Estimated Temperature:	Not reported		
	Property Management:	Not reported		
	More Than Two Substances Involved?:	Not reported		
	Resp Agncy Personel # Of Decontaminated:	Not reported		
	Responding Agency Personel # Of Injuries:	Not reported		
	Responding Agency Personel # Of Fatalities:			
	Others Number Of Decontaminated:	Not reported		
	Others Number Of Injuries:	Not reported		
	Others Number Of Fatalities: Vehicle Make/year:	Not reported		
	Vehicle License Number:	Not reported Not reported		
	Vehicle State:	Not reported		
	Vehicle Id Number:	Not reported		
	CA DOT PUC/ICC Number:	Not reported		
	Company Name:	Not reported		
	Reporting Officer Name/ID:	Not reported		
	Report Date:	Not reported		
	Facility Telephone:	Not reported		
	Waterway Involved:	Not reported		
	Waterway:	Not reported		
	Spill Site:	Not reported		
	Cleanup By:	Responsible Party		
	Containment:	Not reported		
	What Happened: Type:	Not reported Not reported		
	Measure:	Not reported		
	Other:	Not reported		
	Date/Time:	Not reported		
	Year:	2005		
	Agency:	Beneto Bulk Transport		
	Incident Date:	2/7/200512:00:00 AM		
	Admin Agency:	City of Santa Monica		
	Amount:	Not reported		
	Contained:	Yes		
	Site Type:	Service Station		
	E Date:	Not reported		
	Substance:	Unleaded Gasoline		
	Gallons:	15		
	Unknown:	0 Not reported		
	Substance #2: Substance #3:	Not reported Not reported		
		norreported		

Map ID		MAP FINE	DINGS		
Direction Distance Elevation	۲ Site			Database(s)	EDR ID Number EPA ID Number
	(Continued)				S108401537
	Evacuations: Number of Injuries:	0 0			
	Number of Fatalities:	0			
	#1 Pipeline:	Not repo			
	#2 Pipeline:	Not rep			
	#3 Pipeline: #1 Vessel >= 300 Tons:	Not repo			
	#2 Vessel >= 300 Tons:	Not rep			
	#3 Vessel >= 300 Tons:	Not repo			
	Evacs: Injuries:	Not repo			
	Fatals:	Not rep			
	Comments:	Not repo			
	Description:	Release complet	ed due to equipment failure. Clean up) is	
		complet	le.		
				_	
Y166 North	TOSCO CORPORATION #30418 1944 PICO BLVD			CA UST	U003942198 N/A
1/4-1/2	SANTA MONICA, CA 90405				N/A
0.296 mi.					
1564 ft.	Site 8 of 12 in cluster Y				
Relative:		600204			
Higher	Facility ID: Permitting Agency:	600291 SANTA MONICA, CITY	OF		
Actual:	Latitude:	34.0203766			
158 ft.	Longitude:	-118.4682382			
	Facility ID:	90-1362.02			
	Permitting Agency:	Santa Monica Fire Depa	artment		
	Latitude: Longitude:	34.01915 -118.46953			
	Longitude.	-110.40333			
				_	
Y167 North	1944 PICO BLVD 1944 PICO BLVD			HMIRS	2005713552 N/A
1/4-1/2	SANTA MONICA, CA				
0.296 mi.					
1564 ft.	Site 9 of 12 in cluster Y				
Relative: Higher			your computer to access		
-	additional I	HMIRS detail in the EDR	Site Report.		
Actual: 158 ft.					
168 NNW	MAXWELLS CARPET SERVICE 2006 18TH ST		EDR H	list Cleaner	1018616536 N/A
1/4-1/2	SANTA MONICA, CA 90404				N/A
0.297 mi. 1569 ft.					
Relative:	EDR Hist Cleaner				
Higher	Year: Name:		Туре:		
Actual:	1992 MAXWELLS CARPE	T SERVICE	Carpet And Upholstery Cleaning		
151 ft.	1993 MAXWELLS CARPE		Carpet And Upholstery Cleaning		
	1994 MAXWELLS CARPE 1995 MAXWELLS CARPE		Carpet And Upholstery Cleaning Carpet And Upholstery Cleaning		
			es.pervine opnoiolory olouning		

Map ID Direction			MAP FINDINGS		
Distance Elevation	Site			Database(s)	EDR ID Number EPA ID Number
	MAXWELLS 1996 1997	S CARPET SERVICE (Continued) MAXWELLS CARPET SERVICE MAXWELLS CARPET SERVICE	Carpet And Upholstery Cleaning Carpet And Upholstery Cleaning		1018616536
V169 North 1/4-1/2 0.301 mi. 1587 ft.	TRIPP E L 1935 PICC SANTA MO Site 12 of 1		E	DR Hist Auto	1009021728 N/A
Relative: Higher Actual: 160 ft.	EDR Hist Year: 1928 1933	Auto Name: PUBLIC SERVICE STATION PUBLIC SERVICE STATION	Type: GASOLINE AND OIL SERVICE S GASOLINE AND OIL SERVICE S		
	1933 1933 1933	PUBLIC SERVICE STATION TRIPP E L TRIPP E L	GASOLINE AND OIL SERVICE S GASOLINE AND OIL SERVICE S GASOLINE AND OIL SERVICE S	STATIONS	
170 SW 1/4-1/2 0.305 mi.	1130 PINE S SANTA MO			CA CHMIRS	S110417802 N/A

08-3683

05/22/2008

Not reported

Not reported Not reported

Not reported

Not reported

Not reported

Not reported

Not reported

Not reported

Not reported

Not reported

Not reported

Not reported

Not reported

Not reported

Not reported

No

0.305 mi. 1608 ft.

Relative: Lower CHMIRS:

OES Incident Number:

OES notification:

Date Completed:

Agency Id Number:

Agency Incident Number:

Estimated Temperature:

Property Management:

More Than Two Substances Involved?:

Others Number Of Decontaminated:

Others Number Of Injuries:

Vehicle License Number:

CA DOT PUC/ICC Number:

Reporting Officer Name/ID:

Vehicle Make/year:

Vehicle Id Number:

Facility Telephone:

Waterway Involved:

Company Name:

Report Date:

Waterway:

Vehicle State:

Others Number Of Fatalities:

Resp Agncy Personel # Of Decontaminated:

Responding Agency Personel # Of Fatalities: Not reported

Responding Agency Personel # Of Injuries:

OES Date:

OES Time:

Property Use:

Time Notified:

Time Completed:

Surrounding Area:

Actual: 130 ft.

Database(s)

EDR ID Number **EPA ID Number**

S110417802

(Continued)

Site

Spill Site: Cleanup By: Containment: What Happened: Type: Measure: Other: Date/Time: Year: Agency: Incident Date: Admin Agency: Amount: Contained: Site Type: E Date: Substance: Quantity Released: Unknown: Substance #2: Substance #3: Evacuations: Number of Injuries: Number of Fatalities: #1 Pipeline: #2 Pipeline: #3 Pipeline: #1 Vessel >= 300 Tons: #2 Vessel >= 300 Tons: #3 Vessel >= 300 Tons: Evacs: Injuries: Fatals: Comments: Description:

Other **Reporting Party** Not reported Not reported Not reported Gal(s) Not reported 1230 2008 City of Santa Monica 5/22/2008 City of Santa Monica Not reported Yes Not reported Not reported Sewage 10 Not reported Not reported Not reported 0 0 0 Not reported Roots in line caused the backup on property.

171 SSW

1/4-1/2 0.305 mi.

SANTA MONICA, CA 90401

1207 HILL ST

1613 ft. **Relative:**

Lower

Actual: 99 ft.

CHMIRS: **OES Incident Number:** 7-8024 OES notification: 12/31/2007 OES Date: Not reported OES Time: Not reported **Date Completed:** Not reported Property Use: Not reported Not reported Agency Id Number: Agency Incident Number: Not reported Time Notified: Not reported Time Completed: Not reported Surrounding Area: Not reported Estimated Temperature: Not reported Property Management: Not reported More Than Two Substances Involved?: Not reported Resp Agncy Personel # Of Decontaminated: Not reported

CA CHMIRS S109035818 N/A

Not reported

Database(s)

EDR ID Number **EPA ID Number**

(Continued)

Site

Responding Agency Personel # Of Injuries: Responding Agency Personel # Of Fatalities: Not reported Others Number Of Decontaminated: Others Number Of Injuries: Others Number Of Fatalities: Vehicle Make/year: Vehicle License Number: Vehicle State: Vehicle Id Number: CA DOT PUC/ICC Number: Company Name: Reporting Officer Name/ID: Report Date: Facility Telephone: Waterway Involved: Waterway: Spill Site: Cleanup By: Containment: What Happened: Type: Measure: Other: Date/Time: Year: Agency: Incident Date: Admin Agency: Amount: Contained: Site Type: E Date: Substance: Gallons: Unknown: Substance #2: Substance #3: Evacuations: Number of Injuries: Number of Fatalities: #1 Pipeline: #2 Pipeline: #3 Pipeline: #1 Vessel >= 300 Tons: #2 Vessel >= 300 Tons: #3 Vessel >= 300 Tons: Evacs: Injuries: Fatals: Comments: Description:

Not reported Storm Drain Not reported Reporting Party Not reported Not reported Not reported Not reported Not reported Not reported 2007 City of Santa Monica 12/31/2007 12:00:00 AM City of Santa Monica Not reported Yes Residence Not reported Sewage 250 0 Not reported Not reported 0 0 0 Not reported Substance was released from the mainline due to root blockage. Caller states 50 gallons of released substance was recovered.

S109035818

Database(s)

Z172	BYRON WOODLEY TIRE	COMPANY	CA HAULERS	S103628492
WNW 1/4-1/2 0.310 mi.	1330 PICO BLVD SANTA MONICA, CA 90	05		N/A
1637 ft.	Site 1 of 7 in cluster Z			
Relative: Lower Actual: 136 ft.	HAULERS: Facility ID: Facility Phone: Business Email Add Contact Person: Mailing Address: Mailing City: Mailing City: Mailing State: Mailing Zip: Mailing County: Mailing Phone:	1419709 (310) 452-3896 ess: Not reported George Montes, ED WEITZER 1330 Pico Blvd Santa Monica CA 90405-1517 Los Angeles (310) 452-3896 mmary: No Permit record for this busin		
Z173 WNW 1/4-1/2 0.310 mi.	BYRON WOODLEY TIRE 1330 PICO BLVD SANTA MONICA, CA 90		CA HAZNET	S113163746 N/A
1637 ft.	Site 2 of 7 in cluster Z			
Relative: Lower	HAZNET: envid: Year:	S113163746 1998		
Actual: 136 ft.	GEPAID: Contact: Telephone: Mailing Name: Mailing Address: Mailing City,St,Zip: Gen County: TSD EPA ID: TSD County: Waste Category: Disposal Method: Tons: Cat Decode: Method Decode: Facility County: envid: Year: GEPAID: Contact: Telephone: Mailing Name: Mailing Address: Mailing Address: Mailing City,St,Zip: Gen County: TSD EPA ID: TSD County: Waste Category: Disposal Method: Tons: Cat Decode: Method Decode:	CAL912674953 ED WEITZER 3104523896 Not reported 1330 PICO BLVD SANTA MONICA, CA 904050000 Not reported CAD099452708 Not reported Unspecified aqueous solution Recycler .3336 Not reported Not reported Santa Clara S113163746 1997 CAL912674953 ED WEITZER 3104523896 Not reported 1330 PICO BLVD SANTA MONICA, CA 904050000 Not reported CAD099452708 Not reported Unspecified aqueous solution Recycler .2293 Not reported Not reported		

Database(s)

EDR ID Number EPA ID Number

S113163746

BYRON WOODLEY TIRE COMPANY (Continued)

Facility County:	Santa Clara
envid:	S113163746
Year:	1996
GEPAID:	CAL912674953
Contact:	ED WEITZER
Telephone:	3104523896
Mailing Name:	Not reported
Mailing Address:	1330 PICO BLVD
Mailing City,St,Zip:	SANTA MONICA, CA 904050000
Gen County:	Not reported
TSD EPA ID:	CAD099452708
TSD County:	Not reported
Waste Category:	Unspecified aqueous solution
Disposal Method:	Recycler
Tons:	.5629
Cat Decode:	Not reported
Method Decode:	Not reported
Facility County:	Santa Clara

S117288468

3109400047

Not reported

CAC002725084

MARCUS PERKINS

2013

174 MARCUS PERKINS SSE 1602 SUNSET AVE 1/4-1/2 SANTA MONICA, CA 90405 0.312 mi.

HAZNET:

envid:

Year:

GEPAID:

Contact:

Telephone:

Mailing Name:

1645 ft.

Relative: Lower

Actual: 55 ft. CA HAZNET S117288468 N/A

Mailing Address:	11459 AYRSHIRE RD
Mailing City,St,Zip:	LOS ANGELES, CA 900493005
Gen County:	Los Angeles
TSD EPA ID:	AZC950823111
TSD County:	99
Waste Category:	Not reported
Disposal Method:	Landfill Or Surface Impoundment That Will Be Closed As Landfill(To
	Include On-Site Treatment And/Or Stabilization)
Tons:	1.6
Cat Decode:	Not reported
Method Decode:	Not reported
Facility County:	Not reported

QAC

82414

D

AA175 WEIGANG YANG NNE 2141 21ST STREET 1/4-1/2 SANTA MONICA, CA 90405 0.312 mi. 1650 ft. Site 1 of 6 in cluster AA PEST LIC: **Relative:** Facility Type: Higher Categories: Actual: License No: 153 ft.

CA PEST LIC S117647665 N/A

Database(s)	EDR ID Number EPA ID Number
	S117647665
R Hist Auto	1021189100 N/A
Type: Gasoline Service Stations General Automotive Repair Shops General Automotive Repair Shops General Automotive Repair Shops	
CA CHMIRS	S118999649 N/A
	– A CHMIRS

Not reported

Residence

No Not reported

Resp Agncy Personel # Of Decontaminated:

Responding Agency Personel # Of Injuries:

Others Number Of Decontaminated:

Others Number Of Injuries:

Vehicle License Number:

CA DOT PUC/ICC Number:

Reporting Officer Name/ID:

Vehicle Make/year:

Vehicle Id Number:

Facility Telephone:

Waterway Involved:

Company Name:

Report Date:

Waterway:

Spill Site:

Vehicle State:

Others Number Of Fatalities:

Responding Agency Personel # Of Fatalities: Not reported

Database(s)

EDR ID Number EPA ID Number

(Continued)

Site

Cleanup By: Containment: What Happened: Type: Measure: Other: Type: Measure: Other: Date/Time: Year: Agency: Incident Date: Admin Agency: Amount: Contained: Site Type: E Date: Substance: Quantity Released: Unknown: Substance #2: Substance #3: Evacuations: Number of Injuries: Number of Fatalities: #1 Pipeline: #2 Pipeline: #3 Pipeline: #1 Vessel >= 300 Tons: #2 Vessel >= 300 Tons: #3 Vessel >= 300 Tons: Evacs: Injuries: Fatals: Comments: Description:

Responsible Party Not reported Not reported Not reported Not reported Not reported SEWAGE Gal(s) Not reported 2130 2016 City of Santa Monica 07/10/2016 City of Santa Monica Not reported Yes Not reported Not reported Sewage 40 Not reported Not reported Not reported Not reported Not reported Not reported No No No No No No No No No Not reported RP states that a cleanout leaked due to unknown reasons resulting in the release of 40 gallons of sewage into the parking garage of an apartment building. The release is contained and cleanup is underway. No waterways have been impacted.

AC178

Actual:

154 ft.

NE 1/4-1/2 0.317 mi. 1675 ft.	PEARL PLACE NORTH AND 22ND COURT SANTA MONICA, CA 90405 Site 1 of 2 in cluster AC
Relative:	CHMIRS:
Higher	OES Incident Number:

OES notification: OES Date: OES Time: **Date Completed:** Property Use: Agency Id Number: Agency Incident Number: Time Notified: 08-8566 11/30/2008 Not reported Not reported Not reported Not reported Not reported Not reported CA CHMIRS S110423513 N/A

S118999649

Site

Type:

Other:

Year:

E Date:

Evacs: Injuries:

Fatals:

Database(s)

EDR ID Number **EPA ID Number**

(Continued) Time Completed: Not reported Not reported Surrounding Area: Estimated Temperature: Not reported Property Management: Not reported More Than Two Substances Involved?: Not reported Not reported Resp Agncy Personel # Of Decontaminated: Not reported Responding Agency Personel # Of Injuries: Responding Agency Personel # Of Fatalities: Not reported Others Number Of Decontaminated: Not reported Others Number Of Injuries: Not reported Others Number Of Fatalities: Not reported Vehicle Make/year: Not reported Vehicle License Number: Not reported Vehicle State: Not reported Vehicle Id Number: Not reported CA DOT PUC/ICC Number: Not reported Company Name: Not reported Reporting Officer Name/ID: Not reported Report Date: Not reported Facility Telephone: Not reported Waterway Involved: No Waterway: Not reported Spill Site: Residence Cleanup By: Reporting Party Containment: Not reported What Happened: Not reported Not reported Measure: Gal(s) Not reported Date/Time: 1000 2008 Agency: City of Santa Monica Waste Water Division Incident Date: 11/28/2008 City of Santa Monica Admin Agency: Amount: Not reported Contained: Yes Site Type: Not reported Not reported Substance: sewage Quantity Released: 25 Not reported Unknown: Not reported Substance #2: Substance #3: Not reported Evacuations: 0 Number of Injuries: 0 Number of Fatalities: 0 #1 Pipeline: Not reported #2 Pipeline: Not reported #3 Pipeline: Not reported #1 Vessel >= 300 Tons: Not reported Not reported #2 Vessel >= 300 Tons: #3 Vessel >= 300 Tons: Not reported Not reported Not reported Not reported Comments: Not reported Description: RP States: "HISTORICAL" Root blockage in the main

S110423513

Map ID	Λ	AP FINDINGS		
Direction Distance Elevation	Site		Database(s)	EDR ID Number EPA ID Number
	(Continued)	line caused the release to come out out.	of a clean	S110423513
Y179 North 1/4-1/2 0.318 mi. 1678 ft.	PATIO LAUNDER IT 2020 PICO BLVD SANTA MONICA, CA Site 10 of 12 in cluster Y		EDR Hist Cleaner	1009144888 N/A
Relative:	EDR Hist Cleaner			
Higher Actual: 155 ft.	Year: Name: 1954 PATIO LAUNDER IT 1954 PATIO LAUNDER IT	Type: LAUNDRIES SELF SERVE LAUNDRIES SELF SERVE		
180 West 1/4-1/2 0.323 mi. 1705 ft.	2036 EUCLID STEET SANTA MONICA, CA		CA CHMIRS	S108405654 N/A
Relative:	CHMIRS:	5 0040		
Lower	OES Incident Number: OES notification:	5-6043 10/19/2005		
Actual: 134 ft.	OES Date: OES Time: Date Completed: Property Use: Agency Id Number: Agency Incident Number: Time Notified: Time Completed:	Not reported Not reported Not reported Not reported Not reported Not reported Not reported Not reported		
	Surrounding Area: Estimated Temperature:	Not reported Not reported		
	Property Management:	Not reported		
	More Than Two Substances Involved?: Resp Agncy Personel # Of Decontaminated:	Not reported Not reported		
	Responding Agency Personel # Of Injuries: Responding Agency Personel # Of Fatalities:	Not reported Not reported		
	Others Number Of Decontaminated: Others Number Of Injuries:	Not reported Not reported		
	Others Number Of Fatalities:	Not reported Not reported		
	Vehicle Make/year: Vehicle License Number:	Not reported		
	Vehicle State: Vehicle Id Number:	Not reported Not reported		
	CA DOT PUC/ICC Number:	Not reported		
	Company Name: Reporting Officer Name/ID:	Not reported Not reported		
	Report Date:	Not reported		
	Facility Telephone: Waterway Involved:	Not reported Not reported		
	Waterway:	contained in storm drain		
	Spill Site:	Not reported		
	Cleanup By: Containment:	Reporting Party Not reported		

Database(s)

EDR ID Number EPA ID Number

S108405654

(Continued)

Site

What Happened: Type: Measure: Other: Date/Time: Year: Agency: Incident Date: Admin Agency: Amount: Contained: Site Type: E Date: Substance: Gallons: Unknown: Substance #2: Substance #3: Evacuations: Number of Injuries: Number of Fatalities: #1 Pipeline: #2 Pipeline: #3 Pipeline: #1 Vessel >= 300 Tons: #2 Vessel >= 300 Tons: #3 Vessel >= 300 Tons: Evacs: Injuries: Fatals: Comments: Description:

Not reported Not reported Not reported Not reported Not reported 2005 City of Santa Monica 10/18/200512:00:00 AM City of Santa Monica Not reported Yes Residence Not reported Raw Sewage 100 0 Not reported Not reported 0 0 0 Not reported Unknown type sewer blockage.

X181	FITZPATRICK'S SERVICE CENTER				
WNW	1325 PICO BLVD.				
1/4-1/2	SANTA MONICA, CA 904	401			
0.323 mi.					
1707 ft.	Site 20 of 27 in cluster X				
Relative: Lower	FINDS:				
Actual:	Registry ID:	110065500185			
136 ft.	Environmental Interest/Information System STATE MASTER				

Click this hyperlink while viewing on your computer to access 1 additional FINDS: record(s) in the EDR Site Report.

FINDS 1023260665 N/A

Database(s)

X182 WNW 1/4-1/2 0.323 mi.	1325 PICO	CK DONALD J BLVD NICA, CA 90405	EDR Hist Auto	1021974834 N/A	
1707 ft.	Site 21 of 2	7 in cluster X			
Relative: Lower	EDR Hist	Auto			
Lower	Year:	Name:	Туре:		
Actual:	1969	FITZPATRICK DONALD J	Gasoline Service Stations		
136 ft.	1971	FITZPATRICK DONALD J	Gasoline Service Stations		
	1972	FITZPATRICK DONALD J	Gasoline Service Stations		
	1973	FITZPATRICK DONALD J	Gasoline Service Stations		
	1974	FITZPATRICK DONALD J	Gasoline Service Stations		
	1975 1985	FITZPATRICK DONALD J	Gasoline Service Stations		
	1985	FITZPATRICK DONALD J FITZPATRICK DONALD J	Gasoline Service Stations Gasoline Service Stations		
	1980	FITZPATRICK DONALD J	Gasoline Service Stations		
	1988	FITZPATRICK DONALD J	Gasoline Service Stations		
	1989	FITZPATRICK DONALD J	Gasoline Service Stations		
	1990	FITZPATRICK DONALD J	Gasoline Service Stations		
	1991	FITZPATRICK DONALD J	Gasoline Service Stations		
	1992	FITZPATRICK DONALD J	Gasoline Service Stations		
	1993	FITZPATRICK DONALD J	Gasoline Service Stations		
	1994	FITZPATRICK DONALD J	Gasoline Service Stations		
	1995	FITZPATRICK DONALD J	Gasoline Service Stations		
	1996	FITZPATRICK DONALD J	Gasoline Service Stations		
	1997	FITZPATRICK DONALD J	Gasoline Service Stations		
	1998	FITZPATRICK DONALD J	Gasoline Service Stations		
	1999	FITZPATRICK DONALD J	Gasoline Service Stations		
	2000 2001	FITZPATRICK DONALD J FITZPATRICK DONALD J	General Automotive Repair S Gasoline Service Stations	lops	
	2001	FITZPATRICK DONALD J	Gasoline Service Stations		
	2002	EXCLUSIVE JAGUAR	Automotive Repair Shops, NE	C.	
	2005	JOY AUTOMOTIVE	General Automotive Repair S		
	2005	EXCLUSIVE JAGUAR	Automotive Repair Shops, NE	•	
	2006	JOY AUTOMOTIVE	General Automotive Repair S		
	2006	EXCLUSIVE JAGUAR	Automotive Repair Shops, NE	C	
	2007	EXCLUSIVE JAGUAR	Automotive Repair Shops, NE	C	
	2007	JOY AUTOMOTIVE	General Automotive Repair S	nops	
	2008	JOY AUTOMOTIVE	General Automotive Repair S		
	2008	EXCLUSIVE JAGUAR	Automotive Repair Shops, NE		
	2009	JOY AUTOMOTIVE	General Automotive Repair S	•	
	2009		Automotive Repair Shops, NE		
	2010	JOY AUTOMOTIVE EXCLUSIVE JAGUAR	General Automotive Repair S	•	
	2010 2011	EXCLUSIVE JAGUAR EXCLUSIVE JAGUAR	Automotive Repair Shops, NE Automotive Repair Shops, NE		
	2011 2011	JOY AUTOMOTIVE	General Automotive Repair Shops, NE		
	2011	JOY AUTOMOTIVE	General Automotive Repair S		
	2012	EXCLUSIVE JAGUAR	Automotive Repair Shops, NE		
	2013	JOY AUTOMOTIVE	General Automotive Repair S		
	2014	JOY AUTOMOTIVE	General Automotive Repair S		

Map ID	MAP FINDINGS					
Direction Distance Elevation	Site	L			Database(s)	EDR ID Number EPA ID Number
X183 WNW 1/4-1/2 0.323 mi.	FITZPATRICK'S SERVIC 1325 PICO BLVD. SANTA MONICA, CA		ENTER		CA RGA LUST	S114620781 N/A
1707 ft.	Site 22 of 27 in cluster	X				
Relative: Lower		2012 2011	FITZPATRICK'S SERVICE CENTER FITZPATRICK'S SERVICE CENTER	1325 PICO BLVD. 1325 PICO BLVD.		
Actual: 136 ft.	2 2 2 2 2 2 2 2	2010 2009 2008 2007 2006 2005 2003	FITZPATRICK'S SERVICE CENTER FITZPATRICK'S SERVICE CENTER FITZPATRICK'S SERVICE CENTER FITZPATRICK'S SERVICE CENTER FITZPATRICK'S SERVICE CENTER FITZPATRICK'S SERVICE CENTER FITZPATRICK'S SERVICE CENTER	1325 PICO BLVD. 1325 PICO BLVD. 1325 PICO BLVD. 1325 PICO BLVD. 1325 PICO BLVD. 1325 PICO BLVD. 1325 PICO BLVD.		
X184 WNW 1/4-1/2 0.323 mi.	MORE JOY AUTOMOTI 1325 PICO BLVD SANTA MONICA, CA 94	90405			CA HAZNET	S113128316 N/A
1707 ft.	Site 23 of 27 in cluster	Х				
Relative: Lower	HAZNET: envid: Year:	S1 20 ⁻	13128316			
Actual: 136 ft.	GEPAID: Contact: Telephone: Mailing Name: Mailing Address: Mailing City,St,Zip: Gen County: TSD EPA ID: TSD County: Waste Category: Disposal Method: Tons: Cat Decode: Method Decode: Facility County:	CA JA 310 13: SA Lo: CA Lo: Off 0.3 No No Lo:	L000274593 SON ROMERO 07803870 t reported 25 PICO BLVD NTA MONICA, CA 904050000 s Angeles D099452708 s Angeles t reported her Recovery Of Reclamation For Reuse ganics Recovery Ect 8 t reported t reported t reported s Angeles	Including Acid Rege	neration,	
	envid: Year: GEPAID: Contact: Telephone: Mailing Name: Mailing Address: Mailing City,St,Zip: Gen County: TSD EPA ID: TSD County: Waste Category: Disposal Method: Tons: Cat Decode: Method Decode:	20 CA JA 310 No 13 SA No CA No Ott 0.5 No	L000274593 SON ROMERO 07803870 t reported 25 PICO BLVD NTA MONICA, CA 904050000 t reported D099452708 t reported uste oil and mixed oil her Recovery Of Reclamation For Reuse ganics Recovery Ect	Including Acid Rege	neration,	

Database(s)

EDR ID Number EPA ID Number

MORE JOY AUTOMOTIVE (Continued)

Facility County:	Los Angeles
envid: Year: GEPAID: Contact: Telephone: Mailing Name: Mailing Address: Mailing Address: Mailing City,St,Zip: Gen County: TSD EPA ID: TSD County: Waste Category: Disposal Method: Tons: Cat Decode: Method Decode: Facility County:	S113128316 2010 CAL000274593 JASON ROMERO 3107803870 Not reported 1325 PICO BLVD SANTA MONICA, CA 904050000 Not reported CAD099452708 Not reported Unspecified oil-containing waste Other Recovery Of Reclamation For Reuse Including Acid Regeneration, Organics Recovery Ect 0.56295 Not reported Not reported Not reported Los Angeles
envid: Year: GEPAID: Contact: Telephone: Mailing Name: Mailing Address: Mailing City,St,Zip: Gen County: TSD EPA ID: TSD County: Waste Category: Disposal Method: Tons: Cat Decode: Method Decode: Facility County:	S113128316 2009 CAL000274593 JASON ROMERO 3104501712 Not reported 1325 PICO BLVD SANTA MONICA, CA 904050000 Not reported CAD981696420 Not reported Unspecified oil-containing waste Storage, Bulking, And/Or Transfer Off SiteNo Treatment/Reovery (H010-H129) Or (H131-H135) 1.25517 Not reported Not reported Not reported Los Angeles
envid: Year: GEPAID: Contact: Telephone: Mailing Name: Mailing Address: Mailing City,St,Zip: Gen County: TSD EPA ID: TSD County: Waste Category: Disposal Method: Tons: Cat Decode: Method Decode:	S113128316 2008 CAL000274593 JASON ROMERO 3104501712 Not reported 1325 PICO BLVD SANTA MONICA, CA 904050000 Not reported CAD981696420 Not reported Waste oil and mixed oil Storage, Bulking, And/Or Transfer Off SiteNo Treatment/Reovery (H010-H129) Or (H131-H135) 0.665 Not reported Not reported

Database(s)

EDR ID Number EPA ID Number

S113128316

MORE JOY AUTOMOTIVE (Continued)

Facility County: Los Angeles

<u>Click this hyperlink</u> while viewing on your computer to access 5 additional CA_HAZNET: record(s) in the EDR Site Report.

X185 WNW 1/4-1/2 0.323 mi.	FITZPATRICK'S SERVICE CENTER 1325 PICO BLVD. SANTA MONICA, CA 90401		CA LUST CA HIST UST	U001564006 N/A
1707 ft.	Site 24 of 27 in cluster X			
Relative: Lower	LUST: Region: Global Id:	STATE T0603759171		
Actual: 136 ft.	Latitude: Longitude: Case Type: Status: Status Date: Lead Agency: Case Worker: Local Agency: RB Case Number: LOC Case Number: File Location: Potential Media Affect: Potential Contaminants of Concern: Site History:	34.015742 -118.476508 LUST Cleanup Site Completed - Case Closed 09/10/2002 SANTA MONICA, CITY OF RB SANTA MONICA, CITY OF 904050234 Not reported Not reported Not reported Other Solvent or Non-Petroleum Hydrocarbon Not reported		
	Click here to access the California G Contact: Global Id: Contact Type: Contact Name:	GeoTracker records for this facility: T0603759171 Regional Board Caseworker CURT M. CHARMLEY		
	Organization Name: Address: City: Email: Phone Number:	LOS ANGELES RWQCB (REGION 4) 320 W. 4TH ST., SUITE 200 LOS ANGELES ccharmley@waterboards.ca.gov Not reported		
	Global Id: Contact Type: Contact Name: Organization Name: Address: City: Email: Phone Number:	T0603759171 Local Agency Caseworker RICHARD H. BERMAN SANTA MONICA, CITY OF Not reported SANTA MONICA Not reported Not reported		
	Status History: Global Id: Status: Status Date:	T0603759171 Completed - Case Closed 09/10/2002		
	Global Id: Status: Status Date:	T0603759171 Open - Case Begin Date 05/17/2002		

Database(s)

EDR ID Number EPA ID Number

FITZPATRICK'S SERVICE CENTER (Continued) Global Id: T0603759171 Status: **Open - Site Assessment** 09/09/2002 Status Date: **Regulatory Activities:** T0603759171 Global Id: Action Type: Other 09/10/2002 Date: Action: Leak Reported T0603759171 Global Id: Action Type: Other 05/17/2002 Date: Action: Leak Discovery LUST REG 4: Region: 4 Regional Board: 04 County: Los Angeles Facility Id: 904050234 Status: Preliminary site assessment underway Substance: Hydrocarbons Substance Quantity: Not reported Local Case No: Not reported Case Type: Not reported Abatement Method Used at the Site: Not reported Global ID: T0603759171 W Global ID: Not reported Staff: Not reported Local Agency: 19033 Cross Street: 14TH ST. Enforcement Type: Not reported 5/17/2002 Date Leak Discovered: Date Leak First Reported: 9/10/2002 Date Leak Record Entered: Not reported Date Confirmation Began: Not reported Date Leak Stopped: Not reported Date Case Last Changed on Database: Not reported Date the Case was Closed: Not reported How Leak Discovered: Subsurface Monitoring How Leak Stopped: Close Tank UNK Cause of Leak: UNK Leak Source: Operator: Not reported Water System: Not reported Well Name: Not reported Approx. Dist To Production Well (ft): Not reported Source of Cleanup Funding: UNK Preliminary Site Assessment Workplan Submitted: Not reported Preliminary Site Assessment Began: 9/10/2002 Pollution Characterization Began: Not reported **Remediation Plan Submitted:** Not reported Remedial Action Underway: Not reported Post Remedial Action Monitoring Began: Not reported Enforcement Action Date: Not reported

U001564006

Database(s)

FITZPATRICK'S SERVICE CENTE	R (Continued)	
Historical Max MTBE Date:		Not reported
Hist Max MTBE Conc in Grou	ndwater:	Not reported
Hist Max MTBE Conc in Soil:		0
Significant Interim Remedial A		Not reported
	lot reported	
	lot reported	
0	lot reported	
	ON FITZPATRICK	
	325 PICO BLVD.	
	UST	
	/0	
	lot reported lot reported	
	lot reported	
	lot reported	
•	lot reported	
	lot reported	
Summary: N	lot reported	
HIST UST:		
File Number:	0002776D	
URL:	http://geotra	cker.waterboards.ca.gov/ustpdfs/pdf/0002776D.pdf
Region:	STATE	
Facility ID:	0000000495	
Facility Type: Other Type:	Gas Station	
Contact Name:	Not reported DON FITZP	
Telephone:	2134501712	
Owner Name:	DONALD J	FITZPATRICK
Owner Address:	1325 PICO	BL
Owner City,St,Zip:		NICA, CA 90405
Total Tanks:	0004	
Tank Num:	001	
Container Num:	2	
Year Installed: Tank Capacity:	1964 00008000	
Tank Used for:	PRODUCT	
Type of Fuel:	PREMIUM	
Container Construction Thickr	ness: Not reported	t
Leak Detection:	Stock Inven	tor
Tank Num:	002	
Container Num:	4	
Year Installed:	1964	
Tank Capacity: Tank Used for:	00000500 WASTE	
Type of Fuel:	WASTE OIL	
Container Construction Thickr		
Leak Detection:	Stock Inven	tor
Tank Num:	003	
Container Num:	3	
Year Installed:	1964	
Tank Capacity:	00010000	
Tank Used for:	PRODUCT	

Database(s)

EDR ID Number EPA ID Number

U001564006

REGULAR Not reported Stock Inventor
004
1
1964
0008000
PRODUCT
UNLEADED
Not reported
Stock Inventor

Click here for Geo Tracker PDF:

X186 WNW 1/4-1/2 0.323 mi.	MORE JOY AUTOMOTIVE 1325 PICO BLVD SANTA MONICA, CA 904	
1707 ft.	Site 25 of 27 in cluster X	
Relative: Lower	FINDS:	
	Registry ID:	110055795251
Actual:		
136 ft.	Environmental Interest/Information System STATE MASTER	

<u>Click this hyperlink</u> while viewing on your computer to access 1 additional FINDS: record(s) in the EDR Site Report.

X187 WNW 1/4-1/2 0.323 mi. 1707 ft.	FITZPATRICKS SERVICE CENTER 1325 PICO BLVD SANTA MONICA, CA 90405 Site 26 of 27 in cluster X		CA HAZNET	S113032108 N/A
Relative: Lower Actual: 136 ft.	HAZNET: envid: Year: GEPAID: Contact: Telephone: Mailing Name: Mailing Address: Mailing City,St,Zip: Gen County: TSD EPA ID: TSD County: Waste Category: Disposal Method: Tons: Cat Decode: Method Decode: Facility County:	S113032108 2003 CAL000028398 DONALD FITZPATRICK 3104501712 Not reported 2934 GLENN AVE SANTA MONICA, CA 904050000 Not reported CAD099452708 Not reported Unspecified aqueous solution Recycler 0.62 Not reported Not reported Not reported Los Angeles		

FINDS 1016429043

N/A

Database(s)

EDR ID Number EPA ID Number

FITZPATRICKS SERVICE CENTER (Continued)

GEPAID:

CAL000028398

envid: S113032108 Year: 2002 CAL000028398 GEPAID: Contact: DONALD FITZPATRICK Telephone: 3104501712 Mailing Name: Not reported Mailing Address: 2934 GLENN AVE Mailing City, St, Zip: SANTA MONICA, CA 904050000 Gen County: Not reported TSD EPA ID: CAD099452708 TSD County: Not reported Unspecified aqueous solution Waste Category: **Disposal Method:** Recycler Tons: 0.62 Cat Decode: Not reported Method Decode: Not reported Facility County: Los Angeles envid: S113032108 Year: 2001 GEPAID: CAL000028398 Contact: DONALD FITZPATRICK Telephone: 3104501712 Mailing Name: Not reported Mailing Address: 2934 GLENN AVE Mailing City, St, Zip: SANTA MONICA, CA 904050000 Gen County: Not reported TSD EPA ID: CAT000613935 TSD County: Not reported Waste Category: Aqueous solution with total organic residues less than 10 percent Transfer Station **Disposal Method:** Tons: 0.07 Cat Decode: Not reported Method Decode: Not reported Facility County: Los Angeles S113032108 envid: Year: 2001 CAL000028398 GEPAID: DONALD FITZPATRICK Contact: 3104501712 Telephone: Mailing Name: Not reported Mailing Address: 2934 GLENN AVE Mailing City, St, Zip: SANTA MONICA, CA 904050000 Not reported Gen County: TSD EPA ID: CAD099452708 TSD County: Not reported Waste Category: Unspecified aqueous solution **Disposal Method:** Recycler Tons: 0.37 Cat Decode: Not reported Method Decode: Not reported Facility County: Los Angeles envid: S113032108 2000 Year:

S113032108

Database(s)

EDR ID Number EPA ID Number

S113032108

FITZPATRICKS SERVICE CENTER (Continued)

Contact:	DONALD FITZPATRICK
Telephone:	3104501712
Mailing Name:	Not reported
Mailing Address:	2934 GLENN AVE
Mailing City,St,Zip:	SANTA MONICA, CA 904050000
Gen County:	Not reported
TSD EPA ID:	CAT000613935
TSD County:	Not reported
Waste Category:	Aqueous solution with total organic residues less than 10 percent
Disposal Method:	Transfer Station
Tons:	0.05
Cat Decode:	Not reported
Method Decode:	Not reported
Facility County:	Los Angeles

Click this hyperlink while viewing on your computer to access 6 additional CA_HAZNET: record(s) in the EDR Site Report.

2211 PEAL ST SANTA MONICA, CA 90401		CA CHMIRS	S110418883 N/A
Site 2 of 2 in cluster AC			
Site 2 of 2 in cluster AC CHMIRS: OES Incident Number: OES notification: OES Date: OES Time: Date Completed: Property Use: Agency Id Number: Agency Incident Number: Time Notified: Time Completed: Surrounding Area: Estimated Temperature: Property Management: More Than Two Substances Involved?: Resp Agncy Personel # Of Decontaminated: Responding Agency Personel # Of Injuries: Responding Agency Personel # Of Fatalities: Others Number Of Injuries: Others Number Of Injuries: Vehicle Make/year: Vehicle License Number: Vehicle Id Number:	Not reported Not reported Not reported Not reported Not reported Not reported Not reported		
CA DOT POC/ICC Number: Company Name: Reporting Officer Name/ID: Report Date: Facility Telephone: Waterway Involved: Waterway: Spill Site: Cleanup By:	Not reported Not reported Not reported Not reported Yes Storm Drain Road,Residence Reporting Party		
	SANTA MONICA, CA 90401 Site 2 of 2 in cluster AC CHMIRS: OES Incident Number: OES notification: OES Date: OES Date: OES Time: Date Completed: Property Use: Agency Id Number: Agency Incident Number: Time Notified: Time Completed: Surrounding Area: Estimated Temperature: Property Management: More Than Two Substances Involved?: Resp Agncy Personel # Of Decontaminated: Responding Agency Personel # Of Injuries: Responding Agency Personel # Of Fatalities: Others Number Of Injuries: Others Number Of Injuries: Others Number Of Fatalities: Vehicle License Number: Vehicle License Number: Vehicle Id Number: CA DOT PUC/ICC Number: Company Name: Reporting Officer Name/ID: Report Date: Facility Telephone: Waterway Involved: Waterway: Spill Site:	SANTA MONICA, CA 90401 Site 2 of 2 in cluster AC CHMIRS: CHMIRS: CES Incident Number: CES notification: CES Date: CES DATE	2211 PEAL ST SANTA MONICA, CA 90401 Site 2 of 2 in cluster AC CHMIRS: OES Incident Number: 08-0782 OES notification: 01/26/2008 OES Time: Not reported Date Completed: Not reported Property Use: Not reported Agency Id Number: Not reported Agency Incident Number: Not reported Agency Incident Number: Not reported Time Completed: Not reported Surrounding Area: Not reported Surrounding Area: Not reported Property Management: Not reported Property Management: Not reported Resp Agncy Personel # Of Decontaminated: Not reported Responding Agency Personel # Of Injuries: Not reported Others Number Of Injuries: Not reported Others Number Of Fatalities: Not reported Vehicle Make/year: Not reported Vehicle License Number: Not reported Vehicle License Number: Not reported Vehicle Id Manke/year: Not reported Vehicle Id Number: Not reported

Site

Database(s)

EDR ID Number EPA ID Number

S110418883

(Continued) Containment: What Happened: Type: Measure: Other: Date/Time: Year: Agency: Incident Date: Admin Agency: Amount: Contained: Site Type: E Date: Substance: Quantity Released: Unknown: Substance #2: Substance #3: Evacuations: Number of Injuries: Number of Fatalities: #1 Pipeline: #2 Pipeline: #3 Pipeline: #1 Vessel >= 300 Tons: #2 Vessel >= 300 Tons: #3 Vessel >= 300 Tons: Evacs: Injuries: Fatals: Comments: Description:

Not reported Not reported Not reported Gal(s) Not reported 1130 2008 City of Santa Monica Waste Water Div 1/26/2008 City of Santa Monica Not reported Yes Storm Drain Not reported Sewage 100-125 Not reported Not reported Not reported 0 0 0 Not reported Substance was released from a manhole due to blockage.

Y189 PORTER VAUGHT 2001 PICO BLVD North 1/4-1/2 SANTA MONICA, CA 0.326 mi. 1721 ft. Site 11 of 12 in cluster Y EDR Hist Auto **Relative:** Higher Year: Name: Actual: 1954 PORTER VAUGHT 158 ft. 1954 PORTER VAUGHT 1969 LONG JOSEPH T

Type: GASOLINE STATIONS GASOLINE STATIONS Gasoline Service Stations EDR Hist Auto 1009019368 N/A

TC4945038.2s Page 174

Map ID Direction Distance Elevation Site MAP FINDINGS

Database(s)

190 SE 1/4-1/2 0.327 mi. 1729 ft.	TUNICK, EILEEN 1639 SUNSET AVE SANTA MONICA, CA 90	CA HAZNE ⁻	S118214268 N/A
Relative: Lower Actual: 67 ft.	HAZNET: envid: Year: GEPAID: Contact: Telephone: Mailing Name: Mailing Address: Mailing City,St,Zip: Gen County: TSD EPA ID: TSD County: Waste Category: Disposal Method: Tons: Cat Decode: Method Decode: Facility County:	S118214268 2014 CAC002775882 TUNICK, EILEEN 3104502929 Not reported 1639 SUNSET AVE SANTA MONICA, CA 904055848 Los Angeles AZC950823111 99 Asbestos containing waste Landfill Or Surface Impoundment That Will Be Closed As Landfill(To Include On-Site Treatment And/Or Stabilization) 0.8 Not reported Not reported Los Angeles	
X191 WNW 1/4-1/2 0.330 mi. 1740 ft. Relative: Lower Actual: 137 ft.	JOHNSON CLARENCE 1962 14TH ST SANTA MONICA, CA Site 27 of 27 in cluster X EDR Hist Auto Year: Name: 1928 BALLEW R	Туре:	o 1009016647 N/A
AD192 SSE 1/4-1/2 0.331 mi. 1746 ft. Relative: Lower Actual: 41 ft.	PAUL BLOUNT 3021 LINDA LN SANTA MONICA, CA 90 Site 1 of 3 in cluster AD HAZNET: envid: Year: GEPAID: Contact: Telephone: Mailing Name: Mailing Name: Mailing Address: Mailing Address: Mailing City,St,Zip: Gen County: TSD EPA ID: TSD County: Waste Category: Disposal Method:	405 S117308813 2013 CAC002755267 PAUL BLOUNT 3109808908 Not reported 3021 LINDA LN SANTA MONICA, CA 904055810 Los Angeles CAD009007626 Los Angeles Not reported Landfill Or Surface Impoundment That Will Be Closed As Landfill(To Include On-Site Treatment And/Or Stabilization)	5117308813 N/A

Database(s)

EDR ID Number EPA ID Number

	PAUL BLOUNT (Continued)			S117308813	
	Tons: Cat Decode: Method Decode: Facility County:	0.4 Not reported Not reported Not reported			
AD193 SSE 1/4-1/2 0.332 mi. 1755 ft.	MARTIN ROSMARIN 3015 LINDA LN SANTA MONICA, CA 90 Site 2 of 3 in cluster AD	0405	CA HAZNET	S117301152 N/A	
Relative: Lower	HAZNET: envid:	S117301152			
Actual: 44 ft.	Year: GEPAID: Contact: Telephone: Mailing Name: Mailing Address: Mailing City,St,Zip: Gen County: TSD EPA ID: TSD County: Waste Category: Disposal Method: Tons: Cat Decode: Method Decode: Facility County:	2013 CAC002744060 MARTIN ROSMARIN 3103966227 Not reported 3015 LINDA LN SANTA MONICA, CA 904055810 Los Angeles AZC950823111 99 Not reported Landfill Or Surface Impoundment That Will Be Closed As Landfill(Te Include On-Site Treatment And/Or Stabilization) 0.8 Not reported Not reported Not reported Not reported Not reported	0		
Z194 WNW 1/4-1/2 0.333 mi.	SAMO WHEEL & BRAKI 1310 PICO BLVD SANTA MONICA, CA 90		FINDS	1016423914 N/A	
1757 ft.	Site 3 of 7 in cluster Z				
Relative: Lower	FINDS:				
Actual: 135 ft.		110055725041 est/Information System TATE MASTER			

<u>Click this hyperlink</u> while viewing on your computer to access 1 additional FINDS: record(s) in the EDR Site Report.

Database(s)

Z195 WNW 1/4-1/2	1310 PICO	MASANGE NICA, CA 90405	EDR Hist Auto	1020276170 N/A
0.333 mi. 1757 ft.	Site 4 of 7 i	n cluster Z		
Relative: Lower	EDR Hist	Auto		
Lower	Year:	Name:	Туре:	
Actual:	1969	OKUMURA MASANGE	General Automotive Repair Shops	
135 ft.	1971	OKUMURA MASANGE	General Automotive Repair Shops	
	1972		General Automotive Repair Shops	
	1972	SAMO WHEEL & BRAKES	Automotive Repair Shops, NEC	
	1973 1973	SAMO WHEEL & BRAKES OKUMURA MASANGE	Automotive Repair Shops, NEC General Automotive Repair Shops	
	1973	SAMO WHEEL & BRAKES	Automotive Repair Shops, NEC	
	1974	OKUMURA MASANGE	General Automotive Repair Shops	
	1975	SAMO WHEEL & BRAKES	Automotive Repair Shops, NEC	
	1975	OKUMURA MASANGE	General Automotive Repair Shops	
	1976	SAMO WHEEL & BRAKES	Automotive Repair Shops, NEC	
	1980	SAMO WHEEL & BRAKE SERVICE	Automotive Repair Shops, NEC	
	1982	SAMO WHEEL & BRAKE SERVICE	Automotive Repair Shops, NEC	
	1983	SAMO WHEEL & BRAKE SERVICE	Automotive Repair Shops, NEC	
	1985	SAMO WHEEL & BRAKE SERVICE	Automotive Repair Shops, NEC	
	1986	SAMO WHEEL & BRAKE SERVICE	Automotive Repair Shops, NEC	
	1987 1988	SAMO WHEEL & BRAKE SERVICE SAMO WHEEL & BRAKE SERVICE	Automotive Repair Shops, NEC Automotive Repair Shops, NEC	
	1988	SAMO WHEEL & BRAKE SERVICE	Brake Services	
	1991	SAMO WHEEL & BRAKE SERVICE	Brake Services	
	1992	SAMO WHEEL & BRAKE SERVICE	Brake Services	
	1993	SAMO WHEEL & BRAKE SERVICE	Brake Services	
	1994	SAMO WHEEL & BRAKE SERVICE	Brake Services	
	1995	SAMO WHEEL & BRAKE SERVICE	Brake Services	
	1996	SAMO WHEEL & BRAKE SERVICE	Brake Services	
	1997	SAMO WHEEL & BRAKE SERVICE	Brake Services	
	1998	SAMO WHEEL & BRAKE SERVICE	Brake Services	
	1999	SAMO WHEEL & BRAKE SERVICE	Brake Services	
	2000 2001	SAMO WHEEL & BRAKE SERVICE SAMO WHEEL & BRAKE SERVICE	Brake Services Brake Services	
	2001	SAMO WHEEL & BRAKE SERVICE	Brake Services	
	2002	SAMO WHEEL & BRAKE SERVICE	Brake Services	
	2004	SAMO WHEEL & BRAKE SERVICE	Brake Services	
	2005	SAMO WHEEL & BRAKE SERVICE	Brake Services	
	2006	SAMO WHEEL & BRAKE SERVICE	Brake Services	
	2007	SAMO WHEEL & BRAKE SERVICE	Brake Services	
	2008	SAMO WHEEL & BRAKE SERVICE	Brake Services	
	2009	SAMO WHEEL & BRAKE SERVICE	Brake Services	
	2010	SAMO WHEEL & BRAKE SERVICE	Brake Services	
	2011	SAMO WHEEL & BRAKE SERVICE	Brake Services	
	2012	SAMO WHEEL & BRAKE SERVICE	Brake Services	
	2013	SAMO WHEEL & BRAKE SERVICE	Brake Services	
	2014	SAMO WHEEL & BRAKE SERVICE	Brake Services	

Database(s)

EDR ID Number EPA ID Number

Z196 WNW 1/4-1/2 0.333 mi.	SAMO WHEEL/BRAKE S 1310 PICO BLVD SANTA MONICA, CA 90		CA HAZNET	S113163349 N/A
1757 ft.	Site 5 of 7 in cluster Z			
0.333 mi. 1757 ft. Relative: Lower Actual: 135 ft.	Site 5 of 7 in cluster Z HAZNET: envid: Year: GEPAID: Contact: Telephone: Mailing Name: Mailing Address: Mailing City,St,Zip: Gen County: TSD EPA ID: TSD County: Waste Category: Disposal Method: Tons: Cat Decode: Method Decode: Facility County: envid: Year: GEPAID: Contact: Telephone: Mailing Address: Mailing Address: Mailing Address: Mailing City,St,Zip: Gen County: TSD EPA ID: TSD County: Waste Category: Disposal Method: Tons: Cat Decode: Mathod Decode: Tons: Cat Decode: Method Decode: Facility County:	S113163349 1996 CAL912405751 HOWARD OKUMURA 3104523934 Not reported 1310 PICO BLVD SANTA MONICA, CA 904051517 Not reported CAD093459485 Not reported Hydrocarbon solvents (benzene, hexane, Stoddard, Etc.) Transfer Station .0166 Not reported Los Angeles S113163349 1996 CAL912405751 HOWARD OKUMURA 3104523934 Not reported 1310 PICO BLVD SANTA MONICA, CA 904051517 Not reported 1310 PICO BLVD SANTA MONICA, CA 904051517 Not reported CAD093459485 Not reported Unspecified solvent mixture Transfer Station .0166 Not reported Not R		

Y197EDGAR E PULCINI DBA TODO LLANTANorth2009 PICO BOULEVARD1/4-1/2SANTA MONICA, CA 90405

0.335 mi. 1769 ft.

Site 12 of 12 in cluster Y

Relative:	HAULERS:	
Higher	Facility ID:	1837439
0	Facility Phone:	(310) 795-6753
Actual:	Business Email Address:	Not reported
158 ft.	Contact Person:	Edgar Puclini
	Mailing Address:	2009 Pico Boulevard
	Mailing City:	Santa Monica
	Mailing State:	CA
	Mailing Zip:	90405
	Mailing County:	Los Angeles
	Mailing Phone:	(310) 795-6753

CA HAULERS S118502853 N/A

Map ID		MAP FINDINGS		
Direction Distance Elevation	Site		Database(s)	EDR ID Number EPA ID Number
		TODO LLANTA (Continued) Summary: No Permit record for this business.		S118502853
198 East 1/4-1/2 0.338 mi. 1782 ft.	NOAM DOUTAGLOU 2205 HILL ST SANTA MONICA, CA 90	0405	CA HAZNET	S113775168 N/A
Relative: Lower Actual: 135 ft.	HAZNET: envid: Year: GEPAID: Contact: Telephone: Mailing Name: Mailing Address: Mailing City,St,Zip: Gen County: TSD EPA ID: TSD County: Waste Category: Disposal Method: Tons: Cat Decode: Method Decode: Facility County:	S113775168 2012 CAC002687969 NOAM DOUTAGLOU 8184151557 Not reported 17915 VENTURA BLVD ENCINO, CA 91316 Los Angeles AZC950823111 99 Not reported Landfill Or Surface Impoundment That Will Be Closed As Landfill(Include On-Site Treatment And/Or Stabilization) 0.8 Not reported Not reported Not reported Los Angeles	То	
AB199 SW	1112 OCEAN PARK BLV		CA CHMIRS	S110417778 N/A

SANTA MONICA, CA 90405	
Site 2 of 2 in cluster AB	
Site 2 of 2 in cluster AB CHMIRS: OES Incident Number: OES notification: OES Date: OES Time: Date Completed: Property Use: Agency Id Number: Agency Incident Number: Time Notified: Time Completed: Surrounding Area: Estimated Temperature: Property Management: More Than Two Substances Involved?: Resp Agncy Personel # Of Decontaminated: Responding Agency Personel # Of Injuries: Responding Agency Personel # Of Fatalities: Others Number Of Decontaminated:	08-8620 12/02/2008 Not reported Not reported
Others Number Of Injuries:	Not reported
Others Number Of Fatalities: Vehicle Make/year:	Not reported Not reported
	Site 2 of 2 in cluster AB CHMIRS: OES Incident Number: OES notification: OES Date: OES Time: Date Completed: Property Use: Agency Id Number: Agency Incident Number: Time Notified: Time Completed: Surrounding Area: Estimated Temperature: Property Management: More Than Two Substances Involved?: Resp Agncy Personel # Of Decontaminated: Responding Agency Personel # Of Injuries: Responding Agency Personel # Of Fatalities: Others Number Of Injuries: Others Number Of Injuries: Others Number Of Fatalities:

Database(s)

EDR ID Number EPA ID Number

(Continued)

Site

Vehicle License Number: Vehicle State: Vehicle Id Number: CA DOT PUC/ICC Number: Company Name: Reporting Officer Name/ID: Report Date: Facility Telephone: Waterway Involved: Waterway: Spill Site: Cleanup By: Containment: What Happened: Type: Measure: Other: Date/Time: Year: Agency: Incident Date: Admin Agency: Amount: Contained: Site Type: E Date: Substance: Quantity Released: Unknown: Substance #2: Substance #3: Evacuations: Number of Injuries: Number of Fatalities: #1 Pipeline: #2 Pipeline: #3 Pipeline: #1 Vessel >= 300 Tons: #2 Vessel >= 300 Tons: #3 Vessel >= 300 Tons: Evacs: Injuries: Fatals: Comments: Description:

Not reported Yes Storm drain Residence Reporting Party Not reported Not reported Not reported Gal(s) Not reported 1500 2008 City of Santa Monica 12/2/2008 City of Santa Monica Not reported Yes Storm drain Not reported Sewage 150 Not reported Not reported Not reported 0 0 0 Not reported Caller states substance released from a private lateral due to blockage. Caller states 25 gallons of the release reached the storm drain. Caller states the release will not enter Santa Monica bay Not reported

S110417778

200 SSW 1/4-1/2 0.339 mi. 1791 ft.	OLYMPIC CARPET & UPHOLSTE 1116 OAK ST SANTA MONICA, CA 90405		EDR Hist Cleaner	1018905292 N/A
Relative:	EDR Hist Cleaner			
Lower Actual: 91 ft.	Year: Name: 1992 OLYMPIC CARPET & UPH 1993 OLYMPIC CARPET & UPH 1994 OLYMPIC CARPET & UPH 1995 OLYMPIC CARPET & UPH 1996 OLYMPIC CARPET & UPH 1997 OLYMPIC CARPET & UPH	IOLSTECarpet And Upholstery ClearIOLSTECarpet And Upholstery Clear	ning ning ning ning	
AA201 North 1/4-1/2 0.340 mi. 1797 ft.	JOHNNYS AUTO REPAIR 2102 PICO BLVD SANTA MONICA, CA 90405 Site 2 of 6 in cluster AA		CA HIST UST	U001564015 N/A
Relative:	HIST UST:			
Higher Actual:	File Number: URL: Region:	000271EE http://geotracker.waterboards.ca.gov/ustpdfs/pd STATE	f/000271EE.pdf	
156 ft.	Facility ID:Facility Type:Other Type:Contact Name:Telephone:Owner Name:Owner Address:Owner Address:Owner City,St,Zip:Total Tanks:Tank Num:Container Num:Year Installed:Tank Capacity:Tank Used for:Type of Fuel:Container Construction Thickness:Leak Detection:Tank Num:Container Num:Year Installed:Tank Num:Container Num:Year Installed:Tank Used for:Type of Fuel:Container Construction Thickness:Leak Detection:Tank Used for:Type of Fuel:Container Construction Thickness:Leak Detection:Tank Num:Container Num:Year Installed:Tank Num:Container Num:Year Installed:Tank Num:Container Num:Year Installed:Tank Capacity:Tank Used for:Year Installed:Tank Capacity:Tank Used for:	0000006426 Other AUTO REPAIR NONE 2134507640 JOHN P. TARQUINIO 2102 PICO BLVD. SANTA MONICA, CA 90405 0004 001 1 Not reported 00001000 PRODUCT Not reported ? Visual 002 2 Not reported 00002500 Not reported Not reported		

Database(s)

EDR ID Number **EPA ID Number**

U001564015

JOHNNYS AUTO REPAIR (Continued)

Type of Fuel:	REGULAR
Container Construction Thickness:	Not reported
Leak Detection:	Visual
Tank Num:	004
Container Num:	4
Year Installed:	Not reported
Tank Capacity:	00000100
Tank Used for:	WASTE
Type of Fuel:	WASTE OIL
Container Construction Thickness:	Not reported
Leak Detection:	Visual

Click here for Geo Tracker PDF:

AA202 North

AA202 North 1/4-1/2 0.340 mi. 1797 ft.	2102 PICO BLVD. SANTA MONICA, CA 90401 Site 3 of 6 in cluster AA	
Relative:	CHMIRS:	
Higher	OES Incident Number:	4-5576
Actual	OES notification:	10/26/2004
Actual: 156 ft.	OES Date:	Not reported
150 11.	OES Time:	Not reported
	Date Completed:	Not reported
	Property Use:	Not reported
	Agency Id Number:	Not reported
	Agency Incident Number: Time Notified:	Not reported
	Time Completed:	Not reported Not reported
	Surrounding Area:	Not reported
	Estimated Temperature:	Not reported
	Property Management:	Not reported
	More Than Two Substances Involved?:	Not reported
	Resp Agncy Personel # Of Decontaminated:	Not reported
	Responding Agency Personel # Of Injuries:	Not reported
	Responding Agency Personel # Of Fatalities:	Not reported
	Others Number Of Decontaminated:	Not reported
	Others Number Of Injuries:	Not reported
	Others Number Of Fatalities:	Not reported
	Vehicle Make/year:	Not reported
	Vehicle License Number:	Not reported
	Vehicle State:	Not reported
	Vehicle Id Number:	Not reported
	CA DOT PUC/ICC Number:	Not reported
	Company Name:	Not reported
	Reporting Officer Name/ID:	Not reported
	Report Date:	Not reported
	Facility Telephone:	Not reported
	Waterway Involved:	Not reported
	Waterway:	Storm Drain
	Spill Site:	Not reported
	Cleanup By:	Responsible Party
	Containment:	Not reported
	What Happened:	Not reported
	Туре:	Not reported

CA CHMIRS S107449203

N/A

Database(s)

EDR ID Number EPA ID Number

S107449203

(Continued)

Site

Measure: Other: Date/Time: Year: Agency: Incident Date: Admin Agency: Amount: Contained: Site Type: E Date: Substance: Gallons: Unknown: Substance #2: Substance #3: Evacuations: Number of Injuries: Number of Fatalities: #1 Pipeline: #2 Pipeline: #3 Pipeline: #1 Vessel >= 300 Tons: #2 Vessel >= 300 Tons: #3 Vessel >= 300 Tons: Evacs: Injuries: Fatals: Comments: Description:

Not reported Not reported Not reported 2004 City of Santa Monica 10/25/200412:00:00 AM City of Santa Monica Not reported Yes Merchant/Business Not reported Sewage 50 0 Not reported Not reported 0 0 0 Not reported Release due to roots in the main line. OCC'D 10/25/04

BEASLEY W C AA203 2102 PICO BLVD North SANTA MONICA, CA 1/4-1/2 0.340 mi. Site 4 of 6 in cluster AA 1797 ft. EDR Hist Auto Relative: Higher Name: Year: Actual: 1948 BEASLEY W C 156 ft. BEASLEY W C 1948 1954 COOPER BROS 1954 COOPER BROS 1989 JOHNNYS AUTO REPAIR 1991 JOHNNYS AUTO REPAIR JOHNNYS AUTO REPAIR 1992 1993 JOHNNYS AUTO REPAIR 1994 JOHNNYS AUTO REPAIR 1995 JOHNNYS AUTO REPAIR 1996 JOHNNYS AUTO & TRUCK REPAIR JOHNNYS AUTO & TRUCK REPAIR 1997 1998

1998 JOHNNYS AUTO & TRUCK REPAIR
1999 JOHNNYS AUTO & TRUCK REPAIR
2000 JOHNNYS AUTO & TRUCK REPAIR
2001 JOHNNYS AUTO & TRUCK REPAIR
2002 JOHNNYS AUTO & TRUCK REPAIR

EDR Hist Auto 1009019662 N/A

Type: GASOLINE AND OIL SERVICE STATIONS GASOLINE AND OIL SERVICE STATIONS GASOLINE STATIONS GASOLINE STATIONS General Automotive Repair Shops General Automotive Repair Shops

Direction Distance Elevation	Site				Database(s)	EDR ID Numbe EPA ID Numbe
	BEASLEY	W C (Continued)				1009019662
	2003 2004 2005 2006 2007 2008 2009 2010 2011 2012 2013 2014	JOHNNYS AUT JOHNNYS AUT JOHNNYS AUT JOHNNYS AUT JOHNNYS AUT JOHNNYS AUT JOHNNYS AUT JOHNNYS AUT	O & TRUCK REPAIR O & TRUCK REPAIR	General Automotive Repair Sho General Automotive Repair Sho	ps ps ps ps ps ps ps ps ps ps	
AA204 North 1/4-1/2 0.340 mi.	2102 PICO	AUTO REPAIR BLVD NICA, CA 90405			FINDS	1016428992 N/A
1797 ft.	Site 5 of 6 i	in cluster AA				
Relative:	FINDS:					
Higher Actual: 156 ft.	Regist Enviro	onmental Interest/Ir	110055794635 nformation System E MASTER			
			<u>this hyperlink</u> while viewing itional FINDS: record(s) in	g on your computer to access the EDR Site Report.		

Z205 WNW 1/4-1/2 0.343 mi.		NICA, CA 90405	EDR Hist Cleaner 1018970335 N/A		
1811 ft.	Site 6 of 7 in	n cluster Z			
Relative: Lower	EDR Hist	Cleaner			
	Year:	Name:	Туре:		
Actual:	1978	ANDYS CLEANERS & CUSTOM TLRG	Miscellaneous Apparel And Accessories		
135 ft.	1979	ANDYS CLEANERS & CUSTOM TLRG	Miscellaneous Apparel And Accessories		
	1980	ANDYS CLEANERS	Garment Pressing And Cleaners' Agents		
	1982	ANDYS CLEANERS	Garment Pressing And Cleaners' Agents		
	1983	ANDYS CLEANERS	Garment Pressing And Cleaners' Agents		
	1985	ANDYS CLEANERS	Garment Pressing And Cleaners' Agents		
	1986	ANDYS CLEANERS	Garment Pressing And Cleaners' Agents		
	1987	ANDYS CLEANERS	Garment Pressing And Cleaners' Agents		
	1988	ANDYS CLEANERS	Garment Pressing And Cleaners' Agents		
	1989	ANDYS CLEANERS	Laundry And Drycleaner Agents		
	1990	ANDYS CLEANERS	Laundry And Drycleaner Agents		
	1991	ANDYS CLEANERS	Laundry And Drycleaner Agents		
	1992	ANDYS CLEANERS	Laundry And Drycleaner Agents		
	1993	ANDYS CLEANERS	Laundry And Drycleaner Agents		
	1994	ANDYS CLEANERS	Laundry And Drycleaner Agents		
	1995	ANDYS CLEANERS	Laundry And Drycleaner Agents		
	1996	ANDYS CLEANERS	Laundry And Drycleaner Agents		

Map ID Direction Di E

ber ber

Z206

WNW

1/4-1/2

0.343 mi.

Relative: Lower

Actual:

135 ft.

1811 ft.

MAP FINDINGS

Database(s)

EDR ID Number **EPA ID Number**

1018970335

ANDYS CLEANERS (Continued)

1997	ANDYS CLEANERS
1998	ANDYS CLEANERS
1999	ANDYS CLEANERS
2000	ANDYS CLEANERS
2001	ANDYS CLEANERS
2002	ANDYS CLEANERS
2003	ANDYS CLEANERS
2004	ANDYS CLEANERS
2005	ANDYS CLEANERS
2006	ANDYS CLEANERS
2007	ANDYS CLEANERS
2008	ANDYS CLEANERS
2009	ANDYS CLEANERS
2010	ANDYS CLEANERS
2011	ANDYS CLEANERS
2012	ANDYS CLEANERS
2013	ANDYS CLEANERS
2014	ANDYS CLEANERS

EDR Hist Auto	1009019476
	N/A

CA HAZNET

•	0030	•	57	
	N/A			

S118218836 N/A

Laundry And Drycleaner Agents Laundry And Drycleaner Agents

AE207	FRED RAPOPORT
SE	1726 WELLESLEY DR
1/4-1/2	SANTA MONICA, CA 90405
0.343 mi.	

SIMON S SERVICE

1302 PICO BLVD

SANTA MONICA, CA

Site 7 of 7 in cluster Z

Year: Name:

SUNSET SERVICE

SUNSET SERVICE

SIMON S SERVICE

SIMON S SERVICE

EDR Hist Auto

1948

1948

1954

1954

1811 ft. Site 1 of 2 in cluster AE

Relative:	HAZNET:	
Lower	envid:	S118218836
	Year:	2014
Actual:	GEPAID:	CAC002781543
128 ft.	Contact:	FRED RAPOPORT
	Telephone:	3104139847
	Mailing Name:	Not reported
	Mailing Address:	1726 WELLESLEY DR
	Mailing City,St,Zip:	SANTA MONICA, CA 904055922
	Gen County:	Los Angeles
	TSD EPA ID:	CAD028409019
	TSD County:	Los Angeles
	Waste Category:	Other inorganic solid waste
	Disposal Method:	Storage, Bulking, And/Or Transfer Off SiteNo Treatment/Reovery
		(H010-H129) Or (H131-H135)
	Tons:	0.045
	Cat Decode:	Not reported

Map ID Direction	MAP FINDINGS			
Distance Elevation	Site		Database(s)	EDR ID Number EPA ID Number
	FRED RAPOPORT (Con Method Decode: Facility County:	itinued) Not reported Los Angeles		S118218836
AF208 South 1/4-1/2 0.347 mi. 1833 ft.	GRACE AKAZAWA 1129 ASHLAND AVE SANTA MONICA, CA 90 Site 1 of 2 in cluster AF	405	CA HAZNET	S112990446 N/A
Relative: Lower Actual: 91 ft.	HAZNET: envid: Year: GEPAID: Contact: Telephone: Mailing Name: Mailing Address: Mailing City,St,Zip: Gen County: TSD EPA ID: TSD County: Waste Category: Disposal Method: Tons: Cat Decode: Method Decode: Facility County: envid: Year: GEPAID: Contact: Telephone: Mailing Name: Mailing Address: Mailing Address: Mailing City,St,Zip: Gen County: TSD EPA ID: TSD County: Waste Category:	S112990446 2011 CAC002672104 GRACE AKAZAWA 8182661715 Not reported 1129 ASHLAND AVE SANTA MONICA, CA 904055708 Not reported AZC950823111 Not reported Asbestos containing waste Landfill Or Surface Impoundment That Will Be Closed As Landfill (Include On-Site Treatment And/Or Stabilization) 0.8 Not reported Not reported Los Angeles S112990446 2011 CAC002672104 GRACE AKAZAWA 8182661715 Not reported 1129 ASHLAND AVE SANTA MONICA, CA 904055708 Not reported AZC950823111 Not reported AZC950823111 Not reported AZC950823111 Not reported AZC950823111 Not reported AZC950823111 Not reported		
	Disposal Method: Tons: Cat Decode: Method Decode: Facility County:	Landfill Or Surface Impoundment That Will Be Closed As Landfill(Include On-Site Treatment And/Or Stabilization) 0.8 Not reported Not reported Los Angeles		

Database(s)

EDR ID Number EPA ID Number

AG209 North 1/4-1/2	2019 PICO BLVD SANTA MONICA, CA 90404		CA CHMIRS	S108401710 N/A
0.348 mi. 1836 ft.	Site 1 of 3 in cluster AG			
Relative:	CHMIRS:			
Higher	OES Incident Number:	5-1046		
-	OES notification:	02/16/2005		
Actual:	OES Date:	Not reported		
159 ft.	OES Time:	Not reported		
	Date Completed:	Not reported		
	Property Use:	Not reported		
	Agency Id Number:	Not reported		
	Agency Incident Number:	Not reported		
	Time Notified:	Not reported		
	Time Completed: Surrounding Area:	Not reported Not reported		
	Estimated Temperature:	Not reported		
	Property Management:	Not reported		
	More Than Two Substances Involved?:	Not reported		
	Resp Agncy Personel # Of Decontaminated:	Not reported		
	Responding Agency Personel # Of Injuries:	Not reported		
	Responding Agency Personel # Of Fatalities:	•		
	Others Number Of Decontaminated:	Not reported		
	Others Number Of Injuries:	Not reported		
	Others Number Of Fatalities:	Not reported		
	Vehicle Make/year:	Not reported		
	Vehicle License Number:	Not reported		
	Vehicle State:	Not reported		
	Vehicle Id Number:	Not reported		
	CA DOT PUC/ICC Number:	Not reported		
	Company Name:	Not reported		
	Reporting Officer Name/ID:	Not reported		
	Report Date:	Not reported		
	Facility Telephone: Waterway Involved:	Not reported Not reported		
	Waterway:	Storm Drain		
	Spill Site:	Not reported		
	Cleanup By:	Reporting Party		
	Containment:	Not reported		
	What Happened:	Not reported		
	Туре:	Not reported		
	Measure:	Not reported		
	Other:	Not reported		
	Date/Time:	Not reported		
	Year:	2005		
	Agency:	Sity of Santa Monica		
	Incident Date:	2/16/200512:00:00 AM		
	Admin Agency:	City of Santa Monica		
	Amount:	Not reported		
	Contained:	Yes		
	Site Type:	Residence		
	E Date:	Not reported		
	Substance: Gallons:	Sewage 50		
	Gallons: Unknown:	0		
	Substance #2:	Not reported		
	Substance #2:	Not reported		

Map ID Direction Distance Elevation

MAP FINDINGS

Database(s)

EDR ID Number EPA ID Number

(Continued)

Site

Evacuations: 0 0 Number of Injuries: Number of Fatalities: 0 #1 Pipeline: Not reported #2 Pipeline: Not reported #3 Pipeline: Not reported Not reported #1 Vessel >= 300 Tons: #2 Vessel >= 300 Tons: Not reported #3 Vessel >= 300 Tons: Not reported Evacs: Not reported Injuries: Not reported Fatals: Not reported Comments: Not reported Description: A overflow on a private propeerty caused the release. **OES Incident Number:** 13-0358 OES notification: 01/17/2013 OES Date: Not reported OES Time: Not reported **Date Completed:** Not reported Property Use: Not reported Not reported Agency Id Number: Agency Incident Number: Not reported Not reported Time Notified: Not reported Time Completed: Surrounding Area: Not reported Estimated Temperature: Not reported **Property Management:** Not reported More Than Two Substances Involved?: Not reported Resp Agncy Personel # Of Decontaminated: Not reported Responding Agency Personel # Of Injuries: Not reported Responding Agency Personel # Of Fatalities: Not reported Others Number Of Decontaminated: Not reported Others Number Of Injuries: Not reported Others Number Of Fatalities: Not reported Vehicle Make/year: Not reported Vehicle License Number: Not reported Vehicle State: Not reported Vehicle Id Number: Not reported Not reported CA DOT PUC/ICC Number: Not reported Company Name: Reporting Officer Name/ID: Not reported Not reported Report Date: Facility Telephone: Not reported Waterway Involved: No Waterway: Not reported Spill Site: Residence Reporting Party Cleanup By: Containment: Not reported What Happened: Not reported Type: Not reported Measure: Gal(s) Other: Not reported Date/Time: 1215 2013 Year: City of Santa Monica Agency:

S108401710

Database(s)

EDR ID Number EPA ID Number

S108401710

(Continued)	
-------------	--

Site

Incident Date: Admin Agency: Amount: Contained: Site Type: E Date: Substance: Quantity Released: Unknown: Substance #2: Substance #3: Evacuations: Number of Injuries: Number of Fatalities: #1 Pipeline: #2 Pipeline: #3 Pipeline: #1 Vessel >= 300 Tons: #2 Vessel >= 300 Tons: #3 Vessel >= 300 Tons: Evacs: Injuries: Fatals: Comments: Description:

1/17/2013 City of Santa Monica Not reported Yes Not reported Not reported Sewage 15 Not reported The caller is reporting a private lateral spill due to a blockage. The caller advised that five gallons spilled into a catch basin that returns to the sewer system. The caller advised that there was no impact to ant waterway.

AE210 SE 1/4-1/2 0.351 mi.	FRASER, HARRIET 1749 WELLESLEY DR SANTA MONICA, CA 90	405	CA HAZNET	S118928899 N/A
1853 ft.	Site 2 of 2 in cluster AE			
Relative: Lower Actual: 134 ft.	HAZNET: envid: Year: GEPAID: Contact: Telephone: Mailing Name: Mailing Address: Mailing City,St,Zip: Gen County: TSD EPA ID: TSD County: Waste Category:	S118928899 2015 CAC002829776 FRASER, HARRIET 3109855416 Not reported 1749 WELLESLEY DR SANTA MONICA, CA 904055921 Los Angeles AZC950823111 99		
	Waste Category: Disposal Method: Tons: Cat Decode: Method Decode: Facility County:	Asbestos containing waste Landfill Or Surface Impoundment That Will Be Closed As Landfill(T Include On-Site Treatment And/Or Stabilization) 0.46 Asbestos containing waste Landfill Or Surface Impoundment That Will Be Closed As Landfill(T Include On-Site Treatment And/Or Stabilization) Los Angeles		

Map ID Direction		MAP FINDINGS		
Distance Elevation	Site		Database(s)	EDR ID Number EPA ID Number
AG211 North 1/4-1/2 0.352 mi.	AUTO MIO LLC 2110 PICO BLVD SANTA MONICA, CA 90	405	EDR Hist Auto	1020139091 N/A
1860 ft.	Site 2 of 3 in cluster AG			
Relative: Higher	EDR Hist Auto	T		
Actual: 159 ft.	Year: Name: 2006 AUTO MIO 2007 AUTO MIO 2008 AUTO MIO	LC General	I Automotive Repair Shops I Automotive Repair Shops I Automotive Repair Shops	
AD212 SSE 1/4-1/2 0.355 mi.	RONALD GOMEZ 3031 LINDA LN SANTA MONICA, CA 90	405	CA HAZNET	S118928520 N/A
1873 ft.	Site 3 of 3 in cluster AD			
Relative: Lower	HAZNET: envid: Xoor:	S118928520 2015		
Actual: 36 ft.	Year: GEPAID: Contact: Telephone: Mailing Name: Mailing Address: Mailing City,St,Zip: Gen County: TSD EPA ID: TSD County: Waste Category: Disposal Method: Tons: Cat Decode: Method Decode: Facility County:	2015 CAC002829228 RONALD GOMEZ 3103952726 Not reported 3031 LINDA LN SANTA MONICA, CA 904055810 Los Angeles CAD009007626 Los Angeles Asbestos containing waste Landfill Or Surface Impoundment That Will Include On-Site Treatment And/Or Stabilize 0.23 Asbestos containing waste Landfill Or Surface Impoundment That Will Include On-Site Treatment And/Or Stabilize Landfill Or Surface Impoundment That Will Include On-Site Treatment And/Or Stabilize Los Angeles	ation) I Be Closed As Landfill(To	
AF213 South 1/4-1/2 0.357 mi. 1886 ft.	RALPH RENNIE 1204 ASHLAND AVE. SANTA MONICA, CA 90 Site 2 of 2 in cluster AF	405	CA HAZNET	S118214444 N/A
Relative: Lower	HAZNET: envid:	S118214444		
Actual: 89 ft.	Year: GEPAID: Contact: Telephone: Mailing Name: Mailing Address: Mailing City,St,Zip: Gen County:	2014 CAC002776106 RALPH RENNIE 4247447252 Not reported 1204 ASHLAND AVE. SANTA MONICA, CA 90405 Los Angeles		

Gen County: TSD EPA ID: TSD County:

Los Angeles NVD980895338

99

Database(s)

EDR ID Number EPA ID Number

RALPH RENNIE (Continued)

Waste Category: Disposal Method: Tons: Cat Decode: Method Decode: Facility County:	Laboratory waste chemicals Storage, Bulking, And/Or Transfer Off SiteNo Treatment/Reovery (H010-H129) Or (H131-H135) 0.01417 Not reported Not reported Los Angeles
envid: Year: GEPAID: Contact: Telephone: Mailing Name: Mailing Address: Mailing City,St,Zip: Gen County: TSD EPA ID: TSD County: Waste Category: Disposal Method: Tons: Cat Decode: Facility County:	S118214444 2014 CAC002776106 RALPH RENNIE 4247447252 Not reported 1204 ASHLAND AVE. SANTA MONICA, CA 90405 Los Angeles NVD980895338 99 Laboratory waste chemicals Neutralization Only 0.0075 Not reported Not reported Los Angeles

S118214444

AH214 SW 1/4-1/2 0.357 mi. 1886 ft.	ALAN RISCH 1102 MAPLE ST SANTA MONICA, CA 90 Site 1 of 4 in cluster AH	0405	CA HAZNET	S118226388 N/A
Relative:	HAZNET:			
Lower	envid:	S118226388		
A	Year:	2014		
Actual: 92 ft.	GEPAID:	CAC002792100		
52 m.	Contact:	ALAN RISCH		
	Telephone:	3107394218		
	Mailing Name:	Not reported		
	Mailing Address:	1102 MAPLE ST		
	Mailing City,St,Zip:	SANTA MONICA, CA 904053914		
	Gen County:	Los Angeles		
	TSD EPA ID:	CAD009007626		
	TSD County:	Los Angeles		
	Waste Category:	Asbestos containing waste		
	Disposal Method:	Landfill Or Surface Impoundment That Will Be Closed As Landfill(To	2	
		Include On-Site Treatment And/Or Stabilization)		
	Tons:	0.23		
	Cat Decode:	Not reported		
	Method Decode:	Not reported		
	Facility County:	Los Angeles		
	r dointy county.			

Map ID		MAP FIN	DINGS		
Direction Distance Elevation	Site			Database(s)	EDR ID Number EPA ID Number
AG215 North 1/4-1/2 0.359 mi. 1896 ft.	MARKLE L H 2126 PICO BLVD SANTA MONICA, CA Site 3 of 3 in cluster AG			EDR Hist Cleaner	1009145747 N/A
Relative: Higher	EDR Hist Cleaner				
Actual: 159 ft.	Year: Name: 1948 MARKLE L H 1948 MARKLE L H		Type: CLOTHES PRESSERS & CLOTHES PRESSERS &		
AA216 North 1/4-1/2 0.360 mi. 1903 ft.	RICARDO AUTO REPAIR 2116 PICO BLVD SANTA MONICA, CA 904 Site 6 of 6 in cluster AA	05		EDR Hist Auto	1022246216 N/A
Relative: Higher	EDR Hist Auto				
Actual: 159 ft.	Year: Name: 1989 RICARDO AL 1991 RICARDO AL 1992 RICARDO AL 1993 RICARDO AL	JTO REPAIR JTO REPAIR	Type: General Automotive Repa General Automotive Repa General Automotive Repa General Automotive Repa	air Shops air Shops	
Al217 ENE 1/4-1/2 0.361 mi.	DANFORTH & CO INC 2301 OCEAN PARK BLV OCEAN PARK, CA	D		EDR Hist Auto	1009052266 N/A
1907 ft.	Site 1 of 2 in cluster Al EDR Hist Auto				
Relative: Higher Actual: 145 ft.	Year: Name: 1928 DANFORTH (& CO INC	Type: GASOLINE AND OIL SE	RVICE STATIONS	
218 North 1/4-1/2 0.367 mi. 1937 ft.	COMMUNITY CORP OF SA 2122 PICO BLVD SANTA MONICA, CA 9044			CA HAZNET	S112931427 N/A
Relative: Higher Actual: 159 ft.	Year: GEPAID: Contact: Telephone: Mailing Name: Mailing Address: Mailing City,St,Zip: Gen County: TSD EPA ID: TSD County: Waste Category:	S112931427 2003 CAC002567833 ROBIN RAIDA 3103948487 Not reported 1423 2ND ST STEB SANTA MONICA, CA 90401 Not reported CAD028409019 Not reported Other organic solids Transfer Station			

Database(s)

EDR ID Number EPA ID Number

COMMUNITY CORP OF SANTA MONICA (Continued)

Tons: Cat Decode: Method Decode: Facility County:	0.22 Not reported Not reported Los Angeles
envid:	S112931427
Year:	2003
GEPAID:	CAC002567833
Contact:	ROBIN RAIDA
Telephone:	3103948487
Mailing Name:	Not reported
Mailing Address:	1423 2ND ST STEB
Mailing City, St, Zip:	SANTA MONICA, CA 90401
Gen County:	Not reported
TSD EPA ID:	CAD009007626
TSD County:	Not reported
Waste Category:	Asbestos containing waste
Disposal Method:	Disposal, Land Fill
Tons:	1.68
Cat Decode:	Not reported
Method Decode:	Not reported
Facility County:	Los Angeles

S112931427

CA CHMIRS S108403374 N/A

Relative: Lower
Actual:

AH219

1/4-1/2 0.368 mi. 1945 ft. 11TH AT MAPLE

SW

91 ft.

SANTA MONICA, CA	
Site 2 of 4 in cluster AH	
<i>.</i>	5-3169 05/27/2005 Not reported Not reported
Others Number Of Injuries: Others Number Of Fatalities: Vehicle Make/year:	Not reported Not reported Not reported
Vehicle License Number: Vehicle State: Vehicle Id Number: CA DOT PUC/ICC Number:	Not reported Not reported Not reported
Company Name: Reporting Officer Name/ID: Report Date:	Not reported Not reported Not reported Not reported

Database(s)

EDR ID Number EPA ID Number

S108403374

(Continued)

Site

Facility Telephone: Waterway Involved: Waterway: Spill Site: Cleanup By: Containment: What Happened: Type: Measure: Other: Date/Time: Year: Agency: Incident Date: Admin Agency: Amount: Contained: Site Type: E Date: Substance: Gallons: Unknown: Substance #2: Substance #3: Evacuations: Number of Injuries: Number of Fatalities: #1 Pipeline: #2 Pipeline: #3 Pipeline: #1 Vessel >= 300 Tons: #2 Vessel >= 300 Tons: #3 Vessel >= 300 Tons: Evacs: Injuries: Fatals: Comments: Description:

Not reported Not reported Not reported Not reported Reporting Party Not reported Not reported Not reported Not reported Not reported Not reported 2005 City of Santa Monica 5/27/200512:00:00 AM City of Santa Monica Not reported Yes Road Not reported Sewage 50 0 Not reported Not reported 0 0 0 Not reported Per caller, a blockage in a man hole caused the release.

AH220

SW 1/4-1/2 0.368 mi. 1945 ft.	MAPLE AND 11TH ST SANTA MONICA, CA Site 3 of 4 in cluster AH
Relative:	CHMIRS:
Lower	OES Incident Number:
	OES notification:
Actual:	OES Date:
91 ft.	OES Time:
	Date Completed:
	Property Use:
	Agency Id Number:
	Agency Incident Number:
	Time Notified:
	Time Completed:
	Surrounding Area:

CA CHMIRS S118465405 N/A

15-6464 11/01/2015 Not reported Not reported

Not reported

Database(s)

EDR ID Number EPA ID Number

S118465405

(Continued)

Site

Estimated Temperature: Property Management: More Than Two Substances Involved?: Resp Agncy Personel # Of Decontaminated: Responding Agency Personel # Of Injuries: Responding Agency Personel # Of Fatalities: Others Number Of Decontaminated: Others Number Of Injuries: Others Number Of Fatalities: Vehicle Make/year: Vehicle License Number: Vehicle State: Vehicle Id Number: CA DOT PUC/ICC Number: Company Name: Reporting Officer Name/ID: Report Date: Facility Telephone: Waterway Involved: No Waterway: Spill Site: Cleanup By: Containment: What Happened: Type: Measure: Other: Type: Measure: Other: Date/Time: Year: Agency: Incident Date: Admin Agency: Amount: Contained: Site Type: E Date: Substance: Quantity Released: Unknown: Substance #2: Substance #3: Evacuations: Number of Injuries: Number of Fatalities: #1 Pipeline: No #2 Pipeline: No #3 Pipeline: No #1 Vessel >= 300 Tons: No #2 Vessel >= 300 Tons: No #3 Vessel >= 300 Tons: No Evacs: No Injuries: No Fatals: No Comments:

Not reported Residence **Responsible Party** Not reported Not reported Not reported Not reported Not reported SEWAGE Gal(s) Not reported 1200 2015 City of Santa Monica Waste Water Dept 11/01/2015 City of Santa Monica Not reported Yes Not reported Not reported Sewage 100 Not reported Not reported Not reported Not reported Not reported Not reported

Not reported

Database(s)

EDR ID Number EPA ID Number

S118465405

(Continued)

Description:

RP states that a mainline blockage resulted in the release of approx. 100 gal of sewage onto the ground and approx 50 gal of the release entered into a storm drain which is diverted back into the sewer. The release is contained, cleanup is complete, and no waterways were impacted.

AH221 SW 1/4-1/2 0.368 mi.	11TH & MAPLE SANTA MONICA, CA		CA CHMIRS	S108406305 N/A
1945 ft.	Site 4 of 4 in cluster AH			
Relative:	CHMIRS:			
Lower	OES Incident Number: OES notification:	5-6888 11/30/2005		
Actual:	OES Date:	Not reported		
91 ft.	OES Time:	Not reported		
	Date Completed:	Not reported		
	Property Use:	Not reported		
	Agency Id Number:	Not reported		
	Agency Incident Number:	Not reported		
	Time Notified:	Not reported		
	Time Completed:	Not reported		
	Surrounding Area:	Not reported		
	Estimated Temperature:	Not reported		
	Property Management: More Than Two Substances Involved?:	Not reported Not reported		
	Resp Agncy Personel # Of Decontaminated:	Not reported		
	Responding Agency Personel # Of Injuries:	Not reported		
	Responding Agency Personel # Of Fatalities:			
	Others Number Of Decontaminated:	Not reported		
	Others Number Of Injuries:	Not reported		
	Others Number Of Fatalities:	Not reported		
	Vehicle Make/year:	Not reported		
	Vehicle License Number:	Not reported		
	Vehicle State:	Not reported		
	Vehicle Id Number:	Not reported		
	CA DOT PUC/ICC Number:	Not reported		
	Company Name:	Not reported		
	Reporting Officer Name/ID:	Not reported		
	Report Date:	Not reported		
	Facility Telephone:	Not reported		
	Waterway Involved: Waterway:	Not reported Not reported		
	Spill Site:	Not reported		
	Cleanup By:	Reporting Party		
	Containment:	Not reported		
	What Happened:	Not reported		
	Туре:	Not reported		
	Measure:	Not reported		
	Other:	Not reported		
	Date/Time:	Not reported		
	Year:	2005		
	Agency:	Santa Monica Waste Water		
	Incident Date:	11/29/200512:00:00 AM		
	Admin Agency:	City of Santa Monica		
	Amount:	Not reported		

1954

1954

WARBURTON FRANCIS A

WARBURTON FRANCIS A

Database(s)

EDR ID Number EPA ID Number

S108406305

(Continued)

Contained:
Site Type:
E Date:
Substance:
Gallons:
Unknown:
Substance #2:
Substance #3:
Evacuations:
Number of Injuries:
Number of Fatalities:
#1 Pipeline:
#2 Pipeline:
#3 Pipeline:
#1 Vessel >= 300 Tons:
#2 Vessel >= 300 Tons:
#3 Vessel >= 300 Tons:
Evacs:
Injuries:
Fatals:
Comments:
Description:

Yes
Road
Not reported
Sewage Water
100
0
Not reported
Not reported
0
0
0
Not reported
Unknown source of blockage from manhole. Occured
last night, situation has been cleaned. Material
entered into a nearby storm drain and did not
enter the drain itself.

Al222 ENE 1/4-1/2 0.371 mi.	SANTA MO	AN PARK BLVD NICA, CA	EDR Hist Auto 1009018272 N/A
1959 ft.	Site 2 of 2 i	n cluster Al	
Relative: Higher	EDR Hist	Auto	
•	Year:	Name:	Туре:
Actual:	1933	FARNDELL C E	GASOLINE AND OIL SERVICE STATIONS
146 ft.	1933	FARNDELL C E	GASOLINE AND OIL SERVICE STATIONS
	1936	FARNDELL C E	GASOLINE AND OIL SERVICE STATIONS
	1936	FARNDELL C E	GASOLINE AND OIL SERVICE STATIONS
	1940	FARNDELL C E	GASOLINE AND OIL SERVICE STATIONS
	1940	FARNDELL C E	GASOLINE AND OIL SERVICE STATIONS
	1948	FARNDELL C E	GASOLINE AND OIL SERVICE STATIONS
	1948	FARNDELL C E	GASOLINE AND OIL SERVICE STATIONS

GASOLINE STATIONS GASOLINE STATIONS Count: 0 records.

ORPHAN SUMMARY

City	EDR ID	Site Name	Site Address	Zip	Database(s)
	_				

NO SITES FOUND

To maintain currency of the following federal and state databases, EDR contacts the appropriate governmental agency on a monthly or quarterly basis, as required.

Number of Days to Update: Provides confirmation that EDR is reporting records that have been updated within 90 days from the date the government agency made the information available to the public.

STANDARD ENVIRONMENTAL RECORDS

Federal NPL site list

NPL: National Priority List

National Priorities List (Superfund). The NPL is a subset of CERCLIS and identifies over 1,200 sites for priority cleanup under the Superfund Program. NPL sites may encompass relatively large areas. As such, EDR provides polygon coverage for over 1,000 NPL site boundaries produced by EPA's Environmental Photographic Interpretation Center (EPIC) and regional EPA offices.

Date of Government Version: 04/05/2017 Date Data Arrived at EDR: 04/21/2017 Date Made Active in Reports: 05/12/2017 Number of Days to Update: 21 Source: EPA Telephone: N/A Last EDR Contact: 04/21/2017 Next Scheduled EDR Contact: 07/17/2017 Data Release Frequency: Quarterly

NPL Site Boundaries

Sources:

EPA's Environmental Photographic Interpretation Center (EPIC) Telephone: 202-564-7333

EPA Region 1 Telephone 617-918-1143

EPA Region 3 Telephone 215-814-5418

EPA Region 4 Telephone 404-562-8033

EPA Region 5 Telephone 312-886-6686

EPA Region 10 Telephone 206-553-8665

Proposed NPL: Proposed National Priority List Sites

A site that has been proposed for listing on the National Priorities List through the issuance of a proposed rule in the Federal Register. EPA then accepts public comments on the site, responds to the comments, and places on the NPL those sites that continue to meet the requirements for listing.

EPA Region 6

EPA Region 7

EPA Region 8

EPA Region 9

Telephone: 214-655-6659

Telephone: 913-551-7247

Telephone: 303-312-6774

Telephone: 415-947-4246

Date of Government Version: 04/05/2017 Date Data Arrived at EDR: 04/21/2017 Date Made Active in Reports: 05/12/2017 Number of Days to Update: 21 Source: EPA Telephone: N/A Last EDR Contact: 04/21/2017 Next Scheduled EDR Contact: 07/17/2017 Data Release Frequency: Quarterly

NPL LIENS: Federal Superfund Liens

Federal Superfund Liens. Under the authority granted the USEPA by CERCLA of 1980, the USEPA has the authority to file liens against real property in order to recover remedial action expenditures or when the property owner received notification of potential liability. USEPA compiles a listing of filed notices of Superfund Liens.

Date of Government Version: 10/15/1991 Date Data Arrived at EDR: 02/02/1994 Date Made Active in Reports: 03/30/1994 Number of Days to Update: 56 Source: EPA Telephone: 202-564-4267 Last EDR Contact: 08/15/2011 Next Scheduled EDR Contact: 11/28/2011 Data Release Frequency: No Update Planned

Federal Delisted NPL site list

Delisted NPL: National Priority List Deletions

The National Oil and Hazardous Substances Pollution Contingency Plan (NCP) establishes the criteria that the EPA uses to delete sites from the NPL. In accordance with 40 CFR 300.425.(e), sites may be deleted from the NPL where no further response is appropriate.

Date of Government Version: 04/05/2017 Date Data Arrived at EDR: 04/21/2017 Date Made Active in Reports: 05/12/2017 Number of Days to Update: 21 Source: EPA Telephone: N/A Last EDR Contact: 04/21/2017 Next Scheduled EDR Contact: 07/17/2017 Data Release Frequency: Quarterly

Federal CERCLIS list

FEDERAL FACILITY: Federal Facility Site Information listing

A listing of National Priority List (NPL) and Base Realignment and Closure (BRAC) sites found in the Comprehensive Environmental Response, Compensation and Liability Information System (CERCLIS) Database where EPA Federal Facilities Restoration and Reuse Office is involved in cleanup activities.

Date of Government Version: 11/07/2016	Source: Environmental Protection Agency
Date Data Arrived at EDR: 01/05/2017	Telephone: 703-603-8704
Date Made Active in Reports: 04/07/2017	Last EDR Contact: 04/07/2017
Number of Days to Update: 92	Next Scheduled EDR Contact: 07/17/2017
	Data Release Frequency: Varies

SEMS: Superfund Enterprise Management System

SEMS (Superfund Enterprise Management System) tracks hazardous waste sites, potentially hazardous waste sites, and remedial activities performed in support of EPA's Superfund Program across the United States. The list was formerly know as CERCLIS, renamed to SEMS by the EPA in 2015. The list contains data on potentially hazardous waste sites that have been reported to the USEPA by states, municipalities, private companies and private persons, pursuant to Section 103 of the Comprehensive Environmental Response, Compensation, and Liability Act (CERCLA). This dataset also contains sites which are either proposed to or on the National Priorities List (NPL) and the sites which are in the screening and assessment phase for possible inclusion on the NPL.

Date of Government Version: 02/07/2017 Date Data Arrived at EDR: 04/19/2017 Date Made Active in Reports: 05/05/2017 Number of Days to Update: 16 Source: EPA Telephone: 800-424-9346 Last EDR Contact: 04/21/2017 Next Scheduled EDR Contact: 07/31/2017 Data Release Frequency: Quarterly

Federal CERCLIS NFRAP site list

SEMS-ARCHIVE: Superfund Enterprise Management System Archive

SEMS-ARCHIVE (Superfund Enterprise Management System Archive) tracks sites that have no further interest under the Federal Superfund Program based on available information. The list was formerly known as the CERCLIS-NFRAP, renamed to SEMS ARCHIVE by the EPA in 2015. EPA may perform a minimal level of assessment work at a site while it is archived if site conditions change and/or new information becomes available. Archived sites have been removed and archived from the inventory of SEMS sites. Archived status indicates that, to the best of EPA's knowledge, assessment at a site has been completed and that EPA has determined no further steps will be taken to list the site on the National Priorities List (NPL), unless information indicates this decision was not appropriate or other considerations require a recommendation for listing at a later time. The decision does not necessarily mean that there is no hazard associated with a given site; it only means that. based upon available information, the location is not judged to be potential NPL site.

Date of Government Version: 02/07/2017 Date Data Arrived at EDR: 04/19/2017 Date Made Active in Reports: 05/05/2017 Number of Days to Update: 16

Source: EPA Telephone: 800-424-9346 Last EDR Contact: 04/25/2017 Next Scheduled EDR Contact: 07/31/2017 Data Release Frequency: Quarterly

Federal RCRA CORRACTS facilities list

CORRACTS: Corrective Action Report

CORRACTS identifies hazardous waste handlers with RCRA corrective action activity.

Date of Government Version: 12/12/2016	Source: EPA
Date Data Arrived at EDR: 12/28/2016	Telephone: 800-424-9346
Date Made Active in Reports: 02/10/2017	Last EDR Contact: 05/02/2017
Number of Days to Update: 44	Next Scheduled EDR Contact: 04/10/2017
	Data Release Frequency: Quarterly

Federal RCRA non-CORRACTS TSD facilities list

RCRA-TSDF: RCRA - Treatment, Storage and Disposal

RCRAInfo is EPA's comprehensive information system, providing access to data supporting the Resource Conservation and Recovery Act (RCRA) of 1976 and the Hazardous and Solid Waste Amendments (HSWA) of 1984. The database includes selective information on sites which generate, transport, store, treat and/or dispose of hazardous waste as defined by the Resource Conservation and Recovery Act (RCRA). Transporters are individuals or entities that move hazardous waste from the generator offsite to a facility that can recycle, treat, store, or dispose of the waste. TSDFs treat, store, or dispose of the waste.

Date of Government Version: 12/12/2016 Date Data Arrived at EDR: 12/28/2016 Date Made Active in Reports: 02/10/2017 Number of Days to Update: 44

Source: Environmental Protection Agency Telephone: (415) 495-8895 Last EDR Contact: 05/02/2017 Next Scheduled EDR Contact: 04/10/2017 Data Release Frequency: Quarterly

Federal RCRA generators list

RCRA-LQG: RCRA - Large Quantity Generators

RCRAInfo is EPA's comprehensive information system, providing access to data supporting the Resource Conservation and Recovery Act (RCRA) of 1976 and the Hazardous and Solid Waste Amendments (HSWA) of 1984. The database includes selective information on sites which generate, transport, store, treat and/or dispose of hazardous waste as defined by the Resource Conservation and Recovery Act (RCRA). Large quantity generators (LQGs) generate over 1,000 kilograms (kg) of hazardous waste, or over 1 kg of acutely hazardous waste per month.

Date of Government Version: 12/12/2016 Date Data Arrived at EDR: 12/28/2016 Date Made Active in Reports: 02/10/2017 Number of Days to Update: 44

Source: Environmental Protection Agency Telephone: (415) 495-8895 Last EDR Contact: 05/02/2017 Next Scheduled EDR Contact: 04/10/2017 Data Release Frequency: Quarterly

RCRA-SQG: RCRA - Small Quantity Generators

RCRAInfo is EPA's comprehensive information system, providing access to data supporting the Resource Conservation and Recovery Act (RCRA) of 1976 and the Hazardous and Solid Waste Amendments (HSWA) of 1984. The database includes selective information on sites which generate, transport, store, treat and/or dispose of hazardous waste as defined by the Resource Conservation and Recovery Act (RCRA). Small quantity generators (SQGs) generate between 100 kg and 1,000 kg of hazardous waste per month.

Date of Government Version: 12/12/2016 Date Data Arrived at EDR: 12/28/2016 Date Made Active in Reports: 02/10/2017 Number of Days to Update: 44 Source: Environmental Protection Agency Telephone: (415) 495-8895 Last EDR Contact: 05/02/2017 Next Scheduled EDR Contact: 04/10/2017 Data Release Frequency: Quarterly

RCRA-CESQG: RCRA - Conditionally Exempt Small Quantity Generators

RCRAInfo is EPA's comprehensive information system, providing access to data supporting the Resource Conservation and Recovery Act (RCRA) of 1976 and the Hazardous and Solid Waste Amendments (HSWA) of 1984. The database includes selective information on sites which generate, transport, store, treat and/or dispose of hazardous waste as defined by the Resource Conservation and Recovery Act (RCRA). Conditionally exempt small quantity generators (CESQGs) generate less than 100 kg of hazardous waste, or less than 1 kg of acutely hazardous waste per month.

Date of Government Version: 12/12/2016 Date Data Arrived at EDR: 12/28/2016 Date Made Active in Reports: 02/10/2017 Number of Days to Update: 44

Source: Environmental Protection Agency Telephone: (415) 495-8895 Last EDR Contact: 05/02/2017 Next Scheduled EDR Contact: 04/10/2017 Data Release Frequency: Varies

Federal institutional controls / engineering controls registries

LUCIS: Land Use Control Information System

LUCIS contains records of land use control information pertaining to the former Navy Base Realignment and Closure properties.

Date of Government Version: 12/28/2016	Source: Department of the Navy
Date Data Arrived at EDR: 01/04/2017	Telephone: 843-820-7326
Date Made Active in Reports: 04/07/2017	Last EDR Contact: 05/15/2017
Number of Days to Update: 93	Next Scheduled EDR Contact: 08/28/2017
	Data Release Frequency: Varies

US ENG CONTROLS: Engineering Controls Sites List

A listing of sites with engineering controls in place. Engineering controls include various forms of caps, building foundations, liners, and treatment methods to create pathway elimination for regulated substances to enter environmental media or effect human health.

Date of Government Version: 11/15/2016	Source: Environmental Protection Agency
Date Data Arrived at EDR: 11/29/2016	Telephone: 703-603-0695
Date Made Active in Reports: 02/03/2017	Last EDR Contact: 02/28/2017
Number of Days to Update: 66	Next Scheduled EDR Contact: 06/12/2017
	Data Release Frequency: Varies

US INST CONTROL: Sites with Institutional Controls

A listing of sites with institutional controls in place. Institutional controls include administrative measures, such as groundwater use restrictions, construction restrictions, property use restrictions, and post remediation care requirements intended to prevent exposure to contaminants remaining on site. Deed restrictions are generally required as part of the institutional controls.

Date of Government Version: 11/15/2016 Date Data Arrived at EDR: 11/29/2016 Date Made Active in Reports: 02/03/2017 Number of Days to Update: 66 Source: Environmental Protection Agency Telephone: 703-603-0695 Last EDR Contact: 02/28/2017 Next Scheduled EDR Contact: 06/12/2017 Data Release Frequency: Varies

Federal ERNS list

ERNS: Emergency Response Notification System

Emergency Response Notification System. ERNS records and stores information on reported releases of oil and hazardous substances.

Date of Government Version: 09/26/2016 Date Data Arrived at EDR: 09/29/2016 Date Made Active in Reports: 11/11/2016 Number of Days to Update: 43 Source: National Response Center, United States Coast Guard Telephone: 202-267-2180 Last EDR Contact: 03/29/2017 Next Scheduled EDR Contact: 07/10/2017 Data Release Frequency: Annually

State- and tribal - equivalent NPL

RESPONSE: State Response Sites

Identifies confirmed release sites where DTSC is involved in remediation, either in a lead or oversight capacity. These confirmed release sites are generally high-priority and high potential risk.

Date of Government Version: 10/31/2016Source: Department of Toxic Substances ControlDate Data Arrived at EDR: 11/01/2016Telephone: 916-323-3400Date Made Active in Reports: 01/18/2017Last EDR Contact: 05/02/2017Number of Days to Update: 78Next Scheduled EDR Contact: 08/14/2017Data Release Frequency: Quarterly

State- and tribal - equivalent CERCLIS

ENVIROSTOR: EnviroStor Database

The Department of Toxic Substances Control's (DTSC's) Site Mitigation and Brownfields Reuse Program's (SMBRP's) EnviroStor database identifes sites that have known contamination or sites for which there may be reasons to investigate further. The database includes the following site types: Federal Superfund sites (National Priorities List (NPL)); State Response, including Military Facilities and State Superfund; Voluntary Cleanup; and School sites. EnviroStor provides similar information to the information that was available in CalSites, and provides additional site information, including, but not limited to, identification of formerly-contaminated properties that have been released for reuse, properties where environmental deed restrictions have been recorded to prevent inappropriate land uses, and risk characterization information that is used to assess potential impacts to public health and the environment at contaminated sites.

Date of Government Version: 10/31/2016 Date Data Arrived at EDR: 11/01/2016 Date Made Active in Reports: 01/18/2017 Number of Days to Update: 78 Source: Department of Toxic Substances Control Telephone: 916-323-3400 Last EDR Contact: 05/02/2017 Next Scheduled EDR Contact: 08/14/2017 Data Release Frequency: Quarterly

State and tribal landfill and/or solid waste disposal site lists

SWF/LF (SWIS): Solid Waste Information System

Active, Closed and Inactive Landfills. SWF/LF records typically contain an inventory of solid waste disposal facilities or landfills. These may be active or i nactive facilities or open dumps that failed to meet RCRA Section 4004 criteria for solid waste landfills or disposal sites.

Date of Government Version: 02/13/2017 Date Data Arrived at EDR: 02/15/2017 Date Made Active in Reports: 05/02/2017 Number of Days to Update: 76 Source: Department of Resources Recycling and Recovery Telephone: 916-341-6320 Last EDR Contact: 05/17/2017 Next Scheduled EDR Contact: 08/28/2017 Data Release Frequency: Quarterly

State and tribal leaking storage tank lists

LUST: Leaking Underground Fuel Tank Report (GEOTRACKER) Leaking Underground Storage Tank (LUST) Sites included in GeoTracker. GeoTracker is the Water Boards data management system for sites that impact, or have the potential to impact, water quality in California, with emphasis on groundwater.

system for sites that impact, or have the poter	itial to impact, water quality in California, with emphasis on groundwater.	
Date of Government Version: 03/13/2017 Date Data Arrived at EDR: 03/14/2017 Date Made Active in Reports: 05/02/2017 Number of Days to Update: 49	Source: State Water Resources Control Board Telephone: see region list Last EDR Contact: 03/14/2017 Next Scheduled EDR Contact: 06/26/2017 Data Release Frequency: Quarterly	
LUST REG 3: Leaking Underground Storage Tank Leaking Underground Storage Tank locations	Database . Monterey, San Benito, San Luis Obispo, Santa Barbara, Santa Cruz counties.	
Date of Government Version: 05/19/2003 Date Data Arrived at EDR: 05/19/2003 Date Made Active in Reports: 06/02/2003 Number of Days to Update: 14	Source: California Regional Water Quality Control Board Central Coast Region (3) Telephone: 805-542-4786 Last EDR Contact: 07/18/2011 Next Scheduled EDR Contact: 10/31/2011 Data Release Frequency: No Update Planned	
LUST REG 9: Leaking Underground Storage Tank Orange, Riverside, San Diego counties. For n Control Board's LUST database.	Report nore current information, please refer to the State Water Resources	
Date of Government Version: 03/01/2001 Date Data Arrived at EDR: 04/23/2001 Date Made Active in Reports: 05/21/2001 Number of Days to Update: 28	Source: California Regional Water Quality Control Board San Diego Region (9) Telephone: 858-637-5595 Last EDR Contact: 09/26/2011 Next Scheduled EDR Contact: 01/09/2012 Data Release Frequency: No Update Planned	
LUST REG 8: Leaking Underground Storage Tank California Regional Water Quality Control Boa to the State Water Resources Control Board's	ard Santa Ana Region (8). For more current information, please refer	
Date of Government Version: 02/14/2005 Date Data Arrived at EDR: 02/15/2005 Date Made Active in Reports: 03/28/2005 Number of Days to Update: 41	Source: California Regional Water Quality Control Board Santa Ana Region (8) Telephone: 909-782-4496 Last EDR Contact: 08/15/2011 Next Scheduled EDR Contact: 11/28/2011 Data Release Frequency: Varies	
LUST REG 7: Leaking Underground Storage Tank Case Listing Leaking Underground Storage Tank locations. Imperial, Riverside, San Diego, Santa Barbara counties.		
Date of Government Version: 02/26/2004 Date Data Arrived at EDR: 02/26/2004 Date Made Active in Reports: 03/24/2004 Number of Days to Update: 27	Source: California Regional Water Quality Control Board Colorado River Basin Region (7) Telephone: 760-776-8943 Last EDR Contact: 08/01/2011 Next Scheduled EDR Contact: 11/14/2011 Data Release Frequency: No Update Planned	
LUST REG 6V: Leaking Underground Storage Tan Leaking Underground Storage Tank locations	k Case Listing . Inyo, Kern, Los Angeles, Mono, San Bernardino counties.	
Date of Government Version: 06/07/2005 Date Data Arrived at EDR: 06/07/2005 Date Made Active in Reports: 06/29/2005 Number of Days to Update: 22	Source: California Regional Water Quality Control Board Victorville Branch Office (6) Telephone: 760-241-7365 Last EDR Contact: 09/12/2011 Next Scheduled EDR Contact: 12/26/2011 Data Release Frequency: No Update Planned	
LUST REG 6L: Leaking Underground Storage Tan	k Case Listing	

For more current information, please refer to the State Water Resources Control Board's LUST database.

Date of Government Version: 09/09/2003 Date Data Arrived at EDR: 09/10/2003 Date Made Active in Reports: 10/07/2003 Number of Days to Update: 27	Source: California Regional Water Quality Control Board Lahontan Region (6) Telephone: 530-542-5572 Last EDR Contact: 09/12/2011 Next Scheduled EDR Contact: 12/26/2011 Data Release Frequency: No Update Planned	
Dorado, Fresno, Glenn, Kern, Kings, Lake, La	Database . Alameda, Alpine, Amador, Butte, Colusa, Contra Costa, Calveras, El Issen, Madera, Mariposa, Merced, Modoc, Napa, Nevada, Placer, Plumas, tanislaus, Sutter, Tehama, Tulare, Tuolumne, Yolo, Yuba counties.	
Date of Government Version: 07/01/2008 Date Data Arrived at EDR: 07/22/2008 Date Made Active in Reports: 07/31/2008 Number of Days to Update: 9	Source: California Regional Water Quality Control Board Central Valley Region (5) Telephone: 916-464-4834 Last EDR Contact: 07/01/2011 Next Scheduled EDR Contact: 10/17/2011 Data Release Frequency: No Update Planned	
LUST REG 4: Underground Storage Tank Leak Lis Los Angeles, Ventura counties. For more curr Board's LUST database.	t ent information, please refer to the State Water Resources Control	
Date of Government Version: 09/07/2004 Date Data Arrived at EDR: 09/07/2004 Date Made Active in Reports: 10/12/2004 Number of Days to Update: 35	Source: California Regional Water Quality Control Board Los Angeles Region (4) Telephone: 213-576-6710 Last EDR Contact: 09/06/2011 Next Scheduled EDR Contact: 12/19/2011 Data Release Frequency: No Update Planned	
LUST REG 2: Fuel Leak List Leaking Underground Storage Tank locations Clara, Solano, Sonoma counties.	. Alameda, Contra Costa, Marin, Napa, San Francisco, San Mateo, Santa	
Date of Government Version: 09/30/2004 Date Data Arrived at EDR: 10/20/2004 Date Made Active in Reports: 11/19/2004 Number of Days to Update: 30	Source: California Regional Water Quality Control Board San Francisco Bay Region (2) Telephone: 510-622-2433 Last EDR Contact: 09/19/2011 Next Scheduled EDR Contact: 01/02/2012 Data Release Frequency: Quarterly	
LUST REG 1: Active Toxic Site Investigation Del Norte, Humboldt, Lake, Mendocino, Modo please refer to the State Water Resources Co	c, Siskiyou, Sonoma, Trinity counties. For more current information, ntrol Board's LUST database.	
Date of Government Version: 02/01/2001 Date Data Arrived at EDR: 02/28/2001 Date Made Active in Reports: 03/29/2001 Number of Days to Update: 29	Source: California Regional Water Quality Control Board North Coast (1) Telephone: 707-570-3769 Last EDR Contact: 08/01/2011 Next Scheduled EDR Contact: 11/14/2011 Data Release Frequency: No Update Planned	
INDIAN LUST R1: Leaking Underground Storage Tanks on Indian Land A listing of leaking underground storage tank locations on Indian Land.		
Date of Government Version: 11/14/2016 Date Data Arrived at EDR: 01/26/2017 Date Made Active in Reports: 05/05/2017 Number of Days to Update: 99	Source: EPA Region 1 Telephone: 617-918-1313 Last EDR Contact: 04/28/2017 Next Scheduled EDR Contact: 08/07/2017 Data Release Frequency: Varies	

INDIAN LUST R4: Leaking Underground Storage Tanks on Indian Land LUSTs on Indian land in Florida, Mississippi and North Carolina.

	Date of Government Version: 10/14/2016 Date Data Arrived at EDR: 01/27/2017 Date Made Active in Reports: 05/05/2017 Number of Days to Update: 98	Source: EPA Region 4 Telephone: 404-562-8677 Last EDR Contact: 04/28/2017 Next Scheduled EDR Contact: 08/07/2017 Data Release Frequency: Semi-Annually
INDIAN LUST R6: Leaking Underground Storage Tanks on Indian Land LUSTs on Indian land in New Mexico and Oklahoma.		
	Date of Government Version: 10/01/2016 Date Data Arrived at EDR: 01/26/2017 Date Made Active in Reports: 05/05/2017 Number of Days to Update: 99	Source: EPA Region 6 Telephone: 214-665-6597 Last EDR Contact: 04/28/2017 Next Scheduled EDR Contact: 08/07/2017 Data Release Frequency: Varies
INDIAN LUST R7: Leaking Underground Storage Tanks on Indian Land LUSTs on Indian land in Iowa, Kansas, and Nebraska		
	Date of Government Version: 09/01/2016 Date Data Arrived at EDR: 01/26/2017 Date Made Active in Reports: 05/05/2017 Number of Days to Update: 99	Source: EPA Region 7 Telephone: 913-551-7003 Last EDR Contact: 04/28/2017 Next Scheduled EDR Contact: 08/07/2017 Data Release Frequency: Varies
INDIAN LUST R8: Leaking Underground Storage Tanks on Indian Land LUSTs on Indian land in Colorado, Montana, North Dakota, South Dakota, Utah and Wyoming.		
	Date of Government Version: 10/17/2016 Date Data Arrived at EDR: 01/26/2017 Date Made Active in Reports: 05/05/2017 Number of Days to Update: 99	Source: EPA Region 8 Telephone: 303-312-6271 Last EDR Contact: 04/28/2017 Next Scheduled EDR Contact: 08/07/2017 Data Release Frequency: Quarterly
INDIAN LUST R9: Leaking Underground Storage Tanks on Indian Land LUSTs on Indian land in Arizona, California, New Mexico and Nevada		
	Date of Government Version: 10/06/2016 Date Data Arrived at EDR: 01/26/2017 Date Made Active in Reports: 05/05/2017 Number of Days to Update: 99	Source: Environmental Protection Agency Telephone: 415-972-3372 Last EDR Contact: 04/28/2017 Next Scheduled EDR Contact: 08/07/2017 Data Release Frequency: Quarterly
INDIAN LUST R10: Leaking Underground Storage Tanks on Indian Land LUSTs on Indian land in Alaska, Idaho, Oregon and Washington.		
	Date of Government Version: 10/07/2016 Date Data Arrived at EDR: 01/26/2017 Date Made Active in Reports: 05/05/2017 Number of Days to Update: 99	Source: EPA Region 10 Telephone: 206-553-2857 Last EDR Contact: 04/28/2017 Next Scheduled EDR Contact: 08/07/2017 Data Release Frequency: Quarterly
	INDIAN LUST R5: Leaking Underground Storage Ta Leaking underground storage tanks located on	inks on Indian Land Indian Land in Michigan, Minnesota and Wisconsin.
	Date of Government Version: 11/14/2016 Date Data Arrived at EDR: 01/26/2017 Date Made Active in Reports: 05/05/2017 Number of Days to Update: 99	Source: EPA, Region 5 Telephone: 312-886-7439 Last EDR Contact: 04/28/2017 Next Scheduled EDR Contact: 08/07/2017 Data Release Ergurancy: Varios

Data Release Frequency: Varies

SLIC: Statewide SLIC Cases (GEOTRACKER)

Cleanup Program Sites (CPS; also known as Site Cleanups [SC] and formerly known as Spills, Leaks, Investigations, and Cleanups [SLIC] sites) included in GeoTracker. GeoTracker is the Water Boards data management system for sites that impact, or have the potential to impact, water quality in California, with emphasis on groundwater.

sites that impact, of have the potential	to impact, water quality in Gamornia, with emphasis on groundwater.
Date of Government Version: 03/13/20 Date Data Arrived at EDR: 03/14/2017 Date Made Active in Reports: 05/02/20 Number of Days to Update: 49	Telephone: 866-480-1028
SLIC REG 1: Active Toxic Site Investigation The SLIC (Spills, Leaks, Investigations from spills, leaks, and similar discharg	s and Cleanup) program is designed to protect and restore water quality
Date of Government Version: 04/03/20 Date Data Arrived at EDR: 04/07/2003 Date Made Active in Reports: 04/25/20 Number of Days to Update: 18	Telephone: 707-576-2220
SLIC REG 2: Spills, Leaks, Investigation & Cleanup Cost Recovery Listing The SLIC (Spills, Leaks, Investigations and Cleanup) program is designed to protect and restore water quality from spills, leaks, and similar discharges.	
Date of Government Version: 09/30/20 Date Data Arrived at EDR: 10/20/2004 Date Made Active in Reports: 11/19/20 Number of Days to Update: 30	Telephone: 510-286-0457
SLIC REG 3: Spills, Leaks, Investigation & Cleanup Cost Recovery Listing The SLIC (Spills, Leaks, Investigations and Cleanup) program is designed to protect and restore water quality from spills, leaks, and similar discharges.	
Date of Government Version: 05/18/20 Date Data Arrived at EDR: 05/18/2006 Date Made Active in Reports: 06/15/20 Number of Days to Update: 28	Telephone: 805-549-3147
SLIC REG 4: Spills, Leaks, Investigation & Cleanup Cost Recovery Listing The SLIC (Spills, Leaks, Investigations and Cleanup) program is designed to protect and restore water quality from spills, leaks, and similar discharges.	
Date of Government Version: 11/17/20 Date Data Arrived at EDR: 11/18/2004 Date Made Active in Reports: 01/04/20 Number of Days to Update: 47	Telephone: 213-576-6600
SLIC REG 5: Spills, Leaks, Investigation & Cleanup Cost Recovery Listing The SLIC (Spills, Leaks, Investigations and Cleanup) program is designed to protect and restore water quality from spills, leaks, and similar discharges.	
Date of Government Version: 04/01/20 Date Data Arrived at EDR: 04/05/2005 Date Made Active in Reports: 04/21/20 Number of Days to Update: 16	Telephone: 916-464-3291

SLIC REG 6V: Spills, Leaks, Investigation & Clear The SLIC (Spills, Leaks, Investigations and C from spills, leaks, and similar discharges.	nup Cost Recovery Listing Cleanup) program is designed to protect and restore water quality
Date of Government Version: 05/24/2005 Date Data Arrived at EDR: 05/25/2005 Date Made Active in Reports: 06/16/2005 Number of Days to Update: 22	Source: Regional Water Quality Control Board, Victorville Branch Telephone: 619-241-6583 Last EDR Contact: 08/15/2011 Next Scheduled EDR Contact: 11/28/2011 Data Release Frequency: Semi-Annually
SLIC REG 6L: SLIC Sites The SLIC (Spills, Leaks, Investigations and C from spills, leaks, and similar discharges.	Cleanup) program is designed to protect and restore water quality
Date of Government Version: 09/07/2004 Date Data Arrived at EDR: 09/07/2004 Date Made Active in Reports: 10/12/2004 Number of Days to Update: 35	Source: California Regional Water Quality Control Board, Lahontan Region Telephone: 530-542-5574 Last EDR Contact: 08/15/2011 Next Scheduled EDR Contact: 11/28/2011 Data Release Frequency: No Update Planned
SLIC REG 7: SLIC List The SLIC (Spills, Leaks, Investigations and C from spills, leaks, and similar discharges.	Cleanup) program is designed to protect and restore water quality
Date of Government Version: 11/24/2004 Date Data Arrived at EDR: 11/29/2004 Date Made Active in Reports: 01/04/2005 Number of Days to Update: 36	Source: California Regional Quality Control Board, Colorado River Basin Region Telephone: 760-346-7491 Last EDR Contact: 08/01/2011 Next Scheduled EDR Contact: 11/14/2011 Data Release Frequency: No Update Planned
SLIC REG 8: Spills, Leaks, Investigation & Cleanup Cost Recovery Listing The SLIC (Spills, Leaks, Investigations and Cleanup) program is designed to protect and restore water quality from spills, leaks, and similar discharges.	
Date of Government Version: 04/03/2008 Date Data Arrived at EDR: 04/03/2008 Date Made Active in Reports: 04/14/2008 Number of Days to Update: 11	Source: California Region Water Quality Control Board Santa Ana Region (8) Telephone: 951-782-3298 Last EDR Contact: 09/12/2011 Next Scheduled EDR Contact: 12/26/2011 Data Release Frequency: Semi-Annually
SLIC REG 9: Spills, Leaks, Investigation & Cleanu The SLIC (Spills, Leaks, Investigations and C from spills, leaks, and similar discharges.	up Cost Recovery Listing Cleanup) program is designed to protect and restore water quality
Date of Government Version: 09/10/2007 Date Data Arrived at EDR: 09/11/2007 Date Made Active in Reports: 09/28/2007 Number of Days to Update: 17	Source: California Regional Water Quality Control Board San Diego Region (9) Telephone: 858-467-2980 Last EDR Contact: 08/08/2011 Next Scheduled EDR Contact: 11/21/2011 Data Release Frequency: Annually
State and tribal registered storage tank lists	
FEMA UST: Underground Storage Tank Listing A listing of all FEMA owned underground sto	rage tanks.
Date of Government Version: 01/01/2010	Source: FEMA

Date of Government Version: 01/01/2010	Source: FEMA
Date Data Arrived at EDR: 02/16/2010	Telephone: 202-646-5797
Date Made Active in Reports: 04/12/2010	Last EDR Contact: 04/11/2017
Number of Days to Update: 55	Next Scheduled EDR Contact: 07/24/2017
	Data Release Frequency: Varies

UST: Active UST Facilities		
Active UST facilities gathered from the local regulatory agencies		
Date of Government Version: 03/12/2017 Date Data Arrived at EDR: 03/16/2017 Date Made Active in Reports: 05/12/2017 Number of Days to Update: 57	Source: SWRCB Telephone: 916-341-5851 Last EDR Contact: 03/16/2017 Next Scheduled EDR Contact: 06/26/2017 Data Release Frequency: Semi-Annually	
AST: Aboveground Petroleum Storage Tank Facilities A listing of aboveground storage tank petroleum storage tank locations.		
Date of Government Version: 07/06/2016 Date Data Arrived at EDR: 07/12/2016 Date Made Active in Reports: 09/19/2016 Number of Days to Update: 69	Source: California Environmental Protection Agency Telephone: 916-327-5092 Last EDR Contact: 03/24/2017 Next Scheduled EDR Contact: 07/10/2017 Data Release Frequency: Quarterly	
INDIAN UST R5: Underground Storage Tanks on Indian Land The Indian Underground Storage Tank (UST) database provides information about underground storage tanks on Indian land in EPA Region 5 (Michigan, Minnesota and Wisconsin and Tribal Nations).		
Date of Government Version: 01/14/2017 Date Data Arrived at EDR: 01/26/2017 Date Made Active in Reports: 05/05/2017 Number of Days to Update: 99	Source: EPA Region 5 Telephone: 312-886-6136 Last EDR Contact: 04/28/2017 Next Scheduled EDR Contact: 08/07/2017 Data Release Frequency: Varies	
INDIAN UST R10: Underground Storage Tanks on Indian Land The Indian Underground Storage Tank (UST) database provides information about underground storage tanks on India land in EPA Region 10 (Alaska, Idaho, Oregon, Washington, and Tribal Nations).		
Date of Government Version: 10/07/2016 Date Data Arrived at EDR: 01/26/2017 Date Made Active in Reports: 05/05/2017 Number of Days to Update: 99	Source: EPA Region 10 Telephone: 206-553-2857 Last EDR Contact: 04/28/2017 Next Scheduled EDR Contact: 08/07/2017 Data Release Frequency: Quarterly	
INDIAN UST R9: Underground Storage Tanks on Indian Land The Indian Underground Storage Tank (UST) database provides information about underground storage tanks on Indian land in EPA Region 9 (Arizona, California, Hawaii, Nevada, the Pacific Islands, and Tribal Nations).		
Date of Government Version: 10/06/2016 Date Data Arrived at EDR: 01/26/2017 Date Made Active in Reports: 05/05/2017 Number of Days to Update: 99	Source: EPA Region 9 Telephone: 415-972-3368 Last EDR Contact: 04/28/2017 Next Scheduled EDR Contact: 08/07/2017 Data Release Frequency: Quarterly	
INDIAN UST R8: Underground Storage Tanks on Indian Land The Indian Underground Storage Tank (UST) database provides information about underground storage tanks on Indian land in EPA Region 8 (Colorado, Montana, North Dakota, South Dakota, Utah, Wyoming and 27 Tribal Nations).		
Date of Government Version: 10/17/2016 Date Data Arrived at EDR: 01/26/2017 Date Made Active in Reports: 05/05/2017 Number of Days to Update: 99	Source: EPA Region 8 Telephone: 303-312-6137 Last EDR Contact: 04/28/2017 Next Scheduled EDR Contact: 08/07/2017 Data Release Frequency: Quarterly	
INDIAN UST R1: Underground Storage Tanks on Indian Land The Indian Underground Storage Tank (UST) database provides information about underground storage tanks on Indian land in EPA Region 1 (Connecticut, Maine, Massachusetts, New Hampshire, Rhode Island, Vermont and ten Tribal Nations).		

Date of Government Version: 11/14/2016	
Date Data Arrived at EDR: 01/26/2017	
Date Made Active in Reports: 05/05/2017	
Number of Days to Update: 99	

Source: EPA, Region 1 Telephone: 617-918-1313 Last EDR Contact: 04/28/2017 Next Scheduled EDR Contact: 08/07/2017 Data Release Frequency: Varies

INDIAN UST R4: Underground Storage Tanks on Indian Land

The Indian Underground Storage Tank (UST) database provides information about underground storage tanks on Indian land in EPA Region 4 (Alabama, Florida, Georgia, Kentucky, Mississippi, North Carolina, South Carolina, Tennessee and Tribal Nations)

Date of Government Version: 10/14/2016 Date Data Arrived at EDR: 01/27/2017 Date Made Active in Reports: 05/05/2017 Number of Days to Update: 98 Source: EPA Region 4 Telephone: 404-562-9424 Last EDR Contact: 04/28/2017 Next Scheduled EDR Contact: 08/07/2017 Data Release Frequency: Semi-Annually

INDIAN UST R6: Underground Storage Tanks on Indian Land

The Indian Underground Storage Tank (UST) database provides information about underground storage tanks on Indian land in EPA Region 6 (Louisiana, Arkansas, Oklahoma, New Mexico, Texas and 65 Tribes).

Date of Government Version: 10/01/2016	Source: EPA Region 6
Date Data Arrived at EDR: 01/26/2017	Telephone: 214-665-7591
Date Made Active in Reports: 05/05/2017	Last EDR Contact: 04/28/2017
Number of Days to Update: 99	Next Scheduled EDR Contact: 08/07/2017
	Data Release Frequency: Semi-Annually

INDIAN UST R7: Underground Storage Tanks on Indian Land

The Indian Underground Storage Tank (UST) database provides information about underground storage tanks on Indian land in EPA Region 7 (Iowa, Kansas, Missouri, Nebraska, and 9 Tribal Nations).

Date of Government Version: 09/01/2016 Date Data Arrived at EDR: 01/26/2017 Date Made Active in Reports: 05/05/2017 Number of Days to Update: 99 Source: EPA Region 7 Telephone: 913-551-7003 Last EDR Contact: 04/28/2017 Next Scheduled EDR Contact: 08/07/2017 Data Release Frequency: Varies

State and tribal voluntary cleanup sites

INDIAN VCP R7: Voluntary Cleanup Priority Lisitng A listing of voluntary cleanup priority sites located on Indian Land located in Region 7.

Date of Government Version: 03/20/2008 Date Data Arrived at EDR: 04/22/2008	Source: EPA, Region 7 Telephone: 913-551-7365
Date Made Active in Reports: 05/19/2008	Last EDR Contact: 04/20/2009
Number of Days to Update: 27	Next Scheduled EDR Contact: 07/20/2009 Data Release Frequency: Varies

VCP: Voluntary Cleanup Program Properties

Contains low threat level properties with either confirmed or unconfirmed releases and the project proponents have request that DTSC oversee investigation and/or cleanup activities and have agreed to provide coverage for DTSC's costs.

Date of Government Version: 10/31/2016 Date Data Arrived at EDR: 11/01/2016 Date Made Active in Reports: 01/18/2017 Number of Days to Update: 78 Source: Department of Toxic Substances Control Telephone: 916-323-3400 Last EDR Contact: 05/02/2017 Next Scheduled EDR Contact: 08/14/2017 Data Release Frequency: Quarterly

INDIAN VCP R1: Voluntary Cleanup Priority Listing

A listing of voluntary cleanup priority sites located on Indian Land located in Region 1.

Date of Government Version: 07/27/2015 Date Data Arrived at EDR: 09/29/2015 Date Made Active in Reports: 02/18/2016 Number of Days to Update: 142 Source: EPA, Region 1 Telephone: 617-918-1102 Last EDR Contact: 03/27/2017 Next Scheduled EDR Contact: 07/10/2017 Data Release Frequency: Varies

State and tribal Brownfields sites

BROWNFIELDS: Considered Brownfieds Sites Listing

A listing of sites the SWRCB considers to be Brownfields since these are sites have come to them through the MOA Process.

Date of Government Version: 01/03/2017 Date Data Arrived at EDR: 01/04/2017 Date Made Active in Reports: 03/02/2017 Number of Days to Update: 57 Source: State Water Resources Control Board Telephone: 916-323-7905 Last EDR Contact: 03/29/2017 Next Scheduled EDR Contact: 07/10/2017 Data Release Frequency: Varies

ADDITIONAL ENVIRONMENTAL RECORDS

Local Brownfield lists

US BROWNFIELDS: A Listing of Brownfields Sites

Brownfields are real property, the expansion, redevelopment, or reuse of which may be complicated by the presence or potential presence of a hazardous substance, pollutant, or contaminant. Cleaning up and reinvesting in these properties takes development pressures off of undeveloped, open land, and both improves and protects the environment. Assessment, Cleanup and Redevelopment Exchange System (ACRES) stores information reported by EPA Brownfields grant recipients on brownfields properties assessed or cleaned up with grant funding as well as information on Targeted Brownfields Assessments performed by EPA Regions. A listing of ACRES Brownfield sites is obtained from Cleanups in My Community. Cleanups in My Community provides information on Brownfields properties for which information is reported back to EPA, as well as areas served by Brownfields grant programs.

Date of Government Version: 03/02/2017 Date Data Arrived at EDR: 03/02/2017 Date Made Active in Reports: 04/07/2017 Number of Days to Update: 36 Source: Environmental Protection Agency Telephone: 202-566-2777 Last EDR Contact: 03/02/2017 Next Scheduled EDR Contact: 07/03/2017 Data Release Frequency: Semi-Annually

Local Lists of Landfill / Solid Waste Disposal Sites

WMUDS/SWAT: Waste Management Unit Database

Waste Management Unit Database System. WMUDS is used by the State Water Resources Control Board staff and the Regional Water Quality Control Boards for program tracking and inventory of waste management units. WMUDS is composed of the following databases: Facility Information, Scheduled Inspections Information, Waste Management Unit Information, SWAT Program Information, SWAT Report Summary Information, SWAT Report Summary Data, Chapter 15 (formerly Subchapter 15) Information, Chapter 15 Monitoring Parameters, TPCA Program Information, RCRA Program Information, Closure Information, and Interested Parties Information.

Date of Government Version: 04/01/2000
Date Data Arrived at EDR: 04/10/2000
Date Made Active in Reports: 05/10/2000
Number of Days to Update: 30

Source: State Water Resources Control Board Telephone: 916-227-4448 Last EDR Contact: 05/05/2017 Next Scheduled EDR Contact: 08/21/2017 Data Release Frequency: No Update Planned

SWRCY: Recycler Database

A listing of recycling facilities in California.

Date of Government Version: 03/13/2017 Date Data Arrived at EDR: 03/14/2017 Date Made Active in Reports: 05/03/2017 Number of Days to Update: 50	Source: Department of Conservation Telephone: 916-323-3836 Last EDR Contact: 03/14/2017 Next Scheduled EDR Contact: 06/26/2017 Data Release Frequency: Quarterly	
HAULERS: Registered Waste Tire Haulers Listing A listing of registered waste tire haulers.		
Date of Government Version: 08/25/2016 Date Data Arrived at EDR: 08/26/2016 Date Made Active in Reports: 10/14/2016 Number of Days to Update: 49	Source: Integrated Waste Management Board Telephone: 916-341-6422 Last EDR Contact: 05/15/2017 Next Scheduled EDR Contact: 08/28/2017 Data Release Frequency: Varies	
INDIAN ODI: Report on the Status of Open Dumps on Indian Lands Location of open dumps on Indian land.		
Date of Government Version: 12/31/1998 Date Data Arrived at EDR: 12/03/2007 Date Made Active in Reports: 01/24/2008 Number of Days to Update: 52	Source: Environmental Protection Agency Telephone: 703-308-8245 Last EDR Contact: 05/01/2017 Next Scheduled EDR Contact: 08/14/2017 Data Release Frequency: Varies	
ODI: Open Dump Inventory An open dump is defined as a disposal facility Subtitle D Criteria.	that does not comply with one or more of the Part 257 or Part 258	
Date of Government Version: 06/30/1985 Date Data Arrived at EDR: 08/09/2004 Date Made Active in Reports: 09/17/2004 Number of Days to Update: 39	Source: Environmental Protection Agency Telephone: 800-424-9346 Last EDR Contact: 06/09/2004 Next Scheduled EDR Contact: N/A Data Release Frequency: No Update Planned	
DEBRIS REGION 9: Torres Martinez Reservation Illegal Dump Site Locations A listing of illegal dump sites location on the Torres Martinez Indian Reservation located in eastern Riverside County and northern Imperial County, California.		
Date of Government Version: 01/12/2009 Date Data Arrived at EDR: 05/07/2009 Date Made Active in Reports: 09/21/2009 Number of Days to Update: 137	Source: EPA, Region 9 Telephone: 415-947-4219 Last EDR Contact: 04/24/2017 Next Scheduled EDR Contact: 08/07/2017 Data Release Frequency: No Update Planned	
IHS OPEN DUMPS: Open Dumps on Indian Land A listing of all open dumps located on Indian L	and in the United States.	
Date of Government Version: 04/01/2014 Date Data Arrived at EDR: 08/06/2014 Date Made Active in Reports: 01/29/2015 Number of Days to Update: 176	Source: Department of Health & Human Serivces, Indian Health Service Telephone: 301-443-1452 Last EDR Contact: 05/05/2017 Next Scheduled EDR Contact: 08/14/2017 Data Release Frequency: Varies	
Least Lists of Herendeus words / Oswtowingtod	Sites	

Local Lists of Hazardous waste / Contaminated Sites

US HIST CDL: National Clandestine Laboratory Register

A listing of clandestine drug lab locations that have been removed from the DEAs National Clandestine Laboratory Register.

Date of Government Version: 09/30/2016 Date Data Arrived at EDR: 01/05/2017 Date Made Active in Reports: 02/10/2017 Number of Days to Update: 36 Source: Drug Enforcement Administration Telephone: 202-307-1000 Last EDR Contact: 02/28/2017 Next Scheduled EDR Contact: 06/12/2017 Data Release Frequency: No Update Planned

HIST CAL-SITES: Calsites Database

The Calsites database contains potential or confirmed hazardous substance release properties. In 1996, California EPA reevaluated and significantly reduced the number of sites in the Calsites database. No longer updated by the state agency. It has been replaced by ENVIROSTOR.

Date of Government Version: 08/08/2005 Date Data Arrived at EDR: 08/03/2006 Date Made Active in Reports: 08/24/2006 Number of Days to Update: 21 Source: Department of Toxic Substance Control Telephone: 916-323-3400 Last EDR Contact: 02/23/2009 Next Scheduled EDR Contact: 05/25/2009 Data Release Frequency: No Update Planned

SCH: School Property Evaluation Program

This category contains proposed and existing school sites that are being evaluated by DTSC for possible hazardous materials contamination. In some cases, these properties may be listed in the CalSites category depending on the level of threat to public health and safety or the environment they pose.

Date of Government Version: 10/31/2016	Source: Department of Toxic Substances Control
Date Data Arrived at EDR: 11/01/2016	Telephone: 916-323-3400
Date Made Active in Reports: 01/18/2017	Last EDR Contact: 05/02/2017
Number of Days to Update: 78	Next Scheduled EDR Contact: 08/14/2017
	Data Release Frequency: Quarterly

CDL: Clandestine Drug Labs

A listing of drug lab locations. Listing of a location in this database does not indicate that any illegal drug lab materials were or were not present there, and does not constitute a determination that the location either requires or does not require additional cleanup work.

Date of Government Version: 12/31/2016	Source: Department of Toxic Substances Control
Date Data Arrived at EDR: 03/17/2017	Telephone: 916-255-6504
Date Made Active in Reports: 05/10/2017	Last EDR Contact: 04/10/2017
Number of Days to Update: 54	Next Scheduled EDR Contact: 07/24/2017
	Data Release Frequency: Varies

TOXIC PITS: Toxic Pits Cleanup Act Sites

Toxic PITS Cleanup Act Sites. TOXIC PITS identifies sites suspected of containing hazardous substances where cleanup has not yet been completed.

Date of Government Version: 07/01/1995	Source: State Water Resources Control Board
Date Data Arrived at EDR: 08/30/1995	Telephone: 916-227-4364
Date Made Active in Reports: 09/26/1995	Last EDR Contact: 01/26/2009
Number of Days to Update: 27	Next Scheduled EDR Contact: 04/27/2009
	Data Release Frequency: No Update Planned

US CDL: Clandestine Drug Labs

A listing of clandestine drug lab locations. The U.S. Department of Justice ("the Department") provides this web site as a public service. It contains addresses of some locations where law enforcement agencies reported they found chemicals or other items that indicated the presence of either clandestine drug laboratories or dumpsites. In most cases, the source of the entries is not the Department, and the Department has not verified the entry and does not guarantee its accuracy. Members of the public must verify the accuracy of all entries by, for example, contacting local law enforcement and local health departments.

Date of Government Version: 09/30/2016 Date Data Arrived at EDR: 12/05/2016 Date Made Active in Reports: 02/10/2017 Number of Days to Update: 67 Source: Drug Enforcement Administration Telephone: 202-307-1000 Last EDR Contact: 02/28/2017 Next Scheduled EDR Contact: 06/12/2017 Data Release Frequency: Quarterly

Local Lists of Registered Storage Tanks

SWEEPS UST: SWEEPS UST Listing

Statewide Environmental Evaluation and Planning System. This underground storage tank listing was updated and maintained by a company contacted by the SWRCB in the early 1990's. The listing is no longer updated or maintained. The local agency is the contact for more information on a site on the SWEEPS list.

	Date of Government Version: 06/01/1994 Date Data Arrived at EDR: 07/07/2005 Date Made Active in Reports: 08/11/2005 Number of Days to Update: 35	Source: State Water Resources Control Board Telephone: N/A Last EDR Contact: 06/03/2005 Next Scheduled EDR Contact: N/A Data Release Frequency: No Update Planned
UST MENDOCINO: Mendocino County UST Database A listing of underground storage tank locations in Mendocino County.		
	Date of Government Version: 12/01/2016 Date Data Arrived at EDR: 12/06/2016 Date Made Active in Reports: 01/10/2017 Number of Days to Update: 35	Source: Department of Public Health Telephone: 707-463-4466 Last EDR Contact: 02/27/2017 Next Scheduled EDR Contact: 06/12/2017 Data Release Frequency: Annually
HIST UST: Hazardous Substance Storage Container Database The Hazardous Substance Storage Container Database is a historical listing of UST sites. Refer to local/county source for current data.		
	Date of Government Version: 10/15/1990 Date Data Arrived at EDR: 01/25/1991 Date Made Active in Reports: 02/12/1991 Number of Days to Update: 18	Source: State Water Resources Control Board Telephone: 916-341-5851 Last EDR Contact: 07/26/2001 Next Scheduled EDR Contact: N/A

CA FID UST: Facility Inventory Database

The Facility Inventory Database (FID) contains a historical listing of active and inactive underground storage tank locations from the State Water Resource Control Board. Refer to local/county source for current data.

Date of Government Version: 10/31/1994	
Date Data Arrived at EDR: 09/05/1995	
Date Made Active in Reports: 09/29/1995	
Number of Days to Update: 24	

Source: California Environmental Protection Agency Telephone: 916-341-5851 Last EDR Contact: 12/28/1998 Next Scheduled EDR Contact: N/A Data Release Frequency: No Update Planned

Data Release Frequency: No Update Planned

Local Land Records

LIENS: Environmental Liens Listing

A listing of property locations with environmental liens for California where DTSC is a lien holder.

Date of Government Version: 03/06/2017 Date Data Arrived at EDR: 03/07/2017 Date Made Active in Reports: 04/21/2017 Number of Days to Update: 45 Source: Department of Toxic Substances Control Telephone: 916-323-3400 Last EDR Contact: 03/06/2017 Next Scheduled EDR Contact: 06/19/2017 Data Release Frequency: Varies

LIENS 2: CERCLA Lien Information

A Federal CERCLA ('Superfund') lien can exist by operation of law at any site or property at which EPA has spent Superfund monies. These monies are spent to investigate and address releases and threatened releases of contamination. CERCLIS provides information as to the identity of these sites and properties.

Date of Government Version: 02/18/2014 Date Data Arrived at EDR: 03/18/2014 Date Made Active in Reports: 04/24/2014 Number of Days to Update: 37 Source: Environmental Protection Agency Telephone: 202-564-6023 Last EDR Contact: 04/21/2017 Next Scheduled EDR Contact: 08/07/2017 Data Release Frequency: Varies

DEED: Deed Restriction Listing

Site Mitigation and Brownfields Reuse Program Facility Sites with Deed Restrictions & Hazardous Waste Management Program Facility Sites with Deed / Land Use Restriction. The DTSC Site Mitigation and Brownfields Reuse Program (SMBRP) list includes sites cleaned up under the program's oversight and generally does not include current or former hazardous waste facilities that required a hazardous waste facility permit. The list represents deed restrictions that are active. Some sites have multiple deed restrictions. The DTSC Hazardous Waste Management Program (HWMP) has developed a list of current or former hazardous waste facilities that have a recorded land use restriction at the local county recorder's office. The land use restrictions on this list were required by the DTSC HWMP as a result of the presence of hazardous substances that remain on site after the facility (or part of the facility) has been closed or cleaned up. The types of land use restriction include deed notice, deed restriction, or a land use restriction that binds current and future owners.

Date of Government Version: 12/06/2016 Date Data Arrived at EDR: 12/06/2016 Date Made Active in Reports: 01/20/2017 Number of Days to Update: 45 Source: DTSC and SWRCB Telephone: 916-323-3400 Last EDR Contact: 03/07/2017 Next Scheduled EDR Contact: 06/19/2017 Data Release Frequency: Semi-Annually

Records of Emergency Release Reports

HMIRS: Hazardous Materials Information Reporting System

Hazardous Materials Incident Report System. HMIRS contains hazardous material spill incidents reported to DOT.

Date of Government Version: 12/28/2016	Source: U.S. Department of Transportation
Date Data Arrived at EDR: 12/28/2016	Telephone: 202-366-4555
Date Made Active in Reports: 02/03/2017	Last EDR Contact: 03/29/2017
Number of Days to Update: 37	Next Scheduled EDR Contact: 07/10/2017
	Data Release Frequency: Annually

CHMIRS: California Hazardous Material Incident Report System

California Hazardous Material Incident Reporting System. CHMIRS contains information on reported hazardous material incidents (accidental releases or spills).

Date of Government Version: 12/06/2016 Date Data Arrived at EDR: 01/25/2017 Date Made Active in Reports: 05/10/2017 Number of Days to Update: 105 Source: Office of Emergency Services Telephone: 916-845-8400 Last EDR Contact: 04/28/2017 Next Scheduled EDR Contact: 08/07/2017 Data Release Frequency: Varies

LDS: Land Disposal Sites Listing (GEOTRACKER)

Land Disposal sites (Landfills) included in GeoTracker. GeoTracker is the Water Boards data management system for sites that impact, or have the potential to impact, water quality in California, with emphasis on groundwater.

Date of Government Version: 03/13/2017	Source: State Water Qualilty Control Board
Date Data Arrived at EDR: 03/14/2017	Telephone: 866-480-1028
Date Made Active in Reports: 05/02/2017	Last EDR Contact: 03/14/2017
Number of Days to Update: 49	Next Scheduled EDR Contact: 06/26/2017
	Data Release Frequency: Quarterly

MCS: Military Cleanup Sites Listing (GEOTRACKER)

Military sites (consisting of: Military UST sites; Military Privatized sites; and Military Cleanup sites [formerly known as DoD non UST]) included in GeoTracker. GeoTracker is the Water Boards data management system for sites that impact, or have the potential to impact, water quality in California, with emphasis on groundwater.

Date of Government Version: 03/13/2017 Date Data Arrived at EDR: 03/14/2017 Date Made Active in Reports: 05/02/2017 Number of Days to Update: 49 Source: State Water Resources Control Board Telephone: 866-480-1028 Last EDR Contact: 03/14/2017 Next Scheduled EDR Contact: 06/26/2017 Data Release Frequency: Quarterly

SPILLS 90: SPILLS90 data from FirstSearch

Spills 90 includes those spill and release records available exclusively from FirstSearch databases. Typically, they may include chemical, oil and/or hazardous substance spills recorded after 1990. Duplicate records that are already included in EDR incident and release records are not included in Spills 90.

Date of Government Version: 06/06/2012Source: FirstSearchDate Data Arrived at EDR: 01/03/2013Telephone: N/ADate Made Active in Reports: 02/22/2013Last EDR Contact: 01/03/2013Number of Days to Update: 50Next Scheduled EDR Contact: N/AData Release Frequency: No Update Planned

Other Ascertainable Records

RCRA NonGen / NLR: RCRA - Non Generators / No Longer Regulated

RCRAInfo is EPA's comprehensive information system, providing access to data supporting the Resource Conservation and Recovery Act (RCRA) of 1976 and the Hazardous and Solid Waste Amendments (HSWA) of 1984. The database includes selective information on sites which generate, transport, store, treat and/or dispose of hazardous waste as defined by the Resource Conservation and Recovery Act (RCRA). Non-Generators do not presently generate hazardous waste.

Date of Government Version: 12/12/2016 Date Data Arrived at EDR: 12/28/2016 Date Made Active in Reports: 02/10/2017 Number of Days to Update: 44 Source: Environmental Protection Agency Telephone: (415) 495-8895 Last EDR Contact: 05/02/2017 Next Scheduled EDR Contact: 04/10/2017 Data Release Frequency: Varies

FUDS: Formerly Used Defense Sites

The listing includes locations of Formerly Used Defense Sites properties where the US Army Corps of Engineers is actively working or will take necessary cleanup actions.

Date of Government Version: 01/31/2015 Date Data Arrived at EDR: 07/08/2015 Date Made Active in Reports: 10/13/2015 Number of Days to Update: 97 Source: U.S. Army Corps of Engineers Telephone: 202-528-4285 Last EDR Contact: 02/24/2017 Next Scheduled EDR Contact: 06/05/2017 Data Release Frequency: Varies

DOD: Department of Defense Sites

This data set consists of federally owned or administered lands, administered by the Department of Defense, that have any area equal to or greater than 640 acres of the United States, Puerto Rico, and the U.S. Virgin Islands.

Date of Government Version: 12/31/2005
Date Data Arrived at EDR: 11/10/2006
Date Made Active in Reports: 01/11/2007
Number of Days to Update: 62

Source: USGS Telephone: 888-275-8747 Last EDR Contact: 04/14/2017 Next Scheduled EDR Contact: 07/24/2017 Data Release Frequency: Semi-Annually

FEDLAND: Federal and Indian Lands

Federally and Indian administrated lands of the United States. Lands included are administrated by: Army Corps of Engineers, Bureau of Reclamation, National Wild and Scenic River, National Wildlife Refuge, Public Domain Land, Wilderness, Wilderness Study Area, Wildlife Management Area, Bureau of Indian Affairs, Bureau of Land Management, Department of Justice, Forest Service, Fish and Wildlife Service, National Park Service.

Date of Government Version: 12/31/2005
Date Data Arrived at EDR: 02/06/2006
Date Made Active in Reports: 01/11/2007
Number of Days to Update: 339

Source: U.S. Geological Survey Telephone: 888-275-8747 Last EDR Contact: 04/14/2017 Next Scheduled EDR Contact: 07/24/2017 Data Release Frequency: N/A

SCRD DRYCLEANERS: State Coalition for Remediation of Drycleaners Listing

The State Coalition for Remediation of Drycleaners was established in 1998, with support from the U.S. EPA Office of Superfund Remediation and Technology Innovation. It is comprised of representatives of states with established drycleaner remediation programs. Currently the member states are Alabama, Connecticut, Florida, Illinois, Kansas, Minnesota, Missouri, North Carolina, Oregon, South Carolina, Tennessee, Texas, and Wisconsin.

Date of Government Version: 01/01/2017 Date Data Arrived at EDR: 02/03/2017 Date Made Active in Reports: 04/07/2017 Number of Days to Update: 63 Source: Environmental Protection Agency Telephone: 615-532-8599 Last EDR Contact: 02/03/2017 Next Scheduled EDR Contact: 05/29/2017 Data Release Frequency: Varies

US FIN ASSUR: Financial Assurance Information

All owners and operators of facilities that treat, store, or dispose of hazardous waste are required to provide proof that they will have sufficient funds to pay for the clean up, closure, and post-closure care of their facilities.

Date of Government Version: 02/13/2017 Date Data Arrived at EDR: 02/15/2017 Date Made Active in Reports: 05/12/2017 Number of Days to Update: 86 Source: Environmental Protection Agency Telephone: 202-566-1917 Last EDR Contact: 05/17/2017 Next Scheduled EDR Contact: 08/28/2017 Data Release Frequency: Quarterly

EPA WATCH LIST: EPA WATCH LIST

EPA maintains a "Watch List" to facilitate dialogue between EPA, state and local environmental agencies on enforcement matters relating to facilities with alleged violations identified as either significant or high priority. Being on the Watch List does not mean that the facility has actually violated the law only that an investigation by EPA or a state or local environmental agency has led those organizations to allege that an unproven violation has in fact occurred. Being on the Watch List does not represent a higher level of concern regarding the alleged violations that were detected, but instead indicates cases requiring additional dialogue between EPA, state and local agencies - primarily because of the length of time the alleged violation has gone unaddressed or unresolved.

Date of Government Version: 08/30/2013 Date Data Arrived at EDR: 03/21/2014 Date Made Active in Reports: 06/17/2014 Number of Days to Update: 88 Source: Environmental Protection Agency Telephone: 617-520-3000 Last EDR Contact: 05/08/2017 Next Scheduled EDR Contact: 08/21/2017 Data Release Frequency: Quarterly

2020 COR ACTION: 2020 Corrective Action Program List

The EPA has set ambitious goals for the RCRA Corrective Action program by creating the 2020 Corrective Action Universe. This RCRA cleanup baseline includes facilities expected to need corrective action. The 2020 universe contains a wide variety of sites. Some properties are heavily contaminated while others were contaminated but have since been cleaned up. Still others have not been fully investigated yet, and may require little or no remediation. Inclusion in the 2020 Universe does not necessarily imply failure on the part of a facility to meet its RCRA obligations.

Date of Government Version: 04/22/2013 Date Data Arrived at EDR: 03/03/2015 Date Made Active in Reports: 03/09/2015 Number of Days to Update: 6 Source: Environmental Protection Agency Telephone: 703-308-4044 Last EDR Contact: 05/05/2017 Next Scheduled EDR Contact: 08/21/2017 Data Release Frequency: Varies

TSCA: Toxic Substances Control Act

Toxic Substances Control Act. TSCA identifies manufacturers and importers of chemical substances included on the TSCA Chemical Substance Inventory list. It includes data on the production volume of these substances by plant site.

Date of Government Version: 12/31/2012 Date Data Arrived at EDR: 01/15/2015 Date Made Active in Reports: 01/29/2015 Number of Days to Update: 14 Source: EPA Telephone: 202-260-5521 Last EDR Contact: 03/24/2017 Next Scheduled EDR Contact: 07/03/2017 Data Release Frequency: Every 4 Years

TRIS: Toxic Chemical Release Inventory System

Toxic Release Inventory System. TRIS identifies facilities which release toxic chemicals to the air, water and land in reportable quantities under SARA Title III Section 313.

Date of Government Version: 12/31/2014 Date Data Arrived at EDR: 11/24/2015 Date Made Active in Reports: 04/05/2016 Number of Days to Update: 133 Source: EPA Telephone: 202-566-0250 Last EDR Contact: 02/24/2017 Next Scheduled EDR Contact: 06/05/2017 Data Release Frequency: Annually

SSTS: Section 7 Tracking Systems

Section 7 of the Federal Insecticide, Fungicide and Rodenticide Act, as amended (92 Stat. 829) requires all registered pesticide-producing establishments to submit a report to the Environmental Protection Agency by March 1st each year. Each establishment must report the types and amounts of pesticides, active ingredients and devices being produced, and those having been produced and sold or distributed in the past year.

Date of Government Version: 12/31/2009 Date Data Arrived at EDR: 12/10/2010 Date Made Active in Reports: 02/25/2011 Number of Days to Update: 77

Source: EPA Telephone: 202-564-4203 Last EDR Contact: 04/26/2017 Next Scheduled EDR Contact: 08/07/2017 Data Release Frequency: Annually

ROD: Records Of Decision

Record of Decision. ROD documents mandate a permanent remedy at an NPL (Superfund) site containing technical and health information to aid in the cleanup.

Date of Government Version: 11/25/2013	Source: EPA
Date Data Arrived at EDR: 12/12/2013	Telephone: 703-416-0223
Date Made Active in Reports: 02/24/2014	Last EDR Contact: 03/06/2017
Number of Days to Update: 74	Next Scheduled EDR Contact: 06/19/2017
	Data Release Frequency: Annually

RMP: Risk Management Plans

When Congress passed the Clean Air Act Amendments of 1990, it required EPA to publish regulations and guidance for chemical accident prevention at facilities using extremely hazardous substances. The Risk Management Program Rule (RMP Rule) was written to implement Section 112(r) of these amendments. The rule, which built upon existing industry codes and standards, requires companies of all sizes that use certain flammable and toxic substances to develop a Risk Management Program, which includes a(n): Hazard assessment that details the potential effects of an accidental release, an accident history of the last five years, and an evaluation of worst-case and alternative accidental releases; Prevention program that includes safety precautions and maintenance, monitoring, and employee training measures; and Emergency response program that spells out emergency health care, employee training measures and procedures for informing the public and response agencies (e.g the fire department) should an accident occur.

Date of Government Version: 02/01/2017 Date Data Arrived at EDR: 02/09/2017 Date Made Active in Reports: 04/07/2017 Number of Days to Update: 57 Source: Environmental Protection Agency Telephone: 202-564-8600 Last EDR Contact: 04/21/2017 Next Scheduled EDR Contact: 08/07/2017 Data Release Frequency: Varies

RAATS: RCRA Administrative Action Tracking System

RCRA Administration Action Tracking System. RAATS contains records based on enforcement actions issued under RCRA pertaining to major violators and includes administrative and civil actions brought by the EPA. For administration actions after September 30, 1995, data entry in the RAATS database was discontinued. EPA will retain a copy of the database for historical records. It was necessary to terminate RAATS because a decrease in agency resources made it impossible to continue to update the information contained in the database.

Date of Government Version: 04/17/1995 Date Data Arrived at EDR: 07/03/1995 Date Made Active in Reports: 08/07/1995 Number of Days to Update: 35 Source: EPA Telephone: 202-564-4104 Last EDR Contact: 06/02/2008 Next Scheduled EDR Contact: 09/01/2008 Data Release Frequency: No Update Planned

PRP: Potentially Responsible Parties A listing of verified Potentially Responsible Parties		
Date of Government Version: 10/25/2013 Date Data Arrived at EDR: 10/17/2014 Date Made Active in Reports: 10/20/2014 Number of Days to Update: 3	Source: EPA Telephone: 202-564-6023 Last EDR Contact: 05/09/2017 Next Scheduled EDR Contact: 08/21/2017 Data Release Frequency: Quarterly	
PADS: PCB Activity Database System PCB Activity Database. PADS Identifies gener of PCB's who are required to notify the EPA of	rators, transporters, commercial storers and/or brokers and disposers f such activities.	
Date of Government Version: 01/20/2016 Date Data Arrived at EDR: 04/28/2016 Date Made Active in Reports: 09/02/2016 Number of Days to Update: 127	Source: EPA Telephone: 202-566-0500 Last EDR Contact: 04/10/2017 Next Scheduled EDR Contact: 07/24/2017 Data Release Frequency: Annually	
	m (ICIS) supports the information needs of the national enforcement e needs of the National Pollutant Discharge Elimination System (NPDES)	
Date of Government Version: 11/18/2016 Date Data Arrived at EDR: 11/23/2016 Date Made Active in Reports: 02/10/2017 Number of Days to Update: 79	Source: Environmental Protection Agency Telephone: 202-564-2501 Last EDR Contact: 04/10/2017 Next Scheduled EDR Contact: 07/24/2017 Data Release Frequency: Quarterly	
FTTS: FIFRA/ TSCA Tracking System - FIFRA (Federal Insecticide, Fungicide, & Rodenticide Act)/TSCA (Toxic Substances Control Act) FTTS tracks administrative cases and pesticide enforcement actions and compliance activities related to FIFRA, TSCA and EPCRA (Emergency Planning and Community Right-to-Know Act). To maintain currency, EDR contacts the Agency on a quarterly basis.		
Date of Government Version: 04/09/2009 Date Data Arrived at EDR: 04/16/2009 Date Made Active in Reports: 05/11/2009 Number of Days to Update: 25	Source: EPA/Office of Prevention, Pesticides and Toxic Substances Telephone: 202-566-1667 Last EDR Contact: 02/17/2017 Next Scheduled EDR Contact: 06/05/2017 Data Release Frequency: Quarterly	
FTTS INSP: FIFRA/ TSCA Tracking System - FIFR A listing of FIFRA/TSCA Tracking System (FT	A (Federal Insecticide, Fungicide, & Rodenticide Act)/TSCA (Toxic Substances Control Act) TS) inspections and enforcements.	
Date of Government Version: 04/09/2009 Date Data Arrived at EDR: 04/16/2009 Date Made Active in Reports: 05/11/2009 Number of Days to Update: 25	Source: EPA Telephone: 202-566-1667 Last EDR Contact: 02/17/2017 Next Scheduled EDR Contact: 06/05/2017 Data Release Frequency: Quarterly	
	y Commission and contains a list of approximately 8,100 sites which th are subject to NRC licensing requirements. To maintain currency, s.	
Date of Government Version: 08/30/2016 Date Data Arrived at EDR: 09/08/2016 Date Made Active in Reports: 10/21/2016 Number of Days to Update: 43	Source: Nuclear Regulatory Commission Telephone: 301-415-7169 Last EDR Contact: 05/08/2017 Next Scheduled EDR Contact: 08/21/2017 Data Release Frequency: Quarterly	

COAL ASH DOE: Steam-Electric Plant Operation Data A listing of power plants that store ash in surface ponds.

Date of Government Version: 12/31/2005	Source: Department of Energy
Date Data Arrived at EDR: 08/07/2009	Telephone: 202-586-8719
Date Made Active in Reports: 10/22/2009	Last EDR Contact: 03/06/2017
Number of Days to Update: 76	Next Scheduled EDR Contact: 06/19/2017 Data Release Frequency: Varies

COAL ASH EPA: Coal Combustion Residues Surface Impoundments List A listing of coal combustion residues surface impoundments with high hazard potential ratings.

Date of Government Version: 07/01/2014	Source: Environmental Protection Agency
Date Data Arrived at EDR: 09/10/2014	Telephone: N/A
Date Made Active in Reports: 10/20/2014	Last EDR Contact: 03/06/2017
Number of Days to Update: 40	Next Scheduled EDR Contact: 06/19/2017
	Data Release Frequency: Varies

PCB TRANSFORMER: PCB Transformer Registration Database

The database of PCB transformer registrations that includes all PCB registration submittals.

Date of Government Version: 02/01/2011	Source: Environmental Protection Agency
Date Data Arrived at EDR: 10/19/2011	Telephone: 202-566-0517
Date Made Active in Reports: 01/10/2012	Last EDR Contact: 04/28/2017
Number of Days to Update: 83	Next Scheduled EDR Contact: 08/07/2017
	Data Release Frequency: Varies

RADINFO: Radiation Information Database

The Radiation Information Database (RADINFO) contains information about facilities that are regulated by U.S. Environmental Protection Agency (EPA) regulations for radiation and radioactivity.

Date of Government Version: 01/04/2017 Date Data Arrived at EDR: 01/06/2017 Date Made Active in Reports: 02/10/2017 Number of Days to Update: 35

Source: Environmental Protection Agency Telephone: 202-343-9775 Last EDR Contact: 04/06/2017 Next Scheduled EDR Contact: 07/17/2017 Data Release Frequency: Quarterly

HIST FTTS: FIFRA/TSCA Tracking System Administrative Case Listing

A complete administrative case listing from the FIFRA/TSCA Tracking System (FTTS) for all ten EPA regions. The information was obtained from the National Compliance Database (NCDB). NCDB supports the implementation of FIFRA (Federal Insecticide, Fungicide, and Rodenticide Act) and TSCA (Toxic Substances Control Act). Some EPA regions are now closing out records. Because of that, and the fact that some EPA regions are not providing EPA Headquarters with updated records, it was decided to create a HIST FTTS database. It included records that may not be included in the newer FTTS database updates. This database is no longer updated.

Date of Government Version: 10/19/2006	Source: Environmental Protection Agency
Date Data Arrived at EDR: 03/01/2007	Telephone: 202-564-2501
Date Made Active in Reports: 04/10/2007	Last EDR Contact: 12/17/2007
Number of Days to Update: 40	Next Scheduled EDR Contact: 03/17/2008
	Data Release Frequency: No Update Planned

HIST FTTS INSP: FIFRA/TSCA Tracking System Inspection & Enforcement Case Listing

A complete inspection and enforcement case listing from the FIFRA/TSCA Tracking System (FTTS) for all ten EPA regions. The information was obtained from the National Compliance Database (NCDB). NCDB supports the implementation of FIFRA (Federal Insecticide, Fungicide, and Rodenticide Act) and TSCA (Toxic Substances Control Act). Some EPA regions are now closing out records. Because of that, and the fact that some EPA regions are not providing EPA Headquarters with updated records, it was decided to create a HIST FTTS database. It included records that may not be included in the newer FTTS database updates. This database is no longer updated.

	Date of Government Version: 10/19/2006 Date Data Arrived at EDR: 03/01/2007 Date Made Active in Reports: 04/10/2007 Number of Days to Update: 40	Source: Environmental Protection Agency Telephone: 202-564-2501 Last EDR Contact: 12/17/2008 Next Scheduled EDR Contact: 03/17/2008 Data Release Frequency: No Update Planned
DOT OPS: Incident and Accident Data Department of Transporation, Office of Pipeline Safety Incident and Accident data.		
	Date of Government Version: 07/31/2012 Date Data Arrived at EDR: 08/07/2012 Date Made Active in Reports: 09/18/2012 Number of Days to Update: 42	Source: Department of Transporation, Office of Pipeline Safety Telephone: 202-366-4595 Last EDR Contact: 05/02/2017 Next Scheduled EDR Contact: 08/14/2017 Data Release Frequency: Varies
CONSENT: Superfund (CERCLA) Consent Decrees Major legal settlements that establish responsibility and standards for cleanup at NPL (Superfund) sites. Released periodically by United States District Courts after settlement by parties to litigation matters.		
	Date of Government Version: 09/30/2016 Date Data Arrived at EDR: 11/18/2016 Date Made Active in Reports: 02/03/2017 Number of Days to Update: 77	Source: Department of Justice, Consent Decree Library Telephone: Varies Last EDR Contact: 03/27/2017 Next Scheduled EDR Contact: 07/10/2017 Data Release Frequency: Varies
BRS: Biennial Reporting System The Biennial Reporting System is a national system administered by the EPA that collects data on the generation and management of hazardous waste. BRS captures detailed data from two groups: Large Quantity Generators (LQG) and Treatment, Storage, and Disposal Facilities.		
	Date of Government Version: 12/31/2013 Date Data Arrived at EDR: 02/24/2015 Date Made Active in Reports: 09/30/2015 Number of Days to Update: 218	Source: EPA/NTIS Telephone: 800-424-9346 Last EDR Contact: 02/22/2017 Next Scheduled EDR Contact: 06/05/2017 Data Release Frequency: Biennially
INDIAN RESERV: Indian Reservations This map layer portrays Indian administered lands of the United States that have any area equal to or greater than 640 acres.		
	Date of Government Version: 12/31/2014 Date Data Arrived at EDR: 07/14/2015 Date Made Active in Reports: 01/10/2017 Number of Days to Update: 546	Source: USGS Telephone: 202-208-3710 Last EDR Contact: 04/14/2017 Next Scheduled EDR Contact: 07/24/2017 Data Release Frequency: Semi-Annually
FUSRAP: Formerly Utilized Sites Remedial Action Program DOE established the Formerly Utilized Sites Remedial Action Program (FUSRAP) in 1974 to remediate sites where radioactive contamination remained from Manhattan Project and early U.S. Atomic Energy Commission (AEC) operations.		
	Date of Government Version: 12/23/2016 Date Data Arrived at EDR: 12/27/2016 Date Made Active in Reports: 02/17/2017 Number of Days to Update: 52	Source: Department of Energy Telephone: 202-586-3559 Last EDR Contact: 05/05/2017 Next Scheduled EDR Contact: 08/21/2017 Data Release Frequency: Varies
UMT	RA: Uranium Mill Tailings Sites	for fodoral government use in national defense programs. When the mills

Uranium ore was mined by private companies for federal government use in national defense programs. When the mills shut down, large piles of the sand-like material (mill tailings) remain after uranium has been extracted from the ore. Levels of human exposure to radioactive materials from the piles are low; however, in some cases tailings were used as construction materials before the potential health hazards of the tailings were recognized.

Date of Government Version: 09/14/2010 Date Data Arrived at EDR: 10/07/2011 Date Made Active in Reports: 03/01/2012 Number of Days to Update: 146	Source: Department of Energy Telephone: 505-845-0011 Last EDR Contact: 02/21/2017 Next Scheduled EDR Contact: 06/05/2017 Data Release Frequency: Varies	
LEAD SMELTER 1: Lead Smelter Sites A listing of former lead smelter site locations.		
Date of Government Version: 12/05/2016 Date Data Arrived at EDR: 01/05/2017 Date Made Active in Reports: 02/10/2017 Number of Days to Update: 36	Source: Environmental Protection Agency Telephone: 703-603-8787 Last EDR Contact: 04/21/2017 Next Scheduled EDR Contact: 07/17/2017 Data Release Frequency: Varies	
	re secondary lead smelting was done from 1931and 1964. These sites estion or inhalation of contaminated soil or dust	
Date of Government Version: 04/05/2001 Date Data Arrived at EDR: 10/27/2010 Date Made Active in Reports: 12/02/2010 Number of Days to Update: 36	Source: American Journal of Public Health Telephone: 703-305-6451 Last EDR Contact: 12/02/2009 Next Scheduled EDR Contact: N/A Data Release Frequency: No Update Planned	
US AIRS (AFS): Aerometric Information Retrieval System Facility Subsystem (AFS) The database is a sub-system of Aerometric Information Retrieval System (AIRS). AFS contains compliance data on air pollution point sources regulated by the U.S. EPA and/or state and local air regulatory agencies. This information comes from source reports by various stationary sources of air pollution, such as electric power plants, steel mills, factories, and universities, and provides information about the air pollutants they produce. Action, air program, air program pollutant, and general level plant data. It is used to track emissions and compliance data from industrial plants.		
Date of Government Version: 10/12/2016 Date Data Arrived at EDR: 10/26/2016 Date Made Active in Reports: 02/03/2017 Number of Days to Update: 100	Source: EPA Telephone: 202-564-2496 Last EDR Contact: 03/07/2017 Next Scheduled EDR Contact: 07/10/2017 Data Release Frequency: Annually	
US AIRS MINOR: Air Facility System Data A listing of minor source facilities.		
Date of Government Version: 10/12/2016 Date Data Arrived at EDR: 10/26/2016 Date Made Active in Reports: 02/03/2017 Number of Days to Update: 100	Source: EPA Telephone: 202-564-2496 Last EDR Contact: 03/07/2017 Next Scheduled EDR Contact: 04/10/2017 Data Release Frequency: Annually	
US MINES: Mines Master Index File Contains all mine identification numbers issue violation information.	d for mines active or opened since 1971. The data also includes	
Date of Government Version: 02/08/2017 Date Data Arrived at EDR: 02/28/2017 Date Made Active in Reports: 04/07/2017 Number of Days to Update: 38	Source: Department of Labor, Mine Safety and Health Administration Telephone: 303-231-5959 Last EDR Contact: 02/28/2017 Next Scheduled EDR Contact: 06/12/2017 Data Release Frequency: Semi-Annually	
	Database Listing I mines are facilities that extract ferrous metals, such as iron	

ore or molybdenum) and nonferrous (Nonferrous metal mines are facilities that extract nonferrous metals, such as gold, silver, copper, zinc, and lead) metal mines in the United States.

Date of Government Version: 12/05/2005 Date Data Arrived at EDR: 02/29/2008 Date Made Active in Reports: 04/18/2008 Number of Days to Update: 49

Source: USGS Telephone: 703-648-7709 Last EDR Contact: 03/03/2017 Next Scheduled EDR Contact: 06/12/2017 Data Release Frequency: Varies

US MINES 3: Active Mines & Mineral Plants Database Listing

Active Mines and Mineral Processing Plant operations for commodities monitored by the Minerals Information Team of the USGS.

Date of Government Version: 04/14/2011 Date Data Arrived at EDR: 06/08/2011 Date Made Active in Reports: 09/13/2011 Number of Days to Update: 97

Source: USGS Telephone: 703-648-7709 Last EDR Contact: 03/03/2017 Next Scheduled EDR Contact: 06/12/2017 Data Release Frequency: Varies

ABANDONED MINES: Abandoned Mines

An inventory of land and water impacted by past mining (primarily coal mining) is maintained by OSMRE to provide information needed to implement the Surface Mining Control and Reclamation Act of 1977 (SMCRA). The inventory contains information on the location, type, and extent of AML impacts, as well as, information on the cost associated with the reclamation of those problems. The inventory is based upon field surveys by State, Tribal, and OSMRE program officials. It is dynamic to the extent that it is modified as new problems are identified and existing problems are reclaimed.

Date of Government Version: 03/14/2017 Date Data Arrived at EDR: 03/17/2017 Date Made Active in Reports: 04/07/2017 Number of Days to Update: 21

Source: Department of Interior Telephone: 202-208-2609 Last EDR Contact: 03/13/2017 Next Scheduled EDR Contact: 06/26/2017 Data Release Frequency: Quarterly

FINDS: Facility Index System/Facility Registry System

Facility Index System. FINDS contains both facility information and 'pointers' to other sources that contain more detail. EDR includes the following FINDS databases in this report: PCS (Permit Compliance System), AIRS (Aerometric Information Retrieval System), DOCKET (Enforcement Docket used to manage and track information on civil judicial enforcement cases for all environmental statutes), FURS (Federal Underground Injection Control), C-DOCKET (Criminal Docket System used to track criminal enforcement actions for all environmental statutes), FFIS (Federal Facilities Information System), STATE (State Environmental Laws and Statutes), and PADS (PCB Activity Data System).

Date of Government Version: 04/04/2017 Date Data Arrived at EDR: 04/07/2017 Date Made Active in Reports: 05/12/2017 Number of Days to Update: 35

Source: EPA Telephone: (415) 947-8000 Last EDR Contact: 04/07/2017 Next Scheduled EDR Contact: 06/19/2017 Data Release Frequency: Quarterly

ECHO: Enforcement & Compliance History Information

ECHO provides integrated compliance and enforcement information for about 800,000 regulated facilities nationwide.

Date of Government Version: 03/19/2017	Source: Environmental Protection Agency
Date Data Arrived at EDR: 03/21/2017	Telephone: 202-564-2280
Date Made Active in Reports: 05/12/2017	Last EDR Contact: 03/21/2017
Number of Days to Update: 52	Next Scheduled EDR Contact: 07/03/2017
	Data Release Frequency: Quarterly

DOCKET HWC: Hazardous Waste Compliance Docket Listing

A complete list of the Federal Agency Hazardous Waste Compliance Docket Facilities.

Date of Government Version: 06/02/2016	Source: Environmental Protection Agency
Date Data Arrived at EDR: 06/03/2016	Telephone: 202-564-0527
Date Made Active in Reports: 09/02/2016	Last EDR Contact: 02/24/2017
Number of Days to Update: 91	Next Scheduled EDR Contact: 06/12/2017
	Data Release Frequency: Varies

UXO: Unexploded Ordnance Sites A listing of unexploded ordnance site locations Date of Government Version: 10/25/2015 Source: Department of Defense Date Data Arrived at EDR: 01/29/2016 Telephone: 571-373-0407 Date Made Active in Reports: 04/05/2016 Last EDR Contact: 04/17/2017 Next Scheduled EDR Contact: 07/31/2017 Number of Days to Update: 67 Data Release Frequency: Varies FUELS PROGRAM: EPA Fuels Program Registered Listing This listing includes facilities that are registered under the Part 80 (Code of Federal Regulations) EPA Fuels Programs. All companies now are required to submit new and updated registrations. Date of Government Version: 02/22/2017 Source: EPA Date Data Arrived at EDR: 02/22/2017 Telephone: 800-385-6164 Date Made Active in Reports: 05/12/2017 Last EDR Contact: 02/22/2017 Next Scheduled EDR Contact: 06/05/2017 Number of Days to Update: 79 Data Release Frequency: Quarterly CA BOND EXP. PLAN: Bond Expenditure Plan Department of Health Services developed a site-specific expenditure plan as the basis for an appropriation of Hazardous Substance Cleanup Bond Act funds. It is not updated. Date of Government Version: 01/01/1989 Source: Department of Health Services Date Data Arrived at EDR: 07/27/1994 Telephone: 916-255-2118 Date Made Active in Reports: 08/02/1994 Last EDR Contact: 05/31/1994 Number of Days to Update: 6 Next Scheduled EDR Contact: N/A Data Release Frequency: No Update Planned CORTESE: "Cortese" Hazardous Waste & Substances Sites List The sites for the list are designated by the State Water Resource Control Board (LUST), the Integrated Waste Board (SWF/LS), and the Department of Toxic Substances Control (Cal-Sites). Source: CAL EPA/Office of Emergency Information Date of Government Version: 12/28/2016 Date Data Arrived at EDR: 12/28/2016 Telephone: 916-323-3400 Date Made Active in Reports: 03/02/2017 Last EDR Contact: 03/29/2017 Next Scheduled EDR Contact: 07/10/2017 Number of Days to Update: 64 Data Release Frequency: Quarterly **DRYCLEANERS: Cleaner Facilities** A list of drycleaner related facilities that have EPA ID numbers. These are facilities with certain SIC codes: power laundries, family and commercial; garment pressing and cleaner's agents; linen supply; coin-operated laundries and cleaning; drycleaning plants, except rugs; carpet and upholster cleaning; industrial launderers; laundry and garment services. Date of Government Version: 09/02/2016 Source: Department of Toxic Substance Control Date Data Arrived at EDR: 09/27/2016 Telephone: 916-327-4498 Last EDR Contact: 03/27/2017 Date Made Active in Reports: 12/15/2016 Number of Days to Update: 79 Next Scheduled EDR Contact: 06/19/2017 Data Release Frequency: Annually EMI: Emissions Inventory Data Toxics and criteria pollutant emissions data collected by the ARB and local air pollution agencies. Date of Government Version: 12/31/2014 Source: California Air Resources Board Date Data Arrived at EDR: 09/23/2016 Telephone: 916-322-2990 Last EDR Contact: 03/21/2017 Date Made Active in Reports: 10/24/2016

Next Scheduled EDR Contact: 07/03/2017

Data Release Frequency: Varies

Number of Days to Update: 31

ENF: Enforcement Action Listing

A listing of Water Board Enforcement Actions. Formal is everything except Oral/Verbal Communication, Notice of Violation, Expedited Payment Letter, and Staff Enforcement Letter.

Date of Government Version: 12/06/2016	Source: State Water Resoruces Control Board
Date Data Arrived at EDR: 12/09/2016	Telephone: 916-445-9379
Date Made Active in Reports: 01/18/2017	Last EDR Contact: 04/24/2017
Number of Days to Update: 40	Next Scheduled EDR Contact: 08/07/2017
	Data Release Frequency: Varies

Financial Assurance 1: Financial Assurance Information Listing

Financial Assurance information

Date of Government Version: 04/25/2016	Source: Department of Toxic Substances Control
Date Data Arrived at EDR: 04/29/2016	Telephone: 916-255-3628
Date Made Active in Reports: 06/21/2016	Last EDR Contact: 05/05/2017
Number of Days to Update: 53	Next Scheduled EDR Contact: 08/07/2017
	Data Release Frequency: Varies

Financial Assurance 2: Financial Assurance Information Listing

A listing of financial assurance information for solid waste facilities. Financial assurance is intended to ensure that resources are available to pay for the cost of closure, post-closure care, and corrective measures if the owner or operator of a regulated facility is unable or unwilling to pay.

Date of Government Version: 11/16/2016	Source: California Integrated Waste Management Board
Date Data Arrived at EDR: 11/18/2016	Telephone: 916-341-6066
Date Made Active in Reports: 01/20/2017	Last EDR Contact: 05/15/2017
Number of Days to Update: 63	Next Scheduled EDR Contact: 08/28/2017
	Data Release Frequency: Varies

HAZNET: Facility and Manifest Data

Facility and Manifest Data. The data is extracted from the copies of hazardous waste manifests received each year by the DTSC. The annual volume of manifests is typically 700,000 - 1,000,000 annually, representing approximately 350,000 - 500,000 shipments. Data are from the manifests submitted without correction, and therefore many contain some invalid values for data elements such as generator ID, TSD ID, waste category, and disposal method. This database begins with calendar year 1993.

Source: California Environmental Protection Agency
Telephone: 916-255-1136
Last EDR Contact: 04/14/2017
Next Scheduled EDR Contact: 07/24/2017
Data Release Frequency: Annually

ICE: ICE

Contains data pertaining to the Permitted Facilities with Inspections / Enforcements sites tracked in Envirostor.

Date of Government Version: 11/21/2016	Source: Department of Toxic Subsances Control
Date Data Arrived at EDR: 11/22/2016	Telephone: 877-786-9427
Date Made Active in Reports: 01/23/2017	Last EDR Contact: 02/22/2017
Number of Days to Update: 62	Next Scheduled EDR Contact: 06/05/2017
	Data Release Frequency: Quarterly

HIST CORTESE: Hazardous Waste & Substance Site List

The sites for the list are designated by the State Water Resource Control Board [LUST], the Integrated Waste Board [SWF/LS], and the Department of Toxic Substances Control [CALSITES]. This listing is no longer updated by the state agency.

Date of Government Version: 04/01/2001 Date Data Arrived at EDR: 01/22/2009 Date Made Active in Reports: 04/08/2009 Number of Days to Update: 76 Source: Department of Toxic Substances Control Telephone: 916-323-3400 Last EDR Contact: 01/22/2009 Next Scheduled EDR Contact: N/A Data Release Frequency: No Update Planned

HWP: EnviroStor Permitted Facilities Listing

Detailed information on permitted hazardous waste facilities and corrective action ("cleanups") tracked in EnviroStor.

Date of Government Version: 11/21/2016	Source: Department of Toxic Substances Control
Date Data Arrived at EDR: 11/22/2016	Telephone: 916-323-3400
Date Made Active in Reports: 01/23/2017	Last EDR Contact: 02/22/2017
Number of Days to Update: 62	Next Scheduled EDR Contact: 06/05/2017
	Data Release Frequency: Quarterly

HWT: Registered Hazardous Waste Transporter Database

A listing of hazardous waste transporters. In California, unless specifically exempted, it is unlawful for any person to transport hazardous wastes unless the person holds a valid registration issued by DTSC. A hazardous waste transporter registration is valid for one year and is assigned a unique registration number.

Date of Government Version: 04/11/2017	Source: Department of Toxic Substances Control
Date Data Arrived at EDR: 04/13/2017	Telephone: 916-440-7145
Date Made Active in Reports: 04/26/2017	Last EDR Contact: 04/13/2017
Number of Days to Update: 13	Next Scheduled EDR Contact: 07/24/2017
	Data Release Frequency: Quarterly

MINES: Mines Site Location Listing

A listing of mine site locations from the Office of Mine Reclamation.

Date of Government Version: 09/12/2016	Source: Department of Conservation
Date Data Arrived at EDR: 09/14/2016	Telephone: 916-322-1080
Date Made Active in Reports: 10/14/2016	Last EDR Contact: 03/13/2017
Number of Days to Update: 30	Next Scheduled EDR Contact: 06/26/2017
	Data Release Frequency: Varies

MWMP: Medical Waste Management Program Listing

The Medical Waste Management Program (MWMP) ensures the proper handling and disposal of medical waste by permitting and inspecting medical waste Offsite Treatment Facilities (PDF) and Transfer Stations (PDF) throughout the state. MWMP also oversees all Medical Waste Transporters.

Date of Government Version: 12/02/2016	Source: Department of Public Health
Date Data Arrived at EDR: 12/06/2016	Telephone: 916-558-1784
Date Made Active in Reports: 03/02/2017	Last EDR Contact: 03/07/2017
Number of Days to Update: 86	Next Scheduled EDR Contact: 06/19/2017
	Data Release Frequency: Varies

NPDES: NPDES Permits Listing

A listing of NPDES permits, including stormwater.

Date of Government Version: 11/14/2016	Source: State Water Resources Control Board
Date Data Arrived at EDR: 11/15/2016	Telephone: 916-445-9379
Date Made Active in Reports: 03/02/2017	Last EDR Contact: 05/17/2017
Number of Days to Update: 107	Next Scheduled EDR Contact: 08/28/2017
	Data Release Frequency: Quarterly

PEST LIC: Pesticide Regulation Licenses Listing

A listing of licenses and certificates issued by the Department of Pesticide Regulation. The DPR issues licenses and/or certificates to: Persons and businesses that apply or sell pesticides; Pest control dealers and brokers; Persons who advise on agricultural pesticide applications.

Date of Government Version: 12/06/2016
Date Data Arrived at EDR: 12/06/2016
Date Made Active in Reports: 03/03/2017
Number of Days to Update: 87

Source: Department of Pesticide Regulation Telephone: 916-445-4038 Last EDR Contact: 03/07/2017 Next Scheduled EDR Contact: 06/19/2017 Data Release Frequency: Quarterly

PROC: Certified Processors Database A listing of certified processors.

Date of Government Version: 03/13/2017 Date Data Arrived at EDR: 03/14/2017 Date Made Active in Reports: 05/03/2017 Number of Days to Update: 50

Source: Department of Conservation Telephone: 916-323-3836 Last EDR Contact: 03/14/2017 Next Scheduled EDR Contact: 06/26/2017 Data Release Frequency: Quarterly

NOTIFY 65: Proposition 65 Records

Listings of all Proposition 65 incidents reported to counties by the State Water Resources Control Board and the Regional Water Quality Control Board. This database is no longer updated by the reporting agency.

Date of Government Version: 12/16/2016 Date Data Arrived at EDR: 12/22/2016 Date Made Active in Reports: 03/02/2017 Number of Days to Update: 70

Source: State Water Resources Control Board Telephone: 916-445-3846 Last EDR Contact: 04/03/2017 Next Scheduled EDR Contact: 07/03/2017 Data Release Frequency: No Update Planned

UIC: UIC Listing

A listing of wells identified as underground injection wells, in the California Oil and Gas Wells database.

Date of Government Version: 01/20/2017	Source: Deaprtment of Conservation
Date Data Arrived at EDR: 03/14/2017	Telephone: 916-445-2408
Date Made Active in Reports: 05/03/2017	Last EDR Contact: 03/14/2017
Number of Days to Update: 50	Next Scheduled EDR Contact: 06/26/2017
	Data Release Frequency: Varies

WASTEWATER PITS: Oil Wastewater Pits Listing

Water officials discovered that oil producers have been dumping chemical-laden wastewater into hundreds of unlined pits that are operating without proper permits. Inspections completed by the Central Valley Regional Water Quality Control Board revealed the existence of previously unidentified waste sites. The water board?s review found that more than one-third of the region?s active disposal pits are operating without permission.

Date of Government Version: 04/15/2015 Date Data Arrived at EDR: 04/17/2015 Date Made Active in Reports: 06/23/2015 Number of Days to Update: 67

Source: RWQCB, Central Valley Region Telephone: 559-445-5577 Last EDR Contact: 04/14/2017 Next Scheduled EDR Contact: 07/24/2017 Data Release Frequency: Varies

WDS: Waste Discharge System

Sites which have been issued waste discharge requirements.

Date of Government Version: 06/19/2007	Source: State Water Resources Control Board
Date Data Arrived at EDR: 06/20/2007	Telephone: 916-341-5227
Date Made Active in Reports: 06/29/2007	Last EDR Contact: 02/17/2017
Number of Days to Update: 9	Next Scheduled EDR Contact: 06/05/2017
	Data Release Frequency: Quarterly

WIP: Well Investigation Program Case List

Well Investigation Program case in the San Gabriel and San Fernando Valley area.

Date of Government Version: 07/03/2009	Source: Los Angeles Water Quality Control Board
Date Data Arrived at EDR: 07/21/2009	Telephone: 213-576-6726
Date Made Active in Reports: 08/03/2009	Last EDR Contact: 03/24/2017
Number of Days to Update: 13	Next Scheduled EDR Contact: 07/10/2017
	Data Release Frequency: Varies

EDR HIGH RISK HISTORICAL RECORDS

EDR Exclusive Records

EDR MGP: EDR Proprietary Manufactured Gas Plants

The EDR Proprietary Manufactured Gas Plant Database includes records of coal gas plants (manufactured gas plants) compiled by EDR's researchers. Manufactured gas sites were used in the United States from the 1800's to 1950's to produce a gas that could be distributed and used as fuel. These plants used whale oil, rosin, coal, or a mixture of coal, oil, and water that also produced a significant amount of waste. Many of the byproducts of the gas production, such as coal tar (oily waste containing volatile and non-volatile chemicals), sludges, oils and other compounds are potentially hazardous to human health and the environment. The byproduct from this process was frequently disposed of directly at the plant site and can remain or spread slowly, serving as a continuous source of soil and groundwater contamination.

Date of Government Version: N/A Date Data Arrived at EDR: N/A Date Made Active in Reports: N/A Number of Days to Update: N/A Source: EDR, Inc. Telephone: N/A Last EDR Contact: N/A Next Scheduled EDR Contact: N/A Data Release Frequency: No Update Planned

EDR Hist Auto: EDR Exclusive Historic Gas Stations

EDR has searched selected national collections of business directories and has collected listings of potential gas station/filling station/service station sites that were available to EDR researchers. EDR's review was limited to those categories of sources that might, in EDR's opinion, include gas station/filling station/service station establishments. The categories reviewed included, but were not limited to gas, gas station, gasoline station, filling station, auto, automobile repair, auto service station, service station, etc. This database falls within a category of information EDR classifies as "High Risk Historical Records", or HRHR. EDR's HRHR effort presents unique and sometimes proprietary data about past sites and operations that typically create environmental concerns, but may not show up in current government records searches.

Date of Government Version: N/A Date Data Arrived at EDR: N/A Date Made Active in Reports: N/A Number of Days to Update: N/A Source: EDR, Inc. Telephone: N/A Last EDR Contact: N/A Next Scheduled EDR Contact: N/A Data Release Frequency: Varies

EDR Hist Cleaner: EDR Exclusive Historic Dry Cleaners

EDR has searched selected national collections of business directories and has collected listings of potential dry cleaner sites that were available to EDR researchers. EDR's review was limited to those categories of sources that might, in EDR's opinion, include dry cleaning establishments. The categories reviewed included, but were not limited to dry cleaners, cleaners, laundry, laundromat, cleaning/laundry, wash & dry etc. This database falls within a category of information EDR classifies as "High Risk Historical Records", or HRHR. EDR's HRHR effort presents unique and sometimes proprietary data about past sites and operations that typically create environmental concerns, but may not show up in current government records searches.

Date of Government Version: N/A Date Data Arrived at EDR: N/A Date Made Active in Reports: N/A Number of Days to Update: N/A Source: EDR, Inc. Telephone: N/A Last EDR Contact: N/A Next Scheduled EDR Contact: N/A Data Release Frequency: Varies

EDR RECOVERED GOVERNMENT ARCHIVES

Exclusive Recovered Govt. Archives

RGA LF: Recovered Government Archive Solid Waste Facilities List

The EDR Recovered Government Archive Landfill database provides a list of landfills derived from historical databases and includes many records that no longer appear in current government lists. Compiled from Records formerly available from the Department of Resources Recycling and Recovery in California.

Date of Government Version: N/A Date Data Arrived at EDR: 07/01/2013 Date Made Active in Reports: 01/13/2014 Number of Days to Update: 196 Source: Department of Resources Recycling and Recovery Telephone: N/A Last EDR Contact: 06/01/2012 Next Scheduled EDR Contact: N/A Data Release Frequency: Varies

RGA LUST: Recovered Government Archive Leaking Underground Storage Tank

The EDR Recovered Government Archive Leaking Underground Storage Tank database provides a list of LUST incidents derived from historical databases and includes many records that no longer appear in current government lists. Compiled from Records formerly available from the State Water Resources Control Board in California.

Date of Government Version: N/A Date Data Arrived at EDR: 07/01/2013 Date Made Active in Reports: 12/30/2013 Number of Days to Update: 182 Source: State Water Resources Control Board Telephone: N/A Last EDR Contact: 06/01/2012 Next Scheduled EDR Contact: N/A Data Release Frequency: Varies

COUNTY RECORDS

ALAMEDA COUNTY:

Contaminated Sites

A listing of contaminated sites overseen by the Toxic Release Program (oil and groundwater contamination from chemical releases and spills) and the Leaking Underground Storage Tank Program (soil and ground water contamination from leaking petroleum USTs).

Date of Government Version: 04/10/2017 Date Data Arrived at EDR: 04/11/2017 Date Made Active in Reports: 05/12/2017 Number of Days to Update: 31 Source: Alameda County Environmental Health Services Telephone: 510-567-6700 Last EDR Contact: 04/10/2017 Next Scheduled EDR Contact: 07/24/2017 Data Release Frequency: Semi-Annually

Underground Tanks

Underground storage tank sites located in Alameda county.

Date of Government Version: 04/10/2017	Source: Alameda County Environmental Health Services
Date Data Arrived at EDR: 04/11/2017	Telephone: 510-567-6700
Date Made Active in Reports: 05/02/2017	Last EDR Contact: 04/10/2017
Number of Days to Update: 21	Next Scheduled EDR Contact: 04/24/2047
	Data Release Frequency: Semi-Annually

AMADOR COUNTY:

CUPA Facility List Cupa Facility List

> Date of Government Version: 03/06/2017 Date Data Arrived at EDR: 03/08/2017 Date Made Active in Reports: 04/14/2017 Number of Days to Update: 37

Source: Amador County Environmental Health Telephone: 209-223-6439 Last EDR Contact: 03/06/2017 Next Scheduled EDR Contact: 06/19/2017 Data Release Frequency: Varies

BUTTE COUNTY:

CUPA Facility Listing Cupa facility list.

Date of Government Version: 01/31/2017 Date Data Arrived at EDR: 02/07/2017 Date Made Active in Reports: 05/12/2017 Number of Days to Update: 94 Source: Public Health Department Telephone: 530-538-7149 Last EDR Contact: 04/10/2017 Next Scheduled EDR Contact: 07/24/2017 Data Release Frequency: No Update Planned

CALVERAS COUNTY:

CUPA Facility Listing Cupa Facility Listing

> Date of Government Version: 01/09/2017 Date Data Arrived at EDR: 01/11/2017 Date Made Active in Reports: 03/02/2017 Number of Days to Update: 50

Source: Calveras County Environmental Health Telephone: 209-754-6399 Last EDR Contact: 03/27/2017 Next Scheduled EDR Contact: 07/10/2017 Data Release Frequency: Quarterly

COLUSA COUNTY:

CUPA Facility List Cupa facility list.

Date of Government Version: 02/23/2017 Date Data Arrived at EDR: 02/24/2017 Date Made Active in Reports: 05/12/2017 Number of Days to Update: 77

Source: Health & Human Services Telephone: 530-458-0396 Last EDR Contact: 05/05/2017 Next Scheduled EDR Contact: 08/21/2017 Data Release Frequency: Varies

CONTRA COSTA COUNTY:

Site List

List includes sites from the underground tank, hazardous waste generator and business plan/2185 programs.

Date of Government Version: 11/17/2016 Date Data Arrived at EDR: 11/22/2016 Date Made Active in Reports: 01/26/2017 Number of Days to Update: 65 Source: Contra Costa Health Services Department Telephone: 925-646-2286 Last EDR Contact: 05/01/2017 Next Scheduled EDR Contact: 08/14/2017 Data Release Frequency: Semi-Annually

DEL NORTE COUNTY:

CUPA Facility List

Cupa Facility list

Date of Government Version: 01/31/2017 Date Data Arrived at EDR: 02/03/2017 Date Made Active in Reports: 04/14/2017 Number of Days to Update: 70 Source: Del Norte County Environmental Health Division Telephone: 707-465-0426 Last EDR Contact: 05/01/2017 Next Scheduled EDR Contact: 08/14/2017 Data Release Frequency: Varies

EL DORADO COUNTY:

CUPA Facility List CUPA facility list.

Date of Government Version: 02/24/2017 Date Data Arrived at EDR: 02/28/2017 Date Made Active in Reports: 05/12/2017 Number of Days to Update: 73 Source: El Dorado County Environmental Management Department Telephone: 530-621-6623 Last EDR Contact: 05/01/2017 Next Scheduled EDR Contact: 08/14/2017 Data Release Frequency: Varies

FRESNO COUNTY:

CUPA Resources List

Certified Unified Program Agency. CUPA's are responsible for implementing a unified hazardous materials and hazardous waste management regulatory program. The agency provides oversight of businesses that deal with hazardous materials, operate underground storage tanks or aboveground storage tanks.

Date of Government Version: 04/06/2017 Date Data Arrived at EDR: 04/07/2017 Date Made Active in Reports: 05/17/2017 Number of Days to Update: 40 Source: Dept. of Community Health Telephone: 559-445-3271 Last EDR Contact: 03/31/2017 Next Scheduled EDR Contact: 07/17/2017 Data Release Frequency: Semi-Annually

HUMBOLDT COUNTY:

CUPA Facility List

CUPA facility list.

Date of Government Version: 03/20/2017 Date Data Arrived at EDR: 03/21/2017 Date Made Active in Reports: 05/17/2017 Number of Days to Update: 57 Source: Humboldt County Environmental Health Telephone: N/A Last EDR Contact: 02/21/2017 Next Scheduled EDR Contact: 06/05/2017 Data Release Frequency: Varies

IMPERIAL COUNTY:

CUPA Facility List Cupa facility list.

> Date of Government Version: 01/23/2017 Date Data Arrived at EDR: 01/25/2017 Date Made Active in Reports: 03/02/2017 Number of Days to Update: 36

Source: San Diego Border Field Office Telephone: 760-339-2777 Last EDR Contact: 04/24/2017 Next Scheduled EDR Contact: 08/07/2017 Data Release Frequency: Varies

INYO COUNTY:

CUPA Facility List

Cupa facility list.

Date of Government Version: 09/10/2013 Date Data Arrived at EDR: 09/11/2013 Date Made Active in Reports: 10/14/2013 Number of Days to Update: 33 Source: Inyo County Environmental Health Services Telephone: 760-878-0238 Last EDR Contact: 03/06/2017 Next Scheduled EDR Contact: 06/05/2017 Data Release Frequency: Varies

KERN COUNTY:

Underground Storage Tank Sites & Tank Listing Kern County Sites and Tanks Listing.

> Date of Government Version: 02/07/2017 Date Data Arrived at EDR: 02/10/2017 Date Made Active in Reports: 05/02/2017 Number of Days to Update: 81

Source: Kern County Environment Health Services Department Telephone: 661-862-8700 Last EDR Contact: 05/05/2017 Next Scheduled EDR Contact: 08/21/2017 Data Release Frequency: Quarterly

KINGS COUNTY:

CUPA Facility List

A listing of sites included in the county's Certified Unified Program Agency database. California's Secretary for Environmental Protection established the unified hazardous materials and hazardous waste regulatory program as required by chapter 6.11 of the California Health and Safety Code. The Unified Program consolidates the administration, permits, inspections, and enforcement activities.

Date of Government Version: 03/06/2017 Date Data Arrived at EDR: 03/07/2017 Date Made Active in Reports: 05/17/2017 Number of Days to Update: 71 Source: Kings County Department of Public Health Telephone: 559-584-1411 Last EDR Contact: 03/06/2017 Next Scheduled EDR Contact: 06/05/2017 Data Release Frequency: Varies

LAKE COUNTY:

CUPA Facility List

Cupa facility list

Date of Government Version: 01/18/2017 Date Data Arrived at EDR: 01/20/2017 Date Made Active in Reports: 03/02/2017 Number of Days to Update: 41 Source: Lake County Environmental Health Telephone: 707-263-1164 Last EDR Contact: 04/17/2017 Next Scheduled EDR Contact: 07/31/2017 Data Release Frequency: Varies

LOS ANGELES COUNTY:

San Gabriel Valley Areas of Concern

San Gabriel Valley areas where VOC contamination is at or above the MCL as designated by region 9 EPA office.

Date of Government Version: 03/30/2009	Source: EPA Region 9
Date Data Arrived at EDR: 03/31/2009	Telephone: 415-972-3178
Date Made Active in Reports: 10/23/2009	Last EDR Contact: 03/20/2017
Number of Days to Update: 206	Next Scheduled EDR Contact: 07/03/2017
	Data Release Frequency: No Update Planned

HMS: Street Number List

Industrial Waste and Underground Storage Tank Sites.

Date of Government Version: 11/14/2016
Date Data Arrived at EDR: 11/18/2016
Date Made Active in Reports: 01/23/2017
Number of Days to Update: 66

Source: Department of Public Works Telephone: 626-458-3517 Last EDR Contact: 04/10/2017 Next Scheduled EDR Contact: 07/24/2017 Data Release Frequency: Semi-Annually

List of Solid Waste Facilities

Solid Waste Facilities in Los Angeles County.

Date of Government Version: 04/17/2017 Date Data Arrived at EDR: 04/18/2017 Date Made Active in Reports: 05/02/2017 Number of Days to Update: 14

Source: La County Department of Public Works Telephone: 818-458-5185 Last EDR Contact: 04/18/2017 Next Scheduled EDR Contact: 07/31/2017 Data Release Frequency: Varies

City of Los Angeles Landfills

Landfills owned and maintained by the City of Los Angeles.

Date of Government Version: 01/01/2016	Source: Engineering & Construction Division
Date Data Arrived at EDR: 01/26/2016	Telephone: 213-473-7869
Date Made Active in Reports: 03/22/2016	Last EDR Contact: 04/17/2017
Number of Days to Update: 56	Next Scheduled EDR Contact: 07/31/2017
	Data Release Frequency: Varies

Site Mitigation List

Industrial sites that have had some sort of spill or complaint.

Date of Government Version: 03/29/2016	Source: Community Health Services
Date Data Arrived at EDR: 04/06/2016	Telephone: 323-890-7806
Date Made Active in Reports: 06/13/2016	Last EDR Contact: 04/17/2017
Number of Days to Update: 68	Next Scheduled EDR Contact: 07/31/2017
	Data Release Frequency: Annually

City of El Segundo Underground Storage Tank

Underground storage tank sites located in El Segundo city.

Date of Government Version: 01/17/2017 Date Data Arrived at EDR: 01/18/2017 Date Made Active in Reports: 05/10/2017 Number of Days to Update: 112

Source: City of El Segundo Fire Department Telephone: 310-524-2236 Last EDR Contact: 04/17/2017 Next Scheduled EDR Contact: 07/31/2017 Data Release Frequency: Semi-Annually

City of Long Beach Underground Storage Tank

Underground storage tank sites located in the city of Long Beach.

Date of Government Version: 03/09/2017	Source: City of Long Beach Fire Department
Date Data Arrived at EDR: 03/10/2017	Telephone: 562-570-2563
Date Made Active in Reports: 05/03/2017	Last EDR Contact: 04/24/2017
Number of Days to Update: 54	Next Scheduled EDR Contact: 08/07/2017
	Data Release Frequency: Annually

City of Torrance Underground Storage Tank

Underground storage tank sites located in the city of Torrance.

Date of Government Version: 01/10/2017 Date Data Arrived at EDR: 01/13/2017 Date Made Active in Reports: 05/03/2017 Number of Days to Update: 110

Source: City of Torrance Fire Department Telephone: 310-618-2973 Last EDR Contact: 04/10/2017 Next Scheduled EDR Contact: 07/24/2017 Data Release Frequency: Semi-Annually

MADERA COUNTY:

CUPA Facility List

A listing of sites included in the county's Certified Unified Program Agency database. California's Secretary for Environmental Protection established the unified hazardous materials and hazardous waste regulatory program as required by chapter 6.11 of the California Health and Safety Code. The Unified Program consolidates the administration, permits, inspections, and enforcement activities.

Date of Government Version: 03/03/2017 Date Data Arrived at EDR: 03/07/2017 Date Made Active in Reports: 05/17/2017 Number of Days to Update: 71 Source: Madera County Environmental Health Telephone: 559-675-7823 Last EDR Contact: 02/21/2017 Next Scheduled EDR Contact: 06/05/2017 Data Release Frequency: Varies

MARIN COUNTY:

Underground Storage Tank Sites Currently permitted USTs in Marin County.

> Date of Government Version: 03/31/2017 Date Data Arrived at EDR: 04/06/2017 Date Made Active in Reports: 05/03/2017 Number of Days to Update: 27

Source: Public Works Department Waste Management Telephone: 415-499-6647 Last EDR Contact: 03/31/2017 Next Scheduled EDR Contact: 07/17/2017 Data Release Frequency: Semi-Annually

MERCED COUNTY:

CUPA Facility List CUPA facility list.

> Date of Government Version: 02/22/2017 Date Data Arrived at EDR: 02/23/2017 Date Made Active in Reports: 05/17/2017 Number of Days to Update: 83

Source: Merced County Environmental Health Telephone: 209-381-1094 Last EDR Contact: 02/21/2017 Next Scheduled EDR Contact: 06/05/2017 Data Release Frequency: Varies

MONO COUNTY:

CUPA Facility List CUPA Facility List

> Date of Government Version: 02/21/2017 Date Data Arrived at EDR: 03/02/2017 Date Made Active in Reports: 05/17/2017 Number of Days to Update: 76

Source: Mono County Health Department Telephone: 760-932-5580 Last EDR Contact: 02/24/2017 Next Scheduled EDR Contact: 06/12/2017 Data Release Frequency: Varies

MONTEREY COUNTY:

CUPA Facility Listing

CUPA Program listing from the Environmental Health Division.

Date of Government Version: 06/24/2016 Date Data Arrived at EDR: 06/27/2016 Date Made Active in Reports: 08/09/2016 Number of Days to Update: 43 Source: Monterey County Health Department Telephone: 831-796-1297 Last EDR Contact: 02/21/2017 Next Scheduled EDR Contact: 06/05/2017 Data Release Frequency: Varies

NAPA COUNTY:

Sites With Reported Contamination

A listing of leaking underground storage tank sites located in Napa county.

Date of Government Version: 01/09/2017
Date Data Arrived at EDR: 01/11/2017
Date Made Active in Reports: 03/02/2017
Number of Days to Update: 50

Source: Napa County Department of Environmental Management Telephone: 707-253-4269 Last EDR Contact: 03/09/2017 Next Scheduled EDR Contact: 06/12/2017 Data Release Frequency: No Update Planned

Closed and Operating Underground Storage Tank Sites Underground storage tank sites located in Napa county.

Date of Government Version: 03/15/2017	Source: Napa County Department of Environmental Management
Date Data Arrived at EDR: 03/16/2017	Telephone: 707-253-4269
Date Made Active in Reports: 05/09/2017	Last EDR Contact: 03/09/2017
Number of Days to Update: 54	Next Scheduled EDR Contact: 06/12/2017
	Data Release Frequency: No Update Planned

NEVADA COUNTY:

CUPA Facility List CUPA facility list.

> Date of Government Version: 02/09/2017 Date Data Arrived at EDR: 02/10/2017 Date Made Active in Reports: 05/17/2017 Number of Days to Update: 96

Source: Community Development Agency Telephone: 530-265-1467 Last EDR Contact: 05/01/2017 Next Scheduled EDR Contact: 08/14/2017 Data Release Frequency: Varies

ORANGE COUNTY:

List of Industrial Site Cleanups

Petroleum and non-petroleum spills.

Date of Government Version: 02/06/2017 Date Data Arrived at EDR: 02/10/2017 Date Made Active in Reports: 04/21/2017 Number of Days to Update: 70 Source: Health Care Agency Telephone: 714-834-3446 Last EDR Contact: 05/08/2017 Next Scheduled EDR Contact: 08/21/2017 Data Release Frequency: Annually

List of Underground Storage Tank Cleanups Orange County Underground Storage Tank Cleanups (LUST).

Date of Government Version: 11/04/2016 Date Data Arrived at EDR: 11/11/2016 Date Made Active in Reports: 01/23/2017 Number of Days to Update: 73

Source: Health Care Agency Telephone: 714-834-3446 Last EDR Contact: 05/08/2017 Next Scheduled EDR Contact: 08/21/2017 Data Release Frequency: Quarterly

List of Underground Storage Tank Facilities

Orange County Underground Storage Tank Facilities (UST).

Date of Government Version: 02/06/2017
Date Data Arrived at EDR: 02/07/2017
Date Made Active in Reports: 05/03/2017
Number of Days to Update: 85

Source: Health Care Agency Telephone: 714-834-3446 Last EDR Contact: 05/09/2017 Next Scheduled EDR Contact: 08/21/2017 Data Release Frequency: Quarterly

PLACER COUNTY:

Master List of Facilities

List includes aboveground tanks, underground tanks and cleanup sites.

Date of Government Version: 09/02/2016	Source: Placer County Health and Human Services
Date Data Arrived at EDR: 09/06/2016	Telephone: 530-745-2363
Date Made Active in Reports: 10/14/2016	Last EDR Contact: 03/06/2017
Number of Days to Update: 38	Next Scheduled EDR Contact: 06/19/2017
	Data Release Frequency: Semi-Annually

RIVERSIDE COUNTY:

Listing of Underground Tank Cleanup Sites

Riverside County Underground Storage Tank Cleanup Sites (LUST).

Date of Government Version: 04/18/2017 Date Data Arrived at EDR: 04/20/2017 Date Made Active in Reports: 04/21/2017 Number of Days to Update: 1

Source: Department of Environmental Health Telephone: 951-358-5055 Last EDR Contact: 03/20/2017 Next Scheduled EDR Contact: 07/03/2017 Data Release Frequency: Quarterly

Underground Storage Tank Tank List

Underground storage tank sites located in Riverside county.

Date of Government Version: 01/19/2017	Source: Department of Environmental Health
Date Data Arrived at EDR: 01/25/2017	Telephone: 951-358-5055
Date Made Active in Reports: 05/03/2017	Last EDR Contact: 03/20/2017
Number of Days to Update: 98	Next Scheduled EDR Contact: 07/03/2017
	Data Release Frequency: Quarterly

SACRAMENTO COUNTY:

Toxic Site Clean-Up List

List of sites where unauthorized releases of potentially hazardous materials have occurred.

Date of Government Version: 11/07/2016	Source: Sacramento County Environmental Management
Date Data Arrived at EDR: 01/05/2017	Telephone: 916-875-8406
Date Made Active in Reports: 03/02/2017	Last EDR Contact: 04/04/2017
Number of Days to Update: 56	Next Scheduled EDR Contact: 07/17/2017
	Data Release Frequency: Quarterly

Master Hazardous Materials Facility List

Any business that has hazardous materials on site - hazardous material storage sites, underground storage tanks, waste generators.

Date of Government Version: 11/08/2016 Date Data Arrived at EDR: 01/05/2017 Date Made Active in Reports: 03/02/2017 Number of Days to Update: 56

Source: Sacramento County Environmental Management Telephone: 916-875-8406 Last EDR Contact: 04/04/2017 Next Scheduled EDR Contact: 07/17/2017 Data Release Frequency: Quarterly

SAN BERNARDINO COUNTY:

Hazardous Material Permits

This listing includes underground storage tanks, medical waste handlers/generators, hazardous materials handlers, hazardous waste generators, and waste oil generators/handlers.

Date of Government Version: 12/09/2016 Date Data Arrived at EDR: 12/13/2016 Date Made Active in Reports: 03/03/2017 Number of Days to Update: 80 Source: San Bernardino County Fire Department Hazardous Materials Division Telephone: 909-387-3041 Last EDR Contact: 05/08/2017 Next Scheduled EDR Contact: 08/21/2017 Data Release Frequency: Quarterly

SAN DIEGO COUNTY:

Hazardous Materials Management Division Database

The database includes: HE58 - This report contains the business name, site address, business phone number, establishment 'H' permit number, type of permit, and the business status. HE17 - In addition to providing the same information provided in the HE58 listing, HE17 provides inspection dates, violations received by the establishment, hazardous waste generated, the quantity, method of storage, treatment/disposal of waste and the hauler, and information on underground storage tanks. Unauthorized Release List - Includes a summary of environmental contamination cases in San Diego County (underground tank cases, non-tank cases, groundwater contamination, and soil contamination are included.)

Date of Government Version: 10/05/2016Source: Hazardous Materials Management DivisionDate Data Arrived at EDR: 12/06/2016Telephone: 619-338-2268Date Made Active in Reports: 03/02/2017Last EDR Contact: 03/10/2017Number of Days to Update: 86Next Scheduled EDR Contact: 06/19/2017Data Release Frequency: Quarterly

Solid Waste Facilities

San Diego County Solid Waste Facilities.

Date of Government Version: 10/31/2015 Date Data Arrived at EDR: 11/07/2015 Date Made Active in Reports: 01/04/2016 Number of Days to Update: 58 Source: Department of Health Services Telephone: 619-338-2209 Last EDR Contact: 04/24/2017 Next Scheduled EDR Contact: 08/07/2017 Data Release Frequency: Varies

Environmental Case Listing

The listing contains all underground tank release cases and projects pertaining to properties contaminated with hazardous substances that are actively under review by the Site Assessment and Mitigation Program.

Date of Government Version: 03/23/2010 Date Data Arrived at EDR: 06/15/2010 Date Made Active in Reports: 07/09/2010 Number of Days to Update: 24 Source: San Diego County Department of Environmental Health Telephone: 619-338-2371 Last EDR Contact: 03/06/2017 Next Scheduled EDR Contact: 06/19/2017 Data Release Frequency: No Update Planned

SAN FRANCISCO COUNTY:

Local Oversite Facilities

A listing of leaking underground storage tank sites located in San Francisco county.

Date of Government Version: 09/19/2008	Source: Department Of Public Health San Francisco County
Date Data Arrived at EDR: 09/19/2008	Telephone: 415-252-3920
Date Made Active in Reports: 09/29/2008	Last EDR Contact: 05/05/2017
Number of Days to Update: 10	Next Scheduled EDR Contact: 08/21/2017
	Data Release Frequency: Quarterly

Underground Storage Tank Information

Underground storage tank sites located in San Francisco county.

Date of Government Version: 02/28/2017 Date Data Arrived at EDR: 03/02/2017 Date Made Active in Reports: 05/03/2017 Number of Days to Update: 62 Source: Department of Public Health Telephone: 415-252-3920 Last EDR Contact: 05/05/2017 Next Scheduled EDR Contact: 08/21/2017 Data Release Frequency: Quarterly

SAN JOAQUIN COUNTY:

San Joaquin Co. UST

A listing of underground storage tank locations in San Joaquin county.

Date of Government Version: 03/21/2017 Date Data Arrived at EDR: 03/23/2017 Date Made Active in Reports: 05/09/2017 Number of Days to Update: 47 Source: Environmental Health Department Telephone: N/A Last EDR Contact: 03/20/2017 Next Scheduled EDR Contact: 07/03/2017 Data Release Frequency: Semi-Annually

SAN LUIS OBISPO COUNTY:

CUPA Facility List

Cupa Facility List.

Date of Government Version: 11/17/2016 Date Data Arrived at EDR: 11/21/2016 Date Made Active in Reports: 01/19/2017 Number of Days to Update: 59 Source: San Luis Obispo County Public Health Department Telephone: 805-781-5596 Last EDR Contact: 02/21/2017 Next Scheduled EDR Contact: 06/05/2017 Data Release Frequency: Varies

SAN MATEO COUNTY:

Business Inventory

List includes Hazardous Materials Business Plan, hazardous waste generators, and underground storage tanks.

Date of Government Version: 03/15/2017 Date Data Arrived at EDR: 04/07/2017 Date Made Active in Reports: 05/10/2017 Number of Days to Update: 33 Source: San Mateo County Environmental Health Services Division Telephone: 650-363-1921 Last EDR Contact: 03/09/2017 Next Scheduled EDR Contact: 06/26/2017 Data Release Frequency: Annually

Fuel Leak List

A listing of leaking underground storage tank sites located in San Mateo county.

Date of Government Version: 03/15/2017Source: San Mateo County Environmental Health Services DivisionDate Data Arrived at EDR: 04/07/2017Telephone: 650-363-1921Date Made Active in Reports: 04/21/2017Last EDR Contact: 03/27/2017Number of Days to Update: 14Next Scheduled EDR Contact: 06/26/2017Data Release Frequency: Semi-Annually

SANTA BARBARA COUNTY:

CUPA Facility Listing

CUPA Program Listing from the Environmental Health Services division.

Date of Government Version: 09/08/2011Source: Santa Barbara County Public Health DepartmentDate Data Arrived at EDR: 09/09/2011Telephone: 805-686-8167Date Made Active in Reports: 10/07/2011Last EDR Contact: 02/21/2017Number of Days to Update: 28Next Scheduled EDR Contact: 06/05/2017Data Release Frequency: Varies

SANTA CLARA COUNTY:

Cupa Facility List Cupa facility list

Date of Government Version: 11/16/2016 Date Data Arrived at EDR: 11/21/2016 Date Made Active in Reports: 01/19/2017 Number of Days to Update: 59 Source: Department of Environmental Health Telephone: 408-918-1973 Last EDR Contact: 02/21/2017 Next Scheduled EDR Contact: 06/05/2017 Data Release Frequency: Varies

LOP Listing

A listing of leaking underground storage tanks located in Santa Clara county.

Date of Government Version: 03/03/2014	Source: Department of Environmental Health
Date Data Arrived at EDR: 03/05/2014	Telephone: 408-918-3417
Date Made Active in Reports: 03/18/2014	Last EDR Contact: 02/24/2017
Number of Days to Update: 13	Next Scheduled EDR Contact: 06/12/2017
	Data Release Frequency: Annually

Hazardous Material Facilities

Hazardous material facilities, including underground storage tank sites.

Date of Government Version: 11/07/2016 Date Data Arrived at EDR: 11/10/2016 Date Made Active in Reports: 01/24/2017 Number of Days to Update: 75 Source: City of San Jose Fire Department Telephone: 408-535-7694 Last EDR Contact: 05/05/2017 Next Scheduled EDR Contact: 08/21/2017 Data Release Frequency: Annually

SANTA CRUZ COUNTY:

CUPA Facility List

CUPA facility listing.

Date of Government Version: 11/16/2016 Date Data Arrived at EDR: 11/21/2016 Date Made Active in Reports: 01/19/2017 Number of Days to Update: 59 Source: Santa Cruz County Environmental Health Telephone: 831-464-2761 Last EDR Contact: 02/21/2017 Next Scheduled EDR Contact: 06/05/2017 Data Release Frequency: Varies

SHASTA COUNTY:

CUPA Facility List

Cupa Facility List.

Date of Government Version: 12/13/2016 Date Data Arrived at EDR: 12/16/2016 Date Made Active in Reports: 03/02/2017 Number of Days to Update: 76 Source: Shasta County Department of Resource Management Telephone: 530-225-5789 Last EDR Contact: 02/21/2017 Next Scheduled EDR Contact: 06/05/2017 Data Release Frequency: Varies

SOLANO COUNTY:

Leaking Underground Storage Tanks

A listing of leaking underground storage tank sites located in Solano county.

Date of Government Version: 11/29/2016 Date Data Arrived at EDR: 12/21/2016 Date Made Active in Reports: 12/22/2016 Number of Days to Update: 1 Source: Solano County Department of Environmental Management Telephone: 707-784-6770 Last EDR Contact: 03/09/2017 Next Scheduled EDR Contact: 06/26/2017 Data Release Frequency: Quarterly

Underground Storage Tanks

Underground storage tank sites located in Solano county.

Date of Government Version: 03/15/2017	Source: Solano County Department of Environmental Management
Date Data Arrived at EDR: 03/17/2017	Telephone: 707-784-6770
Date Made Active in Reports: 05/03/2017	Last EDR Contact: 03/09/2017
Number of Days to Update: 47	Next Scheduled EDR Contact: 06/26/2017
	Data Release Frequency: Quarterly

SONOMA COUNTY:

Date of

Cupa Facility List

Cupa Facility list

Date of Government Version: 12/22/2016 Date Data Arrived at EDR: 12/27/2016 Date Made Active in Reports: 03/02/2017 Number of Days to Update: 65

Source: County of Sonoma Fire & Emergency Services Department Telephone: 707-565-1174 Last EDR Contact: 03/27/2017 Next Scheduled EDR Contact: 07/10/2017 Data Release Frequency: Varies

Leaking Underground Storage Tank Sites

A listing of leaking underground storage tank sites located in Sonoma county.

Date of Government Version: 01/04/2017 Date Data Arrived at EDR: 01/06/2017 Date Made Active in Reports: 03/02/2017 Number of Days to Update: 55

Source: Department of Health Services Telephone: 707-565-6565 Last EDR Contact: 03/27/2017 Next Scheduled EDR Contact: 07/10/2017 Data Release Frequency: Quarterly

STANISLAUS COUNTY:

CUPA Facility List

Cupa facility list

Date of Government Version: 01/20/2017 Date Data Arrived at EDR: 01/24/2017 Date Made Active in Reports: 05/18/2017 Number of Days to Update: 114

Source: Stanislaus County Department of Ennvironmental Protection Telephone: 209-525-6751 Last EDR Contact: 11/30/2017 Next Scheduled EDR Contact: 07/31/2017 Data Release Frequency: Varies

SUTTER COUNTY:

Underground Storage Tanks Underground storage tank sites located in Sutter county.

Date of Government Version: 12/02/2016 Date Data Arrived at EDR: 12/06/2016 Date Made Active in Reports: 01/10/2017 Number of Days to Update: 35

Source: Sutter County Department of Agriculture Telephone: 530-822-7500 Last EDR Contact: 03/06/2017 Next Scheduled EDR Contact: 06/19/2017 Data Release Frequency: Semi-Annually

TRINITY COUNTY:

CUPA Facility List Cupa facility list

Date of Government Version: 01/23/2017 Date Data Arrived at EDR: 01/25/2017 Date Made Active in Reports: 05/18/2017 Number of Days to Update: 113 Source: Department of Toxic Substances Control Telephone: 760-352-0381 Last EDR Contact: 04/24/2017 Next Scheduled EDR Contact: 08/07/2017 Data Release Frequency: Varies

TUOLUMNE COUNTY:

CUPA Facility List Cupa facility list

> Date of Government Version: 01/25/2017 Date Data Arrived at EDR: 01/27/2017 Date Made Active in Reports: 03/02/2017 Number of Days to Update: 34

Source: Divison of Environmental Health Telephone: 209-533-5633 Last EDR Contact: 04/24/2017 Next Scheduled EDR Contact: 08/07/2017 Data Release Frequency: Varies

VENTURA COUNTY:

Business Plan, Hazardous Waste Producers, and Operating Underground Tanks The BWT list indicates by site address whether the Environmental Health Division has Business Plan (B), Waste Producer (W), and/or Underground Tank (T) information.

Date of Government Version: 12/27/2016 Date Data Arrived at EDR: 01/27/2017 Date Made Active in Reports: 05/10/2017 Number of Days to Update: 103 Source: Ventura County Environmental Health Division Telephone: 805-654-2813 Last EDR Contact: 04/24/2017 Next Scheduled EDR Contact: 08/07/2017 Data Release Frequency: Quarterly

Inventory of Illegal Abandoned and Inactive Sites

Ventura County Inventory of Closed, Illegal Abandoned, and Inactive Sites.

Date of Government Version: 12/01/2011	Source: Environmental Health Division
Date Data Arrived at EDR: 12/01/2011	Telephone: 805-654-2813
Date Made Active in Reports: 01/19/2012	Last EDR Contact: 03/31/2017
Number of Days to Update: 49	Next Scheduled EDR Contact: 07/17/2017
	Data Release Frequency: Annually

Listing of Underground Tank Cleanup Sites

Ventura County Underground Storage Tank Cleanup Sites (LUST).

Date of Government Version: 05/29/2008	Source: Environmental Health Division
Date Data Arrived at EDR: 06/24/2008	Telephone: 805-654-2813
Date Made Active in Reports: 07/31/2008	Last EDR Contact: 05/15/2017
Number of Days to Update: 37	Next Scheduled EDR Contact: 08/28/2017
	Data Release Frequency: Quarterly

Medical Waste Program List

To protect public health and safety and the environment from potential exposure to disease causing agents, the Environmental Health Division Medical Waste Program regulates the generation, handling, storage, treatment and disposal of medical waste throughout the County.

Date of Government Version: 09/26/2016 Date Data Arrived at EDR: 10/27/2016 Date Made Active in Reports: 01/24/2017 Number of Days to Update: 89 Source: Ventura County Resource Management Agency Telephone: 805-654-2813 Last EDR Contact: 04/24/2017 Next Scheduled EDR Contact: 08/07/2017 Data Release Frequency: Quarterly

Underground Tank Closed Sites List

Ventura County Operating Underground Storage Tank Sites (UST)/Underground Tank Closed Sites List.

Date of Government Version: 02/27/2017 Date Data Arrived at EDR: 03/15/2017 Date Made Active in Reports: 05/03/2017 Number of Days to Update: 49 Source: Environmental Health Division Telephone: 805-654-2813 Last EDR Contact: 03/15/2017 Next Scheduled EDR Contact: 06/26/2017 Data Release Frequency: Quarterly

YOLO COUNTY:

Underground Storage Tank Comprehensive Facility Report Underground storage tank sites located in Yolo county.

Date of Government Version: 03/31/2017 Date Data Arrived at EDR: 04/06/2017 Date Made Active in Reports: 05/03/2017 Number of Days to Update: 27

Source: Yolo County Department of Health Telephone: 530-666-8646 Last EDR Contact: 03/31/2017 Next Scheduled EDR Contact: 07/17/2017 Data Release Frequency: Annually

YUBA COUNTY:

CUPA Facility List

CUPA facility listing for Yuba County.

Date of Government Version: 10/28/2016 Date Data Arrived at EDR: 11/03/2016 Date Made Active in Reports: 12/15/2016 Number of Days to Update: 42 Source: Yuba County Environmental Health Department Telephone: 530-749-7523 Last EDR Contact: 05/01/2017 Next Scheduled EDR Contact: 08/14/2017 Data Release Frequency: Varies

OTHER DATABASE(S)

Depending on the geographic area covered by this report, the data provided in these specialty databases may or may not be complete. For example, the existence of wetlands information data in a specific report does not mean that all wetlands in the area covered by the report are included. Moreover, the absence of any reported wetlands information does not necessarily mean that wetlands do not exist in the area covered by the report.

CT MANIFEST: Hazardous Waste Manifest Data

Facility and manifest data. Manifest is a document that lists and tracks hazardous waste from the generator through transporters to a tsd facility.

Date of Government Version: 07/30/2013	Source: Department of Energy & Environmental Protection
Date Data Arrived at EDR: 08/19/2013	Telephone: 860-424-3375
Date Made Active in Reports: 10/03/2013	Last EDR Contact: 05/15/2017
Number of Days to Update: 45	Next Scheduled EDR Contact: 08/28/2017
	Data Release Frequency: No Update Planned
MANIFEST: Manifest Information	

NJ MANIFEST: Manifest Information Hazardous waste manifest information.

> Date of Government Version: 12/31/2015 Date Data Arrived at EDR: 09/29/2016 Date Made Active in Reports: 01/03/2017 Number of Days to Update: 96

Source: Department of Environmental Protection Telephone: N/A Last EDR Contact: 04/11/2017 Next Scheduled EDR Contact: 07/24/2017 Data Release Frequency: Annually

NY MANIFEST: Facility and Manifest Data

Manifest is a document that lists and tracks hazardous waste from the generator through transporters to a TSD facility.

Date of Government Version: 01/30/2017 Date Data Arrived at EDR: 02/01/2017 Date Made Active in Reports: 02/13/2017 Number of Days to Update: 12

PA MANIFEST: Manifest Information Hazardous waste manifest information.

> Date of Government Version: 12/31/2015 Date Data Arrived at EDR: 07/22/2016 Date Made Active in Reports: 11/22/2016 Number of Days to Update: 123

RI MANIFEST: Manifest information Hazardous waste manifest information

> Date of Government Version: 12/31/2013 Date Data Arrived at EDR: 06/19/2015 Date Made Active in Reports: 07/15/2015 Number of Days to Update: 26

WI MANIFEST: Manifest Information

Hazardous waste manifest information. Date of Government Version: 12/31/2015

Date Data Arrived at EDR: 04/14/2016 Date Made Active in Reports: 06/03/2016 Number of Days to Update: 50 Source: Department of Environmental Conservation Telephone: 518-402-8651 Last EDR Contact: 05/03/2017 Next Scheduled EDR Contact: 08/14/2017 Data Release Frequency: Annually

Source: Department of Environmental Protection Telephone: 717-783-8990 Last EDR Contact: 04/18/2017 Next Scheduled EDR Contact: 07/31/2017 Data Release Frequency: Annually

Source: Department of Environmental Management Telephone: 401-222-2797 Last EDR Contact: 02/21/2017 Next Scheduled EDR Contact: 06/05/2017 Data Release Frequency: Annually

Source: Department of Natural Resources Telephone: N/A Last EDR Contact: 03/13/2017 Next Scheduled EDR Contact: 06/26/2017 Data Release Frequency: Annually

Oil/Gas Pipelines

Source: PennWell Corporation

Petroleum Bundle (Crude Oil, Refined Products, Petrochemicals, Gas Liquids (LPG/NGL), and Specialty Gases (Miscellaneous)) N = Natural Gas Bundle (Natural Gas, Gas Liquids (LPG/NGL), and Specialty Gases (Miscellaneous)). This map includes information copyrighted by PennWell Corporation. This information is provided on a best effort basis and PennWell Corporation does not guarantee its accuracy nor warrant its fitness for any particular purpose. Such information has been reprinted with the permission of PennWell.

Electric Power Transmission Line Data

Source: PennWell Corporation

This map includes information copyrighted by PennWell Corporation. This information is provided on a best effort basis and PennWell Corporation does not guarantee its accuracy nor warrant its fitness for any particular purpose. Such information has been reprinted with the permission of PennWell.

Sensitive Receptors: There are individuals deemed sensitive receptors due to their fragile immune systems and special sensitivity to environmental discharges. These sensitive receptors typically include the elderly, the sick, and children. While the location of all sensitive receptors cannot be determined, EDR indicates those buildings and facilities - schools, daycares, hospitals, medical centers, and nursing homes - where individuals who are sensitive receptors are likely to be located.

AHA Hospitals:

Source: American Hospital Association, Inc.

Telephone: 312-280-5991

The database includes a listing of hospitals based on the American Hospital Association's annual survey of hospitals.

Medical Centers: Provider of Services Listing

Source: Centers for Medicare & Medicaid Services

Telephone: 410-786-3000

A listing of hospitals with Medicare provider number, produced by Centers of Medicare & Medicaid Services,

a federal agency within the U.S. Department of Health and Human Services.

Nursing Homes Source: National Institutes of Health Telephone: 301-594-6248 Information on Medicare and Medicaid certified nursing homes in the United States. **Public Schools** Source: National Center for Education Statistics Telephone: 202-502-7300 The National Center for Education Statistics' primary database on elementary and secondary public education in the United States. It is a comprehensive, annual, national statistical database of all public elementary and secondary schools and school districts, which contains data that are comparable across all states. **Private Schools** Source: National Center for Education Statistics Telephone: 202-502-7300 The National Center for Education Statistics' primary database on private school locations in the United States. **Daycare Centers: Licensed Facilities** Source: Department of Social Services Telephone: 916-657-4041

Flood Zone Data: This data was obtained from the Federal Emergency Management Agency (FEMA). It depicts 100-year and 500-year flood zones as defined by FEMA. It includes the National Flood Hazard Layer (NFHL) which incorporates Flood Insurance Rate Map (FIRM) data and Q3 data from FEMA in areas not covered by NFHL.

Source: FEMA Telephone: 877-336-2627 Date of Government Version: 2003, 2015

NWI: National Wetlands Inventory. This data, available in select counties across the country, was obtained by EDR in 2002, 2005 and 2010 from the U.S. Fish and Wildlife Service.

State Wetlands Data: Wetland Inventory Source: Department of Fish & Game Telephone: 916-445-0411

Current USGS 7.5 Minute Topographic Map Source: U.S. Geological Survey


STREET AND ADDRESS INFORMATION

© 2015 TomTom North America, Inc. All rights reserved. This material is proprietary and the subject of copyright protection and other intellectual property rights owned by or licensed to Tele Atlas North America, Inc. The use of this material is subject to the terms of a license agreement. You will be held liable for any unauthorized copying or disclosure of this material.

APPENDIX E

Client-Supplied 2010 Mitigation Monitoring and Reporting Program, and 2009 Stage 2 Pipeline Risk Analysis





lohn Adams Middle School Replacement of Classrooms Buildings E, F, & G, New Administration, Modernization, and Site Improvements Mitigated Negative Declaration

2425 16th Street Santa Monica, CA 90405

Prepared for

Prepared for

Santa Monica - Malibu Unified School Districts

March 2010

Prepared by

Prepar

02060 | JCS | 10

JOHN ADAMS MIDDLE SCHOOL REPLACEMENT OF CLASSROOM BUILDINGS E, F, & G, NEW ADMINISTRATION, MODERNIZATION, AND SITE IMPROVEMENTS PROJECT

2425 16TH STREET, SANTA MONICA, CA 90405

Mitigated Negative Declaration

Prepared for Santa Monica–Malibu Unified School District 1651 16th Street Santa Monica, California 90404 Contact: Janece Maez, Assistant Superintendent

> Prepared by PBS&J 12301 Wilshire Boulevard, Suite 430 Los Angeles, California 90025

> > March 2010

JOHN ADAMS MIDDLE SCHOOL REPLACEMENT OF CLASSROOM BUILDINGS E, F, & G, NEW ADMINISTRATION, MODERNIZATION, AND SITE IMPROVEMENTS PROJECT

2425 16TH STREET, SANTA MONICA, CA 90405

Mitigated Negative Declaration

Mitigation Monitoring and Reporting Program

Prepared for Santa Monica–Malibu Unified School District 1651 16th Street Santa Monica, California 90404 Contact: Janece Maez Assistant Superintendent

> Prepared by: PBS&J 12301 Wilshire Boulevard, Suite 430 Los Angeles, California 90025

> > April 2010

Mitigation Monitoring and Reporting Program

INTRODUCTION

This section reflects the Mitigation Monitoring and Reporting Program (MMRP) requirements of Public Resources Code (PRC) Section 21081.6. The California Environmental Quality Act (CEQA) Guidelines Section 15097(a) states in part:

... In order to ensure that the mitigation measures and project revisions identified in the EIR or negative declaration are implemented, the public agency shall adopt a program for monitoring or reporting on the revisions which it has required in the project and the measures it has imposed to mitigate or avoid significant environmental effects. A public agency may delegate reporting or monitoring responsibilities to another public agency or to a private entity which accepts the delegation; however, until mitigation measures have been completed the lead agency remains responsible for ensuring that implementation of the mitigation measures occurs in accordance with the program.

ENFORCEMENT

In accordance with CEQA, the primary responsibility for making determinations with respect to potential environmental effects rests with the lead agency rather than the Monitor or preparer. As such, the Santa Monica–Malibu Unified School District (SMMUSD) is identified as the enforcement agency for this Mitigation Monitoring and Reporting Program.

PROGRAM MODIFICATION

After review and approval by the lead agency, minor changes to the MMRP are permitted but can only be made by SMMUSD. No deviations from this MMRP shall be permitted unless it continues to satisfy the requirements of PRC Section 21081.6, as determined by the lead agency.

MITIGATION MONITORING AND REPORTING PROGRAM

The organization of the MMRP follows the subsection formatting style as presented within the Mitigated Negative Declaration (MND), John Adams Middle School Replacement of Classroom Buildings E, F, & G, New Administration, Modernization, and Site Improvements Project, March 2010. Subsections of all of the environmental issues presented in the MND are provided below in Table 1 (Mitigation Monitoring and Reporting Program Matrix). For environmental issue areas where no mitigation measures were required, the MMRP is noted accordingly.

Table 1 Mitig	Table 1 Mitigation Monitoring and Reporting Program Matrix					
			Responsible	Compliance Ve		1
Mitigation Measure	Action Required	Monitoring Phase	Agency/Party	Initial	Date	Comments
Aesthetics					-	
MM AES-1. To reduce spill lighting and glare impacts, all lighting from the Proposed Project shall be directed onto the campus, and all lighting shall be	 Incorporate into construction contract documents 	 Pre-construction, construction, and 	SMMUSD			
shielded from adjacent residents.	 Construction inspection 	operation				
	■ Maintenance					
MM AES-2. Atmospheric lighting pollution shall be reduced by utilizing shielded lighting fixtures that cut off light directed to the sky.		 Pre-construction, construction, and 	SMMUSD			
	 Construction inspection 	operation				
	■ Maintenance					
MM AES-3. All structures shall incorporate non-reflective exterior building materials in their designs. Glass facades fronting adjacent receptors shall be	 Incorporate into construction contract documents 	■ Pre-construction	SMMUSD			
screened of low-reflectivity or accompanied by a non-glare coating.	 Construction inspection 					
	 Maintenance 					
Agriculture Resources	·					
No mitigation measures required.	N/A	N/A	N/A	N/A	N/A	N/A
Air Quality	·					
MM AQ-1. All equipment shall be properly tuned and maintained in accordance with manufacturer's specifications.	 Incorporate into construction contract documents 	 Pre-construction and construction 	SMMUSD			
	 Field check to confirm measures are implemented 					
MM AQ-2. Electrically powered construction activity shall utilize electricity from power poles rather than temporary diesel power generators and/or gasoline power generators (i.e., air compressors) where feasible.	 Incorporate into construction contract documents 	 Pre-construction and construction 	SMMUSD			
	 Field check to confirm measures are implemented 					
MM AQ-3. Engine idling from construction equipment such as dozers and haul trucks shall be limited to five minutes.	 Incorporate into construction contract documents 	 Pre-construction and construction 	SMMUSD			
	 Field check to confirm measures are implemented 					

Table 1 Mitiga	ation Monitoring and Repor	ting Progra <u>m N</u>	Natrix			
			Responsible	-	Compliance	/erification
Mitigation Measure	Action Required	Monitoring Phase	Agency/Party	Initial	Date	Comments
MM AQ-4. The construction contractor shall water exposed surfaces three (3) times daily.	 Incorporate into construction contract documents 	 Pre-construction and construction 	SMMUSD			
	 Field check to confirm measures are implemented 					
Biological Resources		•				
No mitigation measures required.	N/A	N/A	N/A	N/A	N/A	N/A
Climate Change						
 CCAT Standard Zero Waste—High Recycling: Additional recycling beyond the state's 50 percent recycling goal. 1) Design locations for separate waste and recycling receptacles. 	 Meet City standards and AB939 for recycling space and have space dedicated to recycling on campus 	 Pre-construction and construction 	SMMUSD			
2) Utilize recycled components in the building design.	 Recycle, compost and/ or salvage at least 50% of non-hazardous construction and demolition debris 					
	 Incorporate into construction contract documents 					
	 Field check to confirm measures are implemented 					
CCAT Standard Water Use Efficiency: Approximately 19 percent of all electricity, 30 percent of all natural gas, and 88 million gallons of diesel are used to convey,	 Install dual flush toilets and waterless urinals in new buildings 	 Pre-construction and construction 	SMMUSD			
treat, distribute and use water and wastewater. Increasing the efficiency of water transport and reducing water use would reduce greenhouse gas emissions.	 Provide landscaping including native, drought resistant plants 					
Use both potable and non-potable water to the maximum extent practicable; low flow appliances (i.e., toilets, dishwashers, showerheads, washing machines,	 Incorporate into construction contract documents 					
etc.); automatic shut off valves for sinks in restrooms; drought resistant landscaping; Place "Save Water" signs near water faucets.	 Field check to confirm measures are implemented 					

Table 1 Mitigo	ation Monitoring and Repor	ting Program N	\atrix			
			Responsible		ompliance V	erification
Miligation Measure	Action Required	Monitoring Phase	Agency/Party	Initial	Date	Comments
CCAT Standard Green Buildings Initiative: Green Building Executive Order, S-20-04 (CA 2004), sets a goal of reducing energy use in public and private buildings by 20 percent by the year 2015, as compared with 2003 levels.	 Exceed the energy design requirements of Title 24 that are in effect at the time of development by a minimum of 20 percent 	 Pre-construction and construction 	SMMUSD			
	 Provide natural and mechanical ventilation to minimize the use of mechanical Air-Conditioning 					
	 Incorporate into construction contract documents 					
	 Field check to confirm measures are implemented 					
CCAT Standard Building Energy Efficiency Standards in Place and in Progress: Public Resources Code 25402 authorizes the CEC to adopt and periodically update its building energy efficiency standards (that apply to newly constructed buildings and additions to and alterations to existing buildings). Project required to achieve a greater reduction in combined space heating,	 Provide thermal insulation with performance up to 20% greater than the minimum required by the California Energy Code for all new buildings 	 Pre-construction and construction 	SMMUSD			
cooling and water heating energy compared to the current Title 24 Standards.	 Exceed the requirements of Title 24 for minimum thickness for roof and wall insulation 					
	 Provide natural and mechanical ventilation to minimize the use of mechanical Air-Conditioning 					
	 Incorporate into construction contract documents 					
	 Field check to confirm measures are implemented 					

Table 1 Mitigo	ation Monitoring and Repor	ting Program N	\atrix			
	Action Dequired	Manitaring Disease	Responsible	C Initial	ompliance V Date	/erification Comments
Mitigation Measure CCAT Standard Urban Forestry: A new statewide goal of planting 5 million trees in urban areas by 2020 would be achieved through the expansion of local urban forestry programs. Trees near structures shall be planted to act as insulators from weather, thereby decreasing energy requirements. Trees also store carbon.	 Action Required Provide additional landscaping, where appropriate Utilize light-colored paving materials and drought-tolerant plant species with water efficient irrigation Incorporate into construction contract documents 	 Monitoring Phase Pre-construction and construction 	Agency/Party SMMUSD	Inimal	Dare	Comments
	 Field check to confirm measures are implemented 					
California Attorney General Strategy, Transportation Emissions Reduction: The project applicant shall promote ride sharing programs e.g., by designating a certain percentage of parking spaces for high-occupancy vehicles, providing larger parking spaces to accommodate vans used for ride-sharing, and designating adequate passenger loading and unloading and waiting areas.	 Provide preferred parking for carpools at the campus (5 percent of the total parking will be dedicated to carpool/vanpool) Provide bike racks on campus (totaling 15 percent of total occupants) Incorporate into construction 	 Pre-construction and construction 	SMMUSD			
	 contract documents Field check to confirm measures are implemented 					
California Attorney General Strategy, Transportation Emissions Reduction: Provide public education and publicity about public transportation services.	 Provide preferred parking for carpools (5 percent of the total parking to be dedicated to carpool/vanpool) 	 Pre-construction and construction 	SMMUSD			
	 Incorporate into construction contract documents 					
	 Field check to confirm measures are implemented 					

Table 1 Mitigation Monitoring and Reporting Program Matrix								
			Responsible	С	ompliance V	erification		
Mitigation Measure	Action Required	Monitoring Phase	Agency/Party	Initial	Date	Comments		
that reduce the amount of water sent to the sewer system- see examples in CCAT standard above. (Reduction in water volume sent to the sewer system means less water has to be treated and pumped to the end user, thereby saving	 Provide low-flow lavatory fixtures that comply with state water conservation guidelines and standards 	 Pre-construction and construction 	SMMUSD					
	 Incorporate into construction contract documents 							
	 Field check to confirm measures are implemented 							
California Attorney General Strategy Energy Efficiency and Renewable Energy Standards: Project shall comply with LEED certified green building standards.	 Comply with, and at times exceed, the requirements of Title 24 	 Pre-construction and construction 	SMMUSD					
	 Implement CHPS (a standard comparable to LEED) best practices at buildings, where applicable 							
	 Incorporate into construction contract documents 							
	 Field check to confirm measures are implemented 							

Table 1 Mitiga	ation Monitoring and Repor	ting Program N	\atrix			
Mitigation Measure	Action Dequired	Manitaring Phone	Responsible	C Initial	Compliance V Date	1
California Attorney General Strategy Energy Efficiency and Renewable Energy Standards: Incorporate on-site renewable energy production (through, e.g., participation in the California Energy Commission's New Solar Homes Partnership). Require project proponents to install solar panels, water reuse systems, and/or other systems to capture energy sources that would otherwise be wasted.	 Action Required Provide thermal insulation 20% greater than the minimum required by the California Energy Code in all new buildings Utilize low-flow appliances on water closets and urinals; a shut-off valve in each restroom; and push button, ADA-metered, self closing faucets 	 Monitoring Phase Pre-construction and construction 	Agency/Party SMMUSD		Daie	Comments
	 at lavatories Provide natural and mechanical ventilation to minimize the use of mechanical air-conditioning 					
	 Install photovoltaic panels at entry, if funding becomes available 					
	 Incorporate into construction contract documents 					
	 Field check to confirm measures are implemented 					
California Attorney General Strategy Energy Efficiency and Renewable Energy Standards: Fund and schedule energy efficiency "tune-ups" of existing buildings by checking, repairing, and readjusting heating, ventilation, air conditioning, lighting, hot water equipment, insulation and weatherization. (Improvement of energy efficiency in existing buildings could offset in part the global warming impacts of new development.)	 Commission to verify that the fundamental building elements and systems for modernized buildings are designed, installed, and calibrated to operate as intended 	 Pre-construction and construction 	SMMUSD			
	 Maintain heating, ventilation, lighting, hot water equipment, insulation and weatherization to keep energy efficiency high 					
	 Incorporate into construction contract documents 					
	 Field check to confirm measures are implemented 					

Table 1 Mitigo	ation Monitoring and Repor	ting Program N	\atrix			
Mitigation Measure	Action Dominad	Manitaring Dhares	Responsible	C Initial	ompliance V Date	erification Comments
California Attorney General Strategy Lighting Efficiency Standards: Require that the project include efficient lighting. (Fluorescent lighting uses approximately 75 percent less energy than incandescent lighting to deliver the same amount of light.)	 Action Required Design lighting in accordance with the recommendations of the Illuminating Engineers Society of North America (IESNA), and lighting power density in accordance with California Energy Code 	 Monitoring Phase Pre-construction and construction 	Agency/Party SMMUSD		Daie	Commenis
	 Include efficient lighting such as a centralized lighting control panel with built-in time clock and photocell interface to control the general and exterior lighting automatically 					
	 Include continuously dimming ballasts in classrooms with fluorescent light fixtures 					
	 Provide lighting controls for dual lighting levels, as well as interface with occupancy and daylight sensors, to comply with the latest California Energy Code requirements 					
	 Incorporate into construction contract documents 					
	 Field check to confirm measures are implemented 					
MM AQ-1. All equipment shall be properly tuned and maintained in accordance with manufacturer's specifications.	 Incorporate into construction contract documents 	 Pre-construction and construction 	SMMUSD			
	 Field check to confirm measures are implemented 					
MM AQ-2. Electrically powered construction activity shall utilize electricity from power poles rather than temporary diesel power generators and/or gasoline	 Incorporate into construction contract documents 	 Pre-construction and construction 	SMMUSD			
power generators (i.e., air compressors) where feasible.	 Field check to confirm measures are implemented 					

Table 1 Mitigo	ation Monitoring and Repo	ting Program N	Natrix			
Mitigation Measure	Action Required	Monitoring Phase	Responsible Agency/Party		Compliance Date	Verification Comments
MM AQ-3. Engine idling from construction equipment such as dozers and haul trucks shall be limited to five minutes.	 Incorporate into construction contract documents Field check to confirm measures are implemented 	 Pre-construction and construction 	SMMUSD		Dule	Comments
MM AQ-4. The construction contractor shall water exposed surfaces three (3) times daily.	 Incorporate into construction contract documents Field check to confirm measures are implemented 	 Pre-construction and construction 	SMMUSD			
Cultural Resources				1	1	
No mitigation measures required.	N/A	N/A	N/A	N/A	N/A	N/A
Geology and Soils			•		•	-
MM GEO-1. As required, SMMUSD shall implement all recommendations included in the Geoseismic/Geotechnical Investigation Report prepared for the Proposed Project (full recommendations are included in Appendix E).	 Incorporate into construction contract documents, as applicable Construction inspection 	 Pre-construction, construction, and operation 	SMMUSD			
Hazards/Hazardous Materials						
MM HAZ-1. Prior to the scheduled demolition of Buildings D, E, F, and G all items identified and listed in Section 4 (Other Hazardous Materials), in addition to materials listed in Table II (ACM), and Table V (Lead) of the Hazardous Materials Survey Report must be removed in accordance with applicable federal, state, and local regulations. Perform a follow-up inspection of Buildings D, E, F, and G prior to demolition to	 Remove ACM and lead prior to demolition Field check to confirm measures are implemented 	 Pre-construction 	SMMUSD			
confirm the hazardous items have been removed to an acceptable level per DTSC requirements before commencing with demolition activities.						
Prior to the scheduled modernization of all Buildings P, Q, and T and the Fire Safety Upgrade activities, all items identified and listed in Section 4 (Other Hazardous Materials), in addition to materials listed in Table II (ACM) and Table V (Lead) of the Hazardous Materials Survey Report must be removed in accordance with applicable federal, state, and local regulations.						
Perform a follow-up inspection of the site prior to the modernization to confirm the hazardous items have been removed to an acceptable level per DTSC requirements before commencing with demolition activities.						

Table 1 Mitigo	ation Monitoring and Repor	ting Program N	\atrix			
Mitigation Measure	Action Required	Monitoring Phase	Responsible Agency/Party	C Initial	Compliance Vo Date	erification Comments
MM HAZ-2. Following the completion of demolition and modernization activities, the Removal Action Work Plan prepared for the Proposed Project will be implemented. Lead and pesticide affected soils identified in the Phase I Environmental Site Assessment Addendum prepared for the Proposed Project would be excavated and disposed of off-campus, and the Proposed Project site would be cleaned to an acceptable level as per DTSC requirements. After confirming that the affected soils has been removed, through the collection of soil samples in the excavation areas, the excavation would be backfilled and	 Implement RAW Plan and remove contaminated soils Conduct human health screen evaluation 	Pre-construction	SMMUSD			
compacted with imported clean soil, and a Completion Report would be backfilled and documenting the removal and present analytical result for the confirmation samples. Soils removed from the Project site will transported in accordance with the Removal Action Work Plan Transportation Plan and will comply with the May 1994 Interim Final Guidance for Preparation of Transportation Plans at Hazardous Substance Release Sites prepared by the California Environmental Protection Agency, DTSC.						
Upon completion of remediation activities, a human health screen evaluation will be conducted on the final confirmation sampling data set to ensure that the detected analytes is at or below the target of $1 \times 10-6$ and that the cumulative Health Index (HI) from any detected analytes is at or below the carcinogenic Health Index of 1.0.						
MM HAZ-3. In the event that previously unknown or unidentified soil and/or groundwater contamination that could present a threat to human health or the environment is encountered during construction in the Proposed Project area, construction activities in the immediate vicinity of the contamination shall cease immediately. If contamination is encountered, a Risk Management Plan (RMP) shall be prepared and implemented that (1) identifies the contaminants of concern and the potential risk each contaminant would pose to human health and the environment during construction and post-development and (2) describes measures to be taken to protect workers, and the public from exposure to potential site hazards. Such measures could include a range of options, including but not limited to, physical site controls during construction, remediation, long-term monitoring, post-development maintenance or access limitations, or some combination thereof. Depending on the nature of contamination, if any, appropriate agencies shall be notified (e.g., City of Santa Monica Fire Department). If needed, a Site Health and Safety Plan that meets Occupational Safety and Health Administration requirements shall be prepared and in place prior to commencement of work in any contaminated area.	 If any unknown hazard is uncovered, cease all activity and prepare and implement a RMP Prepare a SHSP, if necessary 	 Pre-construction and construction 	SMMUSD, SMFD			

Table 1 Mitig	ation Monitoring and Repor	ting Program N	\atrix			
			Responsible		Compliance Verification	
Mitigation Measure	Action Required	Monitoring Phase	Agency/Party	Initial	Date	Comment
MM HAZ-4. Development of the Proposed Project shall require Access	 Conduct AC review and FLS review 	 Pre-construction 	SMMUSD,			
Compliance (AC) review and Fire and Life Safety (FLS) review by the Division of the State Architect prior to approval of the final Proposed Project plans and specifications. Additionally, the Safe School Plan will be reviewed and revised by the SMMUSD, as necessary, to reflect proposed campus improvements.	 Review and revise SSP, as necessary 		Division of the State Architect			
MM HAZ-5. One of the following measures shall be undertaken to reduce the risk of the potential rupture of the 14-inch diameter pipeline in Pearl Street or the 12-	 Install speed bumps or amend Safe School Plan 	 Pre-construction and operation 	SMMUSD			
inch diameter pipeline in 16th Street:	 Teacher education 					
Install speed bumps at entrances to the campus to route water along city streets rather than allowing it to pool on site; or amend the school's Safe School Plan to include training for teachers regarding keeping students away from ruptured pipelines which may undermine roadways and sidewalks.	 Review and revise SSP, as necessary 					
Hydrology and Water Quality		1				
No mitigation measures required.	N/A	N/A	N/A	N/A	N/A	N/A
Land Use and Planning						
No mitigation measures required.	N/A	N/A	N/A	N/A	N/A	N/A
Mineral Resources						
No mitigation measures required.	N/A	N/A	N/A	N/A	N/A	N/A
Noise						
MM NOI-1. Prior to construction, the contractor shall submit a list of equipment and activities required during construction to the SMMUSD in order to ensure proper planning of the most intense construction activities during time periods that would least impact the campus operation.	 Incorporate into construction contract documents 	 Pre-construction 	SMMUSD			
MM NOI-2. All construction equipment shall be in proper operating condition and fitted with the best available factory noise attenuation features.	 Incorporate into construction contract documents 	 Pre-construction and construction 	SMMUSD			
	 Field check to confirm measures are implemented, as necessary 					

Table 1 Mitigo	ation Monitoring and Repor	ting Program N	\atrix			
			Responsible	С	ompliance V	erification
Mitigation Measure	Action Required	Monitoring Phase	Agency/Party	Initial	Date	Comments
MM NOI-3. Sound blankets shall be used on construction equipment where technically feasible, as necessary.	 Incorporate into construction contract documents Field check to confirm measures are implemented, as necessary 	 Pre-construction and construction 	SMMUSD			
MM NOI-4. A construction relations officer shall be appointed by the SMMUSD to act as a public liaison concerning on-site construction activity. If complaints regarding exterior noise are received by the construction relations officer from either persons on campus or adjacent residential uses, SMMUSD shall enforce all mitigation measures and noise maximums that will be included in the construction contract(s). If complaints regarding interior classroom noise levels are received by the construction relations officer, additional intermittent noise monitoring will take place on site to ensure that a sustained noise level equivalent to 50 dBA is not maintained, construction activities must be altered, rescheduled, or reduced to ensure that this noise level is attained.	 Incorporate into construction contract documents Field check to confirm measures are implemented, as necessary 	 Pre-construction and construction 	SMMUSD			
MM NOI-5. Temporary and continuous plywood sound walls of double ¾-inch panel construction, as necessary. To address construction noise impacts on campus, sound walls will be constructed in accordance with the Construction Noise Mitigation Study prepared for the Proposed Project by Newson Brown Acoustics. ¹ The height of the proposed barriers varies based on the recommended height of 2 feet, 9 inches above the higher of either (1) existing tops of windows or (2) construction equipment.	 Include in final project design Incorporate into construction contract documents Construction inspection Maintenance during construction Implement to reduce noise impact to less than significant, as necessary 	 Pre-construction and construction 	SMMUSD			

12

¹ Construction Noise Mitigation Study, Newson Brown Acoustics, LLC. November 18, 2009.

Table 1 Mitig	ation Monitoring and Repor	ting Program N	\atrix			
Mitigation Measure	Action Required	Monitoring Phase	Responsible Agency/Party	C Initial	ompliance V Date	erification Comments
MM NOI-6. Sound blankets (fabric or foam) on sound walls, fences, or building exteriors will be used, as necessary.	 Include in final project design Incorporate into construction contract documents 	 Pre-construction and construction 	SMMUSD		Dale	Comments
	 Construction inspection Implement to reduce noise impact to less than significant, as necessary Maintenance during construction 					
MM NOI-7. Classroom use rescheduling to move active classes away from high noise construction activities will take place, as necessary.	 Incorporate into construction contract documents 	 Pre-construction and construction 	SMMUSD			
	 Implement to reduce noise impact to less than significant, as necessary 					
	 Field check to confirm measures are implemented 					
MM NOI-8. Scheduling of interior high noise construction activities during off school hours will take place, as necessary.	 Incorporate into construction contract documents 	 Pre-construction and construction 	SMMUSD			
	 Implement to reduce noise impact to less than significant, as necessary 					
	 Field check to confirm measures are implemented 					
MM NOI-9. Stagger high noise construction activities from one another, as necessary.	 Incorporate into construction contract documents 	 Pre-construction and construction 	SMMUSD			
	 Implement to reduce noise impact to less than significant, as necessary 					
	 Field check to confirm measures are implemented 					

Table 1 Mitigation Monitoring and Reporting Program Matrix								
Mitigation Measure	Action Required	Monitoring Photos	Responsible Agency/Party	(Initial	Compliance V Date	erification Comments		
MM NOI-10. Active noise-cancelling systems will be used, as necessary.	 Incorporate into construction contract documents 	Monitoring Phase Pre-construction and construction	SMMUSD		Dale	Comments		
	 Implement to reduce noise impact to less than significant, as necessary 							
	 Field check to confirm measures are implemented 							
MM NOI-11. SMMUSD's construction contractors and subcontractors shall be required through contract specifications to locate construction staging areas, construction worker parking, and material stockpiling as far away from vibration- and noise-sensitive sites as possible. Additionally, these activities shall be located away from occupied buildings on campus, occupied residential dwellings adjacent to the campus, and other sensitive receptors, where feasible.	 Incorporate into construction contract documents 	 Pre-construction and construction 	SMMUSD					
	 Implement to reduce noise impact to less than significant, as necessary 							
	 Field check to confirm measures are implemented 							
MM NOI-12 .Upgrade the seals of sensitive receptor's windows and/or doors, as necessary.	 Incorporate into construction contract documents 	 Pre-construction and construction 	SMMUSD					
	 Implement to reduce noise impact to less than significant, as necessary 							
	 Field check to confirm measures are implemented 							
MM NOI-13. Noise-generating mechanical equipment shall not be located on the side of any building which is adjacent to on-site classrooms or facing any off-site	 Incorporate into construction contract documents 	 Pre-construction and construction 	SMMUSD					
residential use. Roof locations may be used when the mechanical equipment is installed within a sound-rated, parapet enclosure, as necessary.	 Implement to reduce noise impact to less than significant, as necessary 							
	 Field check to confirm measures are implemented 							
Population and Housing								
No mitigation measures required.	N/A	N/A	N/A	N/A	N/A	N/A		

Table 1 Mitigation Monitoring and Reporting Program Matrix						
	A offen De swine d		Responsible		Compliance \	1
Mitigation Measure Public Services	Action Required	Monitoring Phase	Agency/Party	Initial	Date	Comments
No mitigation measures required.	N/A	N/A	N/A	N/A	N/A	N/A
Recreation and Parks			11// 1	14/7 (10/7 (11// (
	N/A	N/A	N/A	N1/A	N/A	N/A
No mitigation measures required.	N/A	N/A	N/A	N/A	N/A	N/A
Transportation/Traffic		T	T	r	T	1
MM TRF-1. The SMMUSD shall implement a Construction Impact Traffic Mitigation Plan that includes the following elements:	 Incorporate into construction contract 	 Pre-construction and construction 	SMMUSD, City of Santa			
Public Information Program: A public information program shall be developed to advise motorists and pedestrians, and the JAMS administration, well in advance of impending construction activity. This could include the use of portable message signs and information signs at the construction site.	 Field check to confirm measures are implemented 		Monica			
Coordination with the City, the School, and all Affected Agencies: All construction work shall be coordinated with affected agencies five to ten days prior to the start of the work. SMMUSD shall coordinate with the city in the event that construction detours are needed, construction work encroaches into the public right-of-way, or any use of public streets surrounding the Proposed Project site for construction-related activities is needed. Preconstruction meetings will be held with affected agencies to adequately anticipate and plan for traffic control. Timely notification of schedule changes shall be provided to all involved City departments, such as Police, Fire, Environmental and Public Works Management, and Planning and Community Development.						
Construction Traffic Control Plan: A traffic control plan shall be prepared for the streets (Pearl Street, 17th Street, Ocean Park, and 16th Street) surrounding, and providing access to, the Proposed Project site. The traffic control plan shall address pedestrian and bicycle access, the circulation of automobile traffic and school buses, and off-street parking for construction vehicles. The SMMUSD construction contractor shall be prohibited from substantially limiting pedestrian and bicycle access while construction is underway, without prior approval from the City of Santa Monica. SMMUSD is responsible for adequately planning for and mitigating any activities that are anticipated to disrupt the normal flow of automobile and school bus traffic to and from the JAMS campus. This could include requiring the queuing of trucks on-site and prohibiting trucks from queuing on the streets surrounding the campus. The SMMUSD shall be required to provide adequate off-street						

Table 1 Mitigation Monitoring and Reporting Program Matrix							
			Responsible	onsible Compliance V			
 Mitigation Measure parking for all construction-related vehicles throughout the duration of the Proposed Project. In the event that adequate parking cannot be provided on the construction site, a satellite parking area shall be designated, and a shuttle bus shall be operated to transfer construction workers to and from the campus. Restriction on Construction Trucking Hours: Construction trucking (deliveries and export hauling) shall be performed primarily between the hours of 9:00 AM and 2:30 PM, so as to avoid peak period traffic (7:00AM – 9:00AM and 2:30PM – 6:00PM). The hauling away of demolition debris and the delivery of construction material shall be further scheduled so as to minimize the amount of disruption to the surrounding residential neighborhoods, and the impacts to auto, school bus, bike, and pedestrian traffic flows on the surrounding streets and sidewalks. 	Action Required	Monitoring Phase	Agency/Party	Initial	Date	Comments	
 <u>Emergency Access</u>: Plans and procedures shall be developed to ensure that emergency access to the JAMS campus is maintained at all times during the construction phase. 							
MM TRF-2. The SMMUSD shall be required to provide adequate off-street parking for all employees and visitors to the JAMS campus throughout the duration of construction activities of the Proposed Project. In the event that adequate parking cannot be provided at the Proposed Project site due to displacement of parking spaces by construction activities, a satellite parking area shall be designated, and a shuttle bus shall be operated to transfer employees and visitors to and from the campus.	 Include in final project design Incorporate into construction contract Field check to confirm measures are implemented 	 Pre-construction and construction 	SMMUSD				
Utilities and Service Systems							
No mitigation measures required.	N/A	N/A	N/A	N/A	N/A	N/A	



Privileged and Confidential Attorney Client Communication Attorney Work Product

June 17, 2009

002-11144-05

Mr. Stuart Sam Director of Facility Improvement Projects Santa Monica–Malibu Unified School District 1651 Sixteenth Street Santa Monica, California 90404-3891

Subject: Stage 2 Pipeline Risk Analysis of Eight High-Volume Water Pipelines Located Within 1,500 Feet of John Adams Middle School, 2425 16th Street, Santa Monica, California

Dear Mr. Sam:

LFR Inc. (LFR) is pleased to submit to the Santa Monica–Malibu Unified School District (SMMUSD) this report presenting the results of a Stage 2 pipeline risk analysis for eight highvolume water pipelines located within 1,500 feet of John Adams Middle School located at 2425 16th Street, Santa Monica, California ("the Site"). The portions of the Site undergoing modification are Areas A through G, as shown on Figure 1.

LFR conducted a pipeline search in April 2009 to identify hazardous materials pipelines, natural gas pipelines, and/or high-volume water lines within 1,500 feet of the Site. The pipeline search entailed submitting requests to the state fire marshal, The Gas Company (the local natural gas purveyor), and the City of Santa Monica Public Works Department. The pipeline search did not identify any hazardous materials pipelines or any natural gas pipelines with pressure exceeding 80 pounds per square inch (psi), indicating no further review of either of these pipeline types was necessary. Eight high-volume water lines were identified. The California Department of Education (CDE) considers high-volume water pipelines (defined as pipelines with diameters greater than 12 inches) a potential safety risk that should undergo a risk assessment. This report constitutes the further evaluation of the identified high-volume water lines.

This risk analysis was conducted using the methodology presented in the CDE document titled "Guidance Protocol for School Site Pipeline Risk Analysis," dated February 2007 ("the February 2007 Protocol"). This letter report presents an evaluation of potential hazards to identify imminent health and safety threats posed by the pipelines to students, faculty, and staff within the boundaries of the Site; describes the methodology used to conduct the pipeline risk assessment; and summarizes the findings.

714.444.0111 m 714.444.0117 f

3150 Bristol Street, Suite 250 Costa Mesa, California 92626 Offices Nationwide www.lfr.com



It is our understanding that the CDE requires pipeline risk assessments for schools undergoing significant expansion so that decision makers can assess the incremental cost of mitigating existing site risks and decide whether it is cost effective to invest additional resources in a particular site. The risk posed by 12-inch and 14-inch diameter water pipelines is low and fairly easily mitigated, so it is unclear how small-diameter water pipelines at existing school sites undergoing expansion fit into the CDE risk abatement framework. Because the John Adams Middle School is located close to existing 12-inch and 14-inch diameter pipelines, there is a theoretical risk due to water from a broken water main entering the Site where it could impact students and staff. The risk could be mitigated by installing a barrier (a speed bump) across any break in the street curb that falls within the CDE-defined radius of influence of the pipelines, though this may require re-routing of site stormwater drainage.

Executive Summary

The February 2007 Protocol defines high-volume water lines as lines 12 inches in diameter or greater. This Stage 2 pipeline risk analysis considered the potential impacts associated with a hypothetical worst-case accidental release from the eight active high-volume water pipelines located within 1,500 feet of the Site (Figure 2). Table 1 identifies the locations and diameters of the identified pipelines.

Pipeline Location (Name)	Diameter
Pearl Street	12 inches
16 th Street	14 inches
Ocean Park Boulevard	12 inches
Euclid Street	12 inches
Pico Boulevard	12 inches
20 th Street	16 inches
17 th Street	12 inches
19 th Street	16 inches

Table 1. Location and Diameter of Identified Pipelines

Under the February 2007 Protocol, a water line poses a significant risk to a site if an accidental release can result in a pool (located onsite) with a depth of 1 foot or greater in a five-minute release period. A 1-foot-deep pool could pose a drowning hazard or lead to flooding and subterranean erosion, resulting in subsidence or the formation of a sinkhole on the site. Based on



the risk calculations contained in the February 2007 Protocol, the maximum impact distances for a release are as follows:

- 59 feet for a 12-inch diameter water pipeline;
- 80 feet for a 14-inch diameter water pipeline; and
- 105 feet for a 16-inch diameter water pipeline.

Other than the 12-inch diameter pipeline in 16th Street and the 14-inch diameter pipeline in Pearl Street, none of the high-volume pipelines identified above are located within expected impact distances. Hence, these water pipelines do not pose a significant risk to the Site population.

The 12-inch diameter pipeline in 16th Street and the 14-inch diameter pipeline in Pearl Street may pose a risk to the school population as these pipelines are within the impact distance to the Site. For mitigation, speed bumps could be installed at entrances to the Site that are within 80 feet and 59 feet (respectively) of the pipelines to route water around the school campus on city streets. Additionally, it is recommended that John Adams Middle School amend the school's Hazard Management Plan to include training teachers to keep students away from ruptured pipelines which may be undermining roadways and sidewalks.

Introduction

The California Code of Regulations (CCR) Title 5, Section 14010(h) stipulates that proposed or expanded school sites must not be located near an aboveground water storage tank or within 1,500 feet of the easement of an aboveground or underground pipeline that can pose a safety hazard as determined by a risk analysis study. If the risk analysis shows potential hazards, exemptions to specific sections of these regulations may be granted, as described under CCR Title 5 Sections 14010(u) and 14011(n), if the risks associated with these potential hazards can be mitigated.

Based on information from the Phase I Environmental Screening Assessment for the Site and a CDE Checklist Review conducted by LFR, eight relevant¹ high-volume water pipelines were identified:

- 14-inch diameter water pipeline in Pearl Street
- 12-inch diameter water pipeline in 16th Street
- 12-inch diameter water pipeline in Ocean Park Boulevard
- 12-inch diameter water pipeline in Euclid Street

¹ Other pipelines may have been identified within the 1,500-foot radius of the Site. However, only the pipelines that fell within the parameters of the February 2007 Protocol were evaluated.

- 12-inch diameter water pipeline in Pico Boulevard
- 16-inch diameter water pipeline in 20th Street
- 12-inch diameter water pipeline in 17th Street
- 16-inch diameter water pipeline in 19th Street

Because the SMMUSD proposes to modify the existing school site, a Stage 2 risk analysis is required to assess the potential imminent health and safety risks from hypothetical worst-case accidental releases from these pipelines.

Site and Pipeline Information

The Site consists of the John Adams Middle School campus located at 2425 16th Street, Santa Monica, California. LFR performed a Phase I Environmental Screening Assessment and a pipeline review to identify all pipelines within 1,500 feet of the Site (natural gas, petroleum, and water pipelines). Based on the information contained in the reports, eight high-volume water pipelines were identified. The pipeline locations, diameters, and distances from the Site are listed in Table 2 and shown on Figure 1.

Туре	Diameter	Pipeline Location	Distance from Site
High-Volume Water	14 inches	Pearl Street	25 feet
High-Volume Water	12 inches	16 th Street	40 feet
High-Volume Water	12 inches	Ocean Park Boulevard	490 feet
High-Volume Water	12 inches	Euclid Street	1,235 feet
High-Volume Water	12 inches	Pico Boulevard	1,260 feet
High-Volume Water	16 inches	20 th Street	840 feet
High-Volume Water	12 inches	17 th Street	1,290 feet
High-Volume Water	16 inches	19 th Street	1,300 feet

Table 2. Pipeline Location, Diameter, and Distance from the Site

Risk Assessment Approach

The purpose of a Stage 2 risk analysis is to analyze potential imminent health and safety risks including potential fatalities to students, faculty, and staff at a school site associated with possible



accidental releases from a pipeline. A Stage 2 pipeline risk analysis for water pipelines does not predict future events. The indication of risk developed by a Stage 2 risk analysis (significant or not significant) is intended for use for threat prioritization and planning purposes only.

For new or expanded school sites, the CDE requires that high-volume water pipelines be evaluated as part of a Stage 2 pipeline risk analysis. The February 2007 Protocol defines high-volume water lines as lines that are 12 inches in diameter or greater. According to the February 2007 Protocol, a water line poses a significant risk to a site population if an accidental release can result in a pool (located onsite) with a depth of 1 foot or greater. A 1-foot-deep pool could pose a drowning hazard or could lead to flooding and subterranean erosion, resulting in subsidence or the formation of a sinkhole on the site.

As stated in the February 2007 Protocol, the diameter of a 1-foot-deep pool is calculated assuming a full rupture of the water pipeline for a period of five minutes. If the terrain is relatively flat, the February 2007 Protocol assumes that a circular pool will form from the release point. If the water line is draining into a channel (i.e., a street bordered by a curb system) it is assumed that a rectangular pool will form from the release point. Since the pool is assumed to be displaced by a full diameter towards the school site, the pool diameter is taken as an estimate of the impact distance. However, topographic features of the site and the surrounding area can be considered when evaluating the potential for a pool to accumulate on a site.

Water Pipeline Findings

Pipeline	Impact Distance (flat topography)	Distance from Site	Topography	Potentially Impact Site?
14-inch diameter pipeline in Pearl Street	80 feet	25 feet	Higher/parallel	Yes
12-inch diameter pipeline in 16 th Street	59 feet	40 feet	Parallel	Yes
12-inch diameter pipeline in Ocean Park Boulevard	59 feet	490 feet	Parallel	No
12-inch diameter pipeline in Euclid Street	59 feet	1,235 feet	Lower	No
12-inch diameter pipeline in Pico Boulevard	59 feet	1,260 feet	Parallel	No
16-inch diameter pipeline in 20th Street	105 feet	840 feet	Parallel	No

Table 3. Water Pipeline Potential Impact on Site

Pipeline	Impact Distance (flat topography)	Distance from Site	Topography	Potentially Impact Site?
12-inch diameter pipeline in 17 th Street	59 feet	1,290 feet	Parallel	No
16-inch diameter pipeline in 19th Street	105 feet	1,300 feet	Parallel	No

Based on the February 2007 Protocol, the maximum impact distance of the 12-inch diameter water pipelines is 59 feet, the maximum impact distance of the 14-inch diameter water pipelines is 80 feet, and the maximum impact distance of the 16-inch diameter water pipelines is 105 feet (pipeline risk calculations are provided in Appendix A). The only pipelines within the impact distance determined following the Protocol are the 12-inch diameter pipeline in 16th Street and the 14-inch diameter pipeline in Pearl Street. Since all other water pipelines are located farther than the calculated impact distance from the Site, they do not pose a significant risk to the Site population under the CDE criterion of significant risk.

The 12-inch diameter water pipeline on 16th Street and the 14-inch diameter water pipeline on Pearl Street are in close proximity to the Site, and based on the CDE calculations, both have the potential to form a 1-foot-deep pool onsite. Curbs run along 16th Street and Pearl Street, effectively separating the pipelines from the Site; however, breaks in the curb system (i.e., driveways and other entrances to the Site) may allow water to flow onto the Site and intervening structures.

Conclusions and Recommendations

Based on the February 2007 Protocol, two of the eight high-volume water pipelines located within 1,500 feet of the Site may pose a significant risk to the Site: the 12-inch diameter pipeline in 16th Street and the 14-inch diameter pipeline in Pearl Street. These water pipelines may pose a risk to the Site population as they are both within the calculated impact distance to the Site.

To mitigate potential damage or water pooling caused by a ruptured pipeline near the Site, the following measures could be undertaken:

- Install speed bumps at entrances to the campus to route water along city streets rather than allowing it to pool onsite.
- Amend the school's Hazard Management Plan to include training teachers to keep students away from ruptured pipelines which may be undermining roadways and sidewalks.

A Stage 3 pipeline risk analysis is not required.



Privileged and Confidential Attorney Client Communication Attorney Work Product

Based on LFR's pipeline search and this Stage 2 analysis, the area within 1,500 feet of the proposed Site does not contain one or more pipelines, situated underground or aboveground, that carry hazardous substances, extremely hazardous materials or hazardous wastes, unless the pipeline is a natural gas line that is only used to supply natural gas to the Site or neighborhood or other nearby schools, and no hazardous materials pipelines within 1,500 feet of, or at, the Site pose a safety hazard as determined by a risk analysis study conducted per CDE criteria. There are two water pipelines that may impact the school grounds, though the impact can be mitigated by providing structures to route the water around the campus on city streets.

It has been a pleasure to work with you on this project. If you have any questions concerning the contents of this report or attachments, please call Alice Hale at (510) 652-4500, Stephanie Gentry at (916) 786-2132 or Martin Hamann at (714) 755-7216.

Sincerely,

Martin E. Hamann, PG, CHG, REA II Principal Hydrogeologist California Professional Geologist No. 5482

we Hale

Alice M. Hale Staff II Engineer

Attachments

Figures:1Site Vicinity Map2Pipeline Locations

Appendix: A Pipeline Risk Calculations

References

- California Department of Education (CDE). 2007. Guidance Protocol for School Site Pipeline Risk Analysis. February.
- LFR Inc. (LFR). 2009. Pipelines, Water Tanks, Aboveground Fuel Storage Tanks, and Power Lines, California Department of Education (CDE) Checklist Item, John Adams Middle School, Science and Technology Building and Site Improvements Project, 2425 Sixteenth Street, Santa Monica, California. April 19.

Privileged and Confidential Attorney Client Communication Attorney Work Product

LIMITATIONS

The opinions and recommendations presented in this report are based upon the scope of services, information obtained through performance of the services, and the schedule as agreed upon by LFR and the party for whom this report was originally prepared. This report is an instrument of professional service and was prepared in accordance with the generally accepted standards and level of skill and care under similar conditions and circumstances established by the environmental consulting industry. No representation, warranty or guarantee, expressed or implied, is intended or given. To the extent that LFR relied upon any information prepared by other parties not under contract to LFR, LFR makes no representation as to the accuracy or completeness of such information. LFR is unaware of any material inaccuracies of the information relied on by LFR. This report is expressly for the sole and exclusive use of the party for whom this report was originally prepared for a particular purpose. Only the party for whom this report was originally prepared and/or other specifically named parties have the right to make use of and rely upon this report. Reuse of this report or any portion thereof for other than its intended purpose, or if modified, or if used by third parties, shall be at the user's sole risk.

Results of any investigation or testing and any findings presented in this report apply solely to conditions existing at the time when LFR's investigative work was performed. It must be recognized that any such investigative or testing activities are inherently limited and do not represent a conclusive or complete characterization. Conditions in other parts of the project site may vary from those at the locations where data were collected. LFR's ability to interpret investigation results is related to the availability of the data and the extent of the investigation activities. As such, 100 percent confidence in environmental investigation conclusions cannot reasonably be achieved.

LFR, therefore, does not provide any guarantees, certifications or warranties regarding any conclusions regarding environmental contamination of any such property. Furthermore, nothing contained in this document shall relieve any other party of its responsibility to abide by contract documents and applicable laws, codes, regulations or standards.




Privileged and Confidential Attorney Client Communication Attorney Work Product

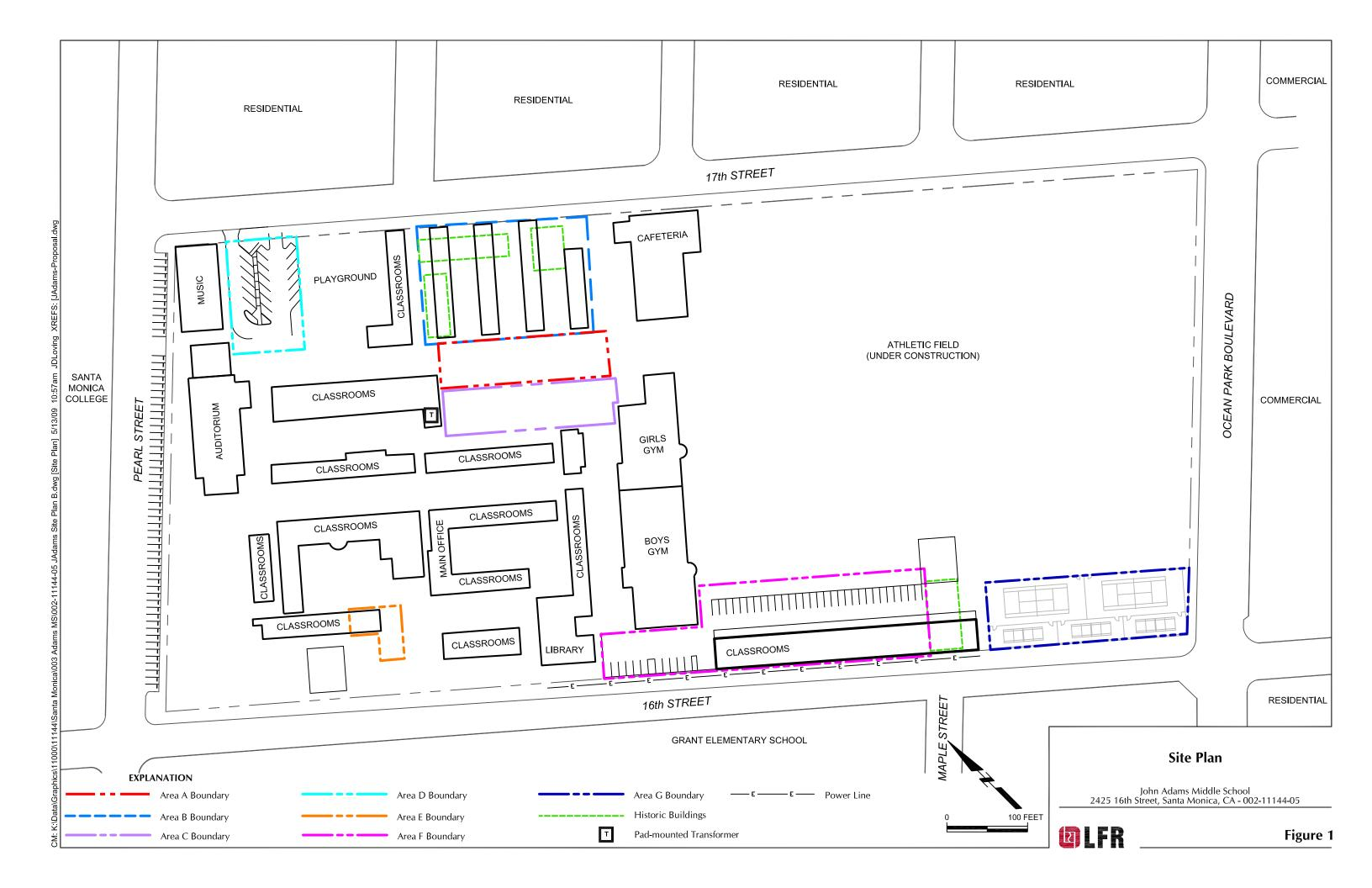
CERTIFICATION

This document has been prepared under the supervision of and reviewed by an LFR Inc. California Registered Geotechnical Engineer and Professional Engineer.

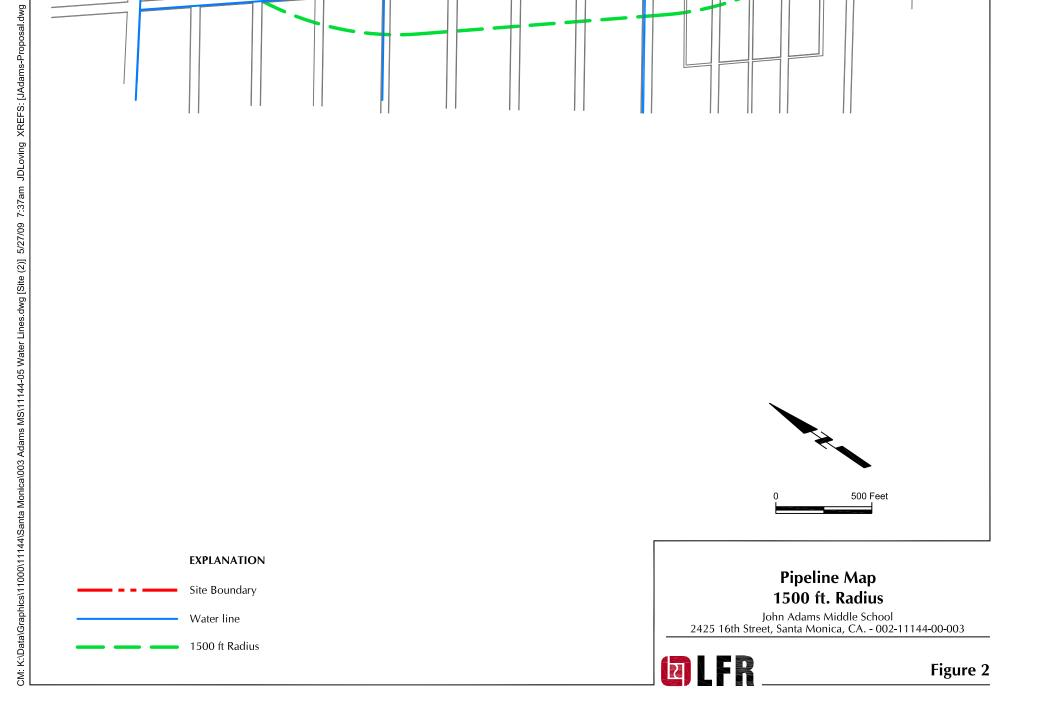
Jeff R. Raines, P.E., G.E. Principal Geotechnical Engineer California Professional Engineer No. C51120 California Registered Geotechnical Engineer No. 2762



FIGURES







APPENDIX A

Pipeline Risk Calculations

12-inch Diameter Water Pipeline

Estimated Water Release Impacts

		Site:	John Adams Middle School
		Pipeline Type:	Water Line
		Pipeline ID:	12-inch water pipelines
	Pipe Di	ameter (inches):	12.00
Water Release Calculations	Value	Units	Data Source
Velocity of water	5	ft/sec	Default Value, p. 4-61
Duration of release	5	min	Default Value, p. 4-61
Pool Depth	1	ft	Default Value, p. 4-61
Nominal Pipe Area	0.79	ft ²	Area = $\pi^* D^2/4$
Release Rate	236	ft ³ /min	(area)*(velocity)*(60 sec/min)
Release Volume	1178	ft ³	(release rate)*(release duration)
Pool Surface Area (1- foot depth)	1178	ft ²	(release volume)/(pool depth)
Impact Distance for Circular Pool (diameter)	39	ft	$D = (4A/\pi)^{-3}.5$
Impact Distance for Rectangular Channel (Diameter) (Width = 20 feet)	59	ft	(pool surface area)/(20 feet)
Water Impacts on Site			
Distance from Water Line to the Site	40	ft	Measured
Will the Water Line Impact the Site (circular pool)? *Assuming flat terrain and no barriers	no		If circular pool diameter is greater than distance from Site, yes
Will the Water Line Impact the Site (rectangular pool)? *Assuming flat terrain and no barriers	yes		If rectangular pool diameter is greater than distance from Site, yes

Notes:

ft = feet ft/sec = feet per second ft² = square feet min = minute

14-inch Diameter Water Pipeline

Estimated Water Release Impacts

· · ·		Site:	John Adams Middle School
		Pipeline Type:	Water Line
		Pipeline ID:	14-inch water pipelines
	Pipe Di	ameter (inches):	14.00
Water Release Calculations	Value	Units	Data Source
Velocity of water	5	ft/sec	Default Value, p. 4-61
Duration of release	5	min	Default Value, p. 4-61
Pool Depth	1	ft	Default Value, p. 4-61
Nominal Pipe Area	1.07	ft ²	Area = $\pi^* D^2/4$
Release Rate	321	ft ³ /min	(area)*(velocity)*(60 sec/min)
Release Volume	1604	ft ³	(release rate)*(release duration)
Pool Surface Area (1- foot depth)	1604	ft ²	(release volume)/(pool depth)
Impact Distance for Circular Pool (diameter)	45	ft	$D = (4A/\pi)^{-1.5}$
Impact Distance for Rectangular Channel (Diameter) (Width = 20 feet)	80	ft	(pool surface area)/(20 feet)
Water Impacts on Site			
Distance from Water Line to the Site	25	ft	Measured
Will the Water Line Impact the Site (circular pool)? *Assuming flat terrain and no barriers	yes		If circular pool diameter is greater than distance from Site, yes
Will the Water Line Impact the Site (rectangular pool)? *Assuming flat terrain and no barriers	yes		If rectangular pool diameter is greater than distance from Site, yes

Notes:

ft = feet ft/sec = feet per second ft2 = square feet min = minute

16-inch Diameter Water Pipeline

Estimated Water Release Impacts

		Site:	John Adams Middle School
		Pipeline Type:	Water Line
		Pipeline ID:	16-inch water pipelines
	Pipe Di	ameter (inches):	16.00
Water Release Calculations	Value	Units	Data Source
Velocity of water	5	ft/sec	Default Value, p. 4-61
Duration of release	5	min	Default Value, p. 4-61
Pool Depth	1	ft	Default Value, p. 4-61
Nominal Pipe Area	1.40	ft ²	Area = $\pi^* D^2/4$
Release Rate	419	ft ³ /min	(area)*(velocity)*(60 sec/min)
Release Volume	2094	ft ³	(release rate)*(release duration)
Pool Surface Area (1- foot depth)	2094	ft ²	(release volume)/(pool depth)
Impact Distance for Circular Pool (diameter)	52	ft	$D = (4A/\pi)^{-1.5}$
Impact Distance for Rectangular Channel (Diameter) (Width = 20 feet)	105	ft	(pool surface area)/(20 feet)
Water Impacts on Site			
Distance from Water Line to the Site	840	ft	Measured
Will the Water Line Impact the Site (circular pool)? *Assuming flat terrain and no barriers	no		If circular pool diameter is greater than distance from Site, yes
Will the Water Line Impact the Site (rectangular pool)? *Assuming flat terrain and no barriers	no		If rectangular pool diameter is greater than distance from Site, yes

Notes:

ft = feet ft/sec = feet per second ft2 = square feet min = minute

APPENDIX F

Client-Supplied Preliminary Title Report









725 South Figueroa Street, Suite 200, Los Angeles, CA 90017 Phone: (213) 488-4300 • Fax: (213) 488-4377

Issuing Policies of Chicago Title Insurance Company

ORDER NO.: 00074155-994-LT2-KD

Orbach Huff Suarez & Henderson LLP 1901 Avenue of the Stars, Suite 575 Los Angeles, CA 90067 ATTN: Katherine S. Eaton Email: keaton@ohshlaw.com Ref: John Adams MS Escrow/Customer Phone: (213) 488-4300

Title Officer: Karl Daly (LA/Comm) Title Officer Phone: (213) 612-4157 Title Officer Fax: (213) 488-4385 Title Officer Email: UnitX59@ctt.com

PROPERTY: 2425 16TH STREET, SANTA MONICA, CA

PRELIMINARY REPORT

In response to the application for a policy of title insurance referenced herein, **Chicago Title Company** hereby reports that it is prepared to issue, or cause to be issued, as of the date hereof, a policy or policies of title insurance describing the land and the estate or interest therein hereinafter set forth, insuring against loss which may be sustained by reason of any defect, lien or encumbrance not shown or referred to as an exception herein or not excluded from coverage pursuant to the printed Schedules, Conditions and Stipulations or Conditions of said policy forms.

The printed Exceptions and Exclusions from the coverage and Limitations on Covered Risks of said policy or policies are set forth in Attachment One. The policy to be issued may contain an arbitration clause. When the Amount of Insurance is less than that set forth in the arbitration clause, all arbitrable matters shall be arbitrated at the option of either the Company or the Insured as the exclusive remedy of the parties. Limitations on Covered Risks applicable to the CLTA and ALTA Homeowner's Policies of Title Insurance which establish a Deductible Amount and a Maximum Dollar Limit of Liability for certain coverages are also set forth in Attachment One. Copies of the policy forms should be read. They are available from the office which issued this report.

This report (and any supplements or amendments hereto) is issued solely for the purpose of facilitating the issuance of a policy of title insurance and no liability is assumed hereby. If it is desired that liability be assumed prior to the issuance of a policy of title insurance, a Binder or Commitment should be requested.

The policy(s) of title insurance to be issued hereunder will be policy(s) of Chicago Title Insurance Company, a Florida corporation.

Please read the exceptions shown or referred to herein and the exceptions and exclusions set forth in Attachment One of this report carefully. The exceptions and exclusions are meant to provide you with notice of matters which are not covered under the terms of the title insurance policy and should be carefully considered.

It is important to note that this preliminary report is not a written representation as to the condition of title and may not list all liens, defects and encumbrances affecting title to the land.

Chicago Title Company

Bv:

Authorized Signature



By resident Attest Michael Gravelle Secretar



725 South Figueroa Street, Suite 200, Los Angeles, CA 90017 Phone: (213) 488-4300 • Fax: (213) 488-4377

PRELIMINARY REPORT

EFFECTIVE DATE: May 30, 2017 at 7:30 a.m.

ORDER NO.: 00074155-994-LT2-KD

The form of policy or policies of title insurance contemplated by this report is:

1. THE ESTATE OR INTEREST IN THE LAND HEREINAFTER DESCRIBED OR REFERRED TO COVERED BY THIS REPORT IS:

Fee Estate

2. TITLE TO SAID ESTATE OR INTEREST AT THE DATE HEREOF IS <u>VESTED IN:</u>

Santa Monica City School District of the County of Los Angeles, as to Parcels 1 and 2;

Burkhard Investment Company, a corporation, as to Parcel 3

3. THE LAND REFERRED TO IN THIS REPORT IS DESCRIBED AS FOLLOWS:

See Exhibit A attached hereto and made a part hereof.

EXHIBIT "A"

LEGAL DESCRIPTION

THE LAND REFERRED TO HEREIN BELOW IS SITUATED SANTA MONICA, IN THE COUNTY OF LOS ANGELES, STATE OF CALIFORNIA, AND IS DESCRIBED AS FOLLOWS:

PARCEL 1:

LOTS 1, 2, 3, 4 AND 5 AND THE NORTHWESTERLY 170 FEET OF LOTS 6 AND 13, AND ALL OF LOTS 14, 15, 16, 17 AND 18 IN BLOCK 43 OF EAST SANTA MONICA, IN THE CITY OF SANTA MONICA, COUNTY OF LOS ANGELES, STATE OF CALIFORNIA, AS PER MAP RECORDED IN <u>BOOK 17, PAGES 95 TO 98 INCLUSIVE</u> <u>MISCELLANEOUS RECORDS</u> OF SAID COUNTY.

PARCEL 2:

LOTS 7 TO 12 BOTH INCLUSIVE IN BLOCK 43 OF EAST SANTA MONICA, IN THE CITY OF SANTA MONICA, COUNTY OF LOS ANGELES, STATE OF CALIFORNIA, AS PER MAP RECORDED IN <u>BOOK 17 PAGES 95 TO 98</u> INCLUSIVE, MISCELLANEOUS RECORDS OF SAID COUNTY:

EXCEPT THE SOUTHEASTERLY 10 FEET OF SAID LOTS, MEASURED AT RIGHT ANGLES TO THE NORTHWESTERLY LINE OF OCEAN PARK BOULEVARD, AS CONVEYED TO THE CITY OF SANTA MONICA FOR STREET PURPOSES, BY DEED RECORDED MARCH 25, 1929 IN BOOK 7461 PAGE 254 OFFICIAL RECORDS.

PARCEL 3:

LOTS 6 AND 13 IN BLOCK 43 OF EAST SANTA MONICA, IN THE CITY OF SANTA MONICA, COUNTY OF LOS ANGELES, STATE OF CALIFORNIA, AS PER MAP RECORDED IN <u>BOOK 17, PAGES 95 TO 98, INCLUSIVE OF</u> <u>MISCELLANEOUS RECORDS</u>, OF SAID COUNTY.

EXCEPT THE NORTHWESTERLY 170 FEET OF SAID LOTS.

APN: **4273-024-900**

EXCEPTIONS

AT THE DATE HEREOF, ITEMS TO BE CONSIDERED AND EXCEPTIONS TO COVERAGE IN ADDITION TO THE PRINTED EXCEPTIONS AND EXCLUSIONS IN SAID POLICY FORM WOULD BE AS FOLLOWS:

- A. Property taxes, which are a lien not yet due and payable, including any assessments collected with taxes to be levied for the fiscal year 2017-2018.
- B. There were no taxes levied for the fiscal year 2016-2017 as the property was vested in a public entity.
- C. The lien of supplemental or escaped assessments of property taxes, if any, made pursuant to the provisions of Chapter 3.5 (commencing with Section 75) or Part 2, Chapter 3, Articles 3 and 4, respectively, of the Revenue and Taxation Code of the State of California as a result of the transfer of title to the vestee named in Schedule A or as a result of changes in ownership or new construction occurring prior to Date of Policy.
- 1. Easement(s) for the purpose(s) shown below and rights incidental thereto, as granted in a document:

Granted to:	City of Santa Monica
Purpose:	street
Recording Date:	January 24, 1910
Recording No:	Book 4022, Page 124, of Deeds
Affects:	the northerly 15 feet of Lots 1 and 18
	-

Affects: Parcel 1

2. Easement(s) for the purpose(s) shown below and rights incidental thereto, as granted in a document:

Granted to:	City of Santa Monica, a municipal corporation
Purpose:	street
Recording Date:	December 5, 1934
Recording No:	1163, in Book 13063 Page 375, Official Records
Affects:	the southeasterly 30 feet of said Lots 6 and 13

This Company will require that a certified copy of the resolution vacating this street be recorded.

Affects: Parcel 3

3. Easement(s) for the purpose(s) shown below and rights incidental thereto, as granted in a document:

Granted to:	City of Santa Monica, a municipal corporation
Purpose:	street
Recording Date:	December 12, 1934
Recording No:	714, in Book 13139, Page 214, Official Records
Affects:	the southeasterly 30 feet of the northwesterly 170 feet of said Lots 6 and 13

This Company will require that a certified copy of the resolution vacating this street be recorded.

Affects: Parcel 1

EXCEPTIONS (Continued)

4. Easement(s) for the purpose(s) shown below and rights incidental thereto, as granted in a document:

Granted to: Purpose:	Southern California Edison Company, a corporation public utilities
Recording Date: Recording No: Affects:	November 14, 1968 <u>3102, Official Records</u> that portion of said land described therein
Affects:	Parcels 1 and 3

5. Easement(s) for the purpose(s) shown below and rights incidental thereto, as granted in a document:

Granted to: Purpose: Recording Date: Recording No: Affects:	Southern California Edison Company, a corporation public utilities March 14, 1991 <u>91-364831, Official Records</u> that portion of said land described therein
Affects:	Parcel 2

6. Any claims for mechanics' or materialman's liens on said Land that may be recorded, by reason of a recent work of improvement that is disclosed by the document shown below

Entitled:	Notice of Completion
Recording Date:	February 22, 2017
Recording No:	20170208819, Official Records

- 7. Please be advised that our search did not disclose any open Deeds of Trust of record. If you should have knowledge of any outstanding obligation, please contact the Title Department immediately for further review prior to closing.
- 8. Water rights, claims or title to water, whether or not disclosed by the public records.
- 9. Matters which may be disclosed by an inspection and/or by a correct ALTA/NSPS Land Title Survey of said Land that is satisfactory to the Company, and/or by inquiry of the parties in possession thereof.
- 10. Any rights of the parties in possession of a portion of, or all of, said Land, which rights are not disclosed by the public records.

The Company will require, for review, a full and complete copy of any unrecorded agreement, contract, license and/or lease, together with all supplements, assignments and amendments thereto, before issuing any policy of title insurance without excepting this item from coverage.

The Company reserves the right to except additional items and/or make additional requirements after reviewing said documents.

EXCEPTIONS (Continued)

PLEASE REFER TO THE "INFORMATIONAL NOTES" AND "REQUIREMENTS" SECTIONS WHICH FOLLOW FOR INFORMATION NECESSARY TO COMPLETE THIS TRANSACTION.

END OF EXCEPTIONS

REQUIREMENTS SECTION

1. This Company will require evidence of compliance with the statutory limitations incident to the governmental agency named below, with reference to any conveyance of an interest in the Land this Company will be asked to record and/or rely upon in the issuance of any form of title insurance.

Governmental agency: Santa Monica City School District of the County of Los Angeles

2. The Company will require the following documents for review prior to the issuance of any title insurance assurance predicated upon a conveyance or encumbrance by the suspended corporation or LLC named below:

Name of Corporation or LLC: Burkhard Investment Company

- a) A Certificate of Revivor
- b) A Certificate of Relief from Voidability
- c) Confirmation that there is no court order voiding the contract upon which the conveyance is based.

The Company reserves the right to add additional items or make further requirements after review of the requested documentation.

END OF REQUIREMENTS

INFORMATIONAL NOTES SECTION

- 1. None of the items shown in this report will cause the Company to decline to attach CLTA Endorsement Form 100 to an Extended Coverage Loan Policy, when issued.
- 2. The Company is not aware of any matters which would cause it to decline to attach CLTA Endorsement Form 116 indicating that there is located on said Land Commercial properties, known as 2425 16th Street, located within the city of Santa Monica, California, to an Extended Coverage Loan Policy.
- 3. Note: The policy of title insurance will include an arbitration provision. The Company or the insured may demand arbitration. Arbitrable matters may include, but are not limited to, any controversy or claim between the Company and the insured arising out of or relating to this policy, any service of the Company in connection with its issuance or the breach of a policy provision or other obligation. Please ask your escrow or title officer for a sample copy of the policy to be issued if you wish to review the arbitration provisions and any other provisions pertaining to your Title Insurance coverage.

END OF INFORMATIONAL NOTES

Karl Daly (LA/Comm)/mn

FIDELITY NATIONAL FINANCIAL

PRIVACY NOTICE

At Fidelity National Financial, Inc., we respect and believe it is important to protect the privacy of consumers and our customers. This Privacy Notice explains how we collect, use, and protect any information that we collect from you, when and to whom we disclose such information, and the choices you have about the use of that information. A summary of the Privacy Notice is below, and we encourage you to review the entirety of the Privacy Notice following this summary. You can opt-out of certain disclosures by following our opt-out procedure set forth at the end of this Privacy Notice.

Types of Information Collected. You may provide us with certain personal information about you, like your contact information, address demographic information, social security number (SSN), driver's license, passport, other government ID numbers and/or financial information. We may also receive browsing information from your Internet browser, computer and/or mobile device if you visit or use our websites or applications.	How Information is Collected. We may collect personal information from you via applications, forms, and correspondence we receive from you and others related to our transactions with you. When you visit our websites from your computer or mobile device, we automatically collect and store certain information available to us through your Internet browser or computer equipment to optimize your website experience.			
Use of Collected Information. We request and use your personal information to provide products and services to you, to improve our products and services, and to communicate with you about these products and services. We may also share your contact information with our affiliates for marketing purposes.	When Information Is Disclosed. We may disclose your information to our affiliates and/or nonaffiliated parties providing services for you or us, to law enforcement agencies or governmental authorities, as required by law, and to parties whose interest in title must be determined.			
Choices With Your Information. Your decision to submit information to us is entirely up to you. You can opt-out of certain disclosure or use of your information or choose to not provide any personal information to us.	Information From Children. We do not knowingly collect information from children who are under the age of 13, and our website is not intended to attract children.			
Privacy Outside the Website. We are not responsible for the privacy practices of third parties, even if our website links to those parties' websites.	International Users. By providing us with you information, you consent to its transfer, processing and storage outside of your country of residence, as well as the fact that we will handle such information consistent with this Privacy Notice.			
The California Online Privacy Protection Act. Some FNF companies provide services to mortgage loan servicers and, in some cases, their websites collect information on behalf of mortgage loan servicers. The mortgage loan servicer is responsible for taking action or making changes to any consumer information submitted through those websites.				
Your Consent To This Privacy Notice. By submitting information to us or by using our website, you are accepting and agreeing to the terms of this Privacy Notice.	Access and Correction; Contact Us. If you desire to contact us regarding this notice or your information, please contact us at privacy@fnf.com or as directed at the end of this Privacy Notice.			

FIDELITY NATIONAL FINANCIAL, INC. PRIVACY NOTICE

Fidelity National Financial, Inc. and its majority-owned subsidiary companies providing title insurance, real estate- and loan-related services (collectively, "FNF", "our" or "we") respect and are committed to protecting your privacy. We will take reasonable steps to ensure that your Personal Information and Browsing Information will only be used in compliance with this Privacy Notice and applicable laws. This Privacy Notice is only in effect for Personal Information and Browsing Information collected and/or owned by or on behalf of FNF, including Personal Information and Browsing Information collected through any FNF website, online service or application (collectively, the "Website").

Types of Information Collected

We may collect two types of information from you: Personal Information and Browsing Information.

Personal Information. FNF may collect the following categories of Personal Information:

- contact information (e.g., name, address, phone number, email address);
- demographic information (e.g., date of birth, gender, marital status);
- social security number (SSN), driver's license, passport, and other government ID numbers;
- financial account information; and
- other personal information needed from you to provide title insurance, real estate- and loan-related services to you.

Browsing Information. FNF may collect the following categories of Browsing Information:

- Internet Protocol (or IP) address or device ID/UDID, protocol and sequence information;
- browser language and type;
- domain name system requests;
- browsing history, such as time spent at a domain, time and date of your visit and number of clicks;
- http headers, application client and server banners; and
- operating system and fingerprinting data.

How Information is Collected

In the course of our business, we may collect Personal Information about you from the following sources:

- applications or other forms we receive from you or your authorized representative;
- the correspondence you and others send to us;
- information we receive through the Website;
- information about your transactions with, or services performed by, us, our affiliates or nonaffiliated third parties; and
- information from consumer or other reporting agencies and public records maintained by governmental entities that we obtain directly from those entities, our affiliates or others.

If you visit or use our Website, we may collect *Browsing Information* from you as follows:

- <u>Browser Log Files</u>. Our servers automatically log each visitor to the Website and collect and record certain browsing information about each visitor. The Browsing Information includes generic information and reveals nothing personal about the user.
- Cookies. When you visit our Website, a "cookie" may be sent to your computer. A cookie is a small piece of data that is sent to your Internet browser from a web server and stored on your computer's hard drive. When you visit a website again, the cookie allows the website to recognize your computer. Cookies may store user preferences and other information. You can choose whether or not to accept cookies by changing your Internet browser settings, which may impair or limit some functionality of the Website.

Use of Collected Information

Information collected by FNF is used for three main purposes:

- To provide products and services to you or any affiliate or third party who is obtaining services on your behalf or in connection with a transaction involving you.
- To improve our products and services.
- To communicate with you and to inform you about our, our affiliates' and third parties' products and services, jointly or independently.

When Information Is Disclosed

We may provide your Personal Information (excluding information we receive from consumer or other credit reporting agencies) and Browsing Information to various individuals and companies, as permitted by law, without obtaining your prior authorization. Such laws do not allow consumers to restrict these disclosures. Please see the section "Choices With Your Personal Information" to learn how to limit the discretionary disclosure of your Personal Information and Browsing Information.

Disclosures of your Personal Information may be made to the following categories of affiliates and nonaffiliated third parties:

- to third parties to provide you with services you have requested, and to enable us to detect or prevent criminal activity, fraud, material misrepresentation, or nondisclosure;
- to our affiliate financial service providers for their use to market their products or services to you;
- to nonaffiliated third party service providers who provide or perform services on our behalf and use the disclosed information only in connection with such services;
- to nonaffiliated third party service providers with whom we perform joint marketing, pursuant to an agreement with them to market financial products or services to you;
- to law enforcement or other governmental authority in connection with an investigation, or civil or criminal subpoena or court order;
- to lenders, lien holders, judgment creditors, or other parties claiming an interest in title whose claim or interest must be determined, settled, paid, or released prior to closing; and

• other third parties for whom you have given us written authorization to disclose your Personal Information.

We may disclose Personal Information and/or Browsing Information when required by law or in the good-faith belief that such disclosure is necessary to:

- comply with a legal process or applicable laws;
- enforce this Privacy Notice;
- investigate or respond to claims that any material, document, image, graphic, logo, design, audio, video or any other information provided by you violates the rights of a third party; or
- protect the rights, property or personal safety of FNF, its users or the public.

We maintain reasonable safeguards to keep your Personal Information secure. When we provide Personal Information to our affiliates or third party service providers as discussed in this Privacy Notice, we expect that these parties process such information in compliance with our Privacy Notice or in a manner that is in compliance with applicable privacy laws. The use of your information by a business partner may be subject to that party's own Privacy Notice. Unless permitted by law, we do not disclose information we collect from consumer or credit reporting agencies with our affiliates or others without your consent.

We reserve the right to transfer your Personal Information, Browsing Information, and any other information, in connection with the sale or other disposition of all or part of the FNF business and/or assets, or in the event of our bankruptcy, reorganization, insolvency, receivership or an assignment for the benefit of creditors. You expressly agree and consent to the use and/or transfer of the foregoing information in connection with any of the above described proceedings. We cannot and will not be responsible for any breach of security by a third party or for any actions of any third party that receives any of the information that is disclosed to us.

Choices With Your Information

Whether you submit Personal Information or Browsing Information to FNF is entirely up to you. If you decide not to submit Personal Information or Browsing Information, FNF may not be able to provide certain services or products to you. The uses of your Personal Information and/or Browsing Information that, by law, you cannot limit, include:

- for our everyday business purposes to process your transactions, maintain your account(s), to respond to law
- enforcement or other governmental authority in connection with an investigation, or civil or criminal subpoenas or court
- orders, or report to credit bureaus;
- for our own marketing purposes;
- for joint marketing with financial companies; and
- for our affiliates' everyday business purposes information about your transactions and experiences.

You may choose to prevent FNF from disclosing or using your Personal Information and/or Browsing Information under the following circumstances ("opt-out"):

- for our affiliates' everyday business purposes information about your creditworthiness; and
- for our affiliates to market to you.

To the extent permitted above, you may opt-out of disclosure or use of your Personal Information and Browsing Information by notifying us by one of the methods at the end of this Privacy Notice. We do not share your personal information with non-affiliates for their direct marketing purposes.

For California Residents: We will not share your Personal Information and Browsing Information with nonaffiliated third parties, except as permitted by California law. Currently, our policy is that we do not recognize "do not track" requests from Internet browsers and similar devices.

For Nevada Residents: You may be placed on our internal Do Not Call List by calling (888) 934-3354 or by contacting us via the information set forth at the end of this Privacy Notice. Nevada law requires that we also provide you with the following contact information: Bureau of Consumer Protection, Office of the Nevada Attorney General, 555 E. Washington St., Suite 3900, Las Vegas, NV 89101; Phone number: (702) 486-3132; email: BCPINFO@ag.state.nv.us.

For Oregon Residents: We will not share your Personal Information and Browsing Information with nonaffiliated third parties for marketing purposes, except after you have been informed by us of such sharing and had an opportunity to indicate that you do not want a disclosure made for marketing purposes.

For Vermont Residents: We will not share your Personal Information and Browsing Information with nonaffiliated third parties, except as permitted by Vermont law, such as to process your transactions or to maintain your account. In addition, we will not share information about your creditworthiness with our affiliates except with your authorization. For joint marketing in Vermont, we will only disclose your name, contact information and information about your transactions.

Information From Children

The Website is meant for adults and is not intended or designed to attract children under the age of thirteen (13). We do not collect Personal Information from any person that we know to be under the age of thirteen (13) without permission from a parent or guardian. By using the Website, you affirm that you are over the age of 13 and will abide by the terms of this Privacy Notice.

Privacy Outside the Website

The Website may contain links to other websites. FNF is not and cannot be responsible for the privacy practices or the content of any of those other websites.

International Users

FNF's headquarters is located within the United States. If you reside outside the United States or are a citizen of the European Union, please note that we may transfer your Personal Information and/or Browsing Information outside of your country of residence or the European Union for any of the purposes described in this Privacy Notice. By providing FNF with your Personal Information and/or Browsing Information, you consent to our collection and transfer of such information in accordance with this Privacy Notice.

The California Online Privacy Protection Act

FNF Privacy Statement (Eff. 5/1/2015) Last Updated March 1, 2017 MISC0219 (DSI Rev. 3/2/17) For some FNF websites, such as the Customer CareNet ("CCN"), FNF is acting as a third party service provider to a mortgage loan servicer. In those instances, we may collect certain information on behalf of that mortgage loan servicer via the website. The information which we may collect on behalf of the mortgage loan servicer is as follows:

- first and last name;
- property address;
- user name and password;
- loan number;
- social security number masked upon entry;
- email address;
- three security questions and answers; and
- IP address.

The information you submit through the website is then transferred to your mortgage loan servicer by way of CCN. The mortgage loan servicer is responsible for taking action or making changes to any consumer information submitted through this website. For example, if you believe that your payment or user information is incorrect, you must contact your mortgage loan servicer.

CCN does not share consumer information with third parties, other than (1) those with which the mortgage loan servicer has contracted to interface with the CCN application, or (2) law enforcement or other governmental authority in connection with an investigation, or civil or criminal subpoenas or court orders. All sections of this Privacy Notice apply to your interaction with CCN, except for the sections titled "Choices with Your Information" and "Access and Correction." If you have questions regarding the choices you have with regard to your personal information or how to access or correct your personal information, you should contact your mortgage loan servicer.

Your Consent To This Privacy Notice

By submitting Personal Information and/or Browsing Information to FNF, you consent to the collection and use of the information by us in compliance with this Privacy Notice. Amendments to the Privacy Notice will be posted on the Website. Each time you provide information to us, or we receive information about you, following any amendment of this Privacy Notice will signify your assent to and acceptance of its revised terms for all previously collected information and information collected from you in the future. We may use comments, information or feedback that you submit to us in any manner that we may choose without notice or compensation to you.

Accessing and Correcting Information; Contact Us

If you have questions, would like to access or correct your Personal Information, or want to opt-out of information sharing with our affiliates for their marketing purposes, please send your requests to privacy@fnf.com or by mail or phone to:

Fidelity National Financial, Inc. 601 Riverside Avenue Jacksonville, Florida 32204 Attn: Chief Privacy Officer (888) 934-3354

Notice of Available Discounts

Pursuant to Section 2355.3 in Title 10 of the California Code of Regulations Fidelity National Financial, Inc. and its subsidiaries ("FNF") must deliver a notice of each discount available under our current rate filing along with the delivery of escrow instructions, a preliminary report or commitment. Please be aware that the provision of this notice does not constitute a waiver of the consumer's right to be charged the field rate. As such, your transaction may not qualify for the below discounts.

You are encouraged to discuss the applicability of one or more of the below discounts with a Company representative. These discounts are generally described below; consult the rate manual for a full description of the terms, conditions and requirements for each discount. These discounts only apply to transaction involving services rendered by the FNF Family of Companies. This notice only applies to transactions involving property improved with a one-to-four family residential dwelling.

FNF Underwritten Title Company CTC - Chicago Title Company

<u>FNF Underwriter</u> CTIC - Chicago Title Insurance Company

Available Discounts

CREDIT FOR PRELIMINARY REPORTS AND/OR COMMITMENTS ON SUBSEQUENT POLICIES (CTIC)

Where no major change in the title has occurred since the issuance of the original report or commitment, the order may be reopened within 12 months and all or a portion of the charge previously paid for the report or commitment may be credited on a subsequent policy charge within the following time period from the date of the report.

DISASTER LOANS (CTIC)

The charge for a lender's Policy (Standard or Extended coverage) covering the financing or refinancing by an owner of record, within 24 months of the date of a declaration of a disaster area by the government of the United States or the State of California on any land located in said area, which was partially or totally destroyed in the disaster, will be 50% of the appropriate title insurance rate.

CHURCHES OR CHARITABLE NON-PROFIT ORGANIZATIONS (CTIC)

On properties used as a church or for charitable purposes within the scope of the normal activities of such entities, provided said charge is normally the church's obligation the charge for an owner's policy shall be 50% to 70% of the appropriate title insurance rate, depending on the type of coverage selected. The charge for a lender's policy shall be 40% to 50% of the appropriate title insurance rate, depending on the type of coverage selected.

EMPLOYEE RATE (CTC and CTIC)

No charge shall be made to employees (including employees on approved retirement) of the Company or its underwritten, subsidiary title companies for policies or escrow services in connection with financing, refinancing, sale or purchase of the employees' bona fide home property. Waiver of such charges is authorized only in connection with those costs which the employee would be obligated to pay, by established custom, as a party to the transaction.

ATTACHMENT ONE

CALIFORNIA LAND TITLE ASSOCIATION STANDARD COVERAGE POLICY – 1990

EXCLUSIONS FROM COVERAGE

The following matters are expressly excluded from the coverage of this policy and the Company will not pay loss or damage, costs, attorneys' fees or expenses which arise by reason of:

- (a) Any law, ordinance or governmental regulation (including but not limited to building or zoning laws, ordinances, or regulations) restricting, regulating, prohibiting or relating (i) the occupancy, use, or enjoyment of the land; (ii) the character, dimensions or location of any improvement now or hereafter erected on the land; (iii) a separation in ownership or a change in the dimensions or area of the land or any parcel of which the land is or was a part; or (iv) environmental protection, or the effect of any violation of these laws, ordinances or governmental regulations, except to the extent that a notice of the enforcement thereof or a notice of a defect, lien, or encumbrance resulting from a violation or alleged violation affecting the land has been recorded in the public records at Date of Policy.
 - (b) Any governmental police power not excluded by (a) above, except to the extent that a notice of the exercise thereof or notice of a defect, lien or encumbrance resulting from a violation or alleged violation affecting the land has been recorded in the public records at Date of Policy.
- 2. Rights of eminent domain unless notice of the exercise thereof has been recorded in the public records at Date of Policy, but not excluding from coverage any taking which has occurred prior to Date of Policy which would be binding on the rights of a purchaser for value without knowledge.
- 3. Defects, liens, encumbrances, adverse claims or other matters:
- (a) whether or not recorded in the public records at Date of Policy, but created, suffered, assumed or agreed to by the insured claimant;
 - (b) not known to the Company, not recorded in the public records at Date of Policy, but known to the insured claimant and not disclosed in writing to the Company by the insured claimant prior to the date the insured claimant became an insured under this policy;
 - (c) resulting in no loss or damage to the insured claimant;
 - (d) attaching or created subsequent to Date of Policy; or
 - (e) resulting in loss or damage which would not have been sustained if the insured claimant had paid value for the insured mortgage or for the estate or interest insured by this policy.
- 4. Unenforceability of the lien of the insured mortgage because of the inability or failure of the insured at Date of Policy, or the inability or failure of any subsequent owner of the indebtedness, to comply with the applicable doing business laws of the state in which the land is situated.
- 5. Invalidity or unenforceability of the lien of the insured mortgage, or claim thereof, which arises out of the transaction evidenced by the insured mortgage and is based upon usury or any consumer credit protection or truth in lending law.
- 6. Any claim, which arises out of the transaction vesting in the insured the estate of interest insured by this policy or the transaction creating the interest of the insured lender, by reason of the operation of federal bankruptcy, state insolvency or similar creditors' rights laws.

EXCEPTIONS FROM COVERAGE - SCHEDULE B, PART I

This policy does not insure against loss or damage (and the Company will not pay costs, attorneys' fees or expenses) which arise by reason of:

1. Taxes or assessments which are not shown as existing liens by the records of any taxing authority that levies taxes or assessments on real property or by the public records.

Proceedings by a public agency which may result in taxes or assessments, or notices of such proceedings, whether or not shown by the records of such agency or by the public records.

- 2. Any facts, rights, interests, or claims which are not shown by the public records but which could be ascertained by an inspection of the land or which may be asserted by persons in possession thereof.
- 3. Easements, liens or encumbrances, or claims thereof, not shown by the public records.
- 4. Discrepancies, conflicts in boundary lines, shortage in area, encroachments, or any other facts which a correct survey would disclose, and which are not shown by the public records.
- 5. (a) Unpatented mining claims; (b) reservations or exceptions in patents or in Acts authorizing the issuance thereof; (c) water rights, claims or title to water, whether or not the matters excepted under (a), (b) or (c) are shown by the public records.
- 6. Any lien or right to a lien for services, labor or material not shown by the public records.

CLTA HOMEOWNER'S POLICY OF TITLE INSURANCE (12-02-13) ALTA HOMEOWNER'S POLICY OF TITLE INSURANCE

EXCLUSIONS

In addition to the Exceptions in Schedule B, You are not insured against loss, costs, attorneys' fees, and expenses resulting from:

- 1. Governmental police power, and the existence or violation of those portions of any law or government regulation concerning:
 - a. building;
 - b. zoning;
 - c. land use;
 - d. improvements on the Land;
 - e. land division; and
 - f. environmental protection.
 - This Exclusion does not limit the coverage described in Covered Risk 8.a., 14, 15, 16, 18, 19, 20, 23 or 27.
- 2. The failure of Your existing structures, or any part of them, to be constructed in accordance with applicable building codes. This Exclusion does not limit the coverage described in Covered Risk 14 or 15.
- The right to take the Land by condemning it. This Exclusion does not limit the coverage described in Covered Risk 17.
 Risks:
 - a. that are created, allowed, or agreed to by You, whether or not they are recorded in the Public Records;
 - b. that are Known to You at the Policy Date, but not to Us, unless they are recorded in the Public Records at the Policy Date;

- c. that result in no loss to You; or
- d. that first occur after the Policy Date this does not limit the coverage described in Covered Risk 7, 8.e., 25, 26, 27 or 28.
- Failure to pay value for Your Title.
- 6. Lack of a right:

5.

- a. to any land outside the area specifically described and referred to in paragraph 3 of Schedule A; and
- b. in streets, alleys, or waterways that touch the Land.
- This Exclusion does not limit the coverage described in Covered Risk 11 or 21.
- 7. The transfer of the Title to You is invalid as a preferential transfer or as a fraudulent transfer or conveyance under federal bankruptcy, state insolvency, or similar creditors' rights laws.
- 8. Contamination, explosion, fire, flooding, vibration, fracturing, earthquake, or subsidence.
- 9. Negligence by a person or an Entity exercising a right to extract or develop minerals, water, or any other substances.

LIMITATIONS ON COVERED RISKS

Your insurance for the following Covered Risks is limited on the Owner's Coverage Statement as follows:

• For Covered Risk 16, 18, 19, and 21 Your Deductible Amount and Our Maximum Dollar Limit of Liability shown in Schedule A.

The deductible amounts and maximum dollar limits shown on Schedule A are as follows:

		Our Maximum Dollar
	Your Deductible Amount	Limit of Liability
	1.00% % of Policy Amount Shown in Schedule A or	
Covered Risk 16:	\$2,500.00 (whichever is less)	\$ 10,000.00
	1.00% % of Policy Amount Shown in Schedule A or	
Covered Risk 18:	\$5,000.00 (whichever is less)	\$ 25,000.00
	1.00% of Policy Amount Shown in Schedule A or	
Covered Risk 19:	\$5,000.00 (whichever is less)	\$ 25,000.00
	1.00% of Policy Amount Shown in Schedule A or	
Covered Risk 21:	\$2,500.00 (whichever is less)	\$ 5,000.00

2006 ALTA LOAN POLICY (06-17-06)

EXCLUSIONS FROM COVERAGE

The following matters are expressly excluded from the coverage of this policy, and the Company will not pay loss or damage, costs, attorneys' fees, or expenses that arise by reason of:

- 1. (a) Any law, ordinance, permit, or governmental regulation (including those relating to building and zoning) restricting, regulating, prohibiting, or relating to
 - (i) the occupancy, use, or enjoyment of the Land;
 - (ii) the character, dimensions, or location of any improvement erected on the Land;
 - (iii) the subdivision of land; or
 - (iv) environmental protection;

or the effect of any violation of these laws, ordinances, or governmental regulations. This Exclusion 1(a) does not modify or limit the coverage provided under Covered Risk 5.

- (b) Any governmental police power. This Exclusion 1(b) does not modify or limit the coverage provided under Covered Risk 6.
- 2. Rights of eminent domain. This Exclusion does not modify or limit the coverage provided under Covered Risk 7 or 8.
- 3. Defects, liens, encumbrances, adverse claims, or other matters
 - (a) created, suffered, assumed, or agreed to by the Insured Claimant;
 - (b) not Known to the Company, not recorded in the Public Records at Date of Policy, but Known to the Insured Claimant and not disclosed in writing to the Company by the Insured Claimant prior to the date the Insured Claimant became an Insured under this policy;
 - (c) resulting in no loss or damage to the Insured Claimant;
 - (d) attaching or created subsequent to Date of Policy (however, this does not modify or limit the coverage provided under Covered Risk 11, 13 or 14); or
 - (e) resulting in loss or damage that would not have been sustained if the Insured Claimant had paid value for the Insured Mortgage.
- 4. Unenforceability of the lien of the Insured Mortgage because of the inability or failure of an Insured to comply with applicable doing-business laws of the state where the Land is situated.
- 5. Invalidity or unenforceability in whole or in part of the lien of the Insured Mortgage that arises out of the transaction evidenced by the Insured Mortgage and is based upon usury or any consumer credit protection or truth-in-lending law.
- 6. Any claim, by reason of the operation of federal bankruptcy, state insolvency, or similar creditors' rights laws, that the transaction creating the lien of the Insured Mortgage, is
 - (a) a fraudulent conveyance or fraudulent transfer, or
 - (b) a preferential transfer for any reason not stated in Covered Risk 13(b) of this policy.
- Any lien on the Title for real estate taxes or assessments imposed by governmental authority and created or attaching between Date of Policy and the date of recording of the Insured Mortgage in the Public Records. This Exclusion does not modify or limit the coverage provided under Covered Risk 11(b).

The above policy form may be issued to afford either Standard Coverage or Extended Coverage. In addition to the above Exclusions from Coverage, the Exceptions from Coverage in a Standard Coverage policy will also include the following Exceptions from Coverage:

EXCEPTIONS FROM COVERAGE

(Except as provided in Schedule B - Part II,(t(or T)his policy does not insure against loss or damage, and the Company will not pay costs, attorneys' fees or expenses, that arise by reason of:

(PART I

(The above policy form may be issued to afford either Standard Coverage or Extended Coverage. In addition to the above Exclusions from Coverage, the Exceptions from Coverage in a Standard Coverage policy will also include the following Exceptions from Coverage:

- 1. (a) Taxes or assessments that are not shown as existing liens by the records of any taxing authority that levies taxes or assessments on real property or by the Public Records; (b) proceedings by a public agency that may result in taxes or assessments, or notices of such proceedings, whether or not shown by the records of such agency or by the Public Records.
- 2. Any facts, rights, interests, or claims that are not shown by the Public Records but that could be ascertained by an inspection of the Land or that may be asserted by persons in possession of the Land.
- 3. Easements, liens or encumbrances, or claims thereof, not shown by the Public Records.
- 4. Any encroachment, encumbrance, violation, variation, or adverse circumstance affecting the Title that would be disclosed by an accurate and complete land survey of the Land and not shown by the Public Records.
- 5. (a) Unpatented mining claims; (b) reservations or exceptions in patents or in Acts authorizing the issuance thereof; (c) water rights, claims or title to water, whether or not the matters excepted under (a), (b), or (c) are shown by the Public Records.
- 6. Any lien or right to a lien for services, labor or material not shown by the Public Records.

PART II

In addition to the matters set forth in Part I of this Schedule, the Title is subject to the following matters, and the Company insures against loss or damage sustained in the event that they are not subordinate to the lien of the Insured Mortgage:)

2006 ALTA OWNER'S POLICY (06-17-06)

EXCLUSIONS FROM COVERAGE

The following matters are expressly excluded from the coverage of this policy, and the Company will not pay loss or damage, costs, attorneys' fees, or expenses that arise by reason of:

- 1. (a) Any law, ordinance, permit, or governmental regulation (including those relating to building and zoning) restricting, regulating, prohibiting, or relating to
 - (i) the occupancy, use, or enjoyment of the Land;
 - (ii) the character, dimensions, or location of any improvement erected on the Land;
 - (iii) the subdivision of land; or
 - (iv) environmental protection;
 - or the effect of any violation of these laws, ordinances, or governmental regulations. This Exclusion 1(a) does not modify or limit the coverage provided under Covered Risk 5.
 - (b) Any governmental police power. This Exclusion 1(b) does not modify or limit the coverage provided under Covered Risk 6.
- 2. Rights of eminent domain. This Exclusion does not modify or limit the coverage provided under Covered Risk 7 or 8.
- 3. Defects, liens, encumbrances, adverse claims, or other matters
 - (a) created, suffered, assumed, or agreed to by the Insured Claimant;
 - (b) not Known to the Company, not recorded in the Public Records at Date of Policy, but Known to the Insured Claimant and not disclosed in writing to the Company by the Insured Claimant prior to the date the Insured Claimant became an Insured under this policy;
 - (c) resulting in no loss or damage to the Insured Claimant;
 - (d) attaching or created subsequent to Date of Policy (however, this does not modify or limit the coverage provided under Covered Risk 9 and 10); or
 - (e) resulting in loss or damage that would not have been sustained if the Insured Claimant had paid value for the Title.
- 4. Any claim, by reason of the operation of federal bankruptcy, state insolvency, or similar creditors' rights laws, that the transaction vesting the Title as shown in Schedule A, is
 - (a) a fraudulent conveyance or fraudulent transfer; or
 - (b) a preferential transfer for any reason not stated in Covered Risk 9 of this policy.
- 5. Any lien on the Title for real estate taxes or assessments imposed by governmental authority and created or attaching between Date of Policy and the date of recording of the deed or other instrument of transfer in the Public Records that vests Title as shown in Schedule A.

The above policy form may be issued to afford either Standard Coverage or Extended Coverage. In addition to the above Exclusions from Coverage, the Exceptions from Coverage in a Standard Coverage policy will also include the following Exceptions from Coverage:

EXCEPTIONS FROM COVERAGE

This policy does not insure against loss or damage, and the Company will not pay costs, attorneys' fees or expenses, that arise by reason of:

(The above policy form may be issued to afford either Standard Coverage or Extended Coverage. In addition to the above Exclusions from Coverage, the Exceptions from Coverage in a Standard Coverage policy will also include the following Exceptions from Coverage:

- 1. (a) Taxes or assessments that are not shown as existing liens by the records of any taxing authority that levies taxes or assessments on real property or by the Public Records; (b) proceedings by a public agency that may result in taxes or assessments, or notices of such proceedings, whether or not shown by the records of such agency or by the Public Records.
- 2. Any facts, rights, interests, or claims that are not shown in the Public Records but that could be ascertained by an inspection of the Land or that may be asserted by persons in possession of the Land.
- 3. Easements, liens or encumbrances, or claims thereof, not shown by the Public Records.
- 4. Any encroachment, encumbrance, violation, variation, or adverse circumstance affecting the Title that would be disclosed by an accurate and complete land survey of the Land and that are not shown by the Public Records.
- 5. (a) Unpatented mining claims; (b) reservations or exceptions in patents or in Acts authorizing the issuance thereof; (c) water rights, claims or title to water, whether or not the matters excepted under (a), (b), or (c) are shown by the Public Records.
- 6. Any lien or right to a lien for services, labor or material not shown by the Public Records.
- 7. (Variable exceptions such as taxes, easements, CC&R's, etc. shown here.)

ALTA EXPANDED COVERAGE RESIDENTIAL LOAN POLICY (12-02-13)

EXCLUSIONS FROM COVERAGE

The following matters are expressly excluded from the coverage of this policy and the Company will not pay loss or damage, costs, attorneys' fees or expenses which arise by reason of:

1. (a) Any law, ordinance, permit, or governmental regulation (including those relating to building and zoning) restricting, regulating, prohibiting, or relating to

- (i) the occupancy, use, or enjoyment of the Land;
- (ii) the character, dimensions, or location of any improvement erected on the Land;
- (iii) the subdivision of land; or
- (iv) environmental protection;

or the effect of any violation of these laws, ordinances, or governmental regulations. This Exclusion 1(a) does not modify or limit the coverage provided under Covered Risk 5, 6, 13(c), 13(d), 14 or 16.

- (b) Any governmental police power. This Exclusion 1(b) does not modify or limit the coverage provided under Covered Risk 5, 6, 13(c), 13(d), 14 or 16.
- 2. Rights of eminent domain. This Exclusion does not modify or limit the coverage provided under Covered Risk 7 or 8.
- 3. Defects, liens, encumbrances, adverse claims, or other matters
 - (a) created, suffered, assumed, or agreed to by the Insured Claimant;
 - (b) not Known to the Company, not recorded in the Public Records at Date of Policy, but Known to the Insured Claimant and not disclosed in writing to the Company by the Insured Claimant prior to the date the Insured Claimant became an Insured under this policy;
 - (c) resulting in no loss or damage to the Insured Claimant;
 - (d) attaching or created subsequent to Date of Policy (however, this does not modify or limit the coverage provided under Covered Risk 11, 16, 17, 18, 19, 20, 21, 22, 23, 24, 27 or 28); or
 - (e) resulting in loss or damage that would not have been sustained if the Insured Claimant had paid value for the Insured Mortgage.
- 4. Unenforceability of the lien of the Insured Mortgage because of the inability or failure of an Insured to comply with applicable doing-business laws of the state where the Land is situated.
- 5. Invalidity or unenforceability in whole or in part of the lien of the Insured Mortgage that arises out of the transaction evidenced by the Insured Mortgage and is based upon usury, or any consumer credit protection or truth-in-lending law. This Exclusion does not modify or limit the coverage provided in Covered Risk 26.
- 6. Any claim of invalidity, unenforceability or lack of priority of the lien of the Insured Mortgage as to Advances or modifications made after the Insured has Knowledge that the vestee shown in Schedule A is no longer the owner of the estate or interest covered by this policy. This Exclusion does not modify or limit the coverage provided in Covered Risk 11.
- 7. Any lien on the Title for real estate taxes or assessments imposed by governmental authority and created or attaching subsequent to Date of Policy. This Exclusion does not modify or limit the coverage provided in Covered Risk 11(b) or 25.
- 8. The failure of the residential structure, or any portion of it, to have been constructed before, on or after Date of Policy in accordance with applicable building codes. This Exclusion does not modify or limit the coverage provided in Covered Risk 5 or 6.
- 9. Any claim, by reason of the operation of federal bankruptcy, state insolvency, or similar creditors' rights laws, that the transaction creating the lien of the Insured Mortgage, is
 - (a) a fraudulent conveyance or fraudulent transfer, or
 - (b) a preferential transfer for any reason not stated in Covered Risk 27(b) of this policy.
- 10. Contamination, explosion, fire, flooding, vibration, fracturing, earthquake, or subsidence.
- 11. Negligence by a person or an Entity exercising a right to extract or develop minerals, water, or any other substances.

